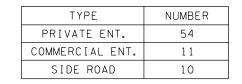
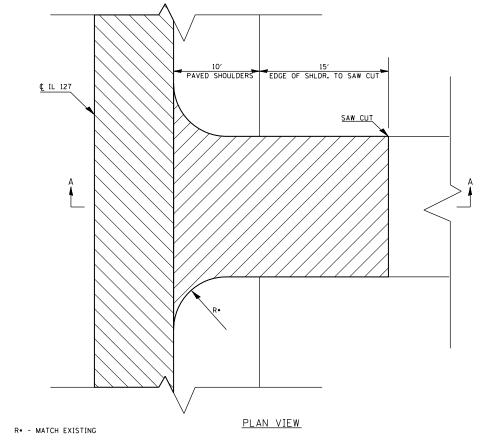
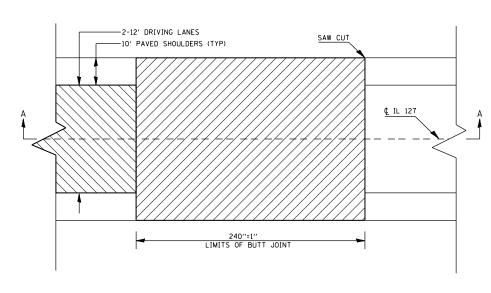
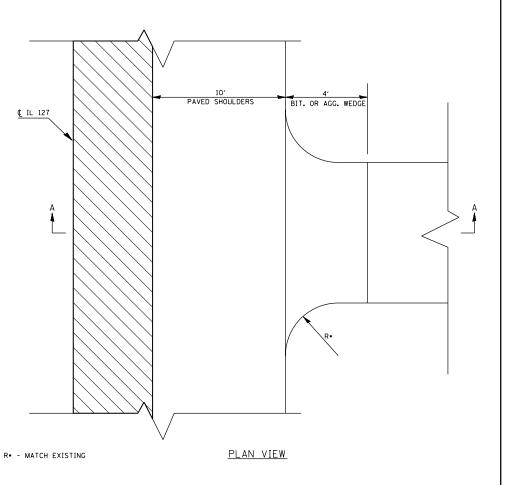
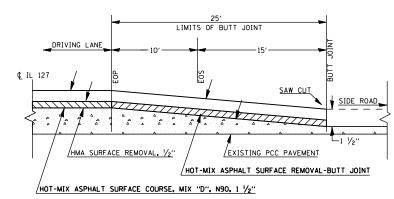
BUTT JOINT & SIDE ROAD DETAILS LOCATION 3 NOT TO SCALE

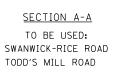


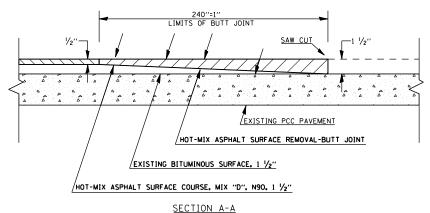












PLAN VIEW

TO BE USED: STA 190+00 TO STA 190+20 STA 271+91.372 TO STA 272+11.372 STA 273+58.6 TO STA 273+78.6 STA 280+86.91 TO STA 281+06.91 STA 283+45.09 TO STA 283+65.09

STA 498+45.8 TO STA 498+65.8

DRIVING LANE ₡ IL 127 EXISTING PCC PAVEMENT BIT. OR AGG. WEDGE HMA SURFACE REMOVAL. 1/2" EXISTING SIDE ROAD SURFACE HOT-MIX ASPHALT SURFACE COURSE, MIX"C", N70, 1" HOT-MIX ASPHALT SURFACE COURSE, MIX "D", N90, 1 1/2"

SECTION A-A

TO BE USED: TO BE USED: BETHEL CHURCH ROAD ALL ENTRANCES FINCH ROAD CARNATION ROAD PURPLE MARTIN ROAD DIST 212 ROAD BAPTIST CAMP ROAD MIDWAY COURT KILDEER ROAD

											•FAP 4;	2/FAU 9668/9669	•PERRY & JACKSON		
FILE NAME =	USER NAME = \$USER\$	DESIGNED -	REVISED -		BUTT JOINT, ENTRANCE, & SIDE ROAD DETAIL						F.A.•	SECTION	COUNTY	TOTAL	SHEET
c:\pw_work\pwidot\lavenderba\d0302467\7	3292-sht-plan.dgn	DRAWN -	REVISED -	STATE OF ILLINOIS						OAD DETAIL	•	(8,103) RS-2; (12-2) RS-		19	16
	PLOT SCALE = 100.0000 '/ in.	CHECKED -	REVISED -	DEPARTMENT OF TRANSPORTATION									CONTRA	CT NO. 7	78292
	PLOT DATE = 3/22/2012	DATE -	REVISED -		SCALE:	SHEET	OF	SHEETS	STA.	TO STA.		ILLINOIS FED. A	ID PROJECT		