06-15-2018 LETTING ITEM 085

)

)

STATE OF ILLINOIS **DEPARTMENT OF TRANSPORTATION**

101CG-1

D-98-078-18



STATE OF ILLINOIS DEPARTMENT OF TRANSPORTATION REGIONAL ENGINEER

PRINTED BY THE AUTHORITY OF THE STATE OF ILLINOIS

PROPOSED HIGHWAY PLANS

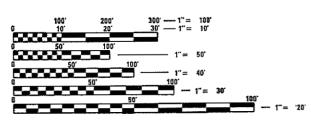
FAP ROUTE 761 (IL 108) SECTION 101CG-1 **GUTTER REPLACEMENT GREENE COUNTY**

TRAFFIC DATA

FOR INDEX OF SHEETS SEE SHEET NO. 2

ADT = 1500 (2017) ADT = 1500 (2018) MU = 4.7%

DESIGN DESIGNATION



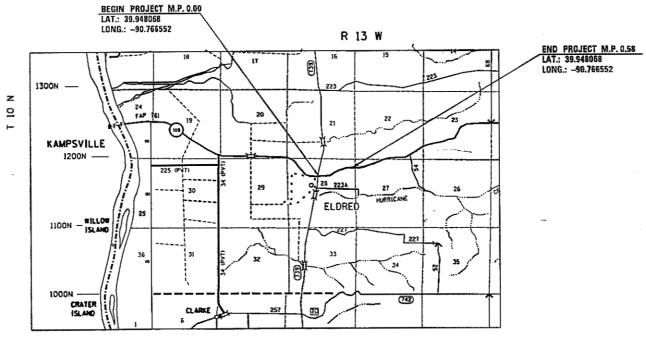
FULL SIZE PLANS HAVE BEEN PREPARED USING STANDARD ENGINEERING SCALES. REDUCED SIZED PLANS WILL NOT CONFORM TO STANDARD SCALES. IN MAKING MEASUREMENTS ON REDUCED PLANS, THE ABOVE SCALES MAY BE USED.

JOINT UTILITY LOCATION INFORMATION FOR EXCAVATION 1-800-892-0123

PROJECT ENGINEER HERVE GELIN (618) 346-3179

PROJECT MANAGER CECIL DOWNING (618) 346-3186

C-98-262-18



NOT TO SCALE

GROSS LENGTH = 3085 FT 0.58 MILES NET LENGTH = 3085 FT 0.58 MILES

CONTRACT NO. 76L62

INDEX OF SHEETS

- 1. COVER SHEET
- 2. INDEX OF SHEETS, GENERAL NOTES, COMMITMENTS, HIGHWAY STANDARDS AND LOCATION MAP
- 3. SUMMARY OF QUANTITIES
- 4. TYPICAL SECTIONS
- 5. SCHEDULES OF QUANTITIES
- 6.,7. PLAN SHEETS
- 8. TRAFFIC CONTROL AND PROTECTION STANDARD 701316 (SPECIAL)

GENERAL NOTES

- 1. THE CONTRACTOR AND THE ENGINEER SHALL BE AWARE THAT NO SURVEY WAS PERFORMED FOR THIS PROJECT. THE STATIONING, TOPOGRAPHY, AND QUANTITIES SHOWN IN THE PLANS WERE CREATED USING MICROFILM AND FIELD MEASUREMENTS. ALL SHALL BE ASSUMED TO BE APPROXIMATE, THE CONTRACTOR SHALL VERIFY DIMENSIONS AND CONDITIONS IN THE FIELD PRIOR TO CONSTRUCTION AND ORDERING OF MATERIALS.
- 2. ALL DISTURBED EMBANKMENT AREAS SHALL BE SEEDED WITH CLASS 2A SEED, FERTILIZED AND MULCHED AS PER SECTION 250.04 OF THE STANDARD SPECIFICATIONS AND AS DIRECTED BY THE ENGINEER. THE COST FOR PERFORMING THIS WORK SHALL BE CONSIDERED INCLUDED IN THE UNIT PRICE BID FOR THE ITEM OF WORK INITIATING THE DISTURBANCE.
- 3. ILLINOIS STATE LAW REQUIRES A 48-HOUR NOTICE BE GIVEN TO ALL UTILITIES WITHIN THE PROJECT AREA BEFORE DIGGING. FIELD MARKING OF FACILITIES MAY BE OBTAINED BY CONTACTING J.U.L.I.E. OR FOR NON-MEMBERS, THE UTILITY COMPANY DIRECTLY. AGENCIES KNOWN TO HAVE FACILITIES WITHIN THE PROJECT AREA ARE AS FOLLOWS:
 - *AMEREN ILLINOIS
 - *FRONTIER COMMUNICATIONS

MEMBERS OF J.U.L.I.E. CALL TOLL FREE (800) 892-0123 OR 811 AND ARE INDICATED BY

•. NON- J.U.L.I.E. MEMBERS MUST BE NOTIFIED INDIVIDUALLY.

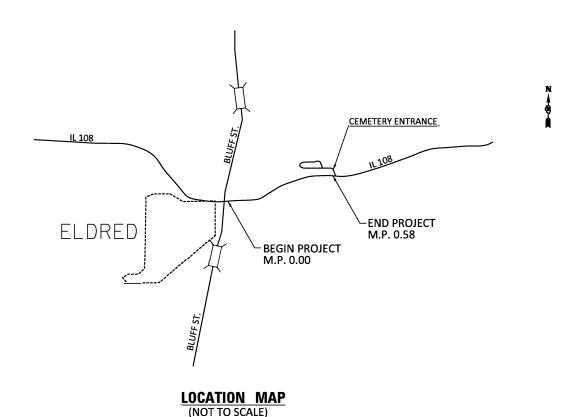
- 4. TWO CHANGEABLE MESSAGE BOARDS SHALL BE REQUIRED FOR THIS PROJECT. THEY SHALL BE PLACED TWO WEEKS PRIOR TO ANY LANE CLOSURE AND SHALL REMAIN UP FOR THE DURATION OF THE PROJECT. THE CHANGEABLE MESSAGE SHALL BE PLACED ALONG IL 108 OR AT THE DIRECTION OF THE ENGINEER.
- 5. TYPE III PAVEMENT MARKING TAPE SHALL BE UTILIZED FOR ALL TEMPORARY PAVEMENT MARKINGS INCLUDING STOP BARS AS SHOWN ON STANDARD 701316 IN AN EFFORT TO NOT DAMAGE THE EXISTING PAVEMENT SURFACE.

STANDARDS

000001-06 001001-02 001006 606101-05 701316-12

COMMITMENTS

NONE



FILE NAME =	USER NAME = DintelmanJN	DESIGNED -	REVISED -		INDEX OF SHEETS, GENERAL NOTES, COMMITMENTS,	F.A.P. SECTION	COUNTY TOTAL SHEET
pw:\\ILØ84EBIDINTEG.:lll:no:s.gov:PWIDOT\De	cuments\IDOT Offices\District 8\Projects\D8	37 6LBRXXXXI Data\€ADsheets\D876L62-sht-plan	gREVISED -	STATE OF ILLINOIS		761 101CG-1	GREENE 8 2
	PLOT SCALE = 100.0000 '/ in.	CHECKED -	REVISED -	DEPARTMENT OF TRANSPORTATION	HIGHWAY STANDARDS AND LOCATION MAP		CONTRACT NO. 76L62
Default	PLOT DATE = 3/29/2018	DATE -	REVISED -		SHEET OF SHEETS STA. TO STA.	TILL THOTE CED. A	ATD DDO IECT

STATE

CONSTR. CODE

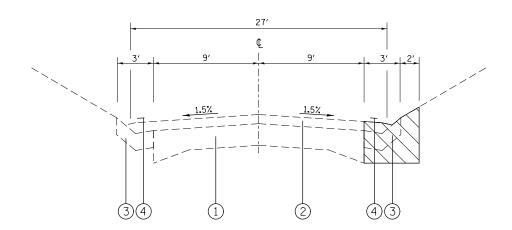
CODE			TOTAL	ROADWAY 0004
NO.	ITEM	UNIT	QUANTITY	RURAL
28100705	STONE DUMPED RIPRAP, CLASS A3	SQ YD	12	12
31101810	SUBBASE GRANULAR MATERIAL, TYPE B 12"	SQ YD	1714	1714
60600095	CLASS SI CONCRETE (OUTLET)	CU YD	13	13
67100100	MOBILIZATION	L SUM	1	1
70106700	TEMPORARY RUMBLE STRIPS	EACH	6	6
			1	
70107006	PAVEMENT MARKING BLACKOUT TAPE, 6"	FOOT	6540	6540
70300150	SHORT TERM PAVEMENT MARKING REMOVAL	SQ FT	3270	3270
78008210	POLYUREA PAVEMENT MARKING TYPE 1 - LINE 4"	FOOT	3085	3085
				. · · ·
89000075	TEMPORARY PORTABLE BRIDGE TRAFFIC SIGNAL INSTALLATION	EACH	1	1
X4402720	GUTTER REMOVAL (SPECIAL)	FOOT	3085	3085
X6062700	CONCRETE GUTTER, TYPE A (SPECIAL)	FOOT	3085	3085
X7010200	TRAFFIC CONTROL AND PROTECTION, STANDARD 701316 (SPECIAL)	EACH	1	1
,				
X7 0 15005	CHANGEABLE MESSAGE SIGN	CAL DAY	80	80

★ SPECIALTY ITEM

FILE NAME =	USER NAME = DintelmanJN	DESIGNED -	REVISED -
px:\\ILØ84E8IDINTEG.:111:nois.gov:PWIDOT\Do	numents\1007 Offices\District 9\Projects\867	LBB X9490ota\EADsheets\D876L62-sht-plan.d	gREVISED -
	PLOT SCALE = 100.0000 ' / in.	CHECKED -	REVISED -
Default	PLOT DATE = 3/29/2018	DATE ~	REVISED -

STATE OF ILLINOIS
DEPARTMENT OF TRANSPORTATION

_	SUMMARY OF QUANTITIES						F.A.P. RTE.	SECTION	COUNTY TOTA		S SHEET	
	21	IMIM	AHY	UF 40	ANTHES		761	101CG-1	GREENE	8	3	
_									CONTRAC	T NO. 7	6L62	
T	3	OF	6	SHEETS	STA.	TO STA.		ILLINOIS FED. A	ID PROJECT			



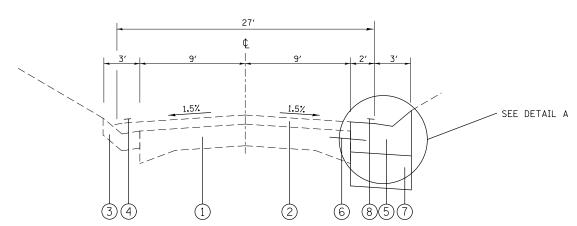
EXISTING TYPICAL SECTION

M.P. 0.00 TO M.P. 0.58



- PROPOSED GUTTER REMOVAL (SPECIAL)

NOTE: ALL ADDITIONAL EARTH AND ROCK REMOVAL WILL BE INCLUDED IN THE COST OF PROPOSED GUTTER REMOVAL (SPECIAL)



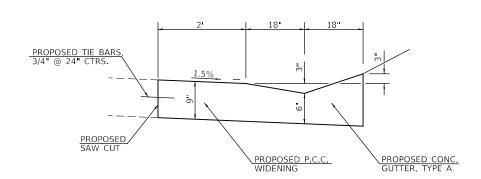
TYPICAL SECTION

M.P. 0.00 TO M.P. 0.58

PROPOSED

LEGEND

- ① EXISTING 9-6-9 CONCRETE PAVEMENT
- ② EXISTING BITUMINOUS RESURFACING ± 3"
- 3 EXISTING GUTTER, TYPE A
- 4 EXISTING PAVEMENT MARKING
- 5 PROPOSED CONCRETE GUTTER, TYPE A (SPECIAL)
- 6 PROPOSED TIE BARS, 3/4"
- 7 SUBBASE GRANULAR MATERIAL, TYPE B 12"
- 8 PROPOSED POLYUREA PAVEMENT MARKING LINE 4"



NOTE: THE PROPOSED P.C.C WIDENING AND PROPOSED CONCRETE GUTTER, TYPE A SHALL BE POURED MONOLITHICALLY AND PAID FOR AS CONCRETE GUTTER, TYPE A (SPECIAL).

DETAIL A

FILE NAME =	USER NAME = DintelmanJN	DESIGNED -	REVISED -			F.A.P. RTE,	SECTION	COUNTY	TOTAL SHEETS	SHEET NO.
pw:\\ILØ84EBIDINTEG.:1ll:nois.gov:PWIDOT\De	<u> </u>		L62-sht-plan.dgREVISED -	STATE OF ILLINOIS	TYPICAL SECTION	761	101CG-1	GREENE	8	4
	PLOT SCALE = 100.0000 '/ in.	CHECKED -	REVISED -	DEPARTMENT OF TRANSPORTATION				CONTRAC	T NO. 7	L62 د
Default	PLOT DATE = 3/29/2018	DATE –	REVISED -		SHEET 3 OF 6 SHEETS STA. TO STA.		ILLINOIS FED.	AID PROJECT		

	WIDENING & GUTTER SCHEDULE							
L	OCATI	ON	GUTTER REMOVAL	CONC. GUTTER, TYPE A (SPECIAL)	CLASS SI CONCRETE (OUTLET)	SUBASE GRANULAR MAT. TYPE B 12"		
M.P.	то	M.P.	(FT)	(FT)	(SQ YD)	(SQ YD)		
0.00	то	0.58	3085	3085	13	1714		
	TOTA	L	3085	3085	13	1714		

LOCATION	STONE DUMPED RIPRAP
MILE POINT	(SQ YD)
0.02	6
0.07	6
TOTAL	12

	PA	/EMEN	T MARKING
LC)CATI	ON	POLYUREA PAVEMENT MARKING TYPE I - LINE 4"
M.P.	то	M.P.	(FT)
0.00	то	0.58	3085
	TOTA	L	3085

FILE NAME =	USER NAME = DintelmanJN	DESIGNED -	REVISED -			F.A.P.	SECTION	COUNTY TOTAL SHI
pw:\\ILØ84EBIDINTEG.:1ll:no:s.gov:PWIDOT\Da	cuments\IDOT Offices\District 8\Projects\D8	76L BRXWMN Data\&ADsheets\D876L62-sht-pla	n.dgREVISED -	STATE OF ILLINOIS	SUMMARY OF QUANTITIES	761	101CG-1	GREENE 8
	PLOT SCALE = 100.0000 '/ in.	CHECKED -	REVISED -	DEPARTMENT OF TRANSPORTATION		'		CONTRACT NO. 76L
Default	PLOT DATE = 3/29/2018	DATE -	REVISED -		SHEET 3 OF 6 SHEETS STA. TO STA.		ILLINOIS FF	ED. AID PROJECT

