INDEX OF SHEETS

0

 \circ

0

COVER SHEET SUMMARY OF QUANTITIES GENERAL PLAN AND ELEVATION

EAST PARAPET DETAILS (SN 101-0133) WEST PARAPET DETAILS (SN 101-0133) EAST PARAPET DETAILS (SN 101-0134)

28-35 WEST PARAPET DETAILS (SN 101-0134)
36 GENERAL NOTES

HIGHWAY STANDARDS 701400-09 APPROACH TO LANE CLOSURE, FREEWAY/EXPRESSWAY

701401-11 LANE CLOSURE, FREEWAY/EXPRESSWAY 701426-09 LANE CLOSURE, MULITLANE, INTERMITTENT OR MOVING CLOSURE

FOR SPEEDS > 45MPH 701428-01 TRAFFIC CONTROL SETUP AND REMOVAL, FREEWAY/EXPRESSWAY 701901-07 TRAFFIC CONTROL DEVICES

S.N. 101-0133 SB S.N. 101-0134 NB

STATE OF ILLINOIS

DEPARTMENT OF TRANSPORTATION

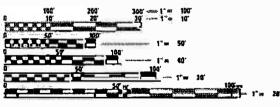
DIVISION OF HIGHWAYS

PROPOSED HIGHWAY PLANS

PROJECT: NHPP-PEA2(247) FAI ROUTE 39 (I-39) SECTION (201-1B)BDR **BRIDGE REHABILITATION** S.N. 101-0133 SOUTHBOUND S.N. 101-0134 NORTHBOUND WINNEBAGO COUNTY

C-92-027-18

TRAFFIC DATA: FUNCTIONAL CLASSIFICATION FEDERAL AID INTERSTATE 2017 ADT = 16.700EST. TRUCK % = 33%

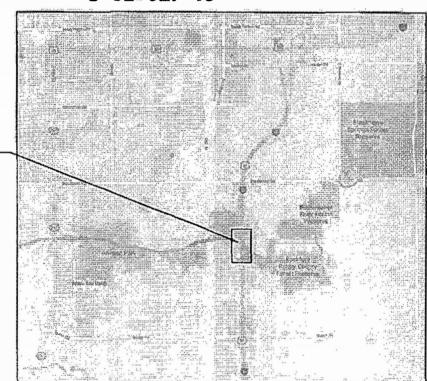


FULL SIZE PLANS HAVE BEEN PREPARED USING STANDARD ENGINEERING SCALES. REDUCED SIZED PLANS WILL NOT CONFORM TO STANDARD SCALES. IN MAKING MEASUREMENTS ON REDUCED PLANS THE ABOVE SCALES MAY BE USED

J.U.L.LE. JOINT UTILITY LOCATION INFORMATION FOR EXCAVATION 1-800-892-0123 OH 813

PROJECT ENGINEER: JEFFREY EHRHART, P.E. (312) 256-9090 PROJECT MANAGER: MAHMOUD ETEMADI, P.E. (815) 284-5359

CONTRACT NO. 64M74



LOCATION MAP N.T.S.

GROSS LENGTH = 1,200 FT. = 0.23 MILE NET LENGTH = 1,200 FT. = 0.23 MILE

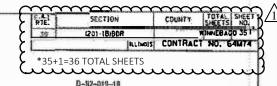


JEFFREY C. EHRHART, P.E.




GERALD KOYLASS, P.E., S.E.

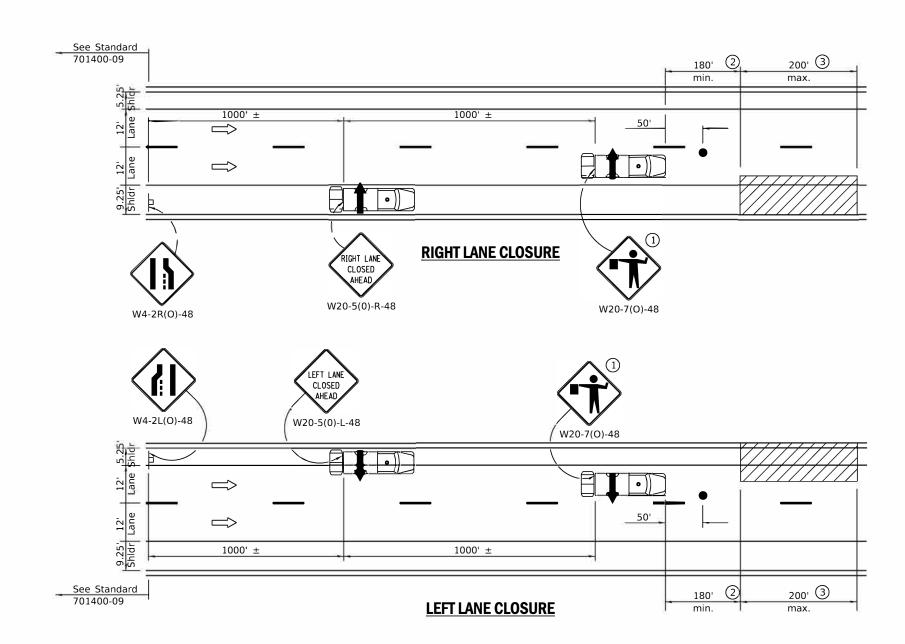
PREPARED BY WYNNDALCO



LOCATION OF SECTION INDICATED THUS: -



PRINTED BY THE AUTHORITY OF THE STATE OF ILLINOIS



Note: Southbound bridge shown. Northbound is similar.



Arrow board

Work area

Truck with flashing amber light

Truck/Trailer mounted attenuator

Flagger with traffic control sign

□ Sign

- 1) Flaggers are required when workers are on the pavement.
- The distance between the work and the lead truck may vary according to terrain or paint/crack sealing drying time.
- Additional TMAs are required if the maximum work zone distance is exceeded

GENERAL NOTES

This Standard is used where any vehicle, equipment, workers or their activities will require:
1) stationary operations up to 1 hour, or 2) a continuous or intermittent moving operation where the average speed of movement is greater than 1 mph (2 km/h).

This Standard is also applicable when work is being performed in the left lane(s) or on the median shoulder. Under these conditions, KEEP RIGHT signs shall be substituted for KEEP LEFT signs and arrow board indications shall be directed to the right.

All dimensions are in inches (millimeter) unless otherwise shown.

USER NAME = Jeff Ehrhart DESIGNED - MJL REVISED

| CHECKED - JCE REVISED |
| 19081 Old Logrange Rd, Ste. 106 |
| Mokeno, IL 60448 |
| 312.256.9090 |
| PLOT DATE = 2/23/2018 |
| CHECKED - JCE REVISED |
| DEPART

STATE OF ILLINOIS
DEPARTMENT OF TRANSPORTATION

LANE CLOSURE DETAILS
MOVING NIGHTIME CLOSURE
SHEET NO. OF SHEETS

A.I SECTION COUNTY TOTAL SHE
TE. SHEETS NO
39 (201-IB)BDR WINNEBAGO 36 3

CONTRACT NO. 54M/4

ADDED SHEET 6/6/18