06-15-2018 LETTING ITEM 160

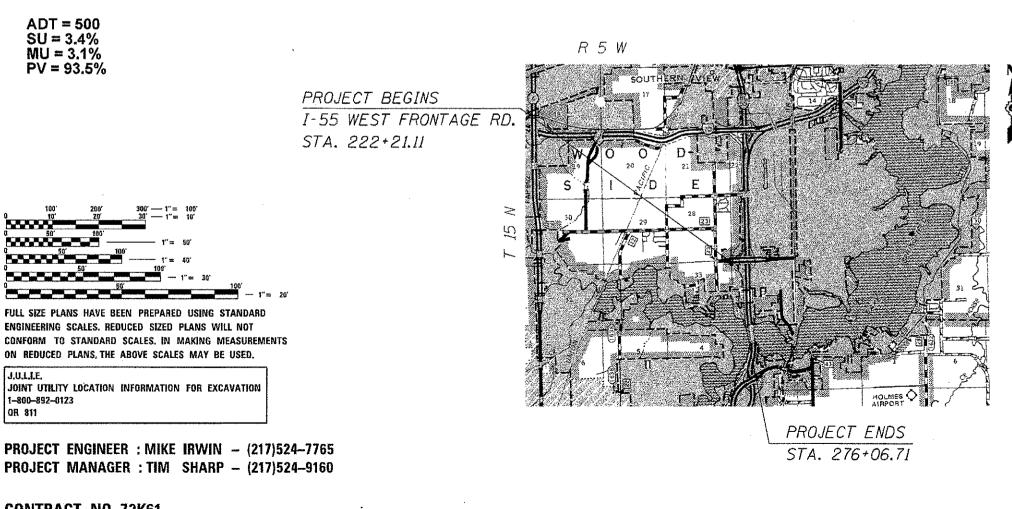
STATE OF ILLINOIS **DEPARTMENT OF TRANSPORTATION**

PROPOSED IMPROVEMENTS

FAI 55 (1 55 W FR RD CANADIAN CROSS DR) (110) Q-2 **BITUMINOUS SURFACE TREATMENT, A-2**

SANGAMON CO

C-96-090-18



FOR INDEX OF SHEETS, SEE SHEET NO. 2

Ο


Ο

0

0

CONTRACT NO. 72K61





PRINTED BY THE AUTHORITY OF THE STATE OF ILLINOIS

INDEX OF SHEETS

SHEET NO.	DESCRIPTION
1.	COVER SHEET
2.	INDEX OF SHEETS, STANDARDS, GENERAL NOTES & SIGNATURE
3.	SUMMARY OF QUANTITIES
4.	SCHEDULE OF QUANTITIES
5.	PROJECT LOCATION MAP
6 8.	PROJECT TYPICAL SECTIONS

STANDARDS

STANDARD NO. DESCRIPTION

701006-05	OFF-ROAD OPERATIONS, 2L, 2W, 15' (4.5m) TO 24" (600mm) FROM EDGE	OF PAVMENT
701201-04	LANE CLOSURE, 2L, 2W, DAY ONLY, FOR SPEEDS ≥ 45 MPH	
701306-04	LANE CLOSURE, 2L, 2W, SLOW MOVING OPERATIONS DAY ONLY, FOR SPEEDS	5 <u>≥</u> 45 MPH
701311-03	LANE CLOSURE, 2L, 2W, MOVING OPERATIONS, DAY ONLY	
701901-07	TRAFFIC CONTROL DEVICES	

NOTES:

COVER AND SEAL COAT AGGREGATE SHALL BE CRUSHED LIMESTONE.

D-6 OPERATIONS WILL PLACE PERMANENT PAVEMENT MARKINGS.

UP TO 3 SWEEPINGS MAY BE REQUIRED BY A ROTARY TYPE BROOM TO REMOVE EXCESS AGGREGATE.

						•FAI 55 (1 55	W FR RD CANA	DIAN CROSS DR)
FILE NAME =	USER NAME = CANCELS	DESIGNED -	REVISED -		INDEX OF SHEETS, STANDARDS	F.A.I. RTF	SECTION	COUNTY TOTAL SHEE
SINCONTRMAINT_CAD172K61 - FAI 55 (1 55 W	TRMAINT_CAD\72K61 - FAI 55 (I 55 W FR RD Cenedian Cross Dr. Sangemon Co - A2\f[L@RAW2K61-sh+2-geDM5ce.dgn REVISED -		REVISED -	STATE OF ILLINOIS		*	(110) 0-2	SANGAMON 8 2
	PLDT SCALE = 40.0076 ' / 10.	CHECKED -	REVISED -	DEPARTMENT OF TRANSPORTATION	GENERAL NOTES, SIGNATURES			CONTRACT NO. 72K58
Default	PLOT DATE = 3/29/2018	DATE = 3/29/2018 DATE REVISED	REVISED -		SCALE: SHEET OF SHEETS STA TO STA		ILLINOIS FED.	AID PROJECT

STATE OF ILLINOIS DEPARTMENT OF TRANSPORTATION DIVISION OF HIGHWAYS DISTRICT 6
MINED March 29th 20 18 Au Chummen Engineer of Operations
MINED March 5 th 20 <u>18</u>
MINED March 19 20 18 August Engineer of PROGRAM DEVELOPMENT

EXAMINED

EXAMINED

EXAMINED

				0-01624-6025
				100% STATE SANGAMON
			T	ROADWAY
CODE			TOTAL	0005
NO.	ITEM	UNIT	QUANTITY	URBAN
P				
40300400	BITUMINOUS MATERIALS (COVER AND SEAL COATS)	TON	34	34
40300500	COVER COAT AGGREGATE	TON	140	140
· 			· · · ·	
40300600	SEAL COAT AGGREGATE	TON	112	112
· ·				
40600400	MIXTURE FOR CRACKS, JOINTS, AND FLANGEWAYS	TON	3	3
	- Control of the second s second second s Second second s Second second seco			
44201449	CLASS C PATCHES, TYPE IV. 18 INCH	SQ YD	32	32
67100100	MOBILIZATION	LSUM	1	1
70100450	TRAFFIC CONTROL AND PROTECTION, STANDARD 701201	LSUM	1	1
70100460	TRAFFIC CONTROL AND PROTECTION, STANDARD 701306	LSUM	. 1	1
				1 1 1 1 1
78300200	RAISED REFLECTIVE PAVEMENT MARKER REMOVAL	EACH	46	46

FILE NEME :	USER NAME + CANCELS	DESIGNED -	REVISED -		
SENCONTRHAINT_CADV72KB1 - FAL 55 11 55 W	FA RD Considen Cross Dr. Sangaman Ca - A21	4 0954 42(6)-0-4-3-SCD46n	REVISED -	STATE OF ILLINOIS	SUMMARY OF QUANTITIES
	2LOT SCALE : 39,9990 1/	CHECKEO -	REVISED -	DEPARTMENT OF TRANSPORTATION	
Ourault	PLOT DATE = 3/29/2010	DATE -	REVISED -		SCALE: SHEET OF SHEETS STA

SANG	AMON COUNT	Y				40300400 BITUN	MINOUS MATERIAL	S (COVER COAT & S	EAL COAT)			40300500 COVER CC	DAT AGGREGATE	40300600 SEAL COAT	AGGREGAT
LOCATION	LENGTH	WIDTH	AREA	COV	COVER COAT (0.32TON/SQ YD * 8.5PPG)		PG) SEAL COAT (0.40TON/SQ YD * 8.5PPG)		3)	RATE		RATE			
LOCATION	FT	FT	SQ YD	RATE	PPG	POUND	TON	RATE	PPG	POUND	TON	TON/SQ YD	TON	TON/SQ YD	- TON
I-55 W. Frontage Rd.	3593.36	22	8783.77	0.32	8.5	2000	11.95	0.4	8.5	2000	14.93	0.0125	110	0.01	88
	1211.44	18	2422.88	0.32	8.5	2000	3.30	0.4	8.5	2000	4.12	0.0125	30	0.01	24
TOTAL	4804.8		11206.65			TOTAL	15.24			TOTAL	19.05	TOTAL	140	TOTAL	112

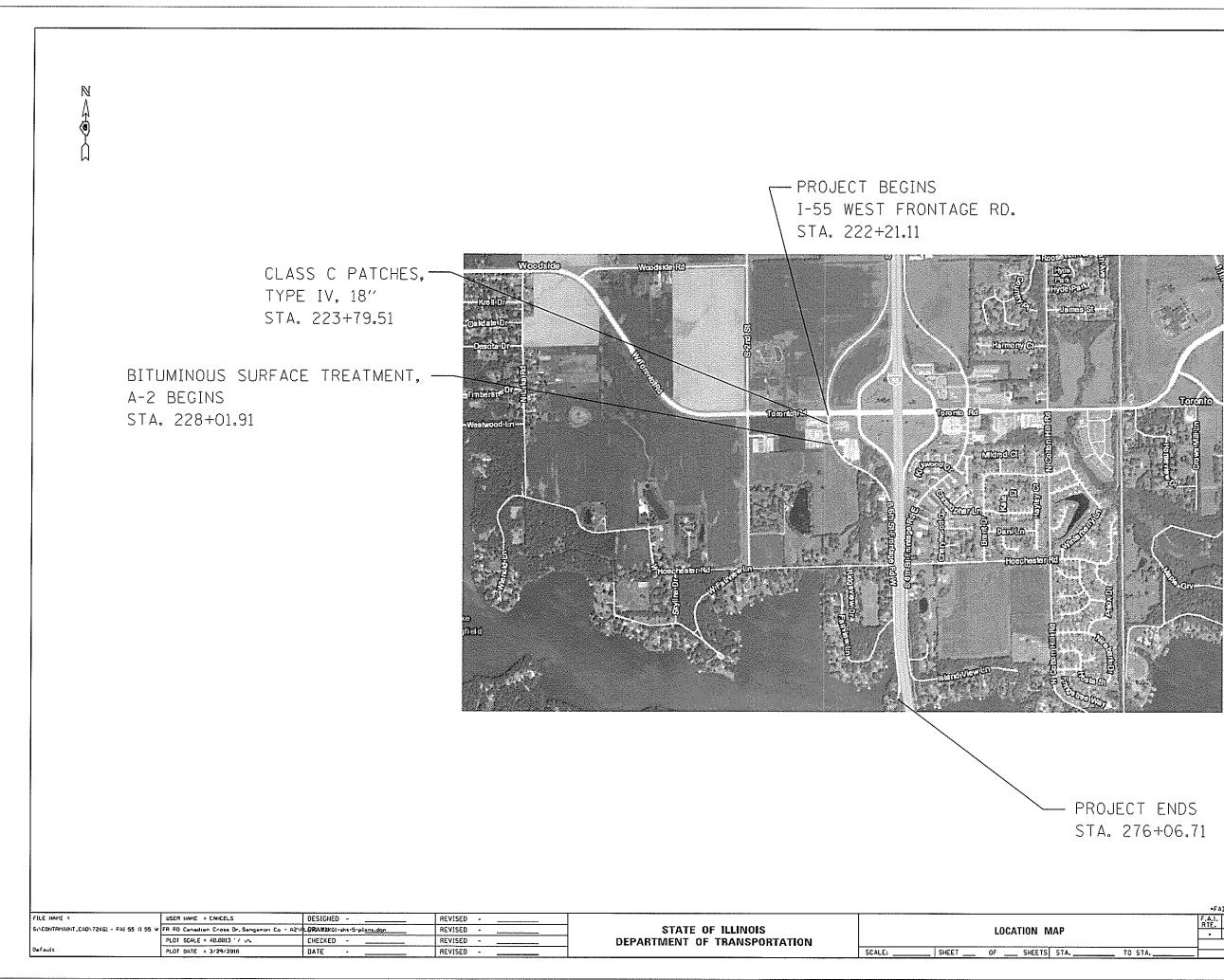
40600400 MIXTURE FOR CRACKS, JOINTS, AND FLANGE WAYS	TON 3
--	----------

SANGAMON COUNTY	78300200 RA	RKER REMOVAL	
LOCATION	LENGTH	SPACING	FACH
EOCATION	(FEET)	(FEET)	EACH
I-55 W. Frontage Rd.	3594	80	46

SANGAMON COUNTY	RIGHTL	ANE	44201449 CLASS C PATCHES, TY. IV, 18"
LOCATION	LENGTH	WIDTH	AREA
LOCATION	FT	FT	SQ YD
I-55 W. Frontage Rd.	24	12	32

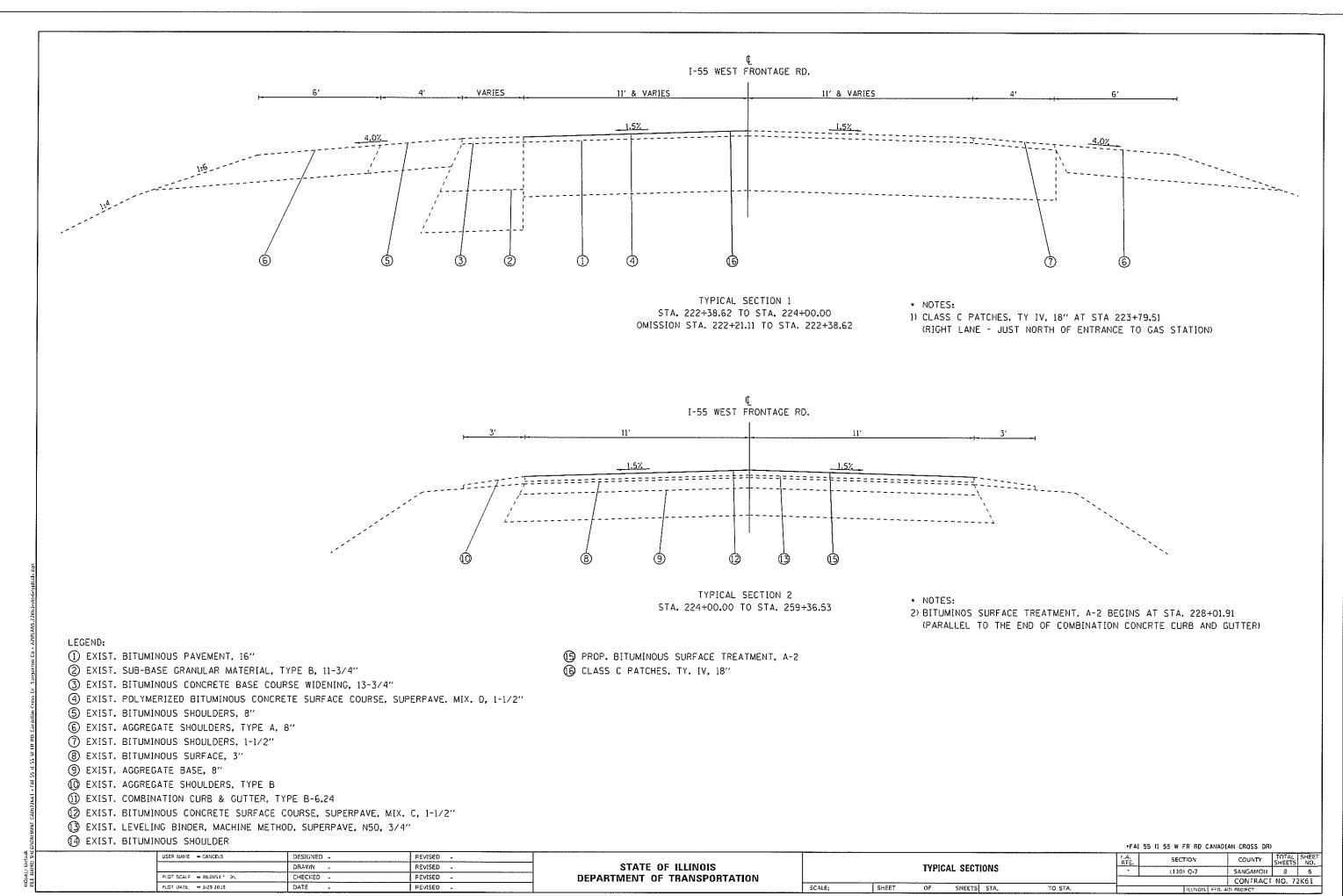
	,					TAL DO U DO MIERI	NO CANADIAN CRUSS DRO	
FILE NAME =	USER NAME = CANCELS	DESIGNED -	REVISED -			F.A.I. SECTIO	DN COUNTY TOTAL SHEET	
SENCONTRMAINT_CADN72K61 - FAI 55 41 55 W	FR AD Canadian Cross Dr. Songamon Co - A2N	FLORAW2KE1-she-4-scBM5sle.dgn	REVISED -	STATE OF ILLINOIS	SCHEDULE OF QUANTITIES		36213 102	
	PLOT SCALE = 40.0081 1/ in.	CHECKED -	REVISED -	DEPARTMENT OF TRANSPORTATION		• (10) 0	CONTRACT NO. 72K61	
Default	PLOT DATE = 3/29/2018	OATE REVISED			SCALE: SHEET OF SHEETS STA TO STA	ILLIZOIS FED. AID PROJECT		
						سيليد المحمد المحم		

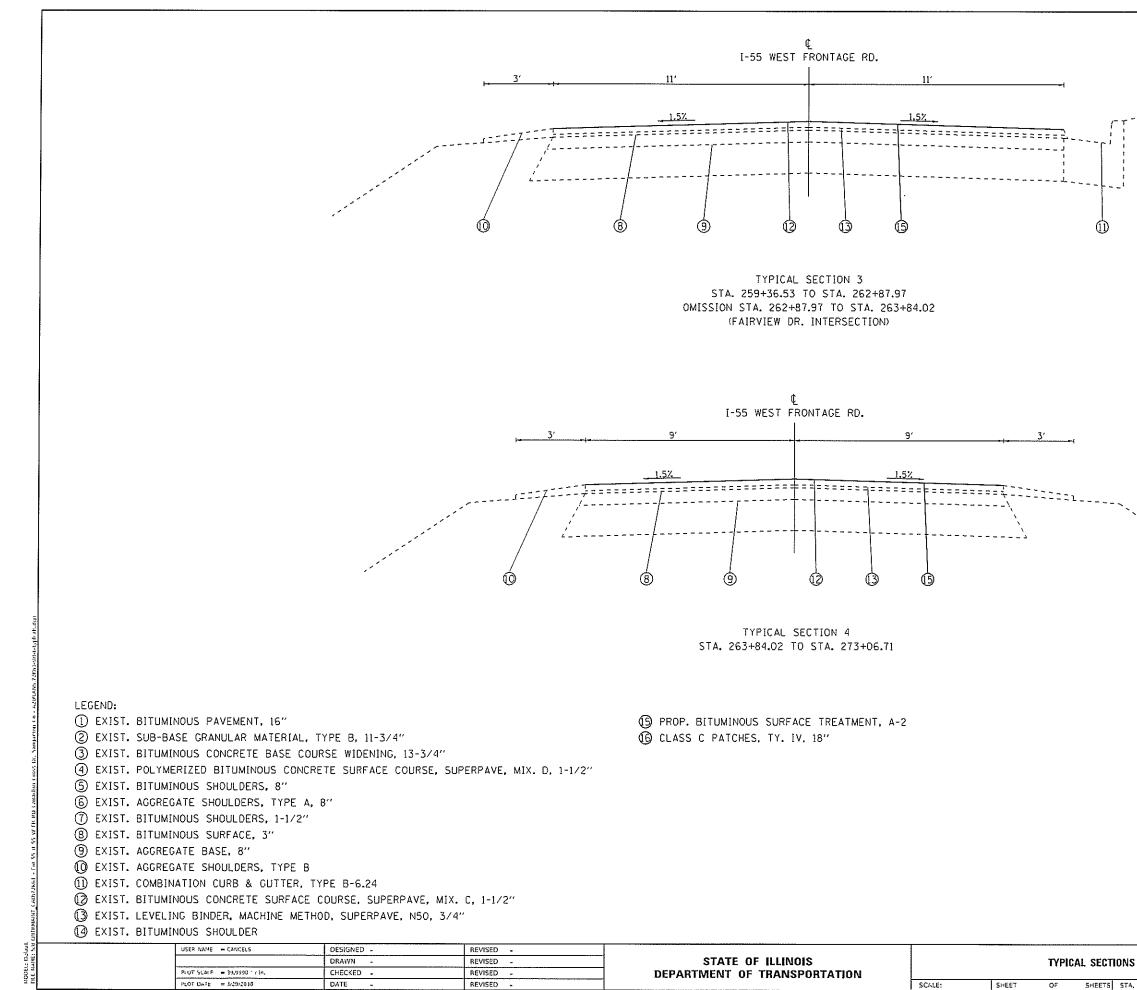
+FAL S5 (J 55 W FR RD CANADIAN CROSS DR)



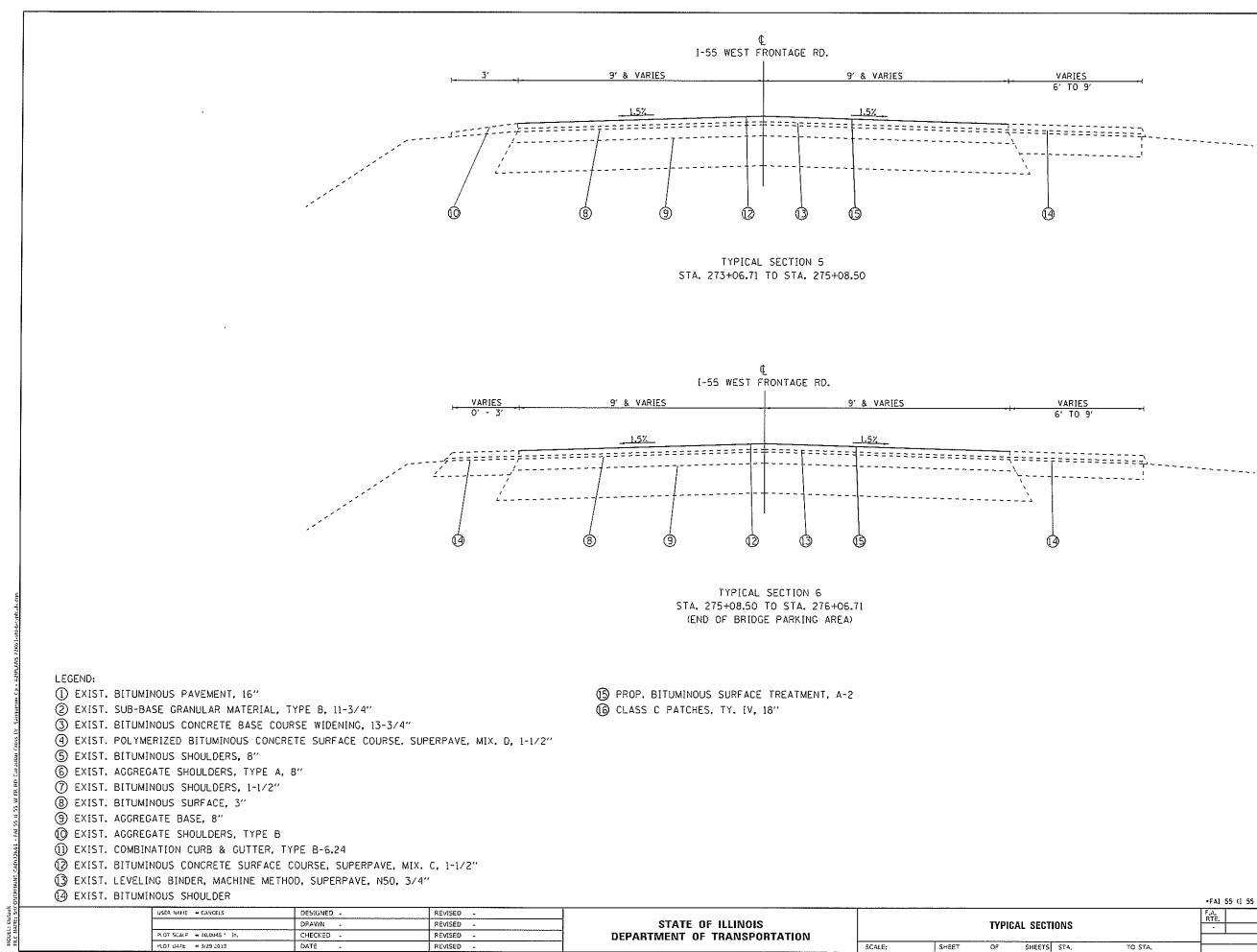
+FAI 55 (I 55 W FR RD CANADIAN CROSS OR)

A	TO	STA	ILLINDIS FED. AID PROJECT				
					CONTRAC	T NO.	72K61
			•	(110) 0-2	SANGAMON	8	5
			F.∆.I. RTE.	SECTION	COUNTY	TOTAL SHEETS	SHEET ND.





,		
į		
		1
	•FA1 55 (1 55 W FR RD CANADIAN CROSS D	
<u>s</u>	•FA] 55 (I 55 W FR RD CANADJAN CROSS D F.A. RTE, SECTION COUNTY Y (110) Q-2 SANGAMO	TOTAL SHEET SHEETS NO.



RIE	S	
то	9′	,

*FA1 55 (1 55 W FR RD CANADIAN CROSS OR)

CONTRACT NO. 72K61		F.A. RTE.	SECTION	COUNTY	TOTAL SHEETS	SHEET NO.	
CONTRACT NO. 72K61	S	,	(110) Q-2	SANGAMON	8	3	
					NO. 73	2K61	
A. TO STA, ILLINOIS FED, AD PROJECT	A. TO STA.	ILLINDIS FED, AND PROJECT					