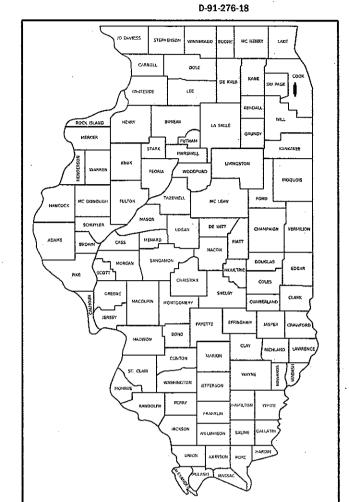
STATE OF ILLINOIS DEPARTMENT OF TRANSPORTATION

1515-B-R-1



STATE OF ILLINOIS DEPARTMENT OF TRANSPORTATION SUBMITTED Macri 13 20 18 Outhor Q. Dunly / HB

LOCATION OF SECTION INDICATED THUS: -

ENGINEER OF DESIGN AND ENVIRONMENT-

DIRECTOR OF HIGHWAYS PROJECT IMPLEMENTATION

PRINTED BY THE AUTHORITY OF THE STATE OF ILLINOIS

FOR INDEX OF SHEETS, SEE SHEET NO. 2

IMPROVEMENT IS LOCATED IN THE VILLAGES OF FOREST VIEW AND LYONS.

TRAFFIC DATA

0

0

0

2015 ADT = 39,800 POSTED SPEED = 40 MPH

PROPOSED HIGHWAY PLANS

F.A.P. ROUTE 348 – IL 43 (HARLEM AVE.)
AT SANITARY & SHIP CANAL
SECTION: 1515–B–R–1
BRIDGE REPAIR
COOK COUNTY

C-91-173-18

R 12 E | R 13 E

WESTER 261H H. 2011 ST. 267H BE RWYN

CHESTER 261H H. 2011 ST. 267H BROOKE ST. 267H BROOKE ST. 267H ST

LYONS & STICKNEY TOWNSHIPS

BURBANK

100' 200' 300' -1" = 100'

10' 20' 30' -1" = 10'

10' 20' 30' -1" = 10'

10' 20' 30' -1" = 10'

10' 100' 100' 1" = 40'

100' -1" = 30'

100' -1" = 30'

FULL SIZE PLANS HAVE BEEN PREPARED USING STANDARD

FNGINFFRING SCALES, REDUCED SIZED PLANS WILL NOT

FULL SIZE PLANS HAVE BEEN PREPARED USING STANDARD ENGINEERING SCALES. REDUCED SIZED PLANS WILL NOT CONFORM TO STANDARD SCALES. IN MAKING MEASUREMENTS ON REDUCED PLANS, THE ABOVE SCALES MAY BE USED.

J.U.L.I.E.

JOINT UTILITY LOCATION INFORMATION FOR EXCAVATION 1-800-892-0123 OR 811

PROJECT ENGINEER J. ALAIN MIDY (847) 221-3056 PROJECT MANAGER FAWAD AQUEEL (847) 705-4247

CONTRACT NO. 62G25

INDEX OF SHEETS

SHEET NO. DESCRIPTION 1 COVER SHEET 2 INDEX OF SHEETS, STANDARDS, AND GENERAL NOTES 3 SUMMARY OF QUANTITIES 4-8 STRUCTURE PLANS (SN 016-0315 & 016-0991) 9 ARTERIAL ROAD INFORMATION SIGN (TC-22)

HIGHWAY STANDARDS

STANDARD NO.	DESCRIPTION
701101-05	OFF-ROAD OPERATIONS, MULTILANE, 15' TO 24" FROM PAVEMENT EDGE
701601-09	URBAN LANE CLOSURE, MULTILANE, 1W, 2W, WITH NONTRAVERSABLE MEDIAN
701801-06	SIDEWALK, CORNER OR CROSSWALK CLOSURE
701901-07	TRAFFIC CONTROL DEVICES

GENERAL NOTES

BEFORE STARTING ANY EXCAVATION, THE CONTRACTOR SHALL CALL "J.U.L.I.E." AT (800) 892-0123 OR 811 FOR FIELD LOCATIONS OF BURIED ELECTRIC, TELEPHONE AND GAS UTILITIES. 48 HOUR NOTIFICATION IS REQUIRED.

THE CONTRACTOR SHALL COORDINATE CONSTRUCTION ACTIVITIES WITH UTILITY COMPANIES, AND THE VILLAGES OF FOREST VIEW AND LYONS.

PLAN DIMENSIONS AND DETAILS RELATIVE TO EXISTING PLANS ARE SUBJECT TO NOMINAL CONSTRUCTION VARIATIONS. THE CONTRACTOR SHALL FIELD VERIFY EXISTING DIMENSIONS AND DETAILS AFFECTING NEW CONSTRUCTION AND MAKE NECESSARY APPROVED ADJUSTMENTS PRIOR TO CONSTRUCTION OR ORDERING OF MATERIALS. SUCH VARIATIONS SHALL NOT BE CAUSE FOR ADDITIONAL COMPENSATION FOR A CHANGE IN SCOPE OF THE WORK, HOWEVER, THE CONTRACTOR WILL BE PAID FOR THE QUANTITY ACTUALLY FURNISHED BASED AT THE UNIT PRICE BID FOR THE WORK.

THE CONTRACTOR WILL NOT BE ALLOWED TO SET UP A YARD OR FIELD OFFICE ON STATE PROPERTY WITHOUT WRITTEN PERMISSION FROM THE DEPARTMENT.

ALL DAMAGE TO EXISTING PAVEMENT MARKINGS OR RAISED REFLECTIVE PAVEMENT MARKERS OUTSIDE THE REMOVAL LINE SHOWN ON THE PLANS SHALL BE REPLACED AT NO ADDITIONAL COST TO THE DEPARTMENT.

THE CONTRACTOR SHALL CONTACT THE DISTRICT ONE TRAFFIC CONTROL SUPERVISOR AT (847)705-4470 A MINIMUM OF 72 HOURS IN ADVANCE OF BEGINNING WORK.

THE CONTRACTOR SHALL ALWAYS KEEP ACCESS OPEN TO THE SIDEWALK ON ONE SIDE OF THE BRIDGE DURING CONSTRUCTION.

THE ENGINEER SHALL CONTACT PATRICE HARRIS, AREA TRAFFIC FIELD ENGINEER, AT (708)597-9800 A MINIMUM OF TWO (2) WEEKS PRIOR TO THE PLACEMENT OF PERMANENT PAVEMENT MARKINGS.

THESE PLANS HAVE BEEN PREPARED FROM NOTES RECEIVED FROM THE BUREAU OF MAINTENANCE BRIDGE INSPECTORS.

THE CONTRACTOR SHALL BE REQUIRED TO PROVIDE ACCESS TO ABUTTING PROPERTY AT ALL TIMES DURING THE CONSTRUCTION OF THIS PROJECT.

DO NOT SCALE PLANS FOR CONSTRUCTION DIMENSIONS.

THE CONTRACTOR SHALL OBTAIN COAST GUARD APPROVAL FOR ANY WORK THAT MAY INTERFERE WITH NAVIGATIONAL OPERATIONS OF THE NAVIGABLE WATERS. A WORK PLAN SHALL BE PREPARED BY THE CONTRACTOR, REVIEWED AND APPROVED BY THE ENGINEER AND BE SUBMITTED BY THE ENGINEER TO THE COAST GUARD AT THE ADDRESS LISTED BELOW FOR APPROVAL.

BRIDGE ADMINISTRATOR US COAST GUARD NINTH COAST GUARD DISTRICT 1240 E. NINTH ST CLEVELAND, OH 44199-2060


USER NAME = pyrzanowskirb	DESIGNED -	REVISED -
	DRAWN -	REVISED -
PLOT SCALE = 100.0000 ' / in.	CHECKED -	REVISED -
PLOT DATE = 4/12/2018	DATE -	REVISED -

STATE OF ILLINOIS
DEPARTMENT OF TRANSPORTATION

SCALE:

INDEX OF SHEETS, STATE STANDARDS						F.A.P. RTE.	SEC	TION	COUNTY	TOTAL SHEETS	SHEET NO.
	AND GENERAL NOTES						1515	-B-R-1	COOK	9	2
		AITD (JEHENAL I						CONTRAC	T NO. 62	2G25
	SHEET	OF	SHEETS	STA.	TO STA.						

	SUMMARY OF QUANTITIES	Office State	CONSTRUCTION TYPE CODE					E 0047 SUMMARY				MARY OF QUANTITIES			CONSTRUCTION TYPE CODE					
CODE NO	ITEM	UNIT	TOTAL	0047 016-0315	0047 016-0991					CODE NO	· · · · · · · · · · · · · · · · · · ·	ITEM	UNIT	TOTAL	S	manus manus parket property of the street pro				
50300225	CONCRETE STRUCTURES	CU YD	5.0	1.8	3.2						:									
50800205	REINFORCEMENT BARS, EPOXY COATED	POUND	870	410	460						· · · · · · · · · · · · · · · · · · ·									
67000400	ENGINEER'S FIELD OFFICE. TYPE A	CAL MO	6	3	3			The state of the s												
To be the second													48 							
67100100	MOBILIZATION	L SUM	1	0.5	0. 5															
70102630	TRAFFIC CONTROL AND PROTECTION, STANDARD 701601	L SUM	1	0. 5	0. 5															
70102640	TRAFFIC CONTROL AND PROTECTION, STANDARD 701801	L SUM	1	0. 5	0. 5												•			
Z0001905	STRUCTURAL STEEL REPAIR	POUND	4740	1130	3610															
Z0030850	TEMPORARY INFORMATION SIGNING	SO FT	51.4	25. 7	25. 7								The state of the s							
											<u>:</u> :									
											,									
4.00																				
											:									
FILE NAME =	USER NAME = pyrzonowskirb USER NAME = pyrzonowskirb USER NAME = pyrzonowskirb USER NAME = pyrzonowskirb	DESIGNED -	**************************************	REVISED REVISED			variable to the state of the st	STA	ATE OF	ILLINOIS						F.A.P. RTE. 348	SECTI 1515-E	ON	COUNTY TO SHE	OTAL SHEET EETS NO. 9 3
	PLDT SCALE = 100,0000 ' / In,	CHECKED - Date -		REVISED REVISED	-		D	EPARTMEN	NT OF T	RANSPORTA	TION	SCALE: SHEE	SUMMARY OF QUANT TOO. OF SHEETS S		TO STA.	3.70			CONTRACT NO	



GENERAL NOTES

All structural steel shall conform to AASHTO Classification M-270 Gr. 36, unless otherwise noted.

Fasteners shall be high strength bolts. Bolts $^{7}8''\phi$, open holes $^{15}16''\phi$, unless otherwise noted.

Reinforcement bars designated (E) shall be epoxy coated.

Plan dimensions and details relative to existing plans are subject to nominal construction variations. The Contractor shall field verify existing dimensions and details affecting new construction and make necessary approved adjustments prior to construction or ordering of materials. Such variations shall not be cause for additional compensation for a change in scope of the work, however, the Contractor will be paid for the quantity actually furnished at the unit price bid for the work.

Cost of removal and re-installation of all members necessary to complete the work as detailed on the plans and as specified in the Special Provisions shall be included with Furnishing and Erecting Structural Steel.

The existing structural steel coating contains lead. The Contractor shall take appropriate precautions to deal with the presence of lead on this project.

All structural steel shall be shop painted with the inorganic zinc rich primer per AASHTO M300, Type 1. Cost included with Structural Steel Repair.



L To be removed.
Typ. ea. side.
See sheet 2 of 2.

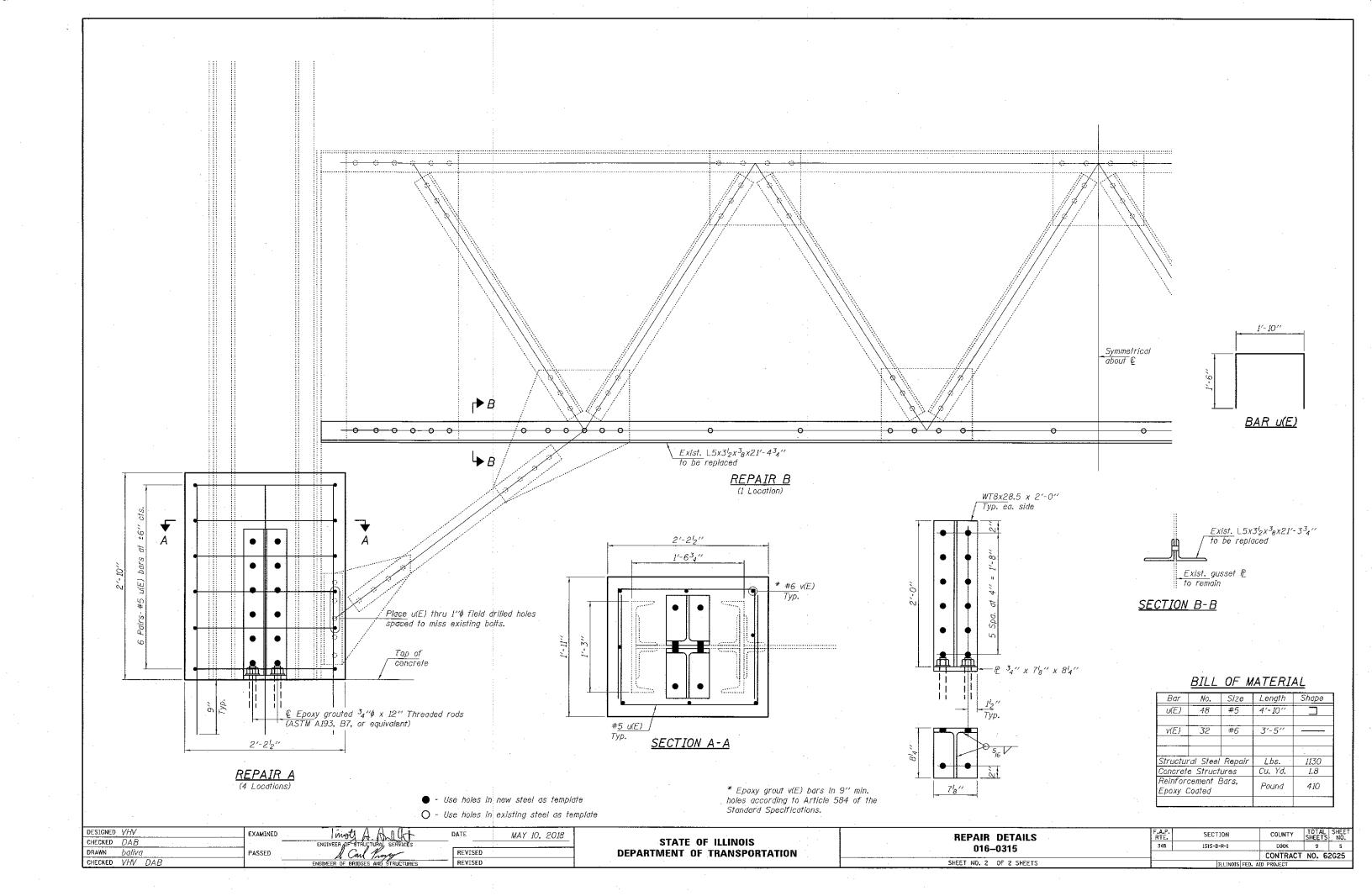
into new construction

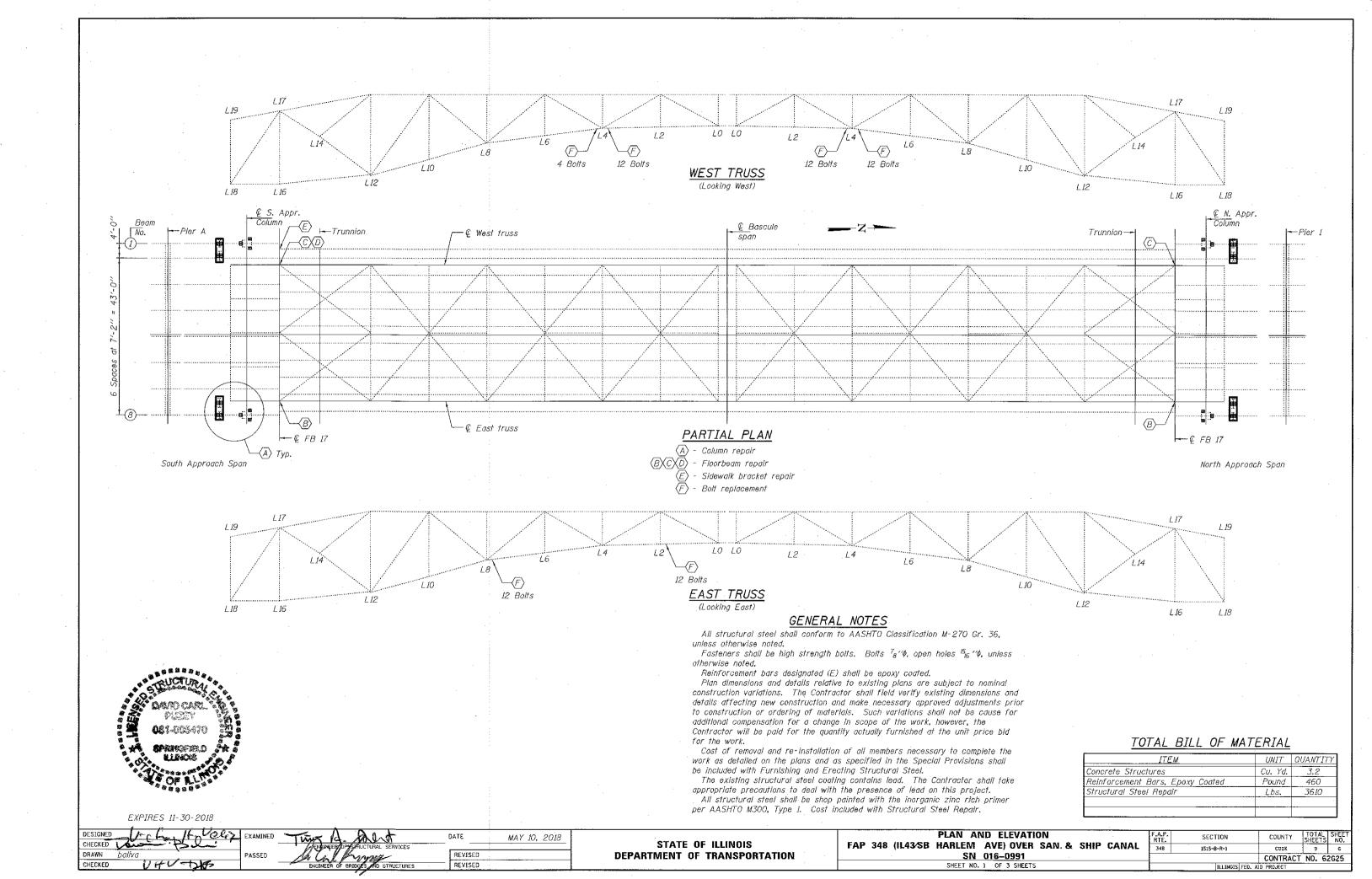
TOTAL BILL OF MATERIAL

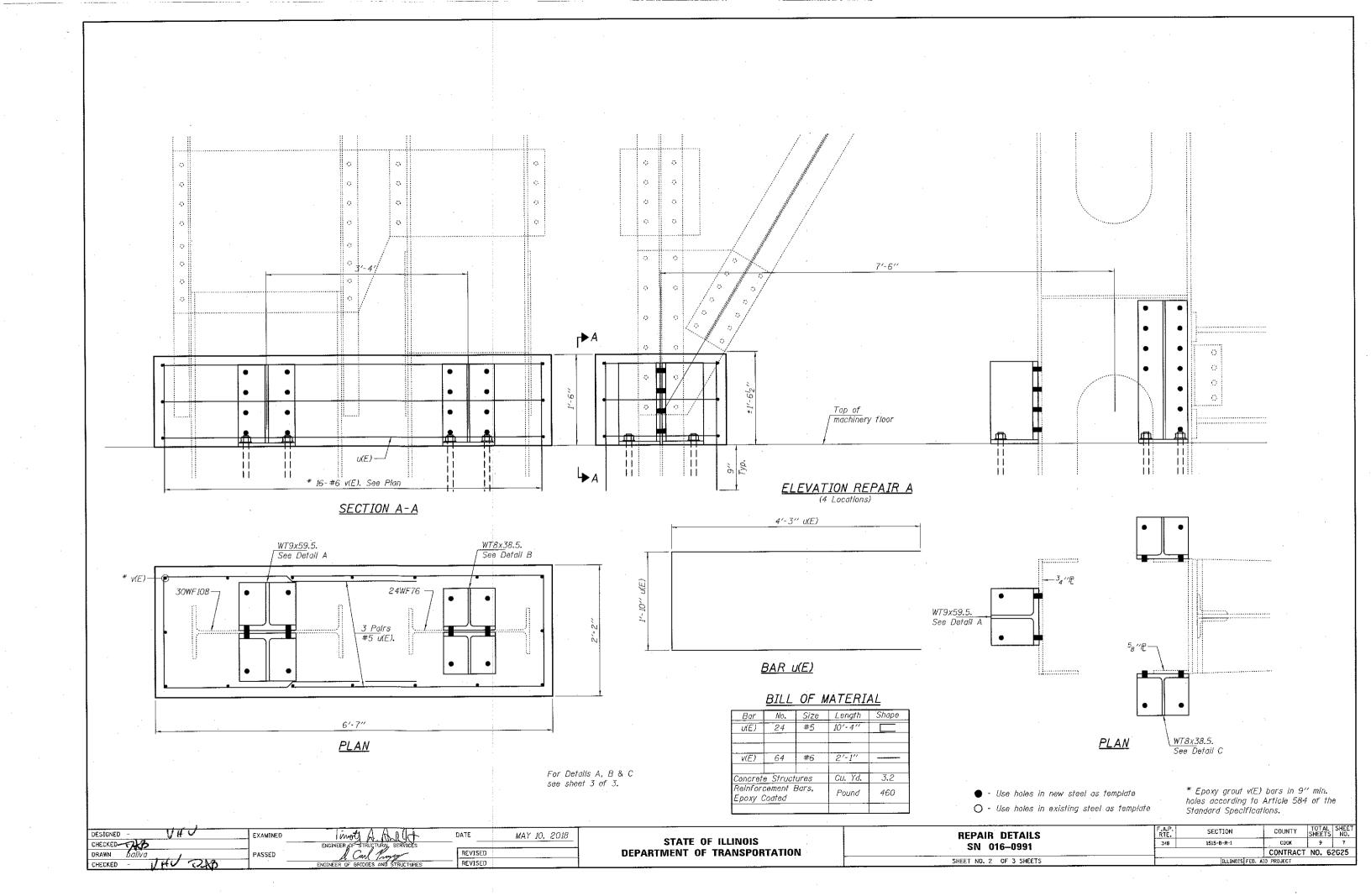
ITEM	UNIT	QUANTITY
Concrete Structures	Cu. Yd.	1.8
Reinforcement Bars, Epoxy Coated	Pound	410
Structural Steel Repair	Lbs.	1130

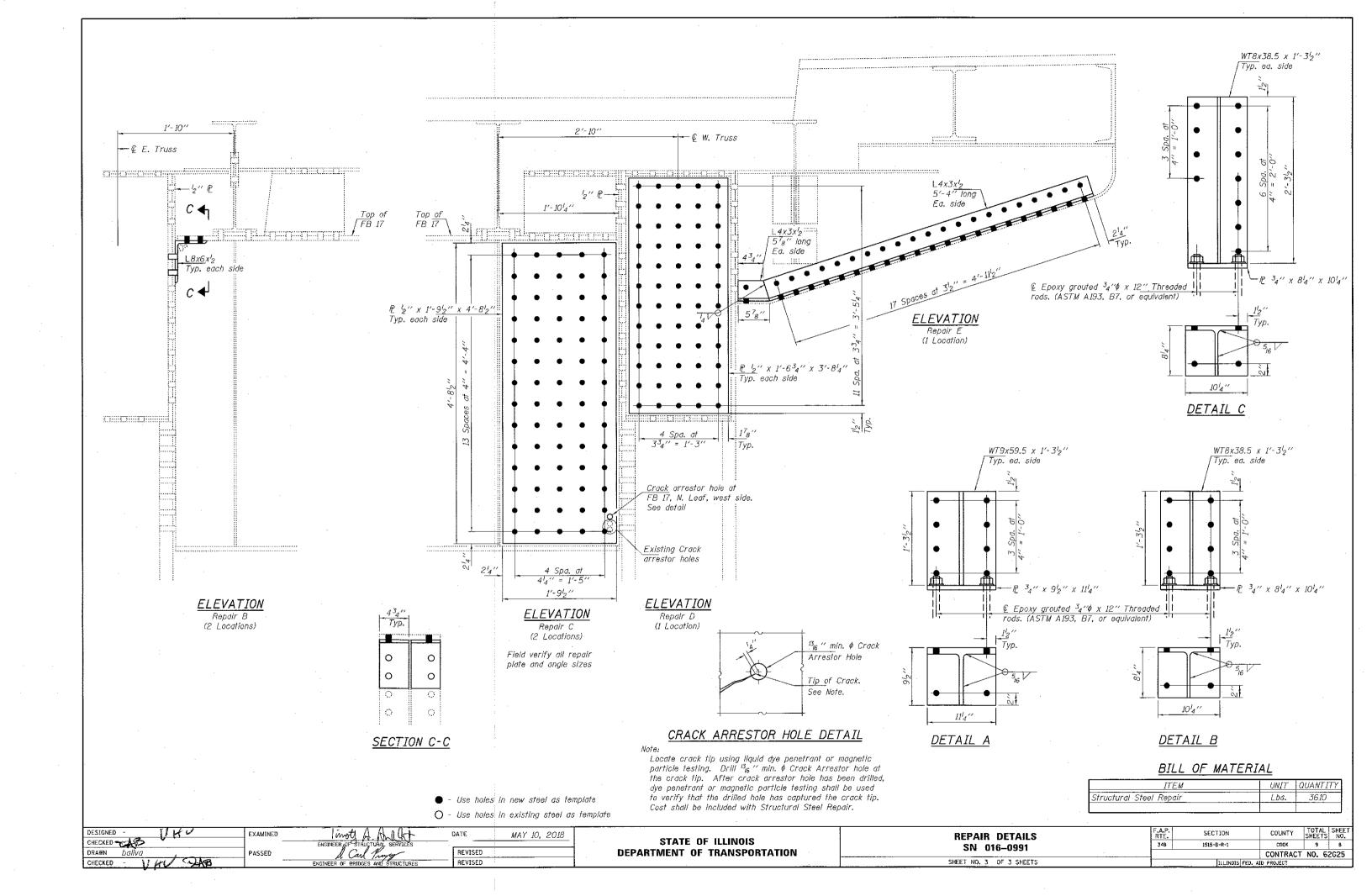
EXPIRES 11-30-2018

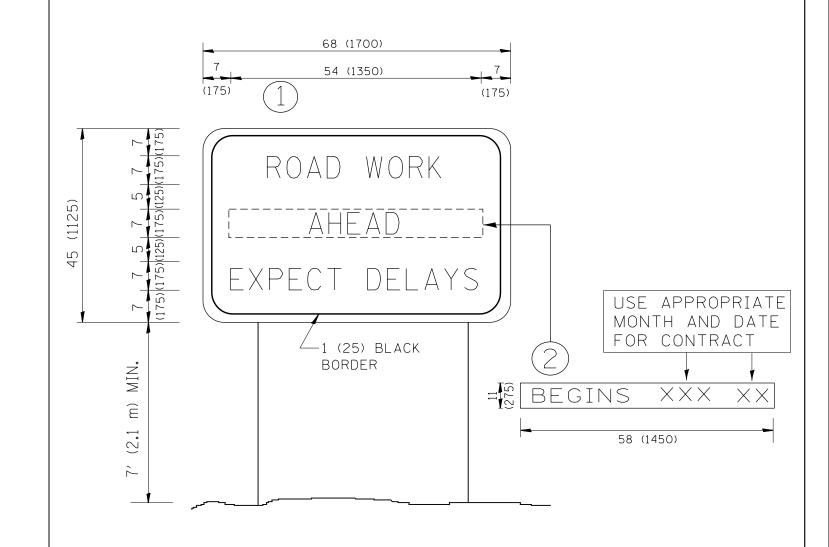
LOCATION PLAN TOTAL SHEET NO. 9 4 EXAMINED DATE SECTION MAY 10, 2018 STATE OF ILLINOIS NB IL 43 (HARLEM AVENUE) OVER SAN. & SHIP CANAL 34B 1515-B-R-1 COOK DRAWN PASSED REVISED **DEPARTMENT OF TRANSPORTATION** SN 016-0315 CONTRACT NO. 62G25 SHEET NO. 1 OF 2 SHEETS TH INDIS FED. ATD PROJECT











NOTES:

- 1. USE BLACK LETTERING ON ORANGE BACKGROUND.
- 2. ERECT SIGNS IN ADVANCE OF THE LOCATION FOR THE "ROAD CONSTRUCTION AHEAD" SIGN AT LOCATIONS AS DIRECTED BY THE ENGINEER.
- 3. ERECT SIGN (1) WITH INSTALLED PANEL (2) ONE WEEK PRIOR TO THE START OF CONSTRUCTION.
- 4. REMOVE PANEL (2) SOON AFTER THE START OF CONSTRUCTION.
- 5. SEE SPECIAL PROVISION FOR "TEMPORARY INFORMATION SIGNING" FOR ADDITIONAL INFORMATION.
- 6. ONE SIGN ASSEMBLY EQUALS 25.70 SQ. FT. (2.3 SQ. M.)
- 7. SHALL BE PAID FOR AS TEMPORARY INFORMATION SIGNING.

ALL DIMENSIONS ARE IN INCHES (MILLIMETERS) UNLESS OTHERWISE SHOWN.

USER NAME = pyrzanowskirb	DESIGNED -	REVISED -	R. MIRS 09-15-97	STATE OF ILLINOIS DEPARTMENT OF TRANSPORTATION		ARTERIAL ROAD		F.A.P. RTE.	SECTION	COUNTY	TOTAL SHEETS	SHEET NO.
 PLOT SCALE = 100.0000 '/ in.	Igr DRAWN -ta\Design\2018\016-0464\CADData\ CHECKED -	DeREMISED Store	dgn R. MIRS 12-11-97 T. RAMMACHER 02-02-99			INFORMATION SIGN	348	1515-B-R-1	СООК	9	9	
PLOT DATE = 4/12/2018	DATE -	REVISED -	C. JUCIUS 01-31-07	DEPARTMENT OF TRANSPORTATION	SCALE: NONE	SHEET NO. 1 OF 1 SHEETS STA.	TO STA.	FED. ROA	TC-22 D DIST. NO. 1 ILLINOIS FED. A	CONTRACT ID PROJECT	T NO. 6	:G25