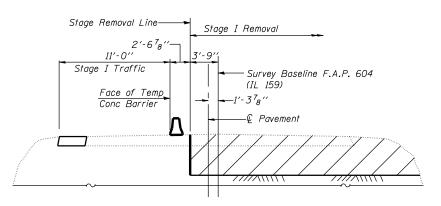
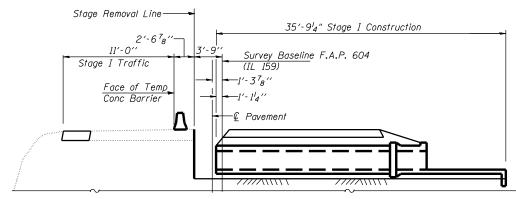
ROUTE NO.	SECTION	COUNTY		TOTAL SHEETS	SHEET NO.	SHEET NO. 2
FAP 604	•	MACOUPIN		231	111	4 SHEETS
FED. ROAD DIST. NO. 7		ILLINOIS	FED. AID PROJECT-			

*14R; 115RS-2; 116RS-4; 101RS-2



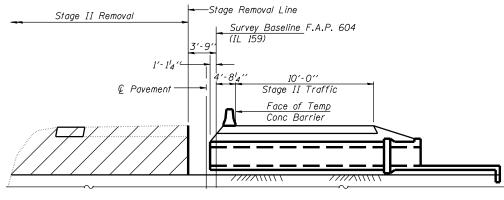
STAGE I REMOVAL ELEVATION

(Looking South) (Dim. at Right L's)

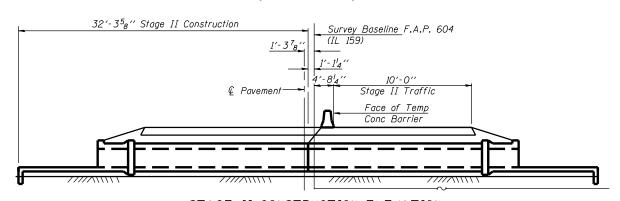


STAGE I CONSTRUCTION ELEVATION

(Looking South) (Dim. at Right L's)



STAGE II REMOVAL ELEVATION



STAGE II CONSTRUCTION ELEVATION

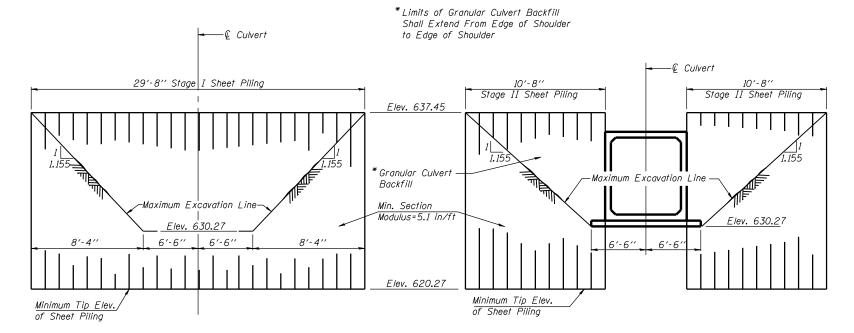
(Looking South) (Dim. at Right L's)

DATE : SDATES

NAME : SFILELS

SCALE : SSCALES

NAME : SUSERS

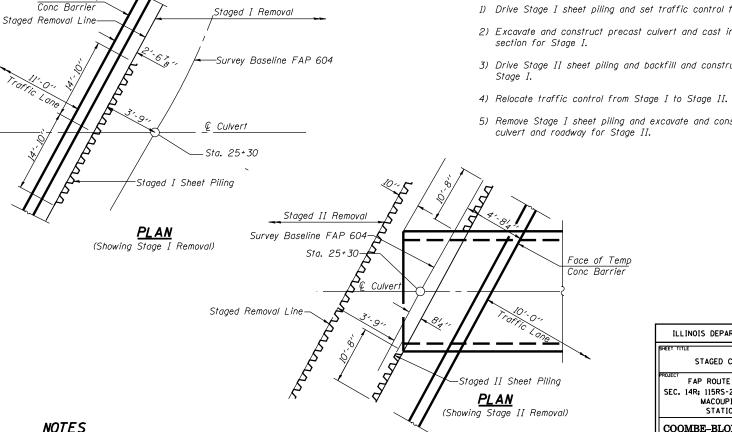


STAGE I TEMPORARY SHEET PILING DETAIL

STAGE II TEMPORARY SHEET PILING DETAIL

SEQUENCE OF CONSTRUCTION

- 1) Drive Stage I sheet piling and set traffic control for Stage I Removal.
- 2) Excavate and construct precast culvert and cast in place end section for Stage I.
- 3) Drive Stage II sheet piling and backfill and construct pavement for Stage I.
- 5) Remove Stage I sheet piling and excavate and construct precast



Face of Temp

Hatched areas indicate areas of pavement and shoulder removal and excavation for culvert construction.

STAGED CONSTRUCTION DETAILS FAP ROUTE 604 (IL 159) SEC. 14R; 115RS-2; 116RS-4; 101RS-2 MACOUPIN COUNTY

ILLINOIS DEPARTMENT OF TRANSPORTATION

STATION 25+30 COOMBE-BLOXDORF P.C.

Engineers / Land Surveyors Springfield, Illinois Design Firm License No. 184-002703