06-16-2017 LETTING ITEM 031

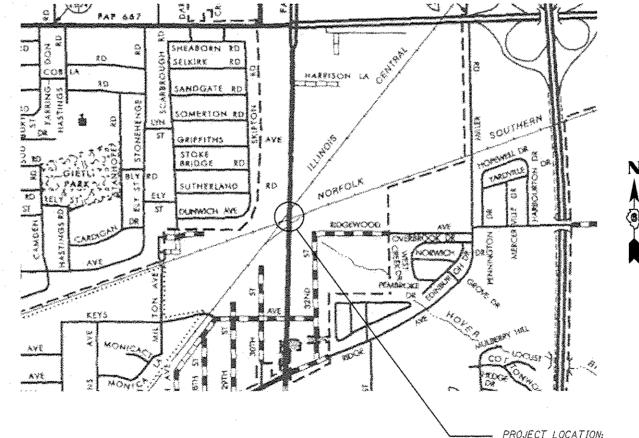
FOR INDEX OF SHEETS, SEE SHEET NO. 2

STATE OF ILLINOIS DEPARTMENT OF TRANSPORTATION

PROPOSED HIGHWAY PLANS

FAP ROUTE 668 (IL 29, DIRKSEN PKWY) SECTION (28) BDR, BJR PROJECT NHPP-0668(008) BRIDGE DECK PATCHING SANGAMON COUNTY

C-96-036-17



NET LENGTH = 410 FT. = 0.078 MILE

PROJECT LOCATION: SN 084-0073 & 084-0178 DIRKSEN PKWY OVER NS RR & ICC RR 0.4 MI SOUTH OF SANGAMON AVE N39.824748° W89.605023°

J.U.L.I.E. Joint Utility Location information for excavation 1–800–892–0123 Or 811

CONFORM TO STANDARD SCALES. IN MAKING MEASUREMENTS

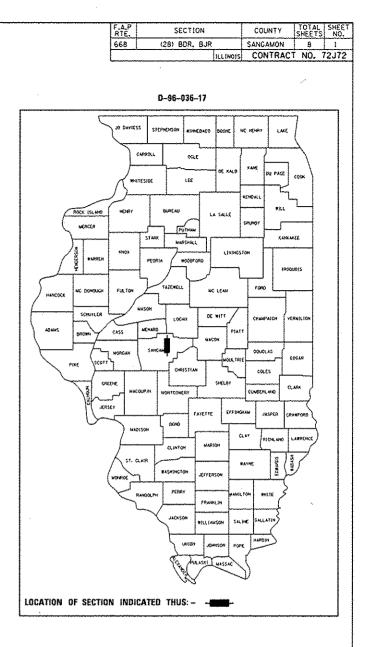
FULL SIZE PLANS HAVE BEEN PREPARED USING STANDARD


ENGINEERING SCALES, REDUCED SIZED PLANS WILL NOT

ON REDUCED PLANS, THE ABOVE SCALES MAY BE USED.

BRIDGE MAINTENANCE ENGINEER: BRANDON DUDLEY (217) 785–9290 DESIGNER: BEN WHELAN

CONTRACT NO. 72J72





PRINTED BY THE AUTHORITY OF THE STATE OF ILLINOIS

INDEX OF SHEETS

HIGHWAY STANDARDS

001001-02

001006 701101-05

701106-02 701601-09 701901-06

- 1 COVER SHEET
- 2 INDEX. STANDARDS, GENERAL NOTES, & SUMMARY OF QUANTITIES
- 3-4 TRAFFIC CONTROL PLAN
- 5-8 BRIDGE PLANS
- IC CUNTRUL FLAN
- 5-8 BRIDGE FLANS

GENERAL NOTES:

FULL DEPTH PATCHES SHOWN ON THE PLAN SHEETS IDENTIFY AREAS WHERE THE POTENTIAL FOR FULL DEPTH PATCHES IS GREATER. THE CONTRACTOR SHALL NOT INTENTIONALLY REMOVE SOUND CONCRETE IN ORDER TO MAKE PATCHES FULL DEPTH.

THE PATCH SIZES AND LOCATIONS SHOWN ON THE PLAN SHEETS ARE ESTIMATED. THE FINAL PATCH LOCATIONS SHALL BE DETERMINED BY THE ENGINEER IN THE FIELD.

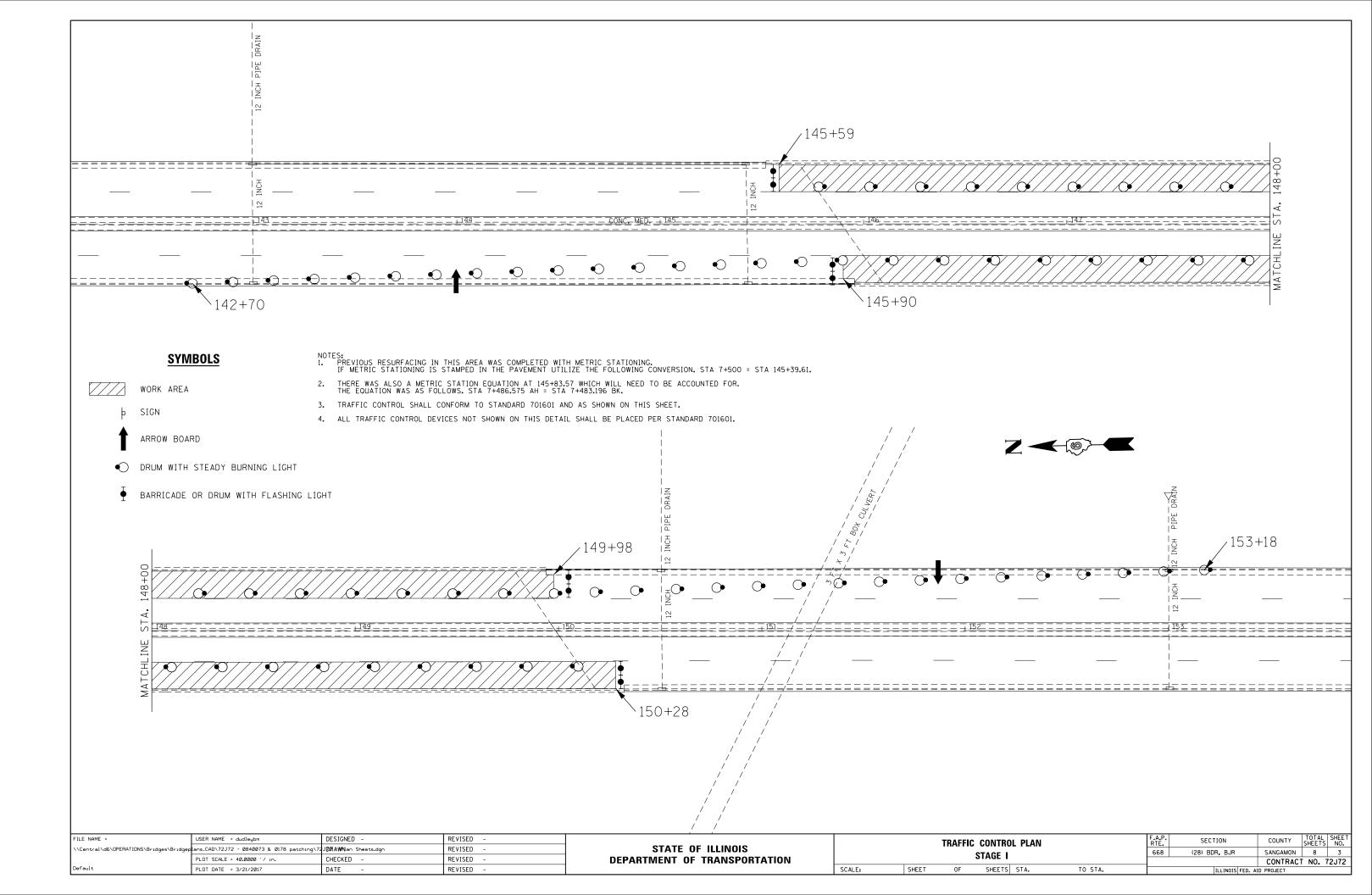
FULL DEPTH PATCHES REMAINING OPEN OVERNIGHT SHALL BE COVERED WITH STEEL PLATES. THE COST OF FURNISHING, SETTING, AND REMOVING STEEL PLATES SHALL BE INCLUDED IN THE BID PRICE FOR 'DECK SLAB REPAIR (FULL DEPTH)' OF THE RESPECTIVE TYPE.

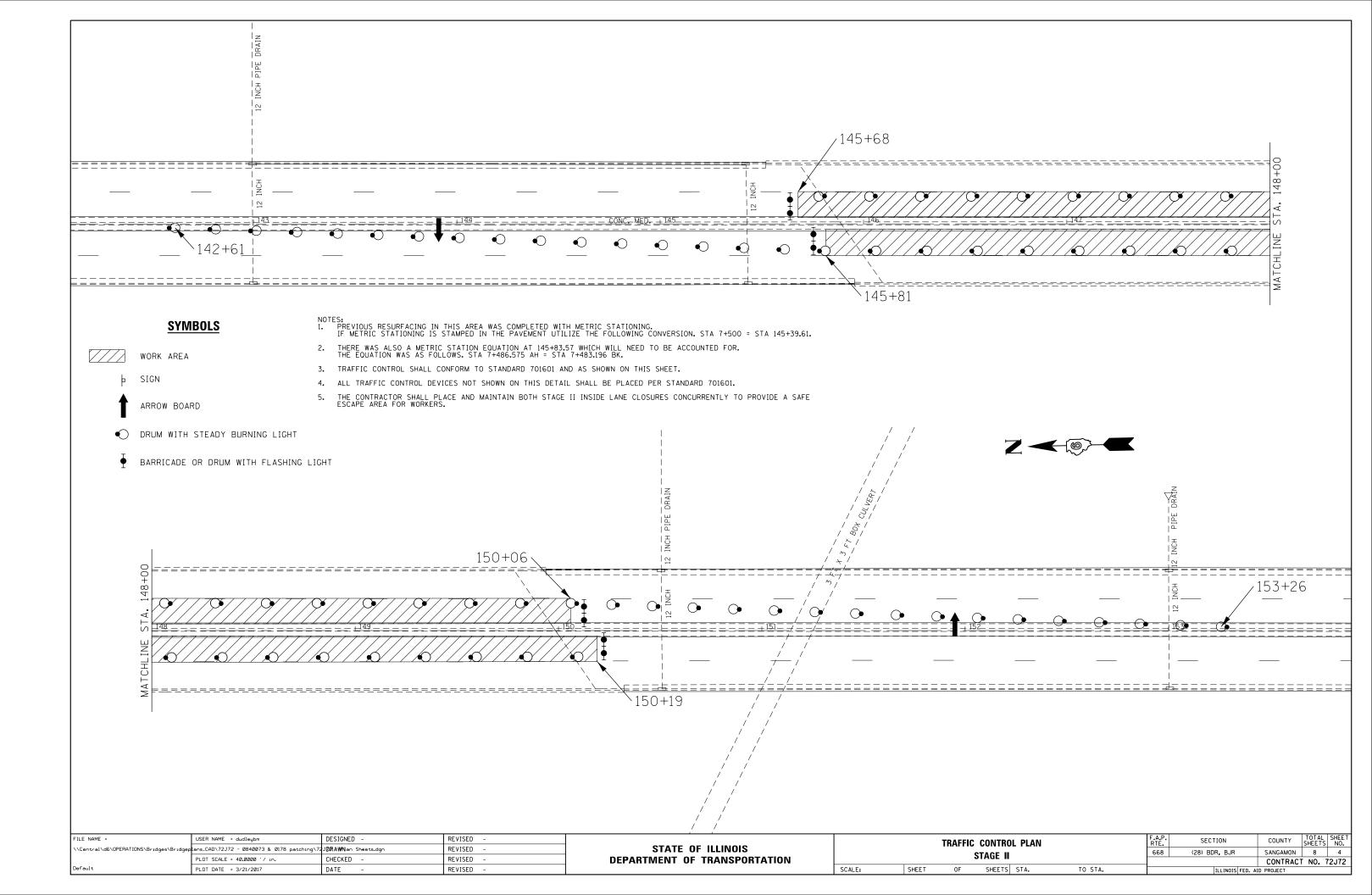
	STATE OF ILLINOIS DEPARTMENT OF TRANSPORTATION DIVISION OF HIGHWAYS DISTRICT 6
EX/	AMINED March 62/ 20 17 March 62/ 20 17 March Majorungun Engineer of operations
EX/	AMINED MAICH 10 20_17 Man Andream Mengineer of project implementation
EX	AMINED March 10 2017 August P. May ENGINEER OF PROGRAM DEVELOPMENT

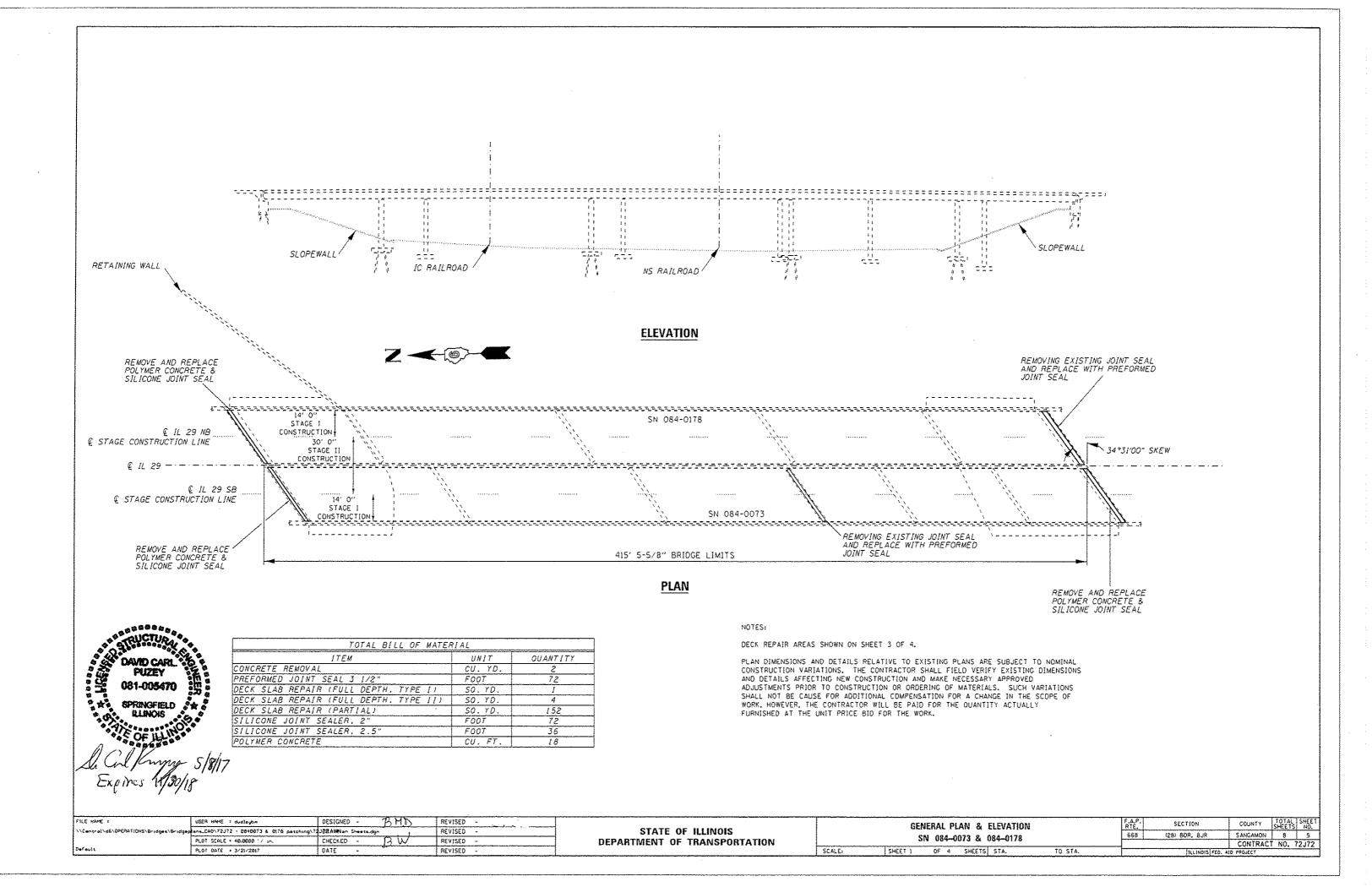
			Г	PPS NO.
			F	6-01021-0000
			m	80% FEDERAL
				20% STATE
		<u> </u>	T	BRIDGE
CODE			TOTAL	0014
NO.	ITEM	UNIT	QUANTITY	URBAN
50102400	CONCRETE REMOVAL	CU YD	2	2
52000040	PREFORMED JOINT SEAL 3 1/2"	FOOT	72	72
67100100	MOBILIZATION	L SUM	1	1
70102630	TRAFFIC CONTROL AND PROTECTION, STANDARD 701601	L SUM	1	1
	· · · · · · · · · · · · · · · · · · ·			
x7200201	WIDTH RESTRICTION SIGNING	L SUM	1	1
0 55 5 5 5 5 5 5 5 5 5 5 5 5 5 5 5 5 5				
20016001	DECK SLAB REPAIR (FULL DEPTH, TYPE I)	SO YD	1	1
70010000				
20016002	DECK SLAB REPAIR (FULL DEPTH, TYPE II)	SO YD	4	4
20016200	DECK SLAB REPAIR (PARTIAL)	SQ YD	152	152
20021908	SILICONE JOINT SEALER. 2"	FOOT	72	72
	<u> </u>	· ·		·····
20021912	SILICONE JOINT SEALER, 2.5"	FOOT	36	36
				······
20041895	POLYMER CONCRETE	CU FT	18	18
20048665	RAILROAD PROTECTIVE LIABILITY INSURANCE	L SUM	1	1
				Andrew 1111
				\
	······································			****
	· · · · · · · · · · · · · · · · · · ·			
	<u> </u>	· · ·		
			<u> </u>	······································

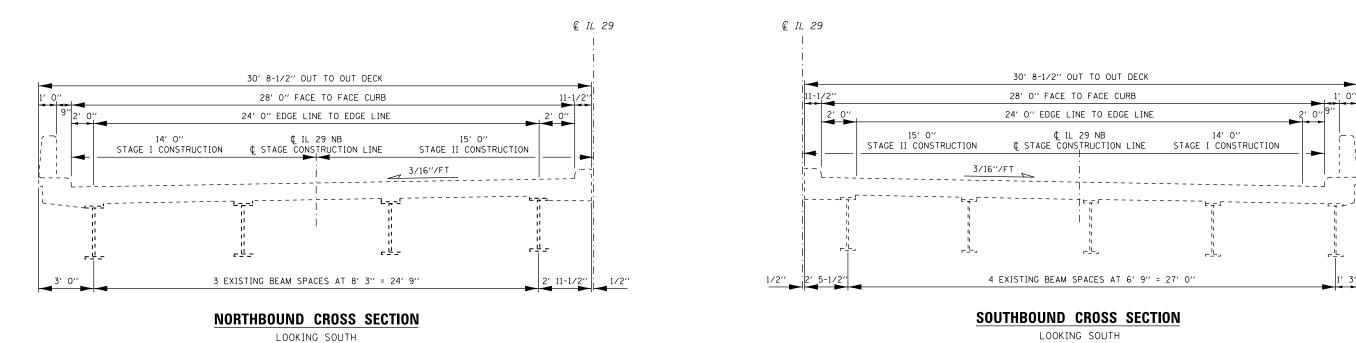
	* •• •• • • • • • • •• ••• •• •• •••••••	·····	•····	·	· · · · · · · · · · · · · · · · · · ·									Taxas Taxas
FILE NAME .	USER NAME * wholenby	DESIGNED -	REVISED -		1	INDEX OF SHI	FFTS HIG	HWAY STA	NDARDS, GENEI	145	F.A.P.	SECTION	COUNTY	SHEET NO
\\Cantral\d6\OPERAT(ONS\Bridges\Bridge	ons.CAD\72J72 - 0840073 & 0178 patching\7	JORANNian Shoetsidgn	REVISED -	STATE OF ILLINOIS							668	(28) BDR, BJR	SANGAMON	8 2
	PLOT SCALE + 40,0000 1/ in.	CHECKED -	REVISED -	DEPARTMENT OF TRANSPORTATION		NUTES, SIGNA	UNES, 8	& SUMMAR	IY OF QUANTIT	IES			CONTRAC	T NO. 72J72
Default	PLOT DATE = 3/14/2017	DATE -	REVISED -		SCALE;	SHEET	OF	SHEETS S	ΓΑ. Τ(D STA,		ILLINOIS FED.	AID PROJECT	

12

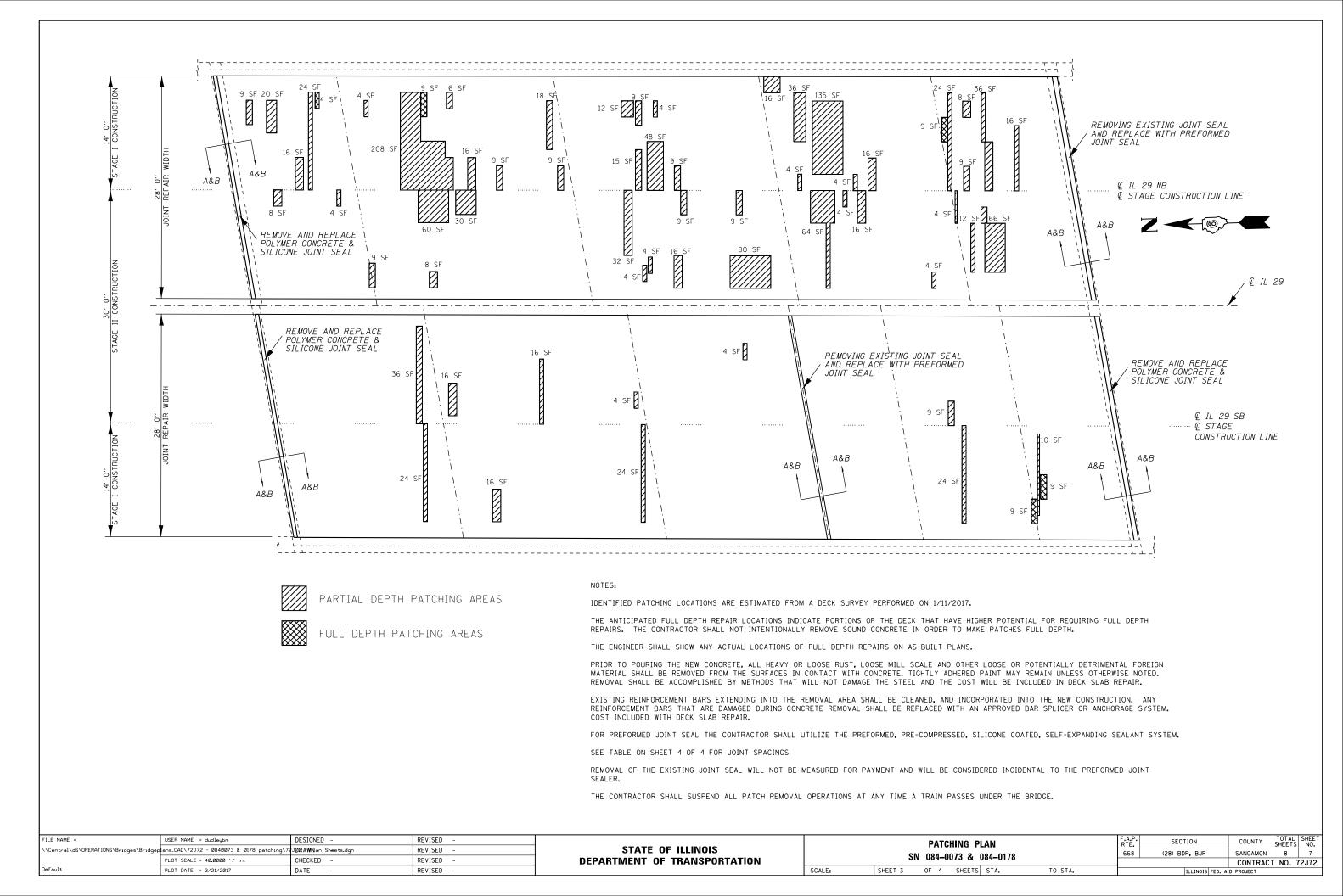


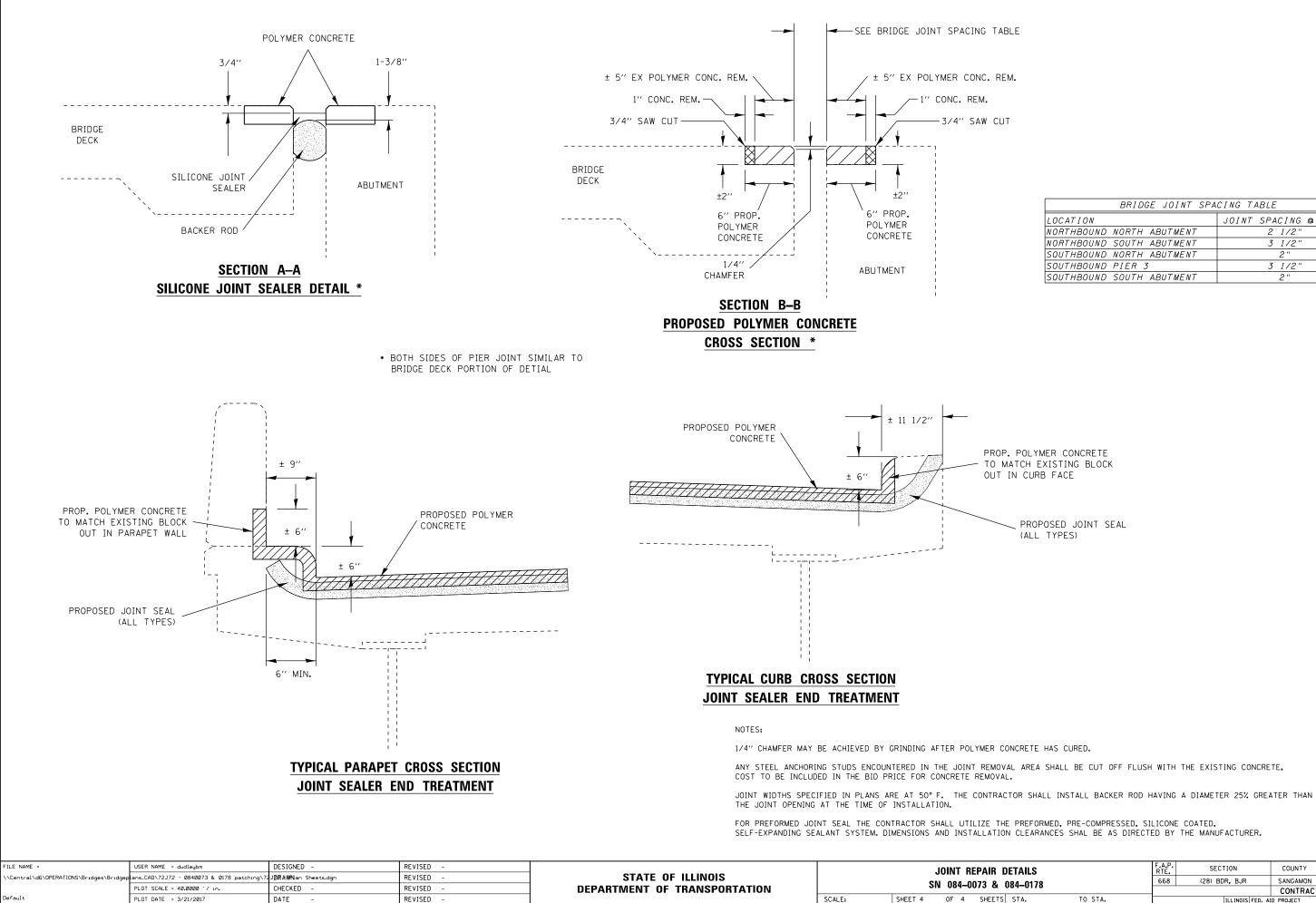






FILE	NAME =	USER NAME = dudleybm	DESIGNED -	REVISED -			CROSS SECTIONS		F.A.P.	SECTION	COUNTY TO	OTAL SHEET
\\Ce	ontral\d6\OPERATIONS\Bridges\Bridgep	ans_CAD\72J72 - 0840073 & 0178 patching\72	JDRAWNan Sheets.dgn	REVISED -	STATE OF ILLINOIS		SN 084-0073 & 084-0178		668	(28) BDR, BJR	SANGAMON	8 6
		PLOT SCALE = 40.0000 '/ in.	CHECKED -	REVISED -	DEPARTMENT OF TRANSPORTATION		3N 004-0073 & 004-0178				CONTRACT N	NO. 72J72
Defau	ult	PLOT DATE = 3/21/2017	DATE –	REVISED -		SCALE:	SHEET 2 OF 4 SHEETS STA.	TO STA.		ILLINOIS FED. A	ID PROJECT	





BRIDGE JOINT SPACING TABLE								
LOCATION	JOINT SPACING @ 50°F							
NORTHBOUND NORTH ABUTMENT	2 1/2"							
NORTHBOUND SOUTH ABUTMENT	3 1/2"							
SOUTHBOUND NORTH ABUTMENT	2 "							
SOUTHBOUND PIER 3	3 1/2"							
SOUTHBOUND SOUTH ABUTMENT	2 "							

PROP. POLYMER CONCRETE TO MATCH EXISTING BLOCK OUT IN CURB FACE

> PROPOSED JOINT SEAL (ALL TYPES)

DETAILS 084–0178		SECTION	COUNTY	TOTAL SHEETS	SHEET NO.	
		(28) BDR, BJR	SANGAMON	8	8	
			CONTRACT	T NO. 7	72J72	
TS STA. TO STA.	ILLINOIS FED. AID PROJECT					