### 06-16-2017 LETTING ITEM 214

# STATE OF ILLINOIS

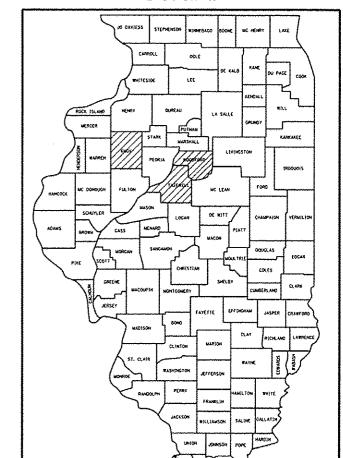
### VARIOUS ILLINOIS CONTRACT NO. 68050

SECTION

VARIOUS

### \* TOTAL SHEETS 19-2=17

### D-94-017-17



### DESCRIPTION OF WORK

LOCATION 2

**LOCATION 1** 

**LOCATION 19** 

LOCATION 5 **LOCATION 4** LOCATION 3 **LOCATION 6** 

**LOCATION 7** 

**LOCATION 8** 

CURED-IN-PLACE PIPE LINERS AT VARIOUS LOCATIONS THROUGHOUT DISTRICT FOUR IN KNOX, TAZEWELL AND WOODFORD COUNTIES.

LOCATION OF SECTION INDICATED THUS: - ZZZZ

# DEPARTMENT OF TRANSPORTATION

PRINTED BY THE AUTHORITY OF THE STATE OF ILLINOIS

# DEPARTMENT OF TRANSPORTATION

**DIVISION OF HIGHWAYS** 

# **PROPOSED**

HIGHWAY PLANS

**ROUTE: VARIOUS ROUTES SECTION: D4 CULVERT LINING 2017** PROJECT CONTRACT MAINTENANCE

TAZEWELL&KNOX COUNTIES

### TRAFFIC DATA & DESIGNATION

701428-01

701456-04

701901-06

INDEX OF SHEETS \*

2.

**COVER SHEET** 

5.-(4 TYPICAL SECTIONS

**HIGHWAY STANDARDS** 

701201-04 701400-09

701406-11

701421-08

SUMMARY OF QUANTITIES SCHEDULES OF QUANTITIES

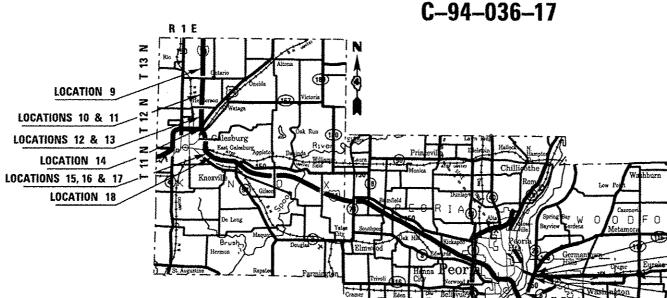
I-74 LINE DIAGRAM KNOX COUNTY

\* SHEETS IS & 19 WERE DELETED

GENERAL NOTES, COMMITMENTS, JOB SPECIFIC NOTES

IL 116 /US 24 /US 150 LINE DIAGRAM TAZEWELL COUNTY IL-98 AND I-155 LINE DIAGRAM TAZEWELL COUNTY

ADT	SU	MU
IL 1	16 (2015)	Tazewell Co
	Other A	Arterial
1,200	5.00%	0.83%
IL 116/	US 24 (2)	015) Tazewell Co
	Other /	Arterial
4,050	2.47%	1.48%
1L-9	8 (2015)	Tazewell Co
	Other /	Arterial
4,250	3.53%	0.94%
US 24	(2015) V	VOODFORD Co
	Other /	Arterial
6,900	2.75%	4.35%
	-74 (2015	) Knox Co
		STATE
17,000	29.78%	5.37%
1-1:	5 (2015)	Tazewell Co
	INTER	STATE
17,400	8,62%	3.74%





ENGINEERING SCALES. REDUCED SIZED PLANS WILL NOT CONFORM TO STANDARD SCALES. IN MAKING MEASUREMENTS ON REDUCED PLANS, THE ABOVE SCALES MAY BE USED.

JOINT UTILITY LOCATION INFORMATION FOR EXCAVATION 1-800-892-0123

OR 811

PROJECT ENGINEER CHRISTOPHER MAUSHARD (309) 671-3453 PROJECT MANAGER MIKE MOHAMED (309) 671-3462

CONTRACT NO. 68D50 CATALOG NO. 035448-00D

NET LENGTH = N/A

GROSS LENGTH = N/A

REV

### COMMITMENTS

COMMITMENTS ARE NOT TO BE ALTERED WITHOUT THE WRITTEN APPROVAL OF ALL PARTIES TO WHICH THE COMMITMENT WAS MADE.

NO COMMITMENTS HAVE BEEN MADE ON THIS PROJECT

### **GENERAL NOTES**

### ORDERING LENGTH CONFIRMATION - DRAINAGE ITEMS

THE CONTRACTOR SHALL CONSULT WITH THE ENGINEER IN REGARD TO THE EXACT LENGTH OF BOXPIPE CULVERTS, STORM SEWERS, AND/OR PIPE DRAINS REQUIRED PRIOR TO ORDERING THESE ITEMS.

### JOB SPECIFIC NOTES

### TRAFFIC CONTROL FOR SIGNIFICANT ROUTES

THERE SHALL BE NO LANE CLOSURES FOR THE FOLLOWING LOCATIONS MORE THAN THREE DAYS PER PROJECT.

LANE	ROUTE	COUNTY	LOCATION NO.
NORTHBOUND	I-155	TAZEWELL	7
WESTBOPUND	US-24	TAZEWELL	5
OFF JOB LIMITS (CAUTION)	IL-98	TAZEWELL	8

### **CULVERTS LOCATIONS VERIFICATION**

RESIDENT ENGINEER SHALL VERIFY ALL CULVERTS LOCATIONS WITH MAINTENANCE ENGINEER, BEFORE ANY WORK IS DONE.

·····	9+199
RTE 1	<del></del>
·····	16 EB TO RTE 2
7518/51	
75.415.	
LEVVEL	L COUNTY
STA.	293+00
STA.	330+00
,	L COUNTY
STA.	84+00
	<del> </del>
<del></del>	COUNTY
STA.	73+00
EWELL	COUNTY
STA.	136+82
VOX CO	OUNTY
STA.	289+69
STA.	26+45
STA.	26+45
STA.	132+45
STA.	132+45
STA.	625+00
STA.	375+36
STA.	47+53
STA.	374+60
STA.	426+85
Ī	
	STA.  STA.

OF TRANSPORTATION

SCALE:

FILE NAME :	USEN NAME = aubraygs	DESTUNED -	KEAIDER -	
2017 DL - Culvert Lining,dgn		DRAWN -	REVISED -	STATE OF ILLINOIS
	PLOT SCALE = 188,0000 1/ 10.	CHECKED -	REVISED -	DEPARTMENT OF TRANSPORT
Defauls	PLOT DATE = 4/7/2017	DATE -	REVISEO -	

						RTE.	SECTION	COUNTY	SHEETS	
COMMITME	NIS, GEN	ERAL	NOTES,	JOB SPECIFIC	NOTES	VAR.	VARIOUS	VARIOUS	19	2
	~ <del>~~</del> ~~				~			CONTRACT	NO. 6	8D50
SHEE	f 1 OF	1	SHEETS S	TA.	TO STA.		ILLINOIS FED. AI	PROJECT		

550194

	SUMMARY	OF QUAN	NTITIES			
CODE NO	PAY ITEM	UNIT	TOTAL QUANTITY	70004 TAZEWELL 100% STATE	<i>00 04</i> KNOX 100% STATE	: .
				URBAN	ULBAN	
X0326659	CURED-IN-PLACE PIPE LINER, 18"	FOOT	52	52		
X0326662	CURED-IN-PLACE PIPE LINER, 24"	FOOT	830	560	270	
X0326663	CURED-IN-PLACE PIPE LINER, 30"	FOOT	750	750		
X0326664	CURED-IN-PLACE PIPE LINER, 36"	FOOT	936		936	
X0327789	CURED-IN-PLACE PIPE LINER, 60"	FOOT	200	200		
67100100	MOBILIZATION	L SUM	1	0.5	0.5	
70100310	TRAFFIC CONTROL AND PROTECTION, STANDARD 701421	L SUM	1	-		
70100450	TRAFFIC CONTROL AND PROTECTION, STANDARD 701201	L SUM	1	1.		
70100700	TRAFFIC CONTROL AND PROTECTION, STANDARD 701406	L SUM	1	0.4	0.6	
70100825	TRAFFIC CONTROL AND PROTECTION, STANDARD 701456	L SUM	1	0.7	0.3	

(0)

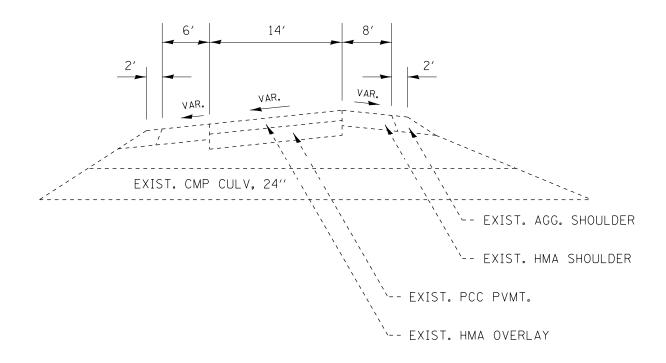
FILE NAME :	USER NAME : aub-auge	DESIGNED -	REVISED -								F.A.	SECTION	COUNTY	TOTAL SHEE	,Ŧ
2017 DL - Culvert Lining.dgn		DRAWN -	REVISED -	STATE OF ILLINOIS	SUMMARY OF QUANTITIES						VAR.	VARIOUS	VARIOUS	19 3	7
\$ 1	PLOT SCALS = 160.0000 1/ in.	CHECKED -	REVISED -	DEPARTMENT OF TRANSPORTATION								······································	CONTRAC	T NO. 68050	5
Opfault	PLOT DATE = 4/7/2017	DATE -	REVISED -		SCALE:	SHEET 1	OF 1	SHEETS	STA.	TO STA.		ILLINOIS FEO.	NO PROJECT		╛

			Cl	JRED-IN-	PLACE	PIPE LINER Q	UANTITIES			
	•	LOCATION NO.	CULVERT TYPE	CULVERT SIZE	FILL HEIGHT		CURED-IN-PLACE LINER, 24"	CURED-IN-PLACE LINER, 30"	CURED-IN-PLACE LINER, 36"	CURED-IN-PLACE LINER, 60"
		111111111111111111111111111111111111111		IN	FT	FT	FT	FT	FT	FT
IL 116	TAZEWELL COUNTY	1	.,,,, ,, ,,,,,,,,,,,,,,,,,,,,,,,,,,,,,		·····	<u> </u>	<del></del>	<del></del>	<del></del>	***************************************
STA.	0+600	1	CMP	24	2.0		60			
STA.	9+199	2	CMP	60	2.5					200
RTE 116	EB TO RTE 24	3	CMP	24	8.5		200			
US 24	TAZEWELL COUNTY		······································							
STA.	293+00	4	CMP	24	37.0		170			
STA.	330+00	5	CMP	24	1,7		130			
US 150	TAZEWELL COUNTY									
STA.	84+00	6	CMP	30	13.3			150		
I-155	TAZEWELL COUNTY									
STA.	73+00	7	TRIPLE BARREL CMP	30	5.1			600		
IL 98 1	FAZEWELL COUNTY									
STA.	136+82	8	CMP	18	2.5	52				
TAZEWE	LL COUNTY SUB-TOTA	\L:				52.0	560	750		200
1-74	KNOX COUNTY									
STA.	289+69	9	CMP	36	5.1				96	
STA.	26+45	10	CMP	36	12.5				108	
STA.	26+45	11	CMP	24	24.5		110			
STA.	132+45	12	CMP	36	5.5		And the second s		87	
STA.	132+45	13	CMP	36	5,5				89	***************************************
STA.	625+00	14	CMP	36	22.5				252	,
STA.	375+36	15	CMP	36	5.5				100	
STA.	47+53	16	CMP	24	2.3		160			
STA.	374+60	17	CMP	36	5.5				96	
STA.	426+85	18	CMP	36	7.1				108	
	OUNTY SUB-TOTAL:	<u> </u>		<u></u>	<del></del>	0.0	270	0	936	0
TOTAL:						52.0	830	750	936	200

	TRAFFIC CONT	<b>ROL &amp; PROTE</b>	CTION	
LOCATION	STD. 701421	STD. 701201	STD. 701406	STD. 701456
LOCATION	LSUM	L SUM	LSUM	L SUM
TAZEWELL COUNTY	1		0.4	0.7
KNOX COUNTY			0.6	0.3
TOTAL	1	1	1	1

MOBILIZATION	ON
LOCATION	L SUM
TAZEWELL COUNTY	0.5
KNOX COUNTY	0.5
TOTAL	1

FILE NAME :	USER NAME - oubreygs	DESIGNED -	REVISED -							···	F.A.	SECTION	COUNTY	TOTAL SHEET
2017 DL - Culvers Lining,dgn		DRAWN -	REVISED -					SCHEDULES OF QUANTITIES					VARIOUS	19 4
	PLOT SCALE : 100.0000 1/ 10.	CHECKED -	REVISED -	DEPARTMENT OF TRANSPORTATION		<del></del>			,		1	**************************************	CONTRAC	T NO. 68050
Opfoult	PLOT DATE * 4/7/2017	DATE -	REVISED -		SCALE	SHEET 1	OF 1	SHEETS	STA.	TO STA.		ILLINOIS FED. A	IO PROJECT	



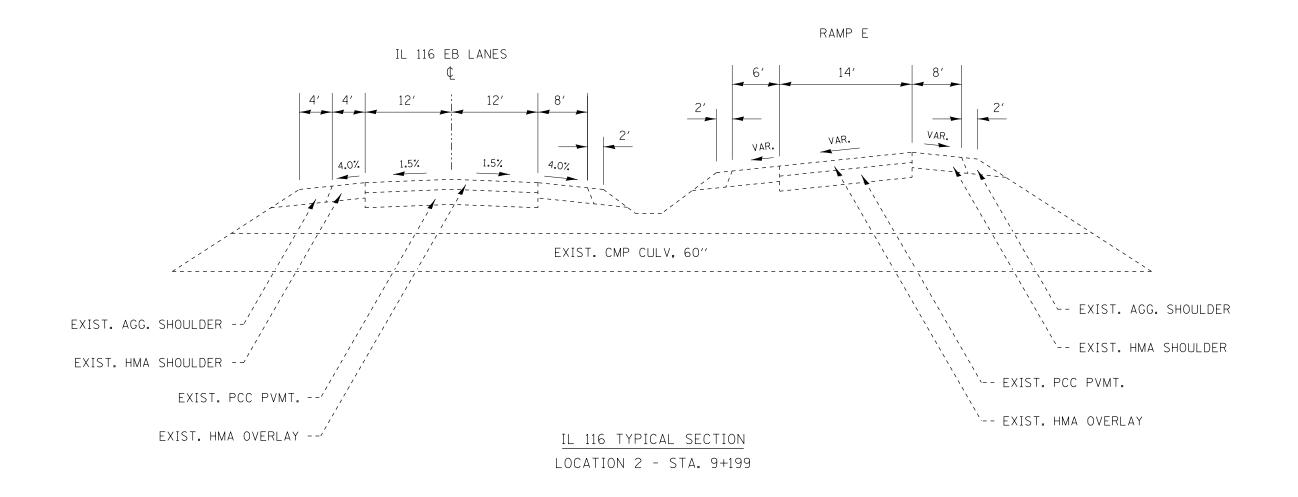
### IL 116 RAMP E TYPICAL SECTION

LOCATION 1 - STA. 0+600

### NOTES:

- \*PLEASE REFER TO THE LINE DIAGRAM FOR CULVERT LOCATIONS, SIZES AND FILL HEIGHTS
- \*\*FILL HEIGHT IS MEASURED FROM CROWN OF ROAD TO TOP OF CULVERT FOR CROSS ROAD STRUCTURES; FROM TOP OF EMBANKMENT TO TOP OF CULVERT FOR BRIDGE CONE CULVERTS.

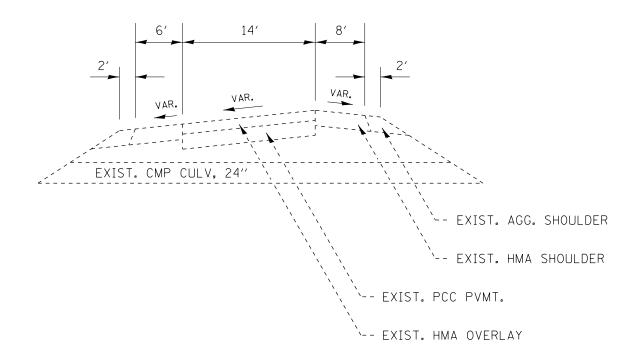
FILE NAME =	USER NAME = aubreygs	DESIGNED -	REVISED -			TYPIC	ΔI SE	CTION	S _ II	L 116 RAM	D F	F.A.	SECTION	COUNTY	TOTAL	SHEF	ĒΤ
2017 DL - Culvert Lining.dgn		DRAWN -	REVISED -	STATE OF ILLINOIS		111107	AL OL			L IIO IIAW		VAR.	VARIOUS	TAZEWELL	19	5 110.	<u>;</u> —
	PLOT SCALE = 100.0000 ' / in.	CHECKED -	REVISED -	DEPARTMENT OF TRANSPORTATION				LUCA	TION	1				CONTRAC		68D5	0
Default	PLOT DATE = 4/7/2017	DATE -	REVISED -		SCALE:	SHEET 1	OF	- 11	SHEETS	STA.	TO STA.		ILLINOIS FED	. AID PROJECT			$\rightarrow$



\*PLEASE REFER TO THE LINE DIAGRAM FOR CULVERT LOCATIONS, SIZES AND FILL HEIGHTS

\*\*FILL HEIGHT IS MEASURED FROM CROWN OF ROAD TO TOP OF CULVERT FOR CROSS ROAD STRUCTURES; FROM TOP OF EMBANKMENT TO TOP OF CULVERT FOR BRIDGE CONE CULVERTS.

FILE NAME =	USER NAME = aubreygs	DESIGNED -	REVISED -				PICAL SEC	CTIONS – IL 116		RTF.	SECTION	COUNTY	SHEETS	NO.
2017 DL - Culvert Lining.dgn		DRAWN -	REVISED -	STATE OF ILLINOIS		• • • • • • • • • • • • • • • • • • • •				VAR.	VARIOUS	TAZEWELL	19	6
	PLOT SCALE = 100.0000 '/ in.	CHECKED -	REVISED -	DEPARTMENT OF TRANSPORTATION			LUCA	ATION 2		77.11.12	,,,,,,,,,,,,,,,,,,,,,,,,,,,,,,,,,,,,,,,	CONTRAC	T NO. 68	3D50
Default	PLOT DATE = 4/7/2017	DATE -	REVISED -		SCALE:	SHEET 2	OF 11	SHEETS STA.	TO STA.		ILLINOIS FED. AI	D PROJECT		



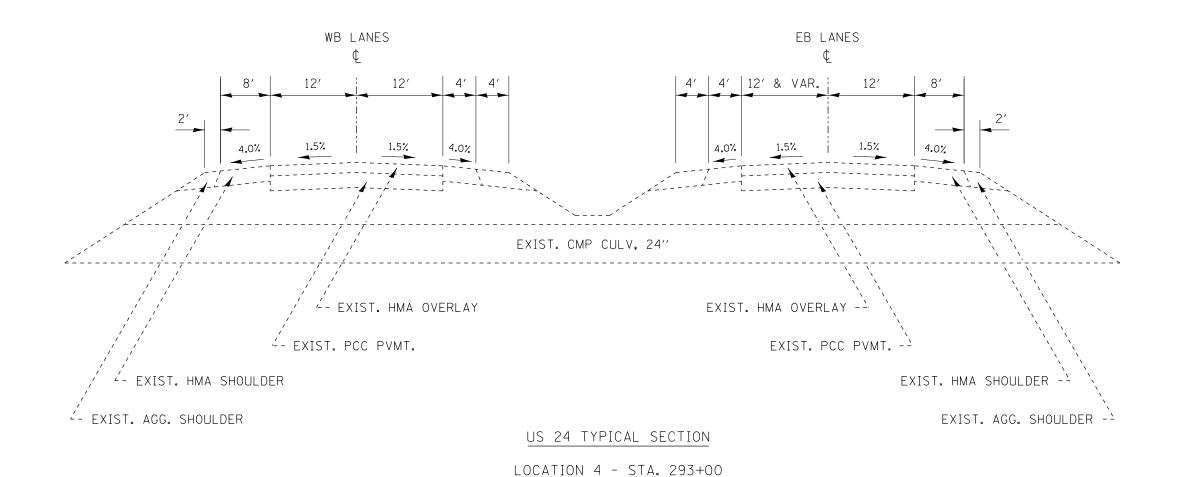
### US 24 RAMP TYPICAL SECTION

LOCATION 3 - RTE 116 TO RTE 24

### NOTES:

- \*PLEASE REFER TO THE LINE DIAGRAM FOR CULVERT LOCATIONS, SIZES AND FILL HEIGHTS
- \*\*FILL HEIGHT IS MEASURED FROM CROWN OF ROAD TO TOP OF CULVERT FOR CROSS ROAD STRUCTURES; FROM TOP OF EMBANKMENT TO TOP OF CULVERT FOR BRIDGE CONE CULVERTS.

FILE NAME =	USER NAME = aubreygs	DESIGNED -	REVISED -		TYPICAL SECTIONS – US 24 RAMP				SECTION	COUNTY	TOTAL SHEET
2017 DL - Culvert Lining.dgn		DRAWN -	REVISED -	STATE OF ILLINOIS	LOCATION 3			VAR.	VARIOUS	TAZEWELL	19 7
	PLOT SCALE = 100.0000 '/ in.	CHECKED -	REVISED -	DEPARTMENT OF TRANSPORTATION		LUCATION 3				CONTRACT	NO. 68D50
Default	PLOT DATE = 4/7/2017	DATE -	REVISED -		SCALE: SHEET 3 OF 11 SHEETS STA. TO STA.				ILLINOIS FED. A	IDIS FED. AID PROJECT	

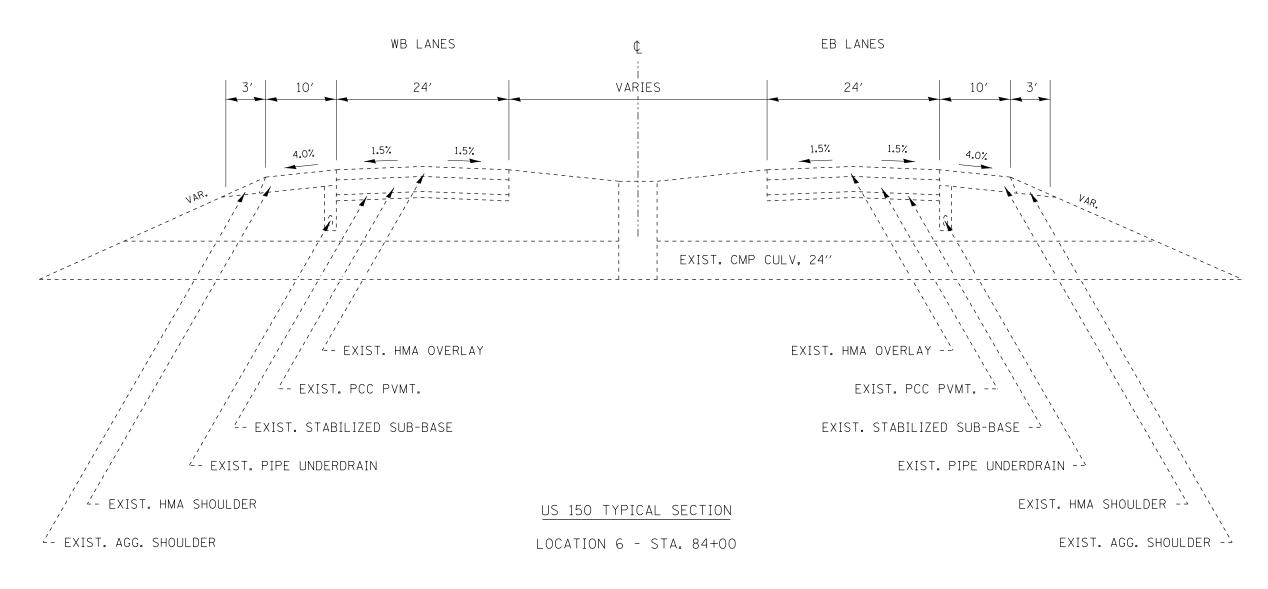


\*PLEASE REFER TO THE LINE DIAGRAM FOR CULVERT LOCATIONS, SIZES AND FILL HEIGHTS

\*\*FILL HEIGHT IS MEASURED FROM CROWN OF ROAD TO TOP OF CULVERT FOR CROSS ROAD STRUCTURES; FROM TOP OF EMBANKMENT TO TOP OF CULVERT FOR BRIDGE CONE CULVERTS.

FILE NAME =	USER NAME = aubreygs	DESIGNED -	REVISED -			TV	PICAL SEC	CTIONS - US 24	1	F.A.	SECTION	COUNTY
2017 DL - Culvert Lining.dgn		DRAWN -	REVISED -	STATE OF ILLINOIS		• • • • • • • • • • • • • • • • • • • •			•	VAR.	VARIOUS	TAZEWELL
	PLOT SCALE = 100.0000 '/ in.	CHECKED -	REVISED -	DEPARTMENT OF TRANSPORTATION			LOCAT	IUN 4 & 5		,,,,,,	,,,,,,,,,,,,,,,,,,,,,,,,,,,,,,,,,,,,,,,	CONTRAC
Default	PLOT DATE = 4/7/2017	DATE -	REVISED -		SCALE:	SHEET 4	OF 11	SHEETS STA.	TO STA.		TILLINOIS FED. A	ID PROJECT

LOCATION 5 - STA. 330+00



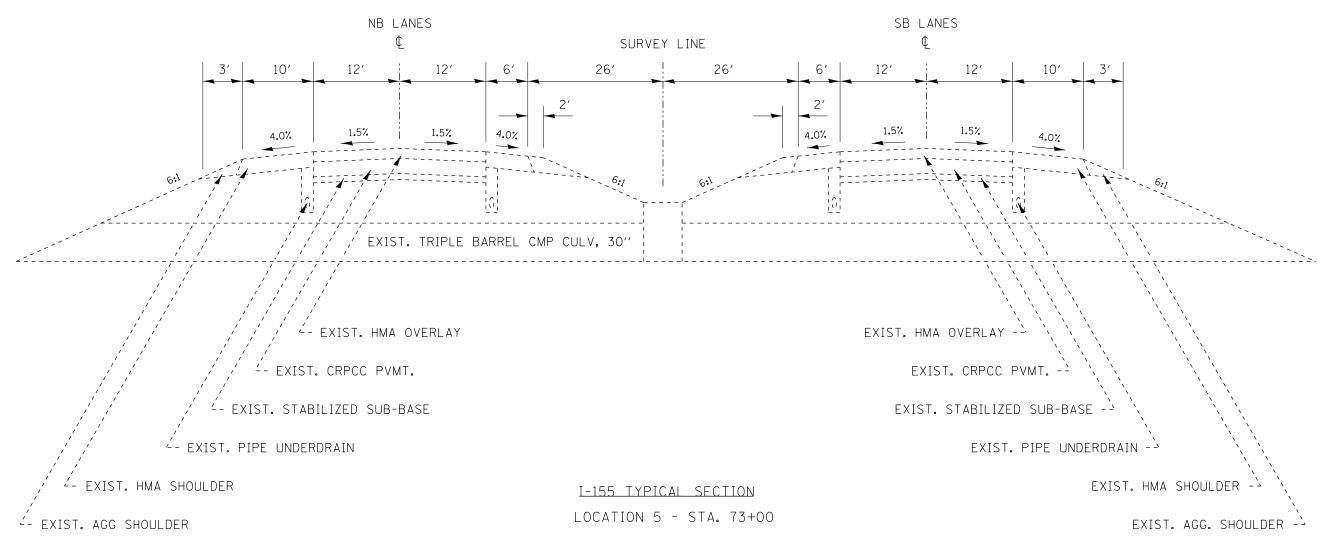
\*PLEASE REFER TO THE LINE DIAGRAM FOR CULVERT LOCATIONS, SIZES AND FILL HEIGHTS

\*\*FILL HEIGHT IS MEASURED FROM CROWN OF ROAD TO TOP OF CULVERT FOR CROSS ROAD STRUCTURES; FROM TOP OF EMBANKMENT TO TOP OF CULVERT FOR BRIDGE CONE CULVERTS.

FILE NAME =	USER NAME = aubreygs	DESIGNED -	REVISED -		
2017 DL - Culvert Lining.dgn		DRAWN -	REVISED -		
	PLOT SCALE = 100.0000 '/ in.	CHECKED -	REVISED -		
Default	PLOT DATE = 4/7/2017	DATE -	REVISED -		

STATE	OF I	ILLINOIS
DEPARTMENT (	OF T	RANSPORTATION

T	YPICAL S	ECTIONS	– US 150		F.A. RTE.	SECTION	TOTAL SHEETS	SHEET NO.				
LOCATION 6					VAR.	VARIOUS	TAZEWELL	19	9			
	L	JUATION	<u> </u>		CONTRACT NO. 68D50							
ET 5	OF 11	SHEETS	STA.	TO STA.		TILINOIS FED AT	D PROJECT					



FILE NAME =

2017 DL - Culvert Lining.dgn

\*PLEASE REFER TO THE LINE DIAGRAM FOR CULVERT LOCATIONS, SIZES AND FILL HEIGHTS

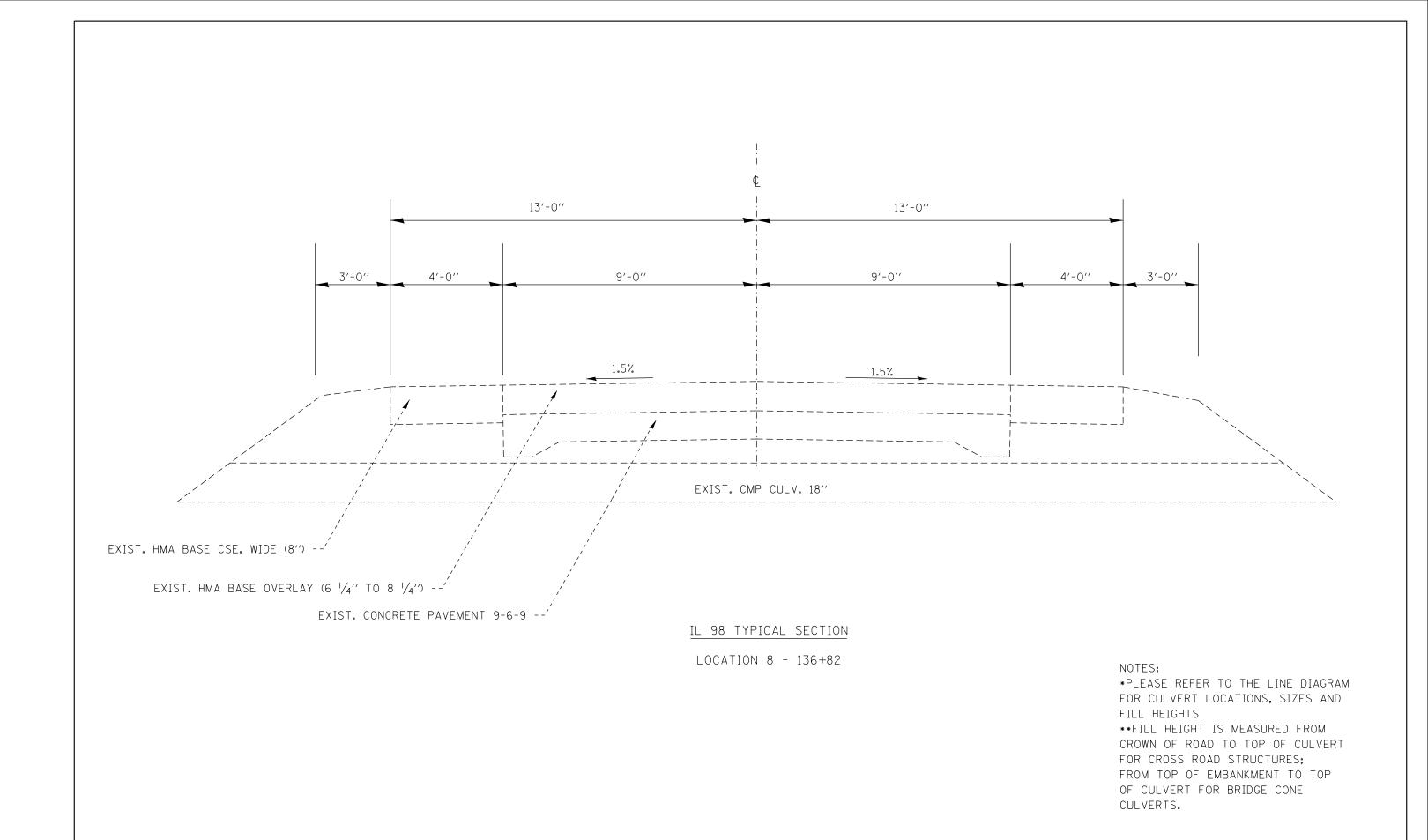
\*\*FILL HEIGHT IS MEASURED FROM CROWN OF ROAD TO TOP OF CULVERT FOR CROSS ROAD STRUCTURES; FROM TOP OF EMBANKMENT TO TOP OF CULVERT FOR BRIDGE CONE CULVERTS.

USER NAME = oubreygs DESIGNED - REVISED - DRAWN - REVISED -

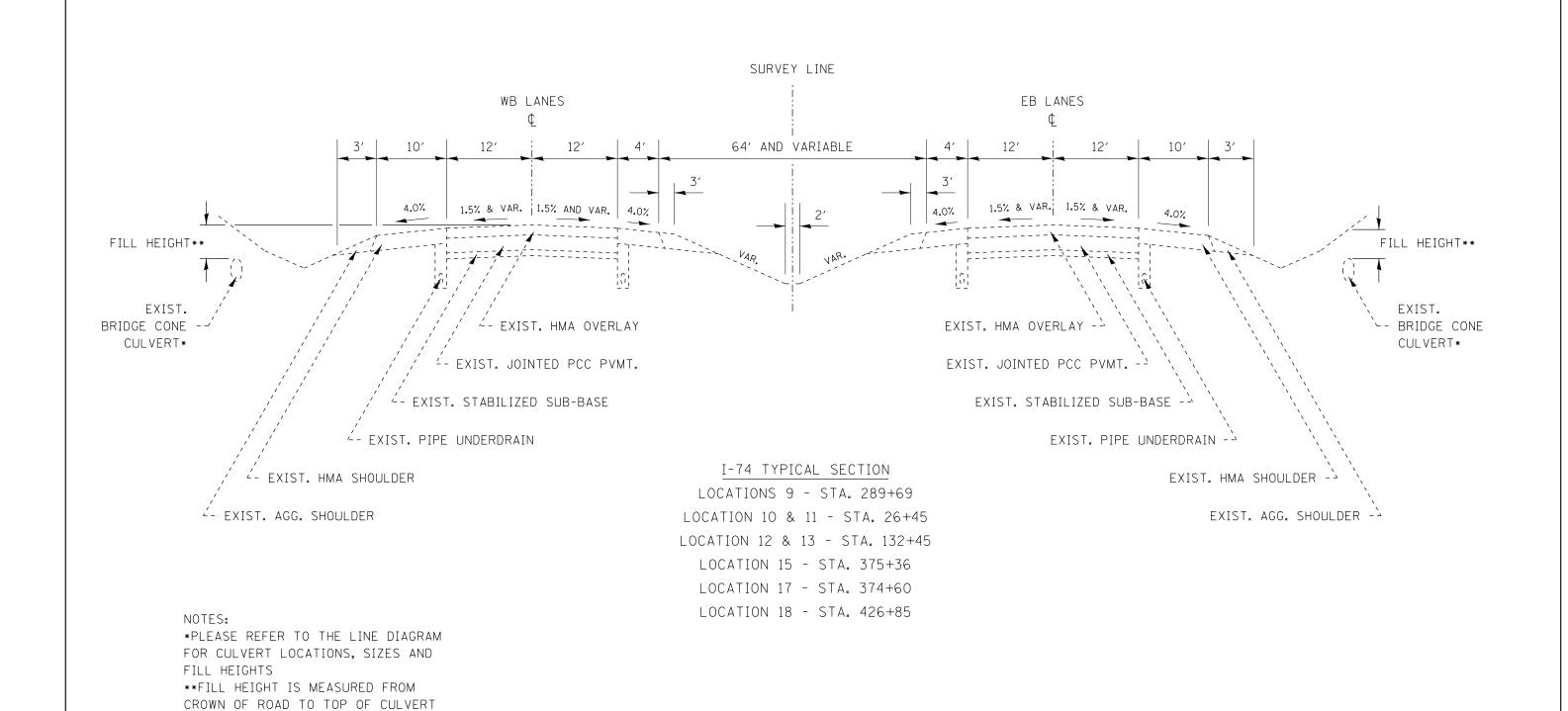
CHECKED -

REVISED

STATE OF ILLINOIS DEPARTMENT OF TRANSPORTATION



COUNTY TOTAL SHEET NO.
TAZEWELL 19 11
CONTRACT NO. 68D50 FILE NAME = USER NAME = aubreygs DESIGNED -REVISED -SECTION TYPICAL SECTIONS - IL 98 STATE OF ILLINOIS 2017 DL - Culvert Lining.dgn DRAWN -REVISED -VARIOUS LOCATION 8 PLOT SCALE = 100.0000 '/ in. CHECKED -REVISED **DEPARTMENT OF TRANSPORTATION** PLOT DATE = 4/7/2017 DATE SHEET 7 OF 11 SHEETS STA. TO STA.



FILE NAME =
2017 DL - Culvert Lining.dgn
Default

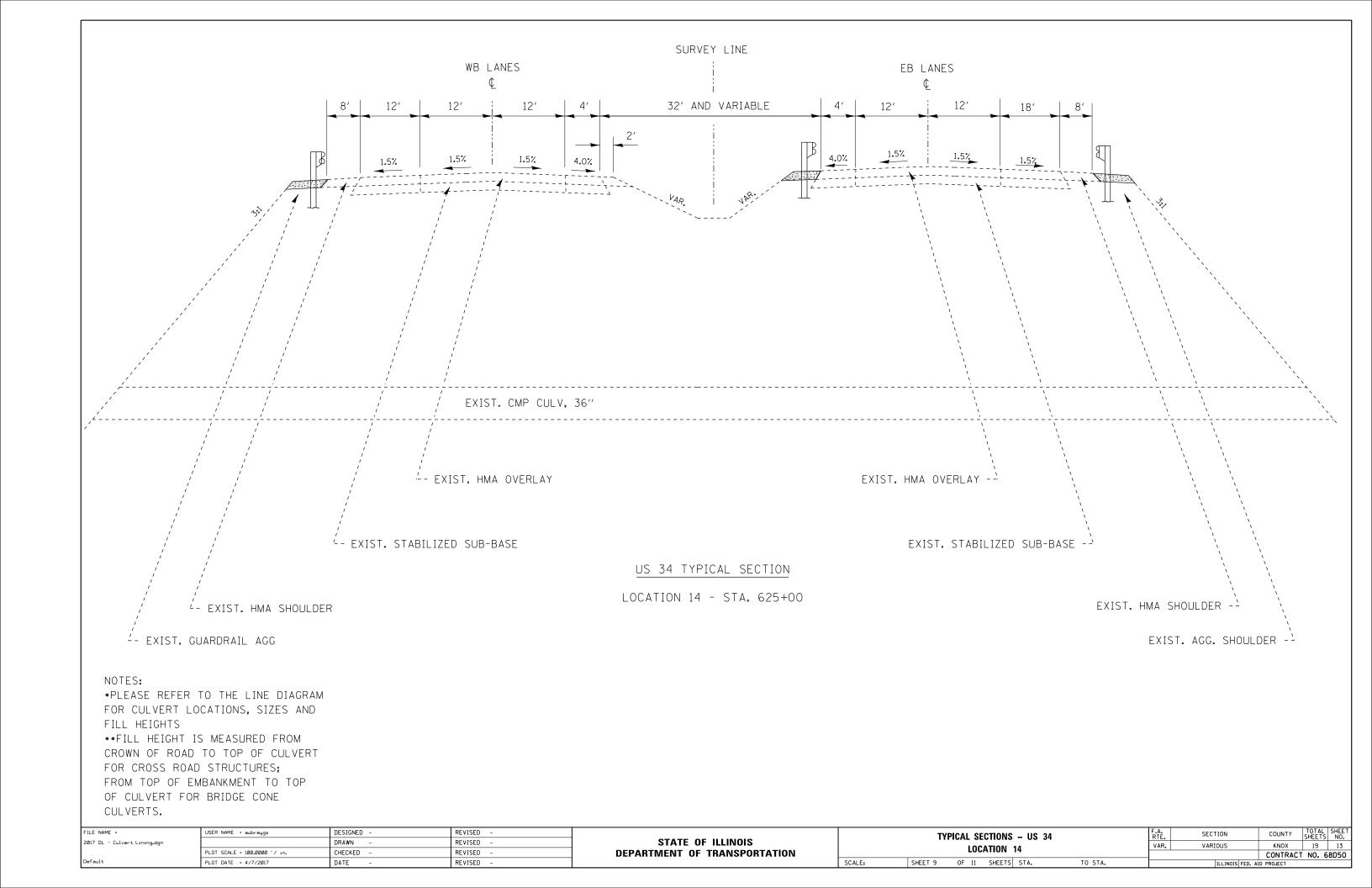
USER NAME = aubreygs	DESIGNED -	REVISED -
	DRAWN -	REVISED -
PLOT SCALE = 100.0000 ' / in.	CHECKED -	REVISED -
PLOT DATE = 4/7/2017	DATE -	REVISED -

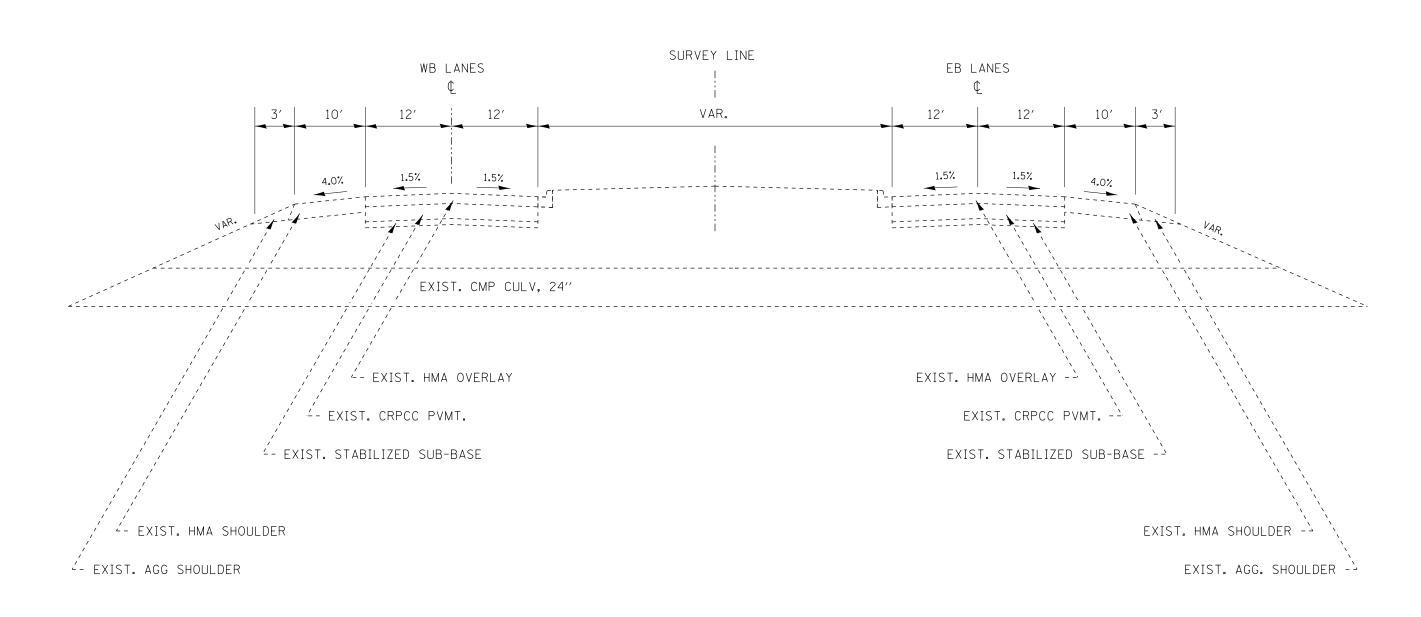
FOR CROSS ROAD STRUCTURES; FROM TOP OF EMBANKMENT TO TOP OF CULVERT FOR BRIDGE CONE

CULVERTS.

STATE OF ILLINOIS
DEPARTMENT OF TRANSPORTATION

	TYPICAL SECTIONS - I 74					SECTION	COUNTY	COUNTY TOTAL SHEETS				
LOCATIONS 9-13: 15: 17-18					VAR.	VARIOUS	KNOX	19	12			
			), I/ <del>-</del> IU		CONTRACT NO. 68D5							
FT 8	OF 11 SI	HEETS 4	STA ATS	TO STA		THE INDICATED A	ID DDO IECT					





EAST GALESBURG RD. TYPICAL SECTION

LOCATION 16 - STA. 47+53

### NOTES:

\*PLEASE REFER TO THE LINE DIAGRAM FOR CULVERT LOCATIONS, SIZES AND FILL HEIGHTS

\*\*FILL HEIGHT IS MEASURED FROM CROWN OF ROAD TO TOP OF CULVERT FOR CROSS ROAD STRUCTURES; FROM TOP OF EMBANKMENT TO TOP OF CULVERT FOR BRIDGE CONE CULVERTS.

FILE NAME =	USER NAME = aubreygs	DESIGNED -	REVISED -			TYPICAL SECTIONS – EAST GALEBURG RD.	F.A.	SECTION	COUNTY	TOTAL	SHEET	١
2017 DL - Culvert Lining.dgn		DRAWN -	REVISED -	STATE OF ILLINOIS			VAR.	VARIOUS	KNOX	19	14	•
	PLOT SCALE = 100.0000 '/ in.	CHECKED -	REVISED -	DEPARTMENT OF TRANSPORTATION		LOCATION 16			CONTRAC	T NO. F	68D50	•
Default	PLOT DATE = 4/7/2017	DATE -	REVISED -		SCALE:	SHEET 10 OF 11 SHEETS STA. TO STA.		ILLINOIS FED. A	ID PROJECT			٠

