AND HIGHWAY STANDARDS, SEE SHEET NO. 2

FOR INDEX OF SHEETS

DUNLEITH TOWNSHIP

SECTION 29

0

0

0

0

## STATE OF ILLINOIS

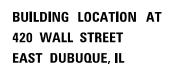
#### **DEPARTMENT OF TRANSPORTATION**


# **PROPOSED** HIGHWAY PLANS

**FAP ROUTE 306 (IL 35) SECTION 106DM BUILDING DEMOLITION JO DAVIESS COUNTY** 

C-92-066-23

R.2 W.





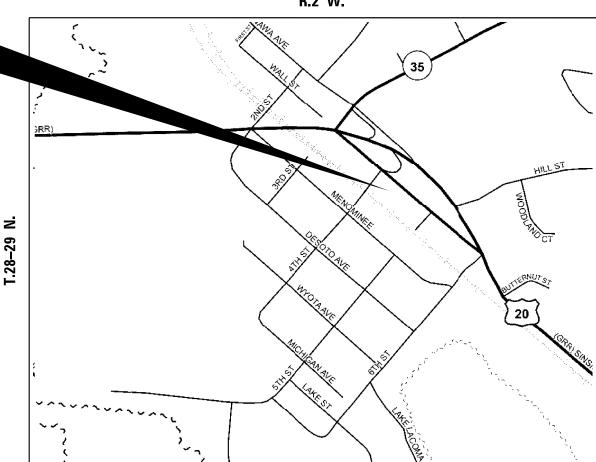
ENGINEERING SCALES. REDUCED SIZED PLANS WILL NOT CONFORM TO STANDARD SCALES. IN MAKING MEASUREMENTS ON REDUCED PLANS, THE ABOVE SCALES MAY BE USED.

J.U.L.I.E.

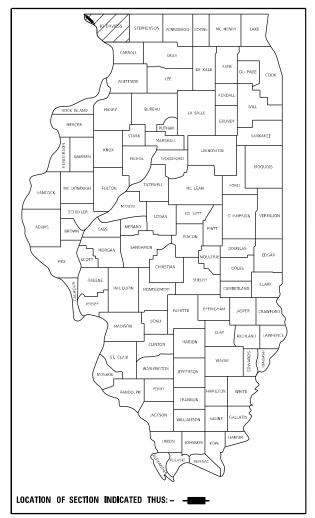
JOINT UTILITY LOCATION INFORMATION FOR EXCAVATORS 1-800-892-0123


PROJECT ENGINEER CHAD SPREEMAN PROJECT MANAGER BRAD CUSHMAN 815-284-5996 EMAIL: BRAD.CUSHMAN@ILLINOIS.GOV

CONTRACT NO. 64S16



D-92-048-23





PRINTED BY THE AUTHORITY OF THE STATE OF ILLINOIS

#### **INDEX OF SHEETS**

#### **HIGHWAY STANDARDS**

1	COVER SHEET
---	-------------

2 INDEX / HIGHWAY STANDARDS

3 GENERAL NOTES

4 SUMMARY OF QUANTITIES

5 SCHEDULE OF QUANTITIES

6 PLAN SHEET

701001-02	OFF-ROAD OPERATIONS, 2L, 2W, MORE THAN 15 FT AWAY FROM E.O.P.
701006-05	OFF-ROAD OPERATIONS, 2L, 2W, 15 FT TO 24 IN FROM PAVEMENT EDGE
701501-06	URBAN LANE CLOSURE, 2L, 2W UNDIVIDED
701801-06	SIDEWALK, CORNER OR CROSSWALK CLOSURE

701901-08 TRAFFIC CONTROL DEVICES

w.bentley.com.PWIDOT\Documents\IDOT\_Offices\District\_2\Projects\64516\Program\_Deve

USER NAME = Brad Cushman	DESIGNED	REVISED -
	DRAWN	REVISED -
PLOT SCALE = 100.0000 / in.	CHECKED -	REVISED -
PLOT DATE = Mar-23-2023 07:55:10 AM	DATE	REVISED -

### **GENERAL NOTES**

The granular material used to fill any holes shall meet the requirements of Article 1004.05 for granular backfill, shall be placed in lifts not exceeding 12 inches, and shall be compacted to the satisfaction of the Engineer.

The Contractor shall seed all disturbed areas within the project limits. Seeding Class 1 shall be used. This work shall be included in the cost of TOPSOIL FURNISH AND PLACE, VARIABLE DEPTH.

Fertilizer shall be applied to all disturbed areas and incorporated into the seedbed prior to seeding at the rate specified in Sections 250 and 252 of the Standard Specifications. This work shall be included in the cost of TOPSOIL FURNISH AND PLACE, VARIABLE DEPTH.

The following listed utilities located within the project limits or immediately adjacent to the project construction limits are members of JULIE:

Jo-Carroll Energy	815-858-5522
NICOR Gas Co.	630-388-3019
Windstream	414-313-9032
City of East Dubuque	563-213-1058
Mediacom	515-249-5848
Wisconsin Independent Network	715-838-4012
Frontier (North)	815-323-0708

IDOT is not a member of JULIE. If you are near any overhead lighting, intersection lighting or traffic signals, contact the IDOT Traffic Office at 815/284-5469 at least 48 hours prior to work.

The Contractor is responsible for arranging the discontinuation/shut-off of all utilities servicing the property and paying all fees associate with utility shut-offs.

The Contractor shall notify the City of East Dubuque city hall (815-747-3416) and the city's Public Works Director, Mark Fluhr (563-213-1058) a minimum of 48 hours prior to start of work.

The Contractor shall ensure all applicable utility meters have been removed prior to start of work.

The Contractor shall schedule work to ensure all debris generated by each building removal is hauled off the project site the same day it is taken down, with no break in work between building tear down and haul-off operations.

FILE NAME = 64S16.GN.DOCX	USER NAME =	DESIGNED - Engineering Systems	REVISED -
		DRAWN -	REVISED -
	PLOT SCALE =	CHECKED -	REVISED -
	PLOT DATE = 3/23/2023 8:12 AM	DATE - 1/10/2023 4:27 PM	REVISED -

STATE OF ILLINOIS	
DEPARTMENT OF TRANSPORTATION	

				ROUTE	SECTI	ON	COUNTY	TOTAL SHEETS	SHEET NO.		
GENERAL NOTES		FAP 306	106D	M	Jo Daviess	6	3				
							CONTRACT NO.	. 64S16			
	SHEET NO.	OF	SHEETS	STA.	TO STA.	ILLINOIS FED. AID		FED. AID PROJE	ECT		

CONSTR. CODE

1	$\Omega \Omega \Omega V$	СТ	٠,
1 1	0 0%	- 5 I	Α

				NONE
CODE			TOTAL	0044
NO .	ITEM	UNIT	QUANTITY	URBAN
20100210	TREE REMOVAL (OVER 15 UNITS DIAMETER)	UNIT	75	75
				-
21101600	TOPSOIL FURNISH AND PLACE, VARIABLE DEPTH	SQ YD	94	94
21101645	TOPSOIL FURNISH AND PLACE, 12"	SQ YD	97	97
25100630	EROSION CONTROL BLANKET	SQ YD	192	192
44000200	DRIVEWAY PAVEMENT REMOVAL	SQ YD	28	28
44000600	SIDEWALK REMOVAL	SQ FT	86	86
67100100	MOBILIZATION	L SUM	1	1
07100100	MODILIZATION	L 30M	1	1
70102620	TRAFFIC CONTROL AND PROTECTION, STANDARD 701501	L SUM	1	1
70102640	TRAFFIC CONTROL AND PROTECTION, STANDARD 701801	L SUM	1	1
Z0007601	BUILDING REMOVAL NO. 1	L SUM	1	1
Z0007602	BUILDING REMOVAL NO. 2	L SUM	1	1
Z0048665	RAILROAD PROTECTIVE LIABILITY INSURANCE	L SUM	2	2
Z0049801	REMOVAL AND DISPOSAL OF FRIABLE ASBESTOS, BUILDING NO. 1	L SUM	1	1
20043001	THE MOVE AND DISTOSAL OF THIADEL ASDESTOS, BUTLUTING INC. 1	L 3UIVI	'	1
Z0049901	REMOVAL AND DISPOSAL OF NON-FRIABLE ASBESTOS, BUILDING NO. 1	L SUM	1	1

#### \* SPECIALTY ITEMS

USER NAME = Brad Cushman	DESIGNED	REVISED
	DRAWN	REVISED
PLOT SCALE = 100.0000 / in.	CHECKED	REVISED
PLOT DATE = Mar-23-2023 02:04:34 PM	DATE	REVISED

STATE OF ILLINOIS
DEPARTMENT OF TRANSPORTATION

SUMMARY OF QUANTITES				F.A.P. RTE	SECTION		COUNTY	TOTAL SHEETS	SHEET NO.	
				306	106DM		JO DAVIESS	6	4	
							CONTRACT	NO. 64	1516	
SHEET	OF	SHEETS	STA	TO STA.		ILLINO	S FED. A	ID PROJECT		

	UNIT LOCATION	OFFSET	REMARKS
	39	<u></u>	
	36		
	75 TOTAL		
21101600	TOPSOIL FURNISH AND PLACE, VARIABLE DEPTH		
	SQ YD LOCATION	OFFSET	REMARKS
	10		Sidewalk
	18 28		Porch Driveway
	39		Garage
	94 TOTAL		-
21101645	TOPSOIL FURNISH AND PLACE, 12"		
	SQ YD LOCATION	<u>OFFSET</u>	REMARKS
	97		Building No.1(House)
	97 TOTAL		
25100630	EROSION CONTROL BLANKET		
	SQ YD LOCATION	OFFSET	REMARKS
	10		Sidewalk
	18		Porch
	28 39		Driveway Garage
	97		Building No.1(House)
	192 TOTAL		• , ,
44000200	DRIVEWAY PAVEMENT REMOV	/AL	
	SQ YD LOCATION	OFFSET	REMARKS_
	28 +.0 - +.	0 RT	
	28 TOTAL		
44000600	SIDEWALK REMOVAL		
	<u>SQ FT</u> <u>LOCATION</u>	<u>OFFSET</u>	REMARKS
	72	DT	Front
	14 86 TOTAL	RT	back
Z0007601	BUILDING REMOVAL NO. 1		
	L SUM LOCATION	OFFSET	<u>REMARKS</u>
	1		House and porch
	1 TOTAL		
Z0007602	BUILDING REMOVAL NO. 2		
Z0007602		<u>OFFSET</u>	<u>REMARKS</u> Garag <i>e</i>

JSER NAME = Brad.Cushman

PLOT DATE = Mar-23-2023 07:58:28 AM

DESIGNED -

CHECKED

DRAWN

DATE

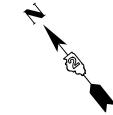
REVISED

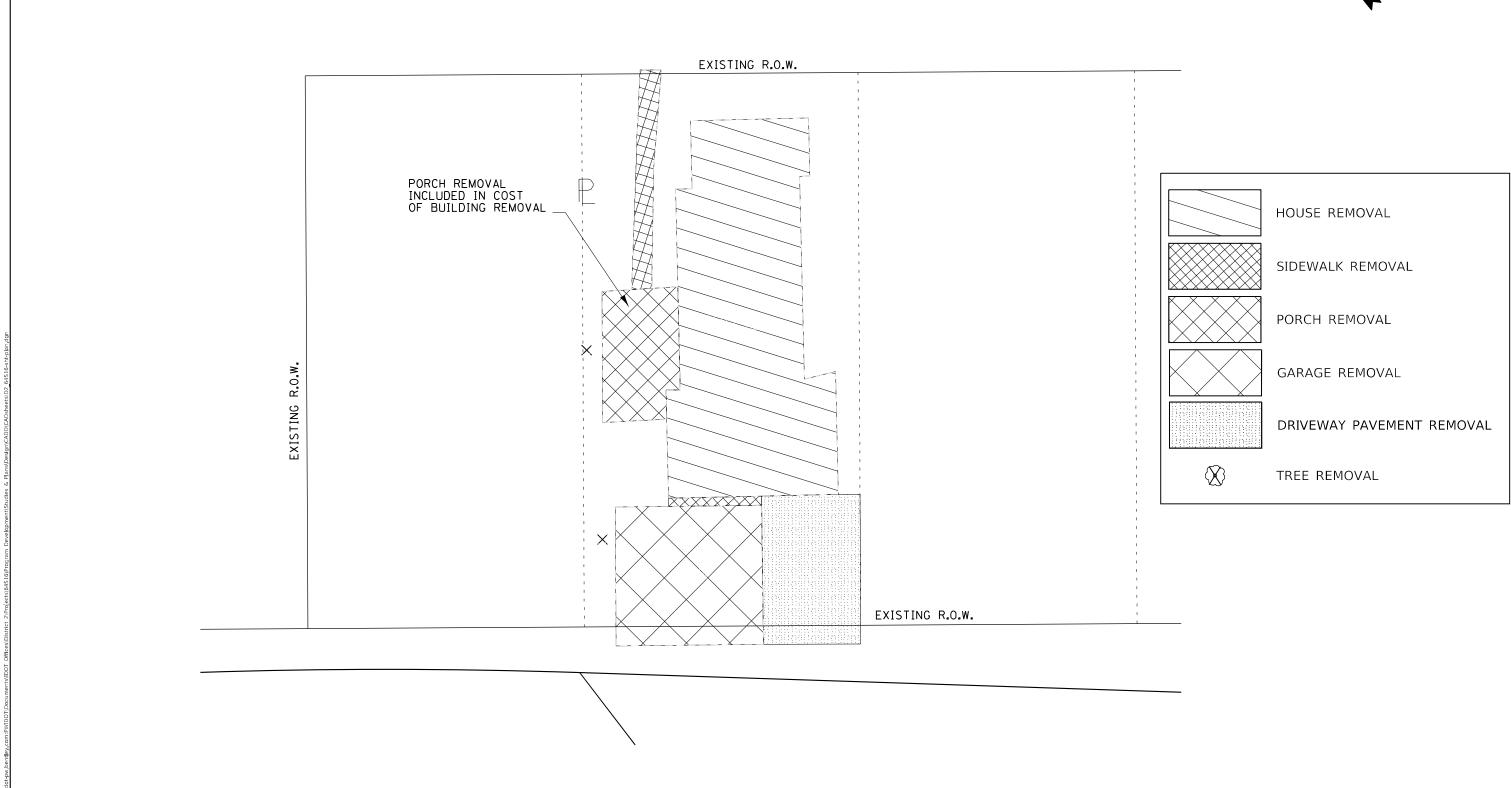
REVISED

REVISED

REVISED

STATE OF ILLINOIS DEPARTMENT OF TRANSPORTATION





DESIGNED -REVISED DRAWN REVISED PLOT SCALE = 12.5000 ' / in. CHECKED REVISED PLOT DATE = Mar-23-2023 02:01:08 PM DATE

STATE OF ILLINOIS **DEPARTMENT OF TRANSPORTATION** 

SECTION **PLAN SHEET** 106DM SHEET OF SHEETS STA. TO STA.

JO DAVIESS 6 6

CONTRACT NO. 64S16