ITEM NO: 02A

IDOT LETTING: JUNE 17, 2022

CONSTRUCTION PLANS

REHABILITATE TAXIWAYS A & C

COLES COUNTY AIRPORT AUTHORITY
COLES COUNTY MEMORIAL AIRPORT (MTO)
MATTOON-CHARLESTON, COLES COUNTY, ILLINOIS

IDA PROJECT NO. MTO-4923 SBG PROJECT NO. 3-17-SBGP-TBD

APRIL 22, 2022

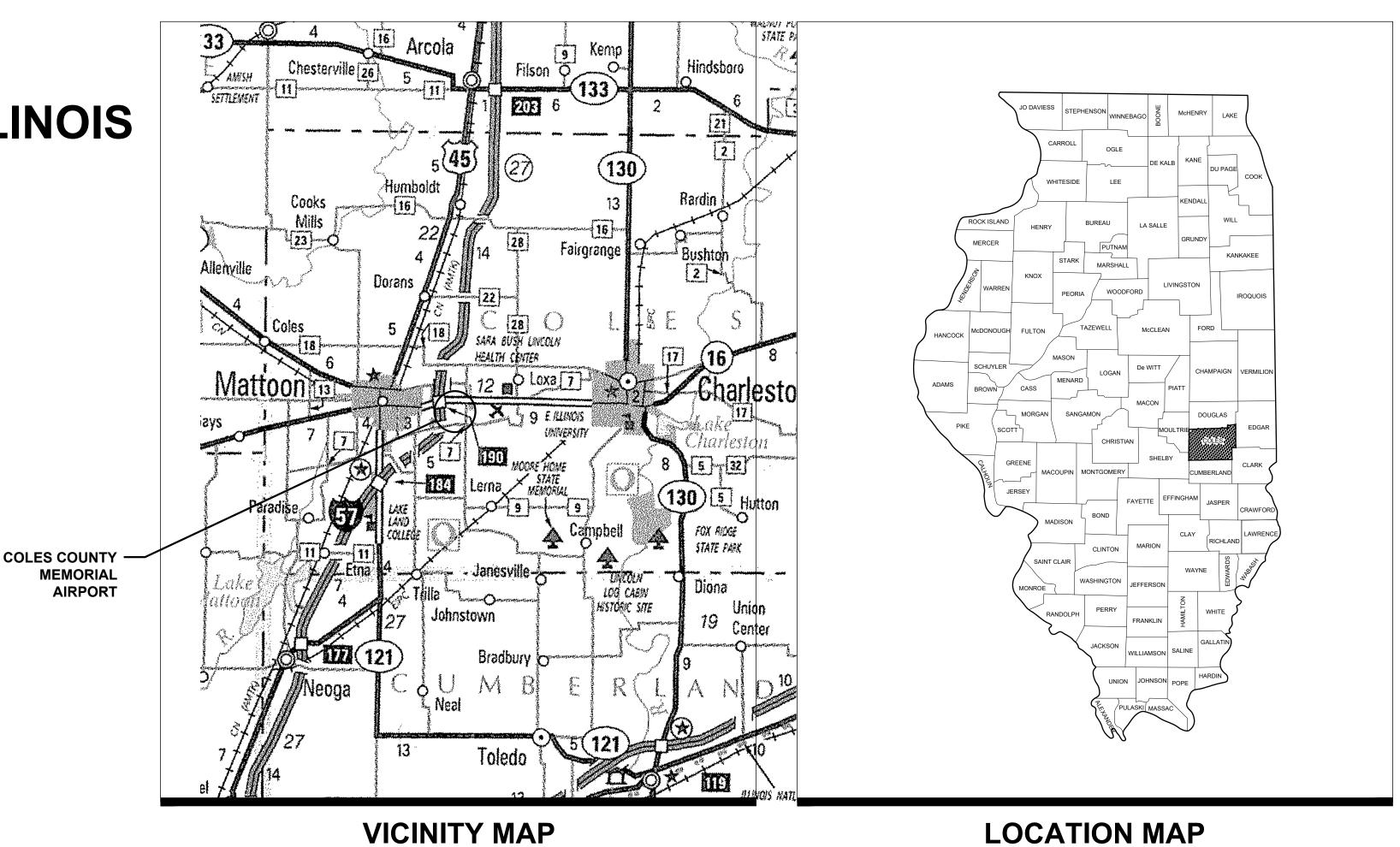
NOTICE TO CONTRACTORS AND BIDDERS

No. Issue/Description

THESE CONSTRUCTION PLANS RELY UPON THE SPECIAL PROVISIONS AND THE SPECIFICATIONS TO PROVIDE FOR A COMPLETE DESCRIPTION OF THE WORK AND CONSTRUCTION REQUIREMENTS. THE PLANS SHALL ONLY BE USED IN COMBINATION WITH ALL CONTRACT DOCUMENTS.

Sheets Changed

Date





COLES COUNTY MEMORIAL AIRPORT
COLES COUNTY AIRPORT AUHORITY
432 Airport Road
Mattoon, Illinois 61938
Telephone: 217.234.7120
Fax: 217.234.7116

APRIL 22, 2022
Androw J. Fear
Airport Manager

COLES COUNTY MEMORIAL AIRPORT

APRIL 22, 2022

Date

	SHEET INDEX		
SHEET NUMBER	SHEET TITLE		
1	COVER SHEET		
2	SUMMARY OF QUANTITIES, SHEET INDEX, AND GENERAL NOTES		
3	SCOPE OF WORK		
4	SAFETY PLAN - PHASE 1		
5	SAFETY PLAN - PHASE 2		
6	SAFETY PLAN - PHASE 3		
7	SAFETY PLAN - PHASE 4		
8	SAFETY NOTES AND DETAILS		
9	STORMWATER POLLUTION PREVENTION PLAN		
10	SWPP DETAILS		
11	TYPICAL PAVEMENT SECTIONS		
12	TYPICAL PAVEMENT SECTIONS & PAVEMENT PATCHING DETAILS		
13	MISC. DETAILS		
14	PAVEMENT PREPARATION PLAN - TAXIWAY A		
15	PAVEMENT PREPARATION PLAN - TXY C AND C1		
16	PAVEMENT PREPARATION PLAN - TXY C AND C2		
17	MILLING GRADING PLAN - TAXIWAY A		
18	MILLING GRADING PLAN - TXY C AND C1		
19	MILLING GRADING PLAN - TXY C AND C2		
20	PROPOSED PLAN & PROFILE TXY A - SHEET 1		
21	PROPOSED PLAN & PROFILE TXY A - SHEET 2		
22	PROPOSED PLAN & PROFILE TXY C - SHEET 1		
23	PROPOSED PLAN & PROFILE TXY C - SHEET 2		
24	PROPOSED PLAN & PROFILE - TXY C1 & C2		
25	PROPOSED PLAN & PROFILE - MAINTENANCE ROAD		
26	MARKING PLAN - TAXIWAY A		
27	MARKING PLAN - TXY C AND C1		
28	MARKING PLAN - TXY C AND C2		
29	MARKING DETAILS - SHEET 1		
30	MARKING DETAILS - SHEET 2		
31	PROPOSED CROSS SECTIONS - TWY A - STA. 00+50 TO STA. 4+00		
32	PROPOSED CROSS SECTIONS - TWY A - STA. 4+50 TO STA. 8+00		
33	PROPOSED CROSS SECTIONS - TWY A - STA. 8+50 TO STA. 14+00		
34	PROPOSED CROSS SECTIONS - TWY C - STA. 00+50 TO STA. 4+00		
35	PROPOSED CROSS SECTIONS - TWY C - STA. 4+50 TO STA. 10+00		
36	PROPOSED CROSS SECTIONS - TWY C - STA. 10+50 TO STA. 16+00		
37	PROPOSED CROSS SECTIONS - TWY C - STA. 16+50 TO STA. 20+00		
38	PROPOSED CROSS SECTIONS - TWY C - STA. 20+50 TO STA. 21+50		
39	PROPOSED CROSS SECTIONS - TWY C1 - STA. 00+00 TO STA. 3+49		
40	PROPOSED CROSS SECTIONS - TWY C2 - STA. 00+50 TO STA. 4+00		
41	PROPOSED CROSS SECTIONS - TWY C2 - STA, 4+50 TO STA, 5+00		

	SUMMARY OF QUANTITIES				
ITEM NO.	DESCRIPTION	UNIT	TOTAL QUANTITY	AS-BUILT QUANTITY	
AR150510	ENGINEER'S FIELD OFFICE	L SUM	1.0		
AR150520	MOBILIZATION	L SUM	1.0		
AR150530	TRAFFIC MAINTENANCE	L SUM	1.0		
AR150540	HAUL ROUTE	L SUM	1.0		
AR152410	UNCLASSIFIED EXCAVATION	CU YD	300.0		
AR152480	SHOULDER ADJUSTMENT	SQ YD	9,989.0		
AR156510	SILT FENCE	FOOT	616.0		
AR201661	CLEAN & SEAL BITUMINOUS CRACKS	FOOT	9,513.0		
AR201670	CRACK CONTROL FABRIC	SQ YD	1,950.0		
AR209510	CRUSHED AGGREGATE BASE COURSE	TON	150.0		
AR401614	BIT. SURF. CSEMETHOD II, SUPERPAVE	TON	6,396.0		
AR401630	BITUMINOUS SURFACE TEST SECTION	EACH	1.0		
AR401650	BITUMINOUS PAVEMENT MILLING	SQ YD	27,305.0		
AR401660	SAW & SEAL BIT. JOINTS	FOOT	745.0		
AR401663	LONGITUDINAL JOINT SEALANT	FOOT	14,071.0		
AR401915	REM & REP BIT PAVEMENT-TYPE A	SQ YD	779.0		
AR401916	REM & REP BIT PAVEMENT-TYPE B	SQ YD	519.0		
AR603510	BITUMINOUS TACK COAT	GALLON	5,181.0		
AR605540	CLEAN & SEAL JOINTS	FOOT	258.0		
AR620520	PAVEMENT MARKING-WATERBORNE	SQ FT	7,253.0		
AR620525	PAVEMENT MARKING-BLACK BORDER	SQ FT	7,467.0		
AR620555	PREFORMED THERMOPLASTIC	SQ FT	701.0		
AR620900	PAVEMENT MARKING REMOVAL	SQ FT	1,261.0		
AR901510	SEEDING	ACRE	2.1		
AR908510	MULCHING	ACRE	2.1		

UTILITY NOTE

THE LOCATION, SIZE, AND TYPE OF MATERIAL OF EXISTING UNDERGROUND AND/OR ABOVEGROUND UTILITIES INDICATED ON THE PLANS ARE NOT REPRESENTED AS BEING ACCURATE, SUFFICIENT OR COMPLETE. NEITHER THE OWNER NOR THE ENGINEER ASSUMES ANY RESPONSIBILITY WHATEVER IN RESPECT TO THE ACCURACY, COMPLETENESS, OR SUFFICIENCY OF THE INFORMATION. THERE IS NO GUARANTEE, EITHER EXPRESSED OR IMPLIED, THAT THE LOCATIONS, SIZE AND TYPE OF MATERIAL OF EXISTING UNDERGROUND UTILITIES INDICATED ARE REPRESENTATIVE OF THOSE TO BE ENCOUNTERED IN THE CONSTRUCTION. IT SHALL BE THE CONTRACTOR'S RESPONSIBILITY TO DETERMINE THE ACTUAL LOCATION OF ALL SUCH FACILITIES, INCLUDING SERVICE CONNECTIONS TO UNDERGROUND UTILITIES. PRIOR TO CONSTRUCTION, THE CONTRACTOR SHALL NOTIFY THE UTILITY COMPANIES OF HIS OPERATIONAL PLANS AND SHALL OBTAIN FROM THE RESPECTIVE UTILITY COMPANIES DETAILED INFORMATION AND ASSISTANCE RELATIVE TO THE LOCATION OF THEIR FACILITIES AND THE WORKING SCHEDULE OF THE COMPANIES FOR REMOVAL OR ADJUSTMENT WHERE REQUIRED. IN THE EVENT AN UNEXPECTED UTILITY INTERFERENCE IS ENCOUNTERED DURING CONSTRUCTION, THE CONTRACTOR SHALL IMMEDIATELY NOTIFY THE UTILITY COMPANY OF JURISDICTION. THE OWNER'S REPRESENTATIVE AND/OR THE RESIDENT ENGINEER SHALL ALSO BE IMMEDIATELY NOTIFIED. ANY DAMAGE TO SUCH MAINS AND SERVICES SHALL BE RESTORED TO SERVICE AT ONCE AND PAID FOR BY THE CONTRACTOR AT NO ADDITIONAL COST TO THE CONTRACT. ALL UTILITY CABLES AND LINES SHALL BE LOCATED BY THE RESPECTIVE UTILITY. CONTACT JULIE (JOINT UTILITY LOCATION INFORMATION FOR EXCAVATORS) FOR UTILITY INFORMATION, PHONE: 1-800-892-0123. CONTACT THE FAA (FEDERAL AVIATION ADMINISTRATION) FOR ASSISTANCE IN LOCATING FAA CABLES AND UTILITIES. LOCATION OF FAA POWER, CONTROL, AND COMMUNICATION CABLES SHALL BE COORDINATED WITH AND/OR LOCATED BY THE FAA. ALSO CONTACT AIRPORT DIRECTOR/MANAGER AND AIRPORT PERSONNEL FOR ASSISTANCE IN LOCATING UNDERGROUND AIRPORT CABLES AND/OR UTILITIES. ALSO COORDINATE WORK WITH ALL ABOVEGROUND UTILITIES.

GENERAL NOTES

- 1. THE PROJECT PAY ITEMS ARE INTENDED TO BE INCLUSIVE OF ALL WORK TO BE PERFORMED AS SHOWN IN THESE PLANS. ALL INCIDENTAL WORK REQUIRED TO COMPLETE THE PROJECT TO THE SATISFACTION OF THE RESIDENT ENGINEER IS TO BE INCLUDED IN THE COSTS OF PERFORMING THESE ITEMS. THE CONTRACTOR SHALL FURNISH ALL LABOR, MATERIAL, EQUIPMENT, AND TRANSPORTATION NECESSARY TO CONSTRUCT ALL ELEMENTS OF THE PROJECT AS DESCRIBED IN THE CONSTRUCTION PLANS AND SPECIFICATIONS.
- 2. THE RULES, REGULATIONS, AND SPECIFICATIONS ENUMERATED HEREIN SHALL BE CONSIDERED AS MINIMUM REQUIREMENTS. THEY SHALL NOT PROHIBIT THE CONTRACTOR FROM FURNISHING AND INSTALLING HIGHER GRADES OF MATERIAL THAN ARE SPECIFIED HEREIN, IF APPROVED BY THE ENGINEER.
- ACCESS TO THE SITE SHALL BE RESTRICTED EXCLUSIVELY TO THE DESIGNATED CONSTRUCTION ENTRANCE, STAGING AREA, AND HAUL ROUTE. NO EQUIPMENT OR PERSONNEL SHALL BE PERMITTED OUTSIDE THE GENERAL PROJECT AREA.
- 4. IT SHALL BE THE RESPONSIBILITY OF THE CONTRACTOR TO PROTECT AND KEEP CLEAN OF DEBRIS ALL EXISTING AIRFIELD AND ROADWAY PAVEMENTS AT ALL TIMES. ANY DAMAGE TO EXISTING ELECTRICAL, DRAINAGE, AND PAVEMENT STRUCTURES SHALL BE IMMEDIATELY REPAIRED AT NO ADDITIONAL COST TO THE CONTRACT.
- CONTRACTOR IS REQUIRED TO PROVIDE THEIR OWN RESTROOM FACILITIES.
- 6. THE LOCATION OF THE ENGINEER'S FIELD OFFICE WILL BE DETERMINED AT THE PRE-CONSTRUCTION MEETING.
- 7. THE OWNER SHALL HAVE THE RIGHT OF FIRST REFUSAL FOR ALL SALVAGEABLE MATERIAL REMOVED ON THE PROJECT.
- 8. THE CONTRACTOR SHALL BE RESPONSIBLE FOR OBTAINING PERMITS FOR HAULING ON PUBLIC ROADS, AS APPLICABLE. THE CONTRACTOR SHALL BE RESPONSIBLE FOR CORRECTING ANY DAMAGES TO ANY PAVEMENTS (PUBLIC OR PRIVATE) CAUSED BY HIS/HER CONSTRUCTION EQUIPMENT OR PERSONNEL.
- THE CONTRACTOR SHALL PROVIDE ONE SET OF PRELIMINARY REDLINED RECORD DRAWINGS TO THE RESIDENT ENGINEER AT THE COMPLETION OF THE PROJECT FOR INCORPORATION INTO THE OFFICIAL RECORD DRAWINGS HE WILL PREPARE.
- 10. APPROXIMATE LOCATIONS OF UNDERGROUND UTILITIES ARE SHOWN THROUGHOUT THESE PLANS. THE CONTRACTOR SHALL DETERMINE EXACT LOCATIONS AND PROTECT THESE UTILITIES DURING CONSTRUCTION. ANY UTILITIES DAMAGED DURING CONSTRUCTION SHALL BE REPAIRED AT THE CONTRACTOR'S EXPENSE. CONTRACTOR SHALL COORDINATE WITH THE PROPER AUTHORITIES FOR THE PURPOSE OF LOCATING AND PROTECTING EXISTING UNDERGROUND UTILITIES.
- 11. <u>NPDES PERMIT</u> THIS PROJECT DISTURBS MORE THAN 1 ACRE. THEREFORE, AN NPDES PERMIT IS REQUIRED.
- 12. MATERIAL CERTIFICATIONS MATERIALS <u>CANNOT</u> BE INSTALLED UNTIL <u>ALL</u> THE MATERIAL CERTIFICATIONS FOR THAT ITEM HAVE BEEN RECEIVED, REVIEWED AND ACCEPTED BY THE RESIDENT ENGINEER. MATERIALS INSTALLED WITHOUT APPROVAL ARE SUBJECT TO REMOVAL AND REPLACEMENT AT THE CONTRACTOR'S EXPENSE.
- 13. <u>CERTIFIED PAYROLLS</u> THE RESIDENT ENGINEER <u>CANNOT</u> FORWARD A CONSTRUCTION REPORT FOR PAYMENT TO THE IDOT-DIVISION OF AERONAUTICS FOR PROCESSING UNTIL <u>ALL</u> CERTIFIED PAYROLLS FOR THAT PERIOD HAVE BEEN RECEIVED.

J.U.L.I.E. INFORMATION

COUNTY_____
CITY___
TOWNSHIP___
SECTION NO.___
ADDRESS____

COLES
MATTOON
LAFAYETTE
14,15,22,23
COLES COUNTY
MEMORIAL AIRPORT
432 AIRPORT ROAD
MATTTON, ILLINOIS
61938

HANSON

Engineering | Planning | Allied Services

Offices Nationwide www.hanson-inc.com

Hanson Professional Services Inc. 1525 S. 6th Street Springfield, IL 62568 phone: 217-788-2450 fax: 217-788-2503

Illinois Licensed Professional Service Corporation #184-001084



REHABILITATE TAXIWAYS A & C

IDA No: MTO-4923
SBG Project No:
3-17-SBGP-TBD
Contract No. CO070

NO.	DATE	DES	CRIPT	ION
INO.	DATE	DES	DWN	REV
ISSUE:	03/25/20)22		
PROJEC	CT NO: 2	1A009	2	

CAD FILE: G-002-SOQ.DWG
DESIGN BY: LDH 02/22/2022
DRAWN BY: HLE 02/22/2022
REVIEWED BY:

SHEET TITLE

SUMMARY OF QUANTITIES, SHEET INDEX, AND GENERAL NOTES

SCOPE OF WORK

PROJECT CONSISTS OF VARIABLE DEPTH APHALT MILLING, HMA OVERLAY, HMA PATCHING, HMA CRACK SEALING, WATERBORNE AND PREFORMED THERMOPLASTIC AIRFIELD MARKING, SHOULDER ADJUSTMENT, SEEDING, AND MULCHING ON TAXIWAY C1, TAXIWAY C2, A PORTION OF TAXIWAY A, AND A PORTION OF TAXIWAY C.

GENERAL

- 1. THE COLES COUNTY MEMORIAL AIRPORT IS A FAA PART 139, NON-TOWER CONTROLLED, GENERAL AVIATION AIRPORT COMPRISED OF TWO PAVED RUNWAYS AND ONE SOD SHORT TAKEOFF AND LANDING (STOL) RUNWAY.
- 2. THE PROPOSED CONSTRUCTION WILL REQUIRE THE PERIODIC CLOSURES OF RUNWAY 6-24, RUNWAY 11-29, RUNWAY 18-36, TAXIWAY A WEST OF APRON, TAXIWAY C SOUTH OF RUNWAY 11-29. AND TAXIWAY C1 AND C2.
- 3. WHEN OPEN DURING PHASE 3 AND 4, RUNWAY 6-24 WILL BE TEMPORARILY REDUCED VIA NOTAM TO CATEGORY B, GROUP-II, WITH A VISUAL-ONLY APPROACH TO RUNWAY 6.

AIRFIELD SAFETY

- AIRFIELD SAFETY SHALL BE HELD PARAMOUNT AT ALL TIMES. ANY INDIVIDUALS RESPONSIBLE FOR INCURSIONS OR POTENTIAL INCURSIONS WITH AIR TRAFFIC DUE TO NON-COMPLIANCE WITH REQUIREMENTS SET FORTH IN THESE PLANS, SPECIFICATIONS, SPECIAL PROVISIONS, AND FAA ADVISORY CIRCULAR 150/5370-2 (CURRENT EDITION) WILL BE SUBJECT TO AN IMMEDIATE SUSPENSION OF DRIVING PRIVILEGES ON THE AIRPORT OR A COMPLETE RESTRICTION FROM ENTERING THE AIR OPERATIONS AREA ALTOGETHER. THE AIRPORT MANAGER OR RESIDENT ENGINEER/TECHNICIAN MAY STOP THE WORK AT ANY TIME THEY BELIEVE AIRFIELD SAFETY IS BEING COMPROMISED.
- 2. AIRPORT SECURITY WILL BE MAINTAINED AT ALL TIMES. ONLY CONTRACTOR EMPLOYEES SHALL BE ALLOWED WITHIN THE PROJECT LIMITS. GATES SHALL BE CLOSED AT ALL TIMES UNLESS THE CONTRACTOR IS IN A CONTINUOUS HAULING OPERATIONS, DURING WHICH TIME HE WILL PROVIDE A PERSON TO MONITOR THE GATE AREA.
- 3. RADIO CONTROL THE CONTRACTOR WILL BE REQUIRED TO BE IN TWO-WAY RADIO CONTACT WITH THE AIRPORT UNICOM (122.70 MHz) ANY TIME THERE ARE WORKERS OR EQUIPMENT ON THE AIRFIELD.

TEMPORARY HAUL ROUTE / ACCESS ROUTE



Offices Nationwide www.hanson-inc.com

Hanson Professional Services Inc. 1525 S. 6th Street Springfield, IL 62568 phone: 217-788-2450 fax: 217-788-2503

Illinois Licensed
Professional Service Corporation
#184-001084

COLES COUNTY AIRPORT


AUTHORITY

COLES COLETY MEMORIAL AIRPORT

REHABILITATE TAXIWAYS A & C

IDA No: MTO-4923

SBG Project No: 3-17-SBGP-TBD Contract No. CO070

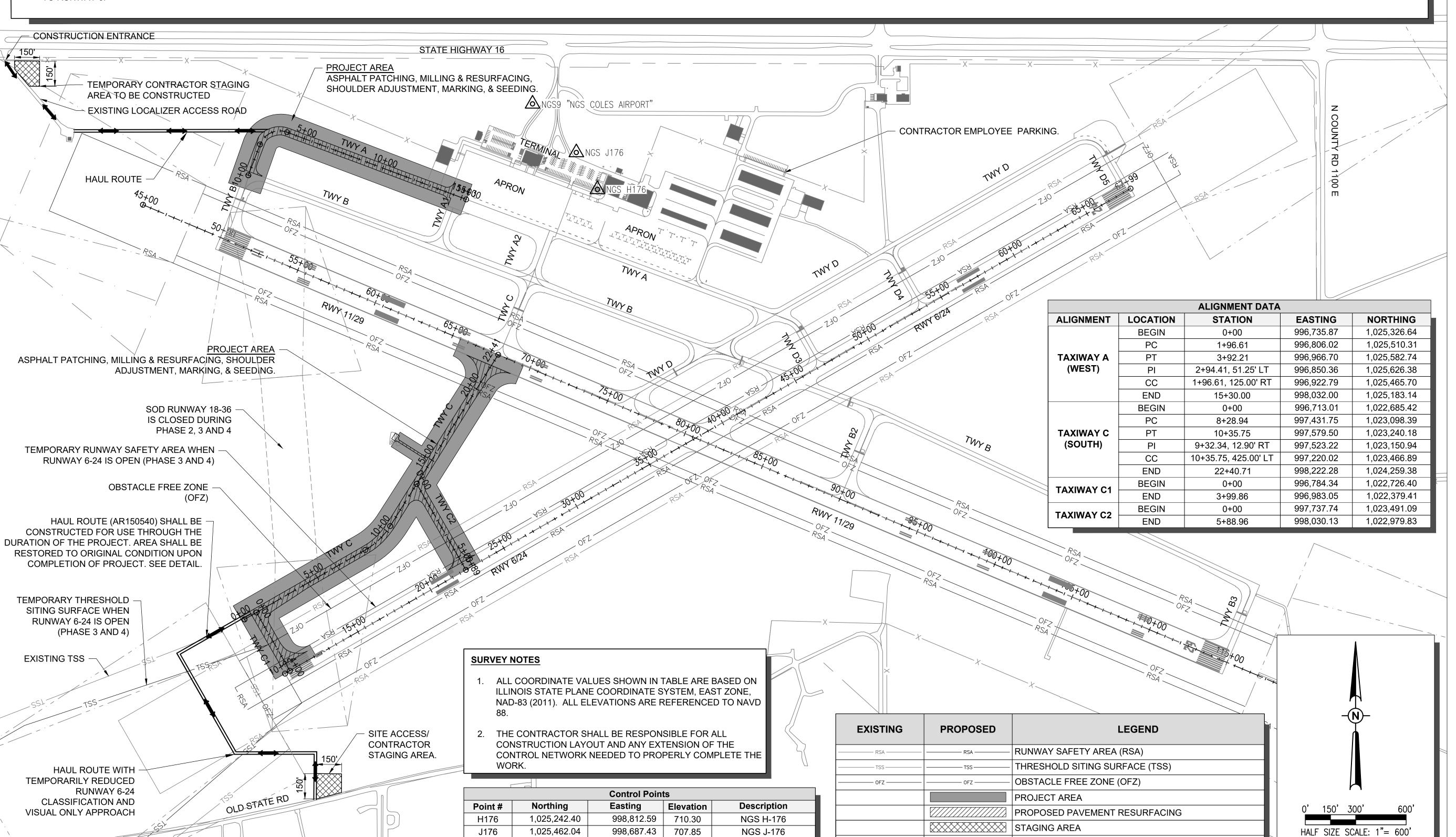


DESIGN BY: LDH 02/22/2022 DRAWN BY: HLE 02/22/2022 REVIEWED BY:

SHEET TITLE

FULL SIZE SCALE: 1"= 300'

SCOPE OF WORK

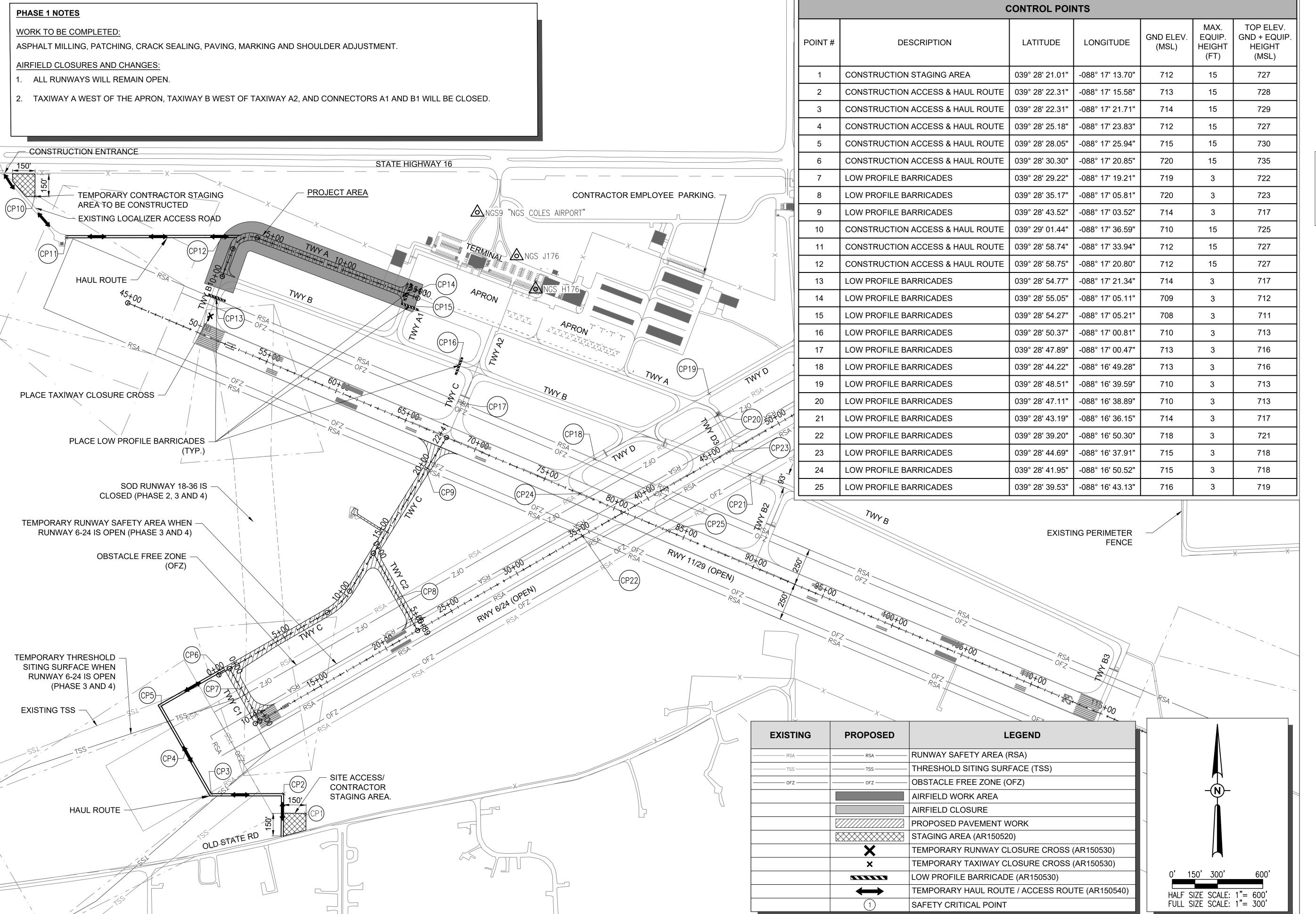


NGS COLES AIRPORT

1,025,751.34

998,426.74

NGS9





Hanson Professional Services Inc. 1525 S. 6th Street Springfield, IL 62568 phone: 217-788-2450 fax: 217-788-2503

Illinois Licensed
Professional Service Corporation
#184-001084

COLES COUNTY AIRPORT

AUTHORITY

COLES COLENTY MEMORIAL AIRPORT

REHABILITATE TAXIWAYS A & C

SBG Project No: 3-17-SBGP-TBD Contract No. CO070

IDA No: MTO-4923

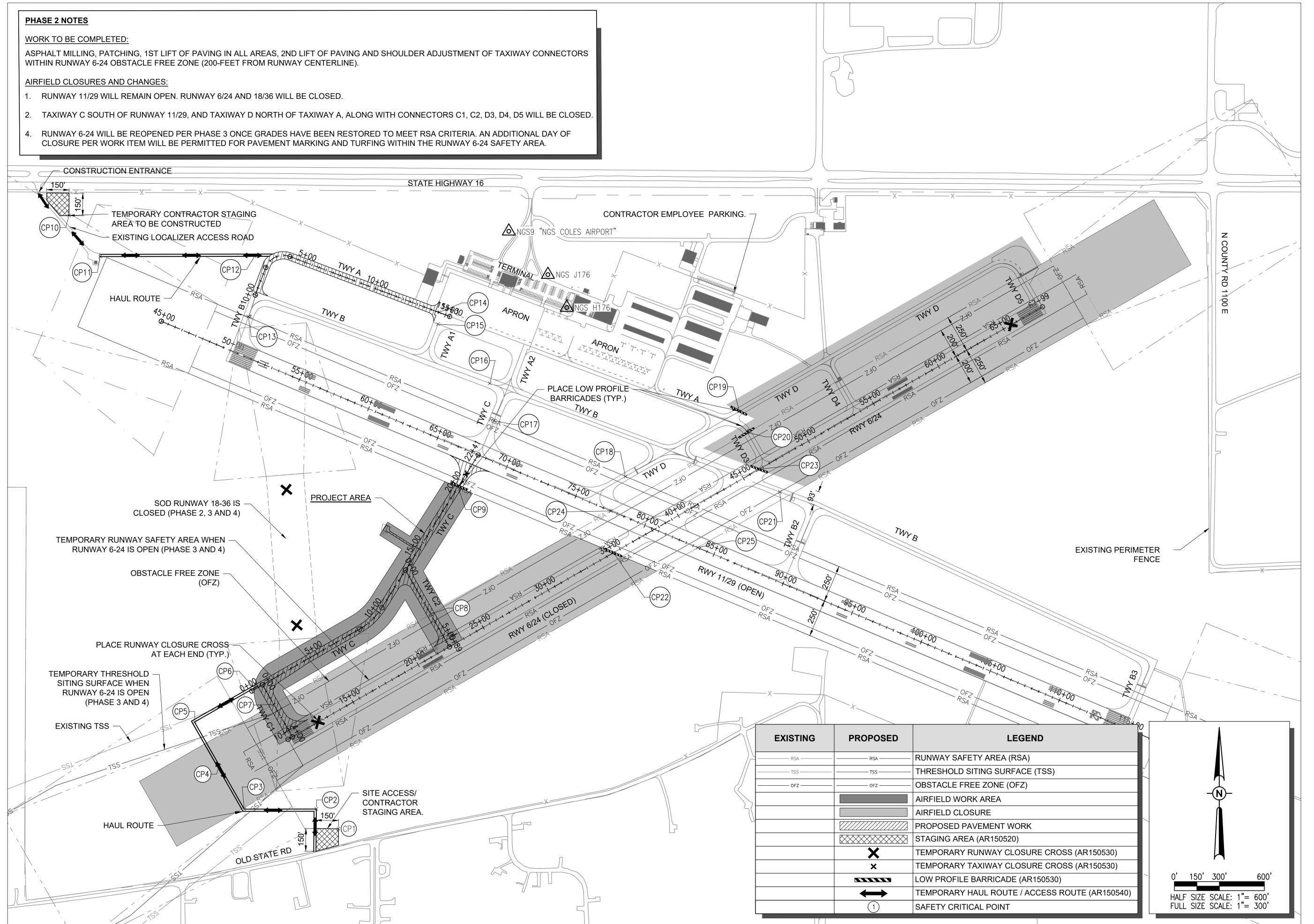
NO. DATE DESCRIPTION
DES DWN REV

ISSUE: 03/25/2022
PROJECT NO: 21A0092

DESIGN BY: LDH 02/22/2022
DRAWN BY: HLE 02/22/2022
REVIEWED BY:

CAD FILE: C-102-CSP.DWG

SHEET TITLE





Hanson Professional Services Inc. 1525 S. 6th Street Springfield, IL 62568 phone: 217-788-2450 fax: 217-788-2503

Illinois Licensed Professional Service Corporation #184-001084

COLES COUNTY AIRPORT

AUTHORITY

COLES COUNTY MEMORIAL AIRPORT

REHABILITATE TAXIWAYS A & C

SBG Project No: 3-17-SBGP-TBD Contract No. CO070

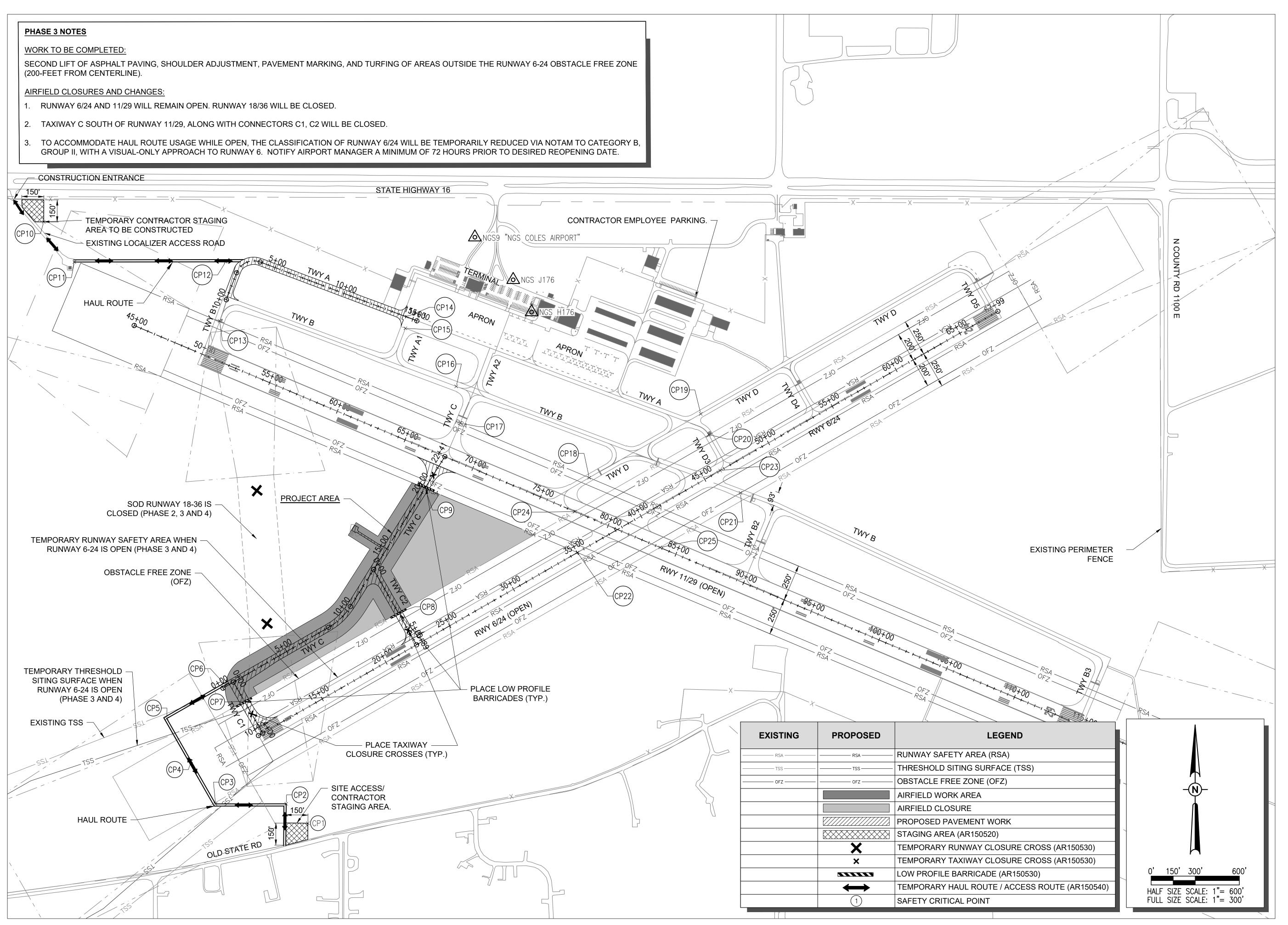
IDA No: MTO-4923

NO. DATE | DESCRIPTION | DES | DWN | REV | REV | REV | DESCRIPTION | DES | DWN | REV | DES | DWN | DWN

PROJECT NO: 21A0092
CAD FILE: C-102-CSP.DWG

DESIGN BY: LDH 02/22/2022 DRAWN BY: HLE 02/22/2022 REVIEWED BY:

SHEET TITLE





Hanson Professional Services Inc. 1525 S. 6th Street Springfield, IL 62568 phone: 217-788-2450 fax: 217-788-2503

Illinois Licensed
Professional Service Corporation
#184-001084

COLES COUNTY AIRPORT

AUTHORITY

COLES COLENTY MEMORIAL AIRPORT

REHABILITATE TAXIWAYS A & C

IDA No: MTO-4923

SBG Project No: 3-17-SBGP-TBD Contract No. CO070

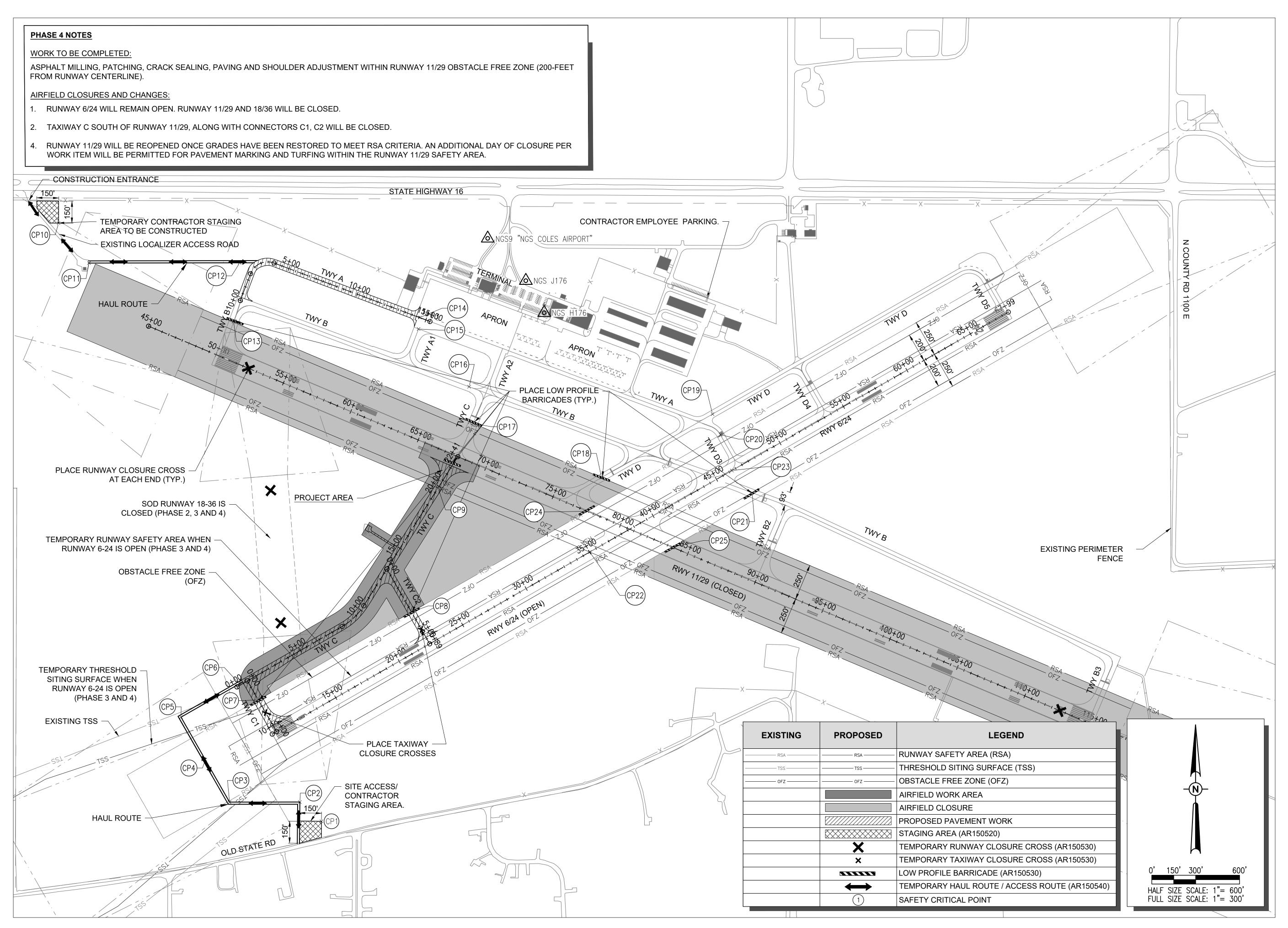
NO. DATE | DESCRIPTION | DES | DWN | REV |

ISSUE: 03/25/2022

PROJECT NO: 21A0092
CAD FILE: C-102-CSP.DWG
DESIGN BY: LDH 02/22/2022

DRAWN BY: HLE 02/22/2022
REVIEWED BY:

SHEET TITLE



HANSON

Engineering | Planning | Allied Services

Offices Nationwide www.hanson-inc.com

Hanson Professional Services Inc. 1525 S. 6th Street Springfield, IL 62568 phone: 217-788-2450 fax: 217-788-2503

Illinois Licensed
Professional Service Corporation
#184-001084

COLES COUNTY AIRPORT

AUTHORITY

COLES COLENTY MEMORIAL AIRPORT

REHABILITATE TAXIWAYS A & C

SBG Project No: 3-17-SBGP-TBD Contract No. CO070

IDA No: MTO-4923

NO. DATE | DESCRIPTION | DES | DWN | REV |

ISSUE: 03/25/2022

PROJECT NO: 21A0092
CAD FILE: C-102-CSP.DWG

DESIGN BY: LDH 02/22/2022

DRAWN BY: HLE 02/22/2022

REVIEWED BY:

SHEET TITLE

- 2. THE CONTRACTORS SHALL MINIMIZE DISRUPTION OF STANDARD OPERATING PROCEDURES FOR AERONAUTICAL ACTIVITY BY REMAINING WITHIN THE PRESCRIBED STAGING, CONSTRUCTION, AND 21. CONTRACTOR SHALL NOT REMOVE THE BARRICADES WITHOUT THE APPROVAL BY THE RESIDENT PHASING AREAS PRESENTED ON THE CONSTRUCTION SAFETY AND PHASING PLAN SHEETS.
- 3. NO UNAUTHORIZED PERSONNEL SHALL ENTER ANY AREA OF THE AIRPORT THAT COULD POTENTIALLY BE HAZARDOUS. THE AIRPORT MANAGER RESERVES THE RIGHT TO SUSPEND OPERATIONS IN ORDER TO MAINTAIN SAFETY AT THE AIRPORT
- 4. PRIOR TO ACCESSING THE AIRFIELD, ANY DESIGNATED CONTRACTOR OR SUBCONTRACTOR EMPLOYEES WHO WILL BE OPERATING OR ESCORTING A VEHICLE ON AN ACTIVE AREA OF THE AIRFIELD MUST ATTEND A 1 HOUR AIRFIELD SAFETY TRAINING AND ORIENTATION PROVIDED BY THE AIRPORT. PRIOR TO THE TRAINING, THE EMPLOYEES MUST BE FAMILIAR WITH THE "FAA GUIDE TO GROUND VEHICLE OPERATIONS", AND KEEP A HARD COPY IN THE VEHICLE FOR REFERENCE. THE GUIDE CAN BE FOUND AT: https://www.faa.gov/airports/runway_safety/media/Ground_Vehicle_Guide_Proof_Final.pdf
- NO CONSTRUCTION VEHICLES SHALL BE DRIVEN ACROSS ANY ACTIVE AIRFIELD PAVEMENT AREA WITHOUT AN APPROPRIATE ESCORT. CONSTRUCTION EQUIPMENT OR CONSTRUCTION ACTIVITY WILL NOT BE PERMITTED WITHIN 250' OF ANY ACTIVE RUNWAY CENTERLINE OR WITHIN 93' OF ANY OTHER ACTIVE AIRPORT TAXIWAY OR APRON UNLESS OTHERWISE NOTED
- 6. CONTRACTOR EQUIPMENT, VEHICLES, AND PROJECT MATERIALS SHALL BE STORED AT THE STAGING AREA SHOWN ON THE PLAN VIEW, EXCEPT AS OTHERWISE PROVIDED FOR AT THE PRECONSTRUCTION CONFERENCE.
- 7. ALL CONSTRUCTION EQUIPMENT OPERATING IN THE PRESCRIBED CONSTRUCTION AREA IS REQUIRED TO DISPLAY A CHECKERBOARD FLAG PROPERLY LOCATED OR A ROTATING BEACON (STROBE) AS SPECIFIED IN AC 150/5210-5, "PAINTING, MARKING, AND LIGHTING OF VEHICLES USED ON AN AIRPORT" LATEST EDITION.
- NO CONSTRUCTION MATERIAL STOCKPILES SHALL BE LOCATED WITHIN 500' OF ANY ACTIVE RUNWAY, WITHIN 93' OF ANY OTHER ACTIVE AIRPORT OPERATIONS AREA, OR PENETRATE A PART 77 IMAGINARY SURFACE (PROVIDED BY THE RESIDENT ENGINEER/TECHNICIAN) EXTENDING OUT AND UPWARDS FROM ALL SIDES OF AN ACTIVE RUNWAY.
- CLOSED AIRFIELD PHASING AREAS, OPEN TRENCHES, AND STOCKPILED MATERIALS AT THE CONSTRUCTION SITE SHALL BE PROMINENTLY MARKED WITH LIGHTED BARRICADES WITH STEADY BURNING OR FLASHING RED LIGHTS AS SPECIFIED IN 150/5370-2, "OPERATIONAL SAFETY ON AIRPORT DURING CONSTRUCTION", LATEST EDITION. LIGHTED BARRICADES MUST BE NO TALLER THAN 18" (EXCLUSIVE OF SUPPLEMENTARY LIGHTS AND FLAGS) ON THE TAXIWAYS AND COMPLY WITH ADVISORY CIRCULAR 150/5370-2, LATEST EDITION. CONTRACTOR SHALL NIGHT CHECK BARRICADES DAILY FOR PROPER OPERATION.
- 10. OPEN TRENCHES, EXCAVATIONS, AND STOCKPILED MATERIALS AT THE CONSTRUCTION SITE SHOULD BE PROMINENTLY MARKED WITH ORANGE FLAGS AND LIGHTED WITH FLASHING RED LIGHTS DURING HOURS OF RESTRICTED VISIBILITY AND/OR DARKNESS.
- 11. NO CONSTRUCTION EQUIPMENT GREATER THAN 25' TALL WILL BE PERMITTED ON THE AIRPORT WITHOUT THE APPROVAL OF THE AIRPORT MANAGER AND ADDITIONAL AIRSPACE APPROVAL BY THE FAA. AIRSPACE APPROVALS REQUIRE CONSIDERABLE LEAD TIME AND SHOULD BE REQUESTED WELL IN ADVANCE.
- 12. NO OPEN FLAME WELDING OR TORCH CUTTING OPERATION IS PERMITTED UNLESS ADEQUATE FIRE AND SAFETY PRECAUTIONS ARE PROVIDED AND HAVE BEEN APPROVED BY THE AIRPORT MANAGER NO FLARE POTS ARE ALLOWED ON THE PROJECT.
- 13. SOIL, DEBRIS, AND LOOSE MATERIAL DROPPED OR TRUCKED ONTO AIRPORT ROADS, TAXIWAYS, AND SOD SURFACES, OR WHICH CAN BE BLOWN ONTO SUCH SURFACES, SHALL BE IMMEDIATELY SWEPT. PICKED UP AND REMOVED. OR PLACED INTO CLOSED CONTAINERS. ANY DAMAGE TO AIRPORT PROPERTY SHALL BE REPAIRED IMMEDIATELY AT NO COST TO THE OWNER.
- 14. CONTRACTOR SHALL TAKE MEASURES TO AVOID TRACKING BITUMINOUS TACK COAT ASSOCIATED WITH PAVING PROJECTS ONTO ADJACENT PAVEMENT AREAS, ESPECIALLY GROOVED RUNWAY PAVEMENTS, UNLESS SUFFICIENT PROTECTION HAS BEEN APPLIED. HEAVY TRACKING OR DAMAGE TO ADJACENT PAVEMENTS AND GROOVED SURFACES MAY BE CAUSE FOR STOPPING THE WORK UNTIL ACCEPTABLE PROTECTION OR CHANGE IN WORK METHODS HAS BEEN PROVIDED.
- 15. EACH CONTRACTOR SHALL BE RESPONSIBLE FOR LOCATING AND MAINTAINING AIRPORT LIGHTING AND NAVIGATIONAL ELECTRICAL SYSTEMS DURING CONSTRUCTION. A CONTACT PERSON AND TELEPHONE NUMBER FOR 24 HOUR EMERGENCY IMMEDIATE REPAIR SHALL BE SUBMITTED TO THE AIRPORT MANAGER AND RESIDENT ENGINEER/TECHNICIAN. HAUL ROUTES CROSSING PAVEMENT, DRAINAGE, MISCELLANEOUS. STRUCTURES AND/OR AIRFIELD CABLES SHALL BE PROTECTED FROM DAMAGE.
- 16. ALL AIRCRAFT AND AIRPORT OPERATIONS HAVE THE RIGHT-OF-WAY. CONTRACTOR TO YIELD TO VEHICLES AND REMAIN CLEAR AT ALL TIMES.
- 17. CONTRACTOR SHALL PLACE, SECURE, AND MAINTAIN LIGHTED BARRICADES AND CLOSURE CROSSES WHEN A RUNWAY/TAXIWAY/APRON IS CLOSED OR AS REQUIRED BY THE PLANS AND DESIGNATED BY THE RESIDENT ENGINEER/TECHNICIAN.
- 18. CONTRACTOR SHALL MARK HAZARDOUS AREA WITH STEADY-BURNING OR FLASHING RED LIGHTS DURING PERIODS OF LOW VISIBILITY AS REQUIRED.

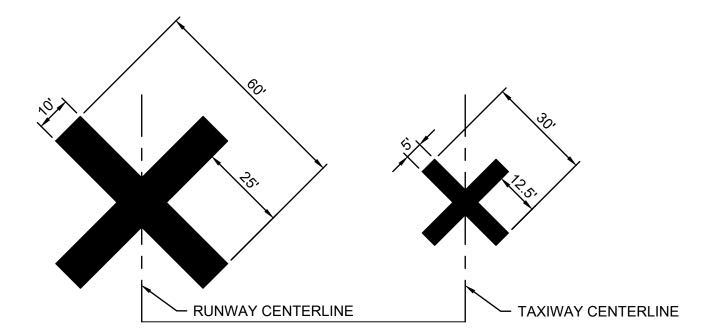
- 19. THE CONTRACTOR SHALL PERIODICALLY PERFORM ONSITE INSPECTIONS THROUGHOUT THE DURATION OF THE PROJECT WITH THE IMMEDIATE REMEDY OF ANY DIFFERENCES, WHETHER CAUSED BY NEGLIGENCE, OVERSIGHT, OR PROJECT SCOPE CHANGE.
- 20. CONTRACTOR SHALL MOVE MAINTENANCE OF TRAFFIC COMPONENTS AT THE WRITTEN DIRECTION OF THE RESIDENT ENGINEER/TECHNICIAN AT NO ADDITIONAL COST.
- ENGINEER/TECHNICIAN.
- 22. CONTRACTOR SHALL MAINTAIN FLASHERS, SIGNS AND/OR BARRICADES AS REQUIRED BY THE PLANS, CITY OR COUNTY REGULATIONS OR CONTRACTOR ACTIVITIES. CONTRACTOR SHALL OBTAIN ANY AND ALL REQUIRED LOCAL PERMITS UNLESS SPECIFIED OTHERWISE.
- 23. THE CONTRACTOR SHALL UTILIZE WATER AND/OR CHEMICALS APPROVED BY THE RESIDENT ENGINEER/TECHNICIAN AS NECESSARY TO CONTROL DUST.
- 24. THE CONTRACTOR WILL BE RESPONSIBLE FOR IMPLEMENTING MEASURES TO CONTROL OR AVOID CREATING ATTRACTANTS TO WILDLIFE. MEASURES MAY INCLUDE CONTINUOUSLY REMOVING ANY WASTE OR LOOSE MATERIALS, PLACEMENT OF MATERIALS IN APPROPRIATE STORAGE CONTAINERS. PROPERLY MAINTAINING FENCES AND GATES TO PREVENT ACCESS. AND PREVENTING PONDING OF WATER THROUGHOUT THE SITE.
- 25. UNLESS SPECIFIED OTHERWISE, COST FOR SAFETY, STAGING, AND TRAFFIC MAINTENANCE ITEMS IS TO BE CONSIDERED INCIDENTAL TO THE PROJECT. SEPARATE PAYMENT SHALL NOT BE MADE.
- 26. THE CONTRACTOR SHALL HAVE THE SAFETY PLAN COMPLIANCE DOCUMENT (SPCD), AS DETAILED IN THE SPECIAL PROVISIONS, SUBMITTED AND APPROVED PRIOR TO BEING ISSUED "NOTICE TO PROCEED".
- 27. ALL RUNWAY/TAXIWAY CLOSURES SHALL BE COORDINATED WITH AIRPORT MANAGEMENT A MINIMUM OF 7 DAYS BEFORE THE DESIRED CLOSING TIME TO ALLOW FOR THE PROPER COORDINATION. AIRPORT MANAGEMENT HAS COMPLETE AUTHORITY IN DETERMINING WHEN THE RUNWAY/TAXIWAY MAY BE CLOSED.
- 28. RUNWAY/TAXIWAY CLOSURE PROCEDURES:
 - CONTACT THE AIRPORT MANAGEMENT OR ASSIGNED REPRESENTATIVE A MINIMUM OF 7 DAYS BEFORE THE DESIRED CLOSING TIME
 - ISSUANCE OF NOTAM AND DEACTIVATION OF THE APPLICABLE AIRFIELD LIGHTING AND
 - NAVAIDS BY THE AIRPORT MANAGEMENT AND/OR FAA.

BARRICADE NOTES

- PLACEMENT OF CROSSES AND BARRICADES.
- ONLY AT THE TIME THAT ALL OF THE ABOVE ARE COMPLETED MAY ANY CONSTRUCTION OPERATIONS BEGIN WITHIN THE RUNWAY/TAXIWAY AIR OPERATIONS AREA.

RUNWAY/TAXIWAY RE-OPENING PROCEDURES:

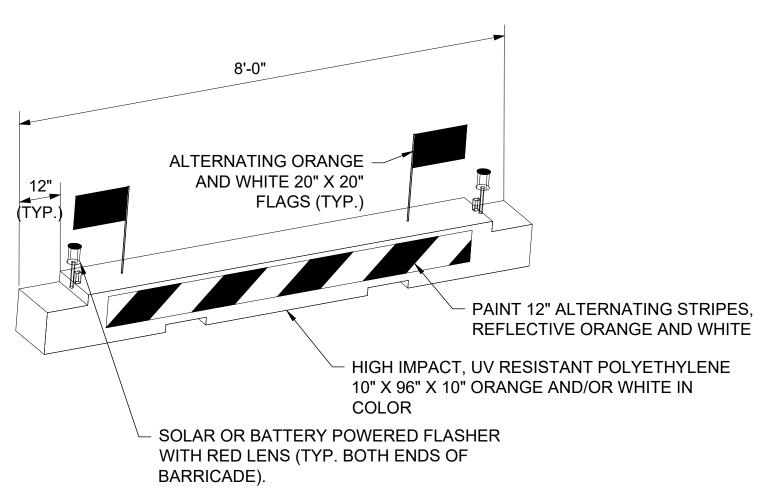
- ENSURE ALL PERSONNEL, EQUIPMENT AND MATERIALS ARE CLEAR OF THE AIR OPERATIONS
- INSPECT THE AREA FOR LOOSE OR TRACKED DEBRIS. PAVEMENT DROP-OFFS. AND OPEN TRENCHES.
- CONTACT AIRPORT MANAGEMENT OR REPRESENTATIVE FOR FINAL INSPECTION OF THE
- REMOVE BARRICADES AND CROSSES.
- ACTIVATION OF THE AIRFIELD LIGHTING AND NAVAIDS AND CANCELLATION OF THE NOTAM BY THE AIRPORT MANAGEMENT AND/OR FAA



TEMPORARY CLOSURE CROSS DETAIL

NOT TO SCALE

- 1. TEMPORARY "CLOSED RUNWAY" AND "CLOSED TAXIWAY" MARKINGS SHALL BE "AVIATION YELLOW"
- 2. TEMPORARY "CLOSED RUNWAY" AND "CLOSED TAXIWAY" MARKINGS SHALL BE CONSTRUCTED OF PLYWOOD, DOUBLE-LAYERED SNOW FENCE OR APPROVED FABRIC AND SHALL BE SECURED TO PAVEMENT BY SANDBAGS OR OTHER APPROVED METHOD.
- 3. TEMPORARY "CLOSED RUNWAY" MARKINGS SHALL BE PLACED OVER THE RUNWAY DESIGNATION NUMBERS UNLESS OTHERWISE DIRECTED BY THE RESIDENT ENGINEER/TECHNICIAN.
- 7. COST FOR PROVIDING, PLACING, MAINTAINING, RELOCATING AND REMOVING "CLOSED RUNWAY" AND "CLOSED TAXIWAY" MARKINGS SHALL BE INCLUDED AS AN INCIDENTAL COST TO THE CONTRACT, UNLESS OTHERWISE NOTED.



LOW PROFILE AIRCRAFT BARRICADE DETAIL

- 1. ALL CONSTRUCTION SIGNS AND TRAFFIC CONTROL DEVICES SHALL CONFORM TO THE MANUAL ON UNIFORM TRAFFIC CONTROL DEVICES INCLUDING THE ILLINOIS SUPPLEMENT (LATEST EDITION) AND THE FAA ADVISORY CIRCULARS (LATEST EDITION) UNLESS NOTED OTHERWISE. THE FAA OR MORE STRINGENT SPECIFICATIONS SHALL GOVERN.
- 2. BARRICADES SHALL BE INTERLOCKED END TO END OVER THE LENGTH OF THE PAVEMENT WHERE PROTECTING OPEN RUNWAYS, AND SPACED END TO END A MAXIMUM OF 4 FEET IN OTHER ALL OTHER AREAS. BARRICADES ARE TO BE SET BACK FROM THE ACTIVE RUNWAY OR TAXIWAY CENTERLINE THE DISTANCE AS SHOWN ON THE PLANS.
- 3. CONSTRUCTION RED WARNING LIGHT: THESE ARE PORTABLE, LENS DIRECTED, ENCLOSED LIGHTS. THE COLOR OF THE LIGHT EMITTED SHALL BE RED. THEY MAY BE USED IN EITHER A STEADY BURN (TYPE C) OR LOW INTENSITY FLASHING MODE (TYPE A) UNLESS NOTED OTHERWISE.
- 4. THE LIGHTING SHALL BE MAINTAINED IN OPERATION DURING THE HOURS OF DARKNESS BETWEEN 1/2 HOUR AFTER SUNSET AND 1/2 HOUR BEFORE SUNRISE AND WHEN CONDITIONS EXIST WHICH TEND TO OBSCURE VISION.
- BARRICADES SHALL BE SECURED TO THE GROUND BY APPROVED METHODS TO PREVENT MOVEMENT BY PROP WASH, JET BLAST OR OTHER WIND CURRENTS.
- 6. THE ONLY COLOR COMBINATION ON BARRICADES IS ORANGE AND WHITE. THE ORANGE STRIPES SHALL BE ENCAPSULATED LENS REFLECTIVE SHEETING. THE WHITE STRIPES SHALL BE EITHER ENCAPSULATED OR ENCLOSED LENS REFLECTIVE SHEETING AND MUST BE IN ACCEPTABLE CONDITION.
- 7. COST FOR PROVIDING, PLACING, MAINTAINING, RELOCATING AND REMOVING BARRICADES SHALL BE INCLUDED AS AN INCIDENTAL COST TO THE CONTRACT, UNLESS OTHERWISE NOTED.



Offices Nationwide www.hanson-inc.com

Hanson Professional Services Inc. 1525 S. 6th Street Springfield, IL 62568 phone: 217-788-2450 fax: 217-788-2503

Illinois Licensed **Professional Service Corporation** #184-001084



REHABILITATE TAXIWAYS A & C

IDA No: MTO-4923 SBG Project No: 3-17-SBGP-TBD

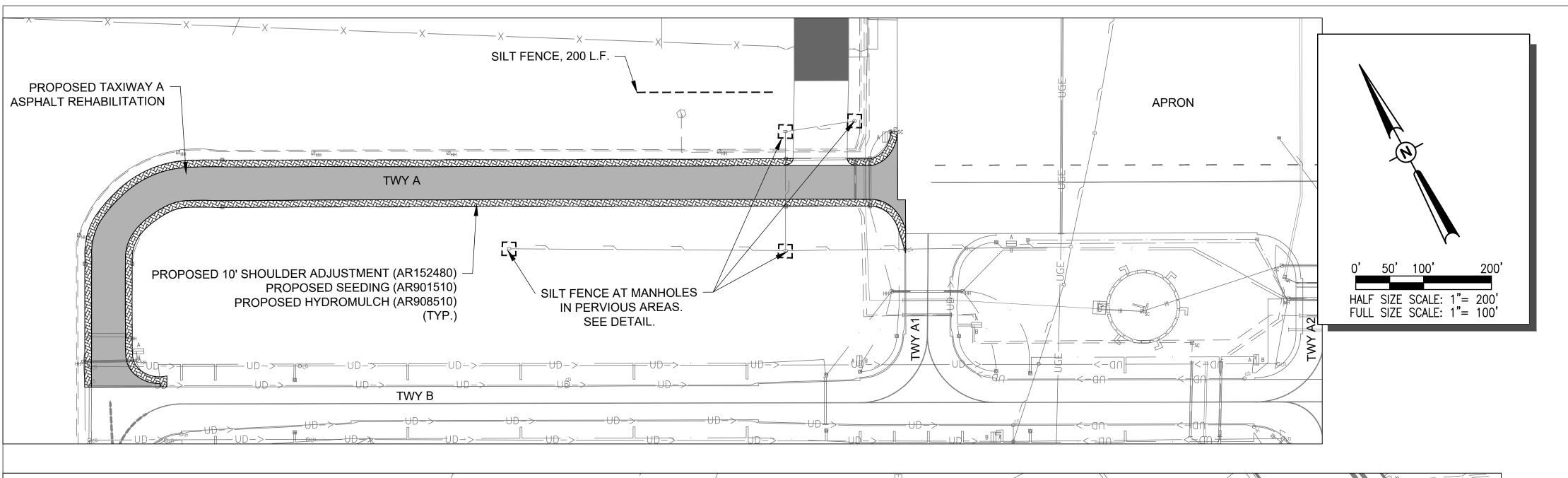
Contract No. CO070

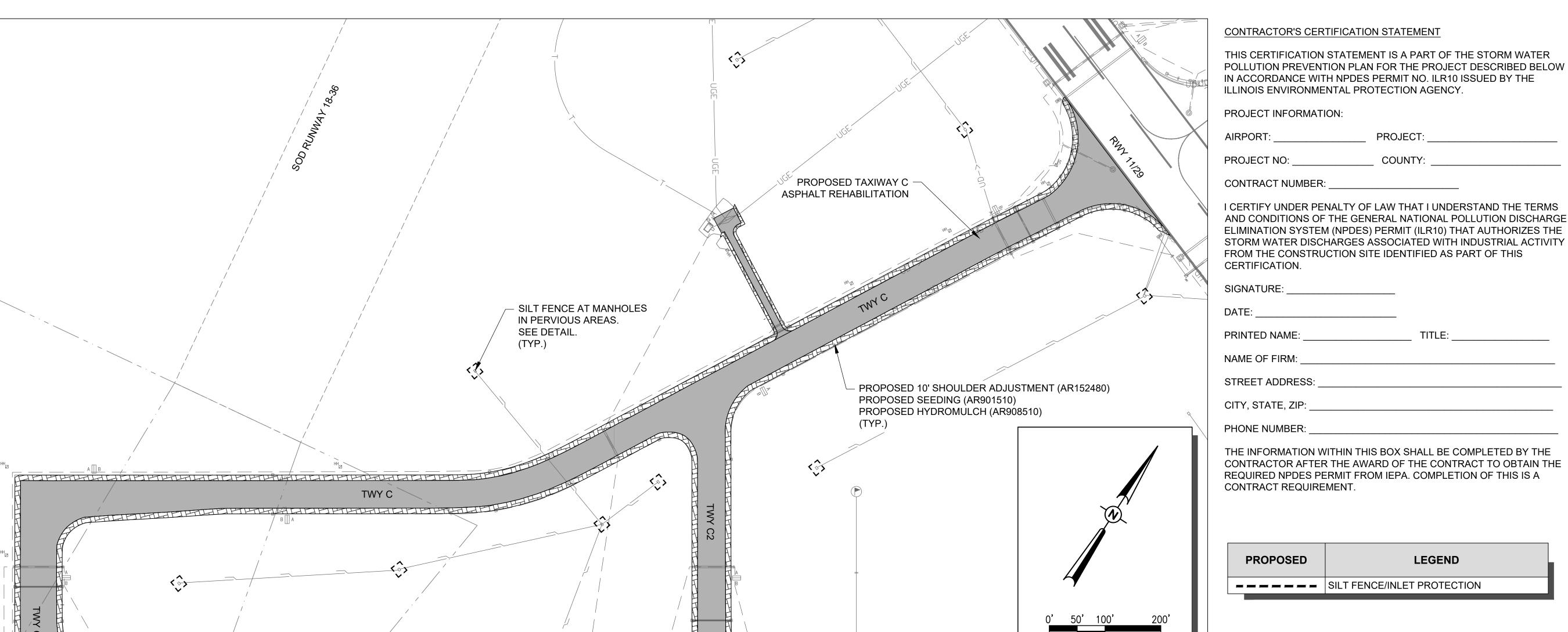
NO.	DATE	DESCRIPTION		
NO.	DATE	DES	DWN	REV
SSUE:	03/25/20)22		
ROJEC	CT NO: 2	1A009	2	
AD FIL	.E: C-102	2-CSP	.DWG	
ESIGN	BY: LD	H 02/2	22/202	2

SAFETY NOTES AND DETAILS

DRAWN BY: HLE 02/22/2022

REVIEWED BY:





RWY 6/24



Offices Nationwide www.hanson-inc.com

Hanson Professional Services Inc. 1525 S. 6th Street Springfield, IL 62568 phone: 217-788-2450 fax: 217-788-2503

Illinois Licensed Professional Service Corporation #184-001084

COLES COUNTY AIRPORT AUTHORITY The street of th COLES COLETTY MEMORIAL AIRPORT

REHABILITATE TAXIWAYS A & C

IDA No: MTO-4923

PROJECT:

COUNTY:

LEGEND

HALF SIZE SCALE: 1"= 200'

FULL SIZE SCALE: 1"= 100'

SBG Project No: 3-17-SBGP-TBD Contract No. CO070

NO.	DATE	DES	CRIPT	ION
INO.	DAIL	DES	DWN	REV
ISSUE:	03/25/20)22		

PROJECT NO: 21A0092 CAD FILE: C-181-SWP.DWG DESIGN BY: LDH 03/08/2022 DRAWN BY: HLE 03/08/2022

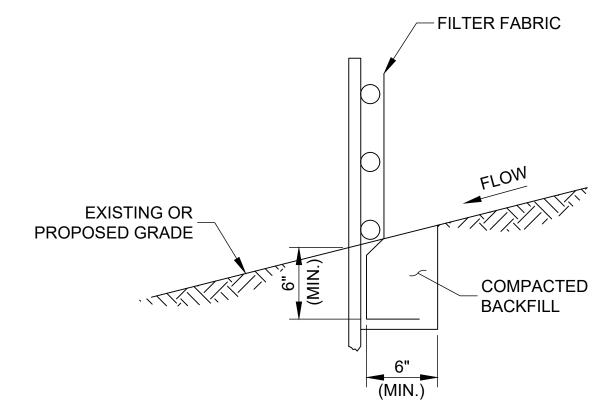
REVIEWED BY:

SHEET TITLE

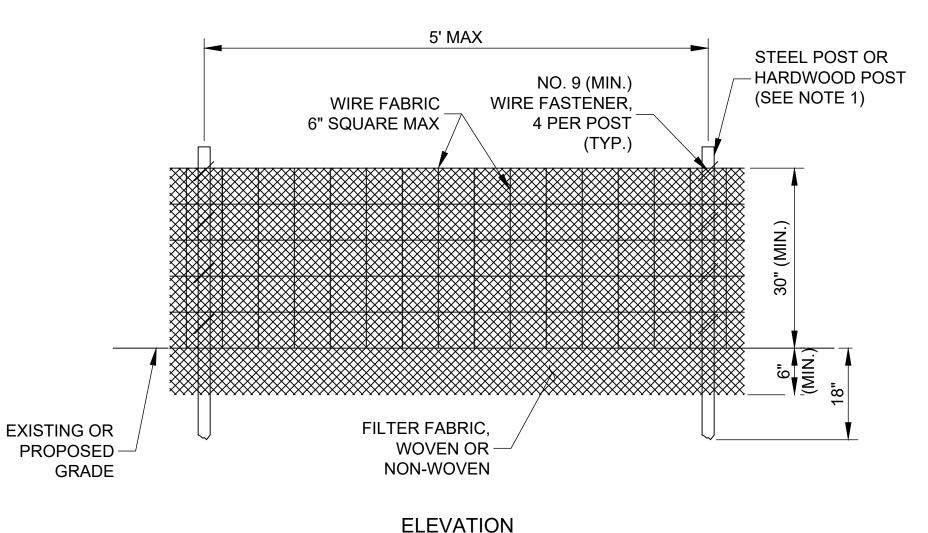
STORMWATER POLLUTION PREVENTION PLAN

NOTES:

- 1. FENCE POST SHALL BE EITHER STEEL "T" LINE POST OR HARDWOOD POST WITH A MINIMUM SECTIONAL AREA OF 2.0 SQUARE INCHES. A CARPENTER'S (NOMINAL) 2"x2" POST WILL MEET SPECIFICATIONS.
- 2. TOP AND BOTTOM WIRE OF WIRE FABRIC SHALL BE MINIMUM GAGE NO. 9. INTERMEDIATE WIRES OF THE WIRE FABRIC SHALL BE MINIMUM GAGE NO. 11
- 3. WIRE FABRIC SHALL BE SECURELY FASTENED TO FENCE POSTS WITH NO. 9 GAGE WIRE MINIMUM. FOUR (4) FASTENERS PER POST REQUIRED.
- 4. FILTER FABRIC SHALL BE SECURELY FASTENED TO WIRE FABRIC AND POSTS WITH TIES OR STAPLES SPACED AT 12" APART AT THE TOP, MIDDLE AND BOTTOM.
- 5. WHEN TWO SECTIONS OF FILTER FABRIC MEET, THEY SHALL BE OVERLAPPED BY 6" AND FOLDED AND ATTACHED TO THE WIRE FABRIC AT A POST.
- 6. FILTER FABRIC SHALL BE IN ACCORDANCE WITH SPECIAL PROVISIONS WITH APPARENT OPENING SIZE (AOS) OF AT LEAST 40 FOR NONWOVEN AND WOVEN. THE FABRIC MUST MEET THE APPLICABLE STANDARDS OF AASHTO 288-00 (Article IV, Section B.1.j.1.f.i, AS AMENDED), OR EQUIVALENT.
- 7. A MAXIMUM OF 5 FEET IS USED FOR POST-TO-POST SPACING.
- 8. SOIL DISTURBANCE SHALL BE CONDUCTED IN SUCH A MANNER AS TO MINIMIZE EROSION. SOIL STABILIZATION MEASURES SHALL CONSIDER THE TIME OF YEAR, SITE CONDITIONS AND THE USE OF TEMPORARY OR PERMANENT MEASURES.
- ALL STORM SEWERS THAT ARE OR WILL BE FUNCTIONING DURING CONSTRUCTION SHALL BE PROTECTED BY AN APPROPRIATE SEDIMENT CONTROL MEASURE.
- 10. SILT FENCE SHALL BE INSTALLED PRIOR TO ANY GRADING WORK IN THE AREA TO BE PROTECTED. PERIODIC INSPECTION SHALL BE PERFORMED AND REQUIRED MAINTENANCE SHALL BE PROVIDED AFTER EACH RAIN EVENT.
- 11. MAINTENANCE SHALL BE PERFORMED AS NEEDED AND MATERIAL REMOVED AND REPLACED WHEN BULGES DEVELOP IN THE SILT FENCE.
- 12. IF DEWATERING SERVICES ARE USED, ADJOINING PROPERTIES AND DISCHARGE LOCATIONS SHALL BE PROTECTED FROM EROSION. DISCHARGES SHALL BE ROUTED THROUGH AN EFFECTIVE SEDIMENT CONTROL MEASURE (E.G. SEDIMENT TRAP, SEDIMENT BASIN, OR OTHER APPROPRIATE MEASURE).
- 13. FENCE POSTS SHALL BE REMOVED WHEN DIRECTED AT PROJECT END.
- 14. THE EROSION CONTROL MEASURES INDICATED ON THE PLANS ARE THE MINIMUM REQUIREMENTS. ADDITIONAL MEASURES MAY BE REQUIRED, AS DIRECTED BY THE ENGINEER OR GOVERNING AGENCY.



FABRIC ANCHOR DETAIL



NOTES:

CATCH BASIN

OR INLET

WIRE AND

FILTER FABRIC

- 1. FILTER FABRIC SHALL BE EMBEDDED 8" INTO THE SOIL.
- 2. INSPECTION SHALL BE FREQUENT AND REPAIR/REPLACEMENT SHALL BE MADE PROMPTLY AS NEEDED.
- 3. SILT FENCE SHALL BE REMOVED WHEN IT HAS SERVED ITS USEFULNESS AT THE DIRECTION OF THE AIRPORT REPRESENTATIVE OR OWNER SO AS NOT TO BLOCK OR IMPEDE STORM FLOW OR DRAINAGE. CONTRACTOR SHALL PLACE SEED AND MULCH AROUND STRUCTURES PER LANDSCAPING PLAN. COST OF REMOVAL SHALL BE INCLUDED IN THE CONTRACT UNIT PRICE FOR SILT FENCE.
- I. AREAS DISTURBED OUTSIDE OF CONSTRUCTION LIMITS DURING PLACEMENT OF INLET PROTECTION TO BE RE-GRADED, SEEDED AND MULCHED, COST INCIDENTAL TO SILT FENCE.
- 5. FENCE AND POSTS SHALL BE REMOVED WHEN DIRECTED AT PROJECT END.
- 6. PAID UNDER AR156510 SILT FENCE

SILT FENCE AT MANHOLES IN PERVIOUS AREAS



- A. SEDIMENT CONTROL MEASURES SHALL BE INSTALLED PRIOR TO THE COMMENCEMENT OF HYDROLOGIC DISTURBANCE OF UPLAND AREAS.
- B. FOR THOSE DEVELOPMENTS THAT REQUIRE A DESIGNATED EROSION CONTROL INSPECTOR (DECI), INSPECTIONS AND DOCUMENTATION SHALL BE PERFORMED, AT A MINIMUM:
 - UPON COMPLETION OF SEDIMENT AND RUNOFF CONTROL MEASURES (INCLUDING PERIMETER CONTROLS AND DIVERSIONS), PRIOR TO PROCEEDING WITH ANY OTHER EARTH DISTURBANCE OR GRADING.
 - AFTER EVERY SEVEN (7) CALENDAR DAYS OR STORM EVENT WITH GREATER THAN 0.5 INCH OF RAINFALL OR LIQUID EQUIVALENT PRECIPITATION.
- C. SOIL DISTURBANCE SHALL BE CONDUCTED IN SUCH A MANNER AS TO MINIMIZE EROSION. IF STRIPPING, CLEARING, GRADING, OR LANDSCAPING ARE TO BE DONE IN PHASES, THE PERMITTEE SHALL PLAN FOR APPROPRIATE SOIL EROSION AND SEDIMENT CONTROL MEASURES.
- D. A STABILIZED MAT OF CRUSHED STONE MEETING IDOT GRADATION CA-01 UNDERLAIN WITH FILTER FABRIC AND IN ACCORDANCE WITH THE ILLINOIS URBAN MANUAL, OR OTHER APPROPRIATE MEASURE(S) AS APPROVED BY THE ENFORCEMENT OFFICER, SHALL BE INSTALLED AT ANY POINT WHERE TRAFFIC WILL BE ENTERING OR LEAVING A CONSTRUCTION SITE. SEDIMENT OR SOIL REACHING AN IMPROVED PUBLIC RIGHT OF WAY, STREET, ALLEY OR PARKING AREA SHALL BE REMOVED BY SCRAPING OR STREET CLEANING AS ACCUMULATIONS WARRANT AND TRANSPORTED TO A CONTROLLED SEDIMENT DISPOSAL AREA.
- E. TEMPORARY DIVERSIONS SHALL BE CONSTRUCTED AS NECESSARY TO DIRECT ALL RUNOFF FROM HYDROLOGICALLY DISTURBED AREAS TO AN APPROPRIATE SEDIMENT TRAP OR BASIN.
- F. DISTURBED AREAS SHALL BE STABILIZED WITH TEMPORARY OR PERMANENT MEASURES WITHIN SEVEN (7) CALENDAR DAYS FOLLOWING THE END OF ACTIVE HYDROLOGIC DISTURBANCE OR REDISTURBANCE.
- G. ALL STOCKPILES SHALL HAVE APPROPRIATE MEASURES TO PREVENT EROSION. STOCKPILES SHALL NOT BE PLACED IN FLOOD PRONE AREAS OR WETLANDS AND DESIGNATED BUFFERS.
- H. SLOPES STEEPER THAN 3H:1V SHALL BE STABILIZED WITH APPROPRIATE MEASURES AS APPROVED BY THE ENFORCEMENT OFFICER.
- . APPROPRIATE EROSION CONTROL BLANKET SHALL BE INSTALLED ON ALL INTERIOR DETENTION BASIN SIDE SLOPES BETWEEN THE NORMAL WATER LEVEL AND HIGH WATER LEVEL.
- J. STORM SEWERS THAT ARE OR WILL BE FUNCTIONING DURING CONSTRUCTION SHALL BE PROTECTED BY AN APPROPRIATE SEDIMENT CONTROL MEASURE.
- K. IF DEWATERING SERVICES ARE USED, ADJOINING PROPERTIES AND DISCHARGE LOCATIONS SHALL BE PROTECTED FROM EROSION AND SEDIMENTATION. DISCHARGES SHALL BE ROUTED THROUGH AN APPROVED ANIONIC POLYMER DEWATERING SYSTEM OR A SIMILAR MEASURE AS APPROVED BY THE ENFORCEMENT OFFICER. DEWATERING SYSTEMS SHOULD BE INSPECTED DAILY DURING OPERATIONAL PERIODS. THE ENFORCEMENT OFFICER, OR APPROVED REPRESENTATIVE, MUST BE PRESENT AT THE COMMENCEMENT OF DEWATERING ACTIVITIES.
- L. IF INSTALLED SOIL EROSION AND SEDIMENT CONTROL MEASURES DO NOT MINIMIZE SEDIMENT LEAVING THE DEVELOPMENT SITE, ADDITIONAL MEASURES SUCH AS ANIONIC POLYMERS OR FILTRATION SYSTEMS MAY BE REQUIRED BY THE ENFORCEMENT OFFICER.
- M. ALL TEMPORARY AND PERMANENT EROSION CONTROL MEASURES MUST BE MAINTAINED AND REPAIRED AS NEEDED. THE PROPERTY OWNER SHALL BE ULTIMATELY RESPONSIBLE FOR MAINTENANCE AND REPAIR.
- N. ALL TEMPORARY SEDIMENT CONTROL MEASURES SHALL BE REMOVED WITHIN 30 DAYS AFTER FINAL SITE STABILIZATION IS ACHIEVED OR AFTER THE TEMPORARY MEASURES ARE NO LONGER NEEDED.
- O. THE EROSION CONTROL MEASURES INDICATED ON THE PLANS ARE THE MINIMUM REQUIREMENTS. ADDITIONAL MEASURES MAY BE REQUIRED, AS DIRECTED BY THE ENGINEER, ENFORCEMENT OFFICER, OR OTHER GOVERNING AGENCY.

STORM WATER POLLUTION PREVENTION NOTES

GENERAL

THE CONTRACTOR SHALL IMPLEMENT ALL PROVISIONS OF THE CONTRACT DOCUMENTS TO ASSURE THAT STORM WATER POLLUTION PREVENTION ITEMS ARE CONSTRUCTED AND MAINTAINED IN A TIMELY MANNER. SEDIMENTATION MUST NOT BE TRANSPORTED OFF THE CONSTRUCTION SITE. PERMANENT DRAINAGE FEATURES AND VEGETATIVE MEASURES SHALL BE PROVIDED AS SOON AS POSSIBLE.

THE MAINTENANCE OF ALL STORM WATER POLLUTION PREVENTION MEASURES IS INCIDENTAL TO THE ASSOCIATED ITEM.

POLLUTION PREVENTION MEASURES

THE CONTRACTOR SHALL BE REQUIRED TO IMPLEMENT AND MAINTAIN STORM WATER POLLUTION PREVENTION PRACTICES AND MEASURES PRIOR TO THE STRIPPING OF EXISTING VEGETATION WHEREVER POSSIBLE AND AS SOON AS CONSTRUCTION PERMITS IN OTHER AREAS. POLLUTION CONTROL MEASURES SHALL BE IN ACCORDANCE WITH THE CONTRACT DOCUMENTS, INCLUDING THESE CONSTRUCTION PLANS, AND WITH STANDARDS AND SPECIFICATIONS FOR SOIL EROSION AND SEDIMENT CONTROL, ILLINOIS ENVIRONMENTAL PROTECTION AGENCY, CURRENT ISSUE. THE CONTRACTOR SHALL ADJUST HIS OPERATIONS AND IMPLEMENT POLLUTION CONTROL MEASURES SO THAT NO RUNOFF FROM STRIPPED AREAS WILL LEAVE THE CONSTRUCTION SITE OTHER THAN THROUGH SEDIMENT TRAPS OR OTHER SUITABLE CONTROL MEASURES.

POLLUTION CONTROL ITEMS SHALL BE PROVIDED AS NOTED ON THE STORM WATER POLLUTION PREVENTION PLAN AND IN THE STORM WATER POLLUTION PREVENTION DETAILS AND AS DIRECTED BY THE ENGINEER. THE LIMITS OF SUCH MEASURES SHALL BE STAKED BY THE CONTRACTOR PRIOR TO THE COMMENCEMENT OF CONSTRUCTION. SUCH LIMITS MAY BE ADJUSTED BY THE ENGINEER TO ACCOUNT FOR ACTUAL SITE CONDITIONS EXPERIENCED DURING CONSTRUCTION. ADDITIONAL COMPENSATION FOR MEASURES EXCEEDING THE PLAN QUANTITIES WILL BE PAID FOR AT THE CONTRACT UNIT PRICE FOR EACH ITEM.

THE CONTRACTOR IS TO MAINTAIN AND ADJUST, REPAIR OR REPLACE ALL POLLUTION PREVENTION MEASURES AS REQUIRED OR AS DIRECTED BY THE ENGINEER UNTIL PERMANENT VEGETATION HAS BEEN ESTABLISHED.

MAINTENANCE OF POLLUTION CONTROL MEASURES IS TO BE PROVIDED AT NO ADDITIONAL COST TO THE CONTRACT.

ADDITIONAL STORMWATER POLLUTION PREVENTION MEASURES ARE EXISTING ON SITE LOCATED AT DRAINAGE FACILITIES AND ALONG THE PROPERTY LINE.



Offices Nationwide www.hanson-inc.com

Hanson Professional Services Inc. 1525 S. 6th Street Springfield, IL 62568 phone: 217-788-2450 fax: 217-788-2503

Illinois Licensed
Professional Service Corporation
#184-001084



REHABILITATE TAXIWAYS A & C

IDA No: MTO-4923
SBG Project No:
3-17-SBGP-TBD
Contract No. CO070

NO.	DATE	DESCRIPTION		
NO.	DATE	DES	DWN	REV
SSUE: 03/25/2022				
ROJEC	CT NO: 2	1A009	2	
AD FIL	.E: C-18 ²	1-SWP	DWG	i

DESIGN BY: LDH 03/08/2022

DRAWN BY: HLE 03/08/2022

SHEET TITLE

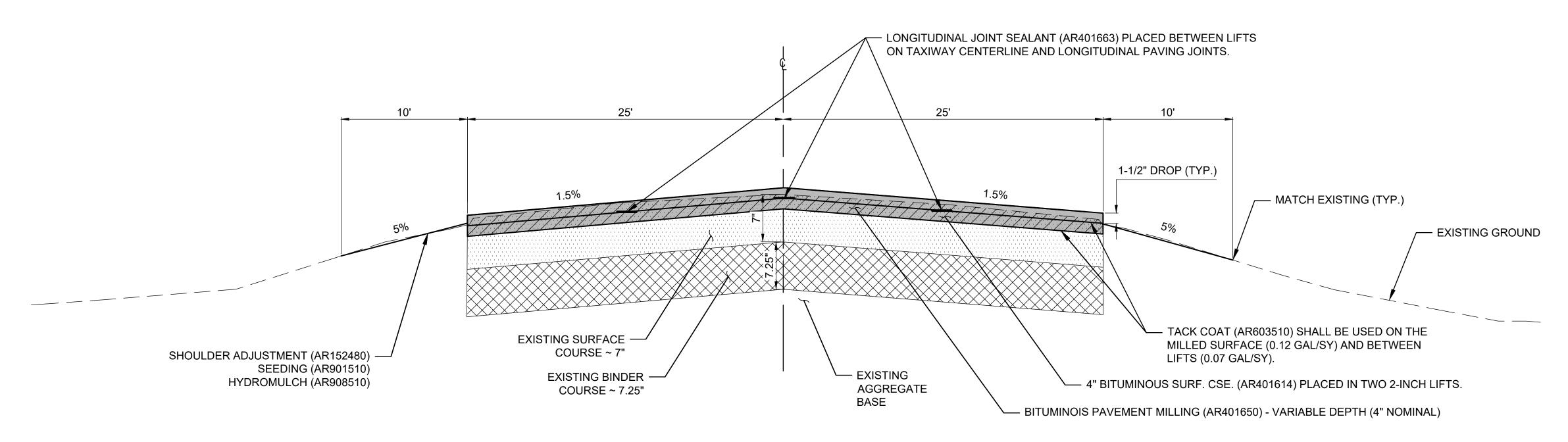
REVIEWED BY:

SWPP DETAILS

TYPICAL SECTION A-A (TAXIWAY A)

NOT TO SCALE

NOTE: TAXIWAY WIDTH AND SLOPES VARY AT RADII AND INTERSECTIONS



TYPICAL SECTION B-B (TAXIWAY C)

NOT TO SCALE

NOTE: TAXIWAY WIDTH AND SLOPES VARY AT RADII AND INTERSECTIONS



Offices Nationwide www.hanson-inc.com

Hanson Professional Services Inc. 1525 S. 6th Street Springfield, IL 62568 phone: 217-788-2450 fax: 217-788-2503

Illinois Licensed Professional Service Corporation #184-001084

COLES COUNTY AIRPORT

AUTHORITY

COLES COLETY MEMORIAL AIRPORT

REHABILITATE TAXIWAYS A & C

IDA No: MTO-4923
SBG Project No:
3-17-SBGP-TBD
Contract No. CO070

	NO.	DATE	DES	CRIPT	ION
	NO.	DATE	DES	DWN	REV
İ	ISSUE: 03/25/2022				
İ	PROJEC	CT NO: 2	1A009	2	
(CAD FIL	.E: C-30	1-TYP.	DWG	
İ	DESIGN	BY: LD	H 02/2	22/202	2
İ	DRAWN	BY: HLE	02/2	2/2022	2

TYPICAL PAVEMENT SECTIONS

REVIEWED BY:



Hanson Professional Services Inc. 1525 S. 6th Street Springfield, IL 62568 phone: 217-788-2450 fax: 217-788-2503

Illinois Licensed
Professional Service Corporation
#184-001084

COLES COUNTY AIRPORT

AUTHORITY

COLES COUNTY MEMORIAL AIRPORT

REHABILITATE TAXIWAYS A & C

SBG Project No: 3-17-SBGP-TBD Contract No. CO070

IDA No: MTO-4923

NO. DATE DESCRIPTION
DES DWN REV

ISSUE: 03/25/2022

PROJECT NO: 21A0092

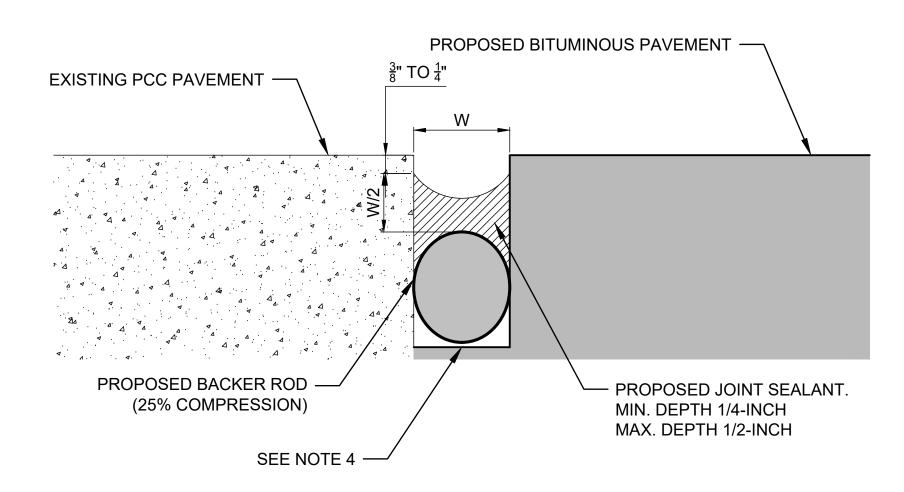
DESIGN BY: LDH 02/22/2022

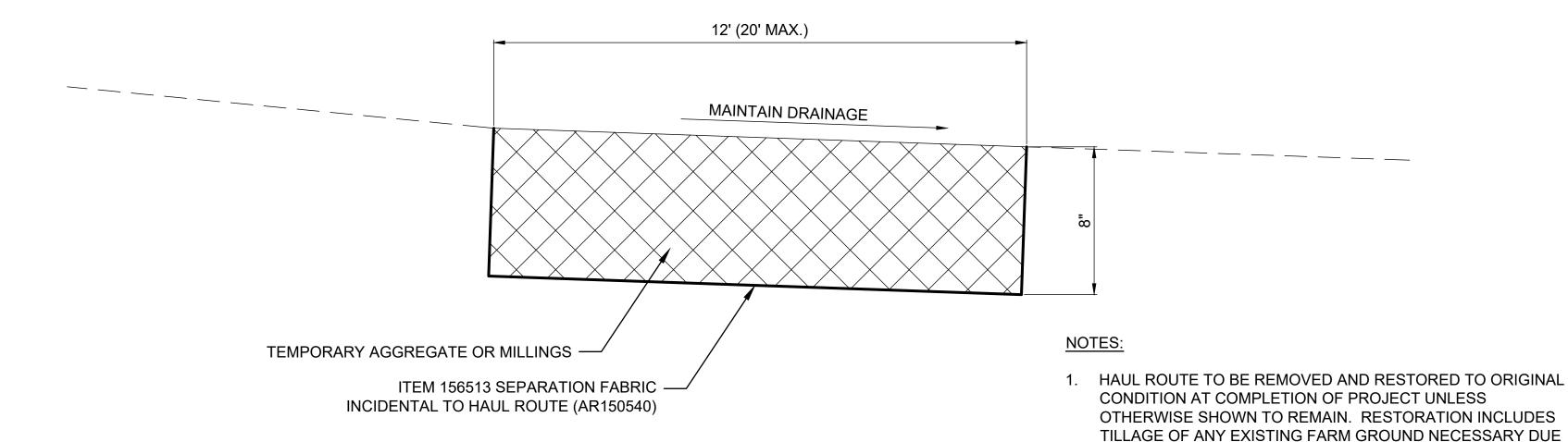
DRAWN BY: HLE 02/22/2022 REVIEWED BY:

SHEET TITLE

TYPICAL PAVEMENT SECTIONS & PAVEMENT

PATCHING DETAILS





HAUL ROUTE - TYPICAL SECTION

NOT TO SCALE

TO COMPACTION.

AREA IS 150' X 150'.

LUMP SUM.

2. RESIDENT ENGINEER/TECHNICIAN WILL CONFIRM HAUL ROUTE LIMITS/LOCATION PRIOR TO INSTALLATION.

3. ALL WORK AND MATERIALS INVOLVING HAUL ROUTE SHALL

BE PAID FOR UNDER ITEM AR150540 "HAUL ROUTE" - PER

CONTRACTOR MAY INCREASE WIDTH/DEPTH OF HAUL ROUTE AT THEIR EXPENSE IF NECESSARY. MAX SIZE OF STAGING



Offices Nationwide www.hanson-inc.com

Hanson Professional Services Inc. 1525 S. 6th Street Springfield, IL 62568 phone: 217-788-2450 fax: 217-788-2503

Illinois Licensed

Professional Service Corporation #184-001084



REHABILITATE TAXIWAYS A & C

IDA No: MTO-4923 SBG Project No: 3-17-SBGP-TBD Contract No. CO070

DESCRIPTION NO. DATE DES DWN REV

ISSUE: 03/25/2022 PROJECT NO: 21A0092 CAD FILE: C-301-TYP.DWG

DESIGN BY: LDH 02/22/2022 DRAWN BY: HLE 02/22/2022 **REVIEWED BY:**

SHEET TITLE

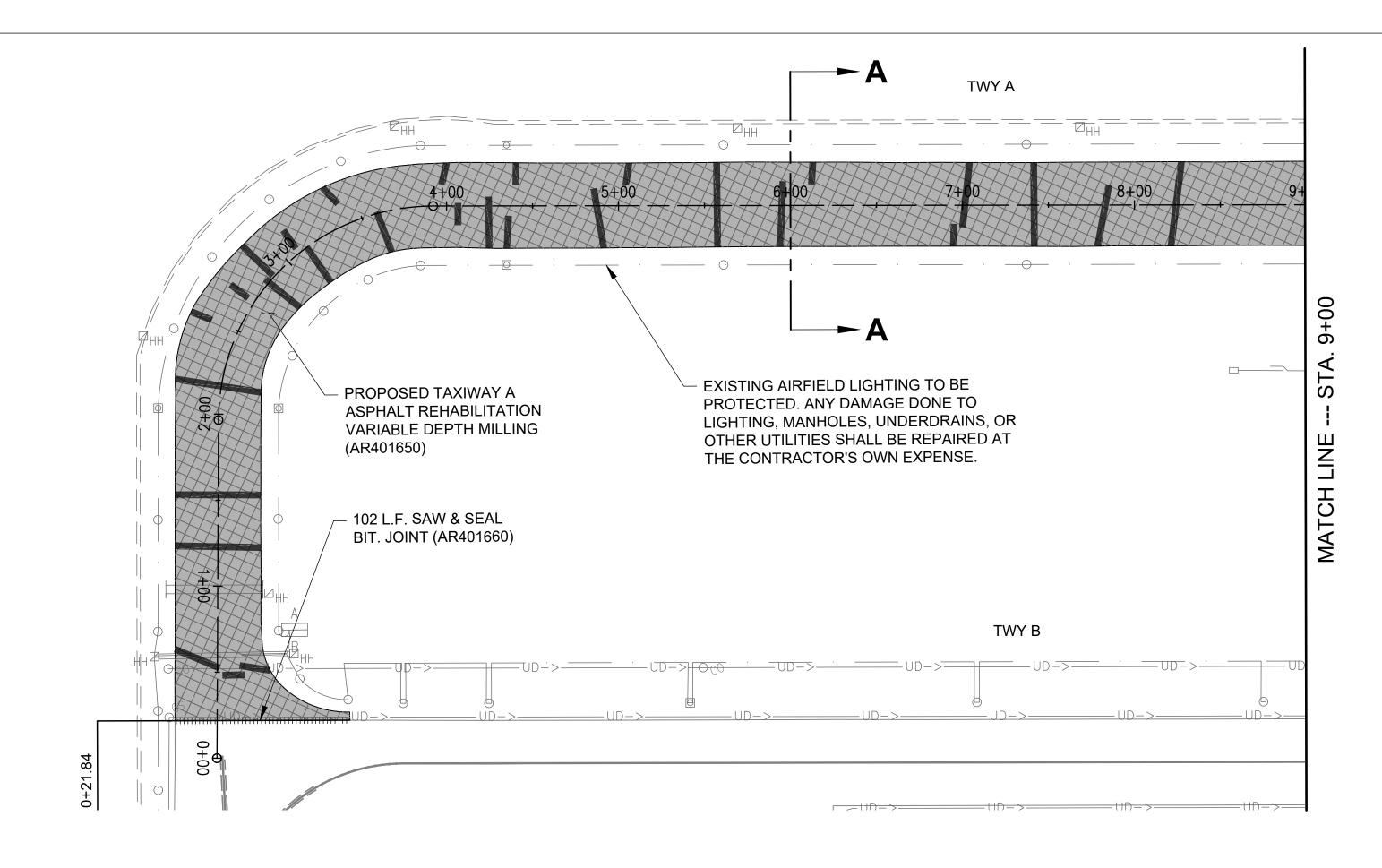
MISC. DETAILS

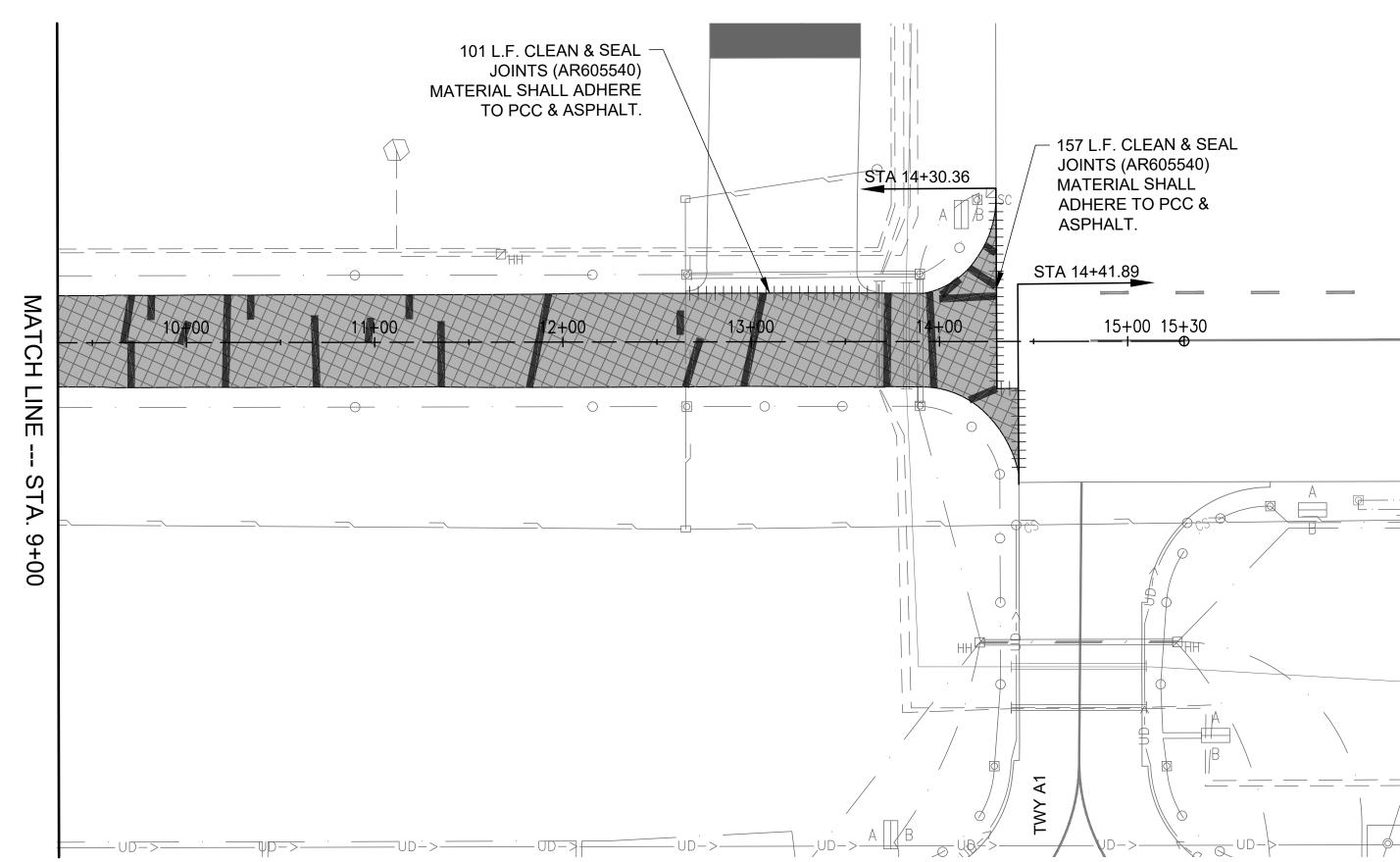
PCC TO ASPHALT JOINT SEALING DETAIL

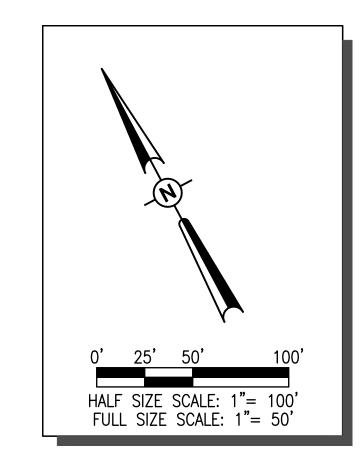
NOT TO SCALE

NOTES:

- 1. SEALANT SHALL BE DOW 890SL, CRAFCO ROADSAVER SILICONE SL, OR EQUIVALENT.
- 2. SEALANT SHALL BE RECESSED A MINIMUM 3/8-INCH TO 1/4-INCH BELOW PAVEMENT (BASED ON DEPTH OF LOWEST SLAB).
- 3. JOINT SHALL HAVE A DEPTH/WIDTH RATIO OF 0.5 OR AS SPECIFIED BY THE MANUFACTURER.
- 4. A SHALLOW CUT MAY BE USED WHERE THE BACKER ROD IS PLACED AT THE BOTTOM OF THE JOINT.
- 5. BACKER ROD SIZING SHALL BE BASED ON THE MANUFACTUER'S RECOMMENDATION.
- 6. ASPHALT MUST BE COMPLETELY REMOVED FROM CONCRETE FACE.
- 7. NEW ASPHALT PAVEMENT MUST BE CLEAN, DRY, AND CURED. CURE TIME WILL BE BASED ON THE RESIDENT ENGINEER'S APPROVAL.







<u>NOTES</u>

GENERAL

- 1. FOR ALIGNMENT DATA TABLE SEE SHEET 3.
- 2. TYPE A CRACKS WERE SURVEYED, BUT HAVE BEEN OMITTED FROM THE PLAN SHEETS FOR CLARITY. ALL OTHER PAVEMENT REPAIR LOCATIONS ARE APPROXIMATE.
- 3. THE ACTUAL LOCATION AND QUANTITY OF CRACKS TO BE REPAIRED SHALL BE DETERMINED BY THE RESIDENT ENGINEER AFTER MILLING OPERATIONS. CONTRACTOR SHALL PERFORM THE WORK AS DIRECTED BY THE RESIDENT ENGINEER AND SHALL NOT BE ENTITLED TO, OR MAKE ANY CLAIM FOR, ADDITIONAL COMPENSATION IF THE ACTUAL QUANTITY PERFORMED IS MORE OR LESS THAN THE BID QUANTITY ESTIMATED FOR EACH REPAIR ITEM.

AR201661 CLEAN & SEAL BITUMINOUS CRACKS

1. A NOMINAL QUANTITY OF AR201661 "CLEAN AND SEAL BITUMINOUS CRACKS" HAS BEEN INCLUDED AND WILL BE LAID OUT BY THE RESIDENT ENGINEER FOLLOWING PAVEMENT MILLING.

AR401650 BITUMINOUS PAVEMENT MILLING

- 2. CONTRACTOR SHALL PROTECT ALL ADJACENT PAVEMENT EDGES DURING MILLING AND PAVING OPERATIONS. ANY DAMAGE DONE TO EXISTING PAVEMENT OR MARKINGS SHALL BE REPAIRED OR REMARKED AT THE CONTRACTOR'S EXPENSE.
- 3. ALL MILLED MATERIAL SHALL BE HAULED OFFSITE UNLESS OTHERWISE DIRECTED BY THE RESIDENT ENGINEER/TECHNICIAN.

AR401915/AR401916 - REMOVE & REPLACE BITUMINOUS PAVEMENT

4. SEE DETAILS SHEET FOR PATCHING. PATCHING LOCATIONS WILL BE CONFIRMED AND LAID OUT BY THE RESIDENT ENGINEER/TECHNICIAN FOLLOWING PAVEMENT MILLING. ALL PATCHES ARE ASSUMED TO BE PARTIAL DEPTH. IF DEEMED NECESSARY UPON INSPECTION BY RESIDENT ENGINEER/TECHNICIAN FOLLOWING INITIAL PARTIAL DEPTH MILLING, PROPOSED PATCH MAY BE CONVERTED TO TYPE B (FULL-DEPTH) PATCH, AND MEASURED AND PAID FOR UNDER PAY ITEM AR401916.

EXISTING	PROPOSED	LEGEND
		AR401650 - BITUMINOUS PAVEMENT MILLING (VARIABLE)
		AR401915/AR401916 - REMOVE AND REPLACE BIT. PAVEMENT
		AR401660 - SAW & SEAL BIT. JOINT
	+++++++++++++++++++++++++++++++++++++++	AR605540 - CLEAN & SEAL JOINTS
		AIRPORT PROPERTY LINE
xx		AIRPORT FENCE (AIRFIELD)
———Е———Е——		UNDERGROUND ELECTRIC LINE
UD->		UNDERDRAIN
		MANHOLE
		AIRFIELD LIGHTING



Offices Nationwide www.hanson-inc.com

Hanson Professional Services Inc. 1525 S. 6th Street Springfield, IL 62568 phone: 217-788-2450 fax: 217-788-2503

Illinois Licensed
Professional Service Corporation
#184-001084



REHABILITATE TAXIWAYS A & C

IDA No: MTO-4923 SBG Project No: 3-17-SBGP-TBD

Contract No. CO070

NO. DATE DESCRIPTION
DES DWN REV

ISSUE: 03/25/2022 PROJECT NO: 21A0092

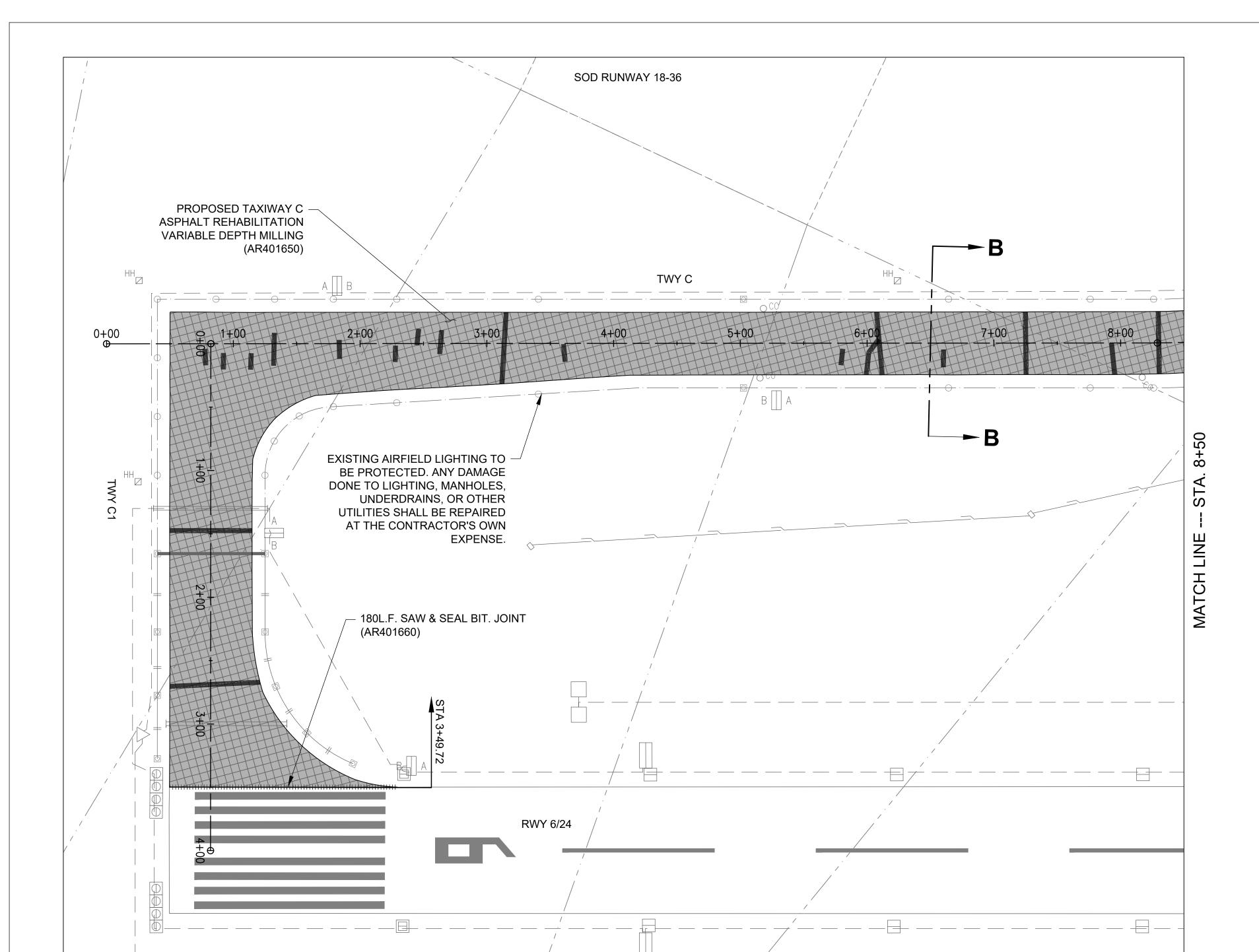
CAD FILE: C-103-PREP.DWG
DESIGN BY: LDH 03/08/2022
DRAWN BY: HLE 03/08/2022

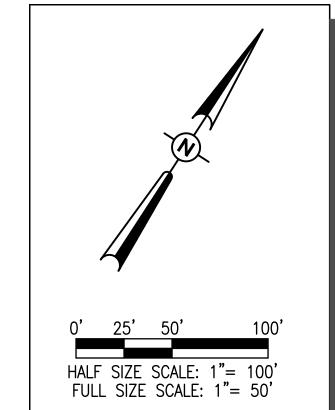
SHEET TITLE


REVIEWED BY:

PAVEMENT

PREPARATION PLAN
- TAXIWAY A







REHABILITATE TAXIWAYS A & C

Offices Nationwide www.hanson-inc.com

IDA No: MTO-4923
SBG Project No:
3-17-SBGP-TBD
Contract No. CO070

NO. DATE | DESCRIPTION | DES | DWN | REV |

ISSUE: 03/25/2022

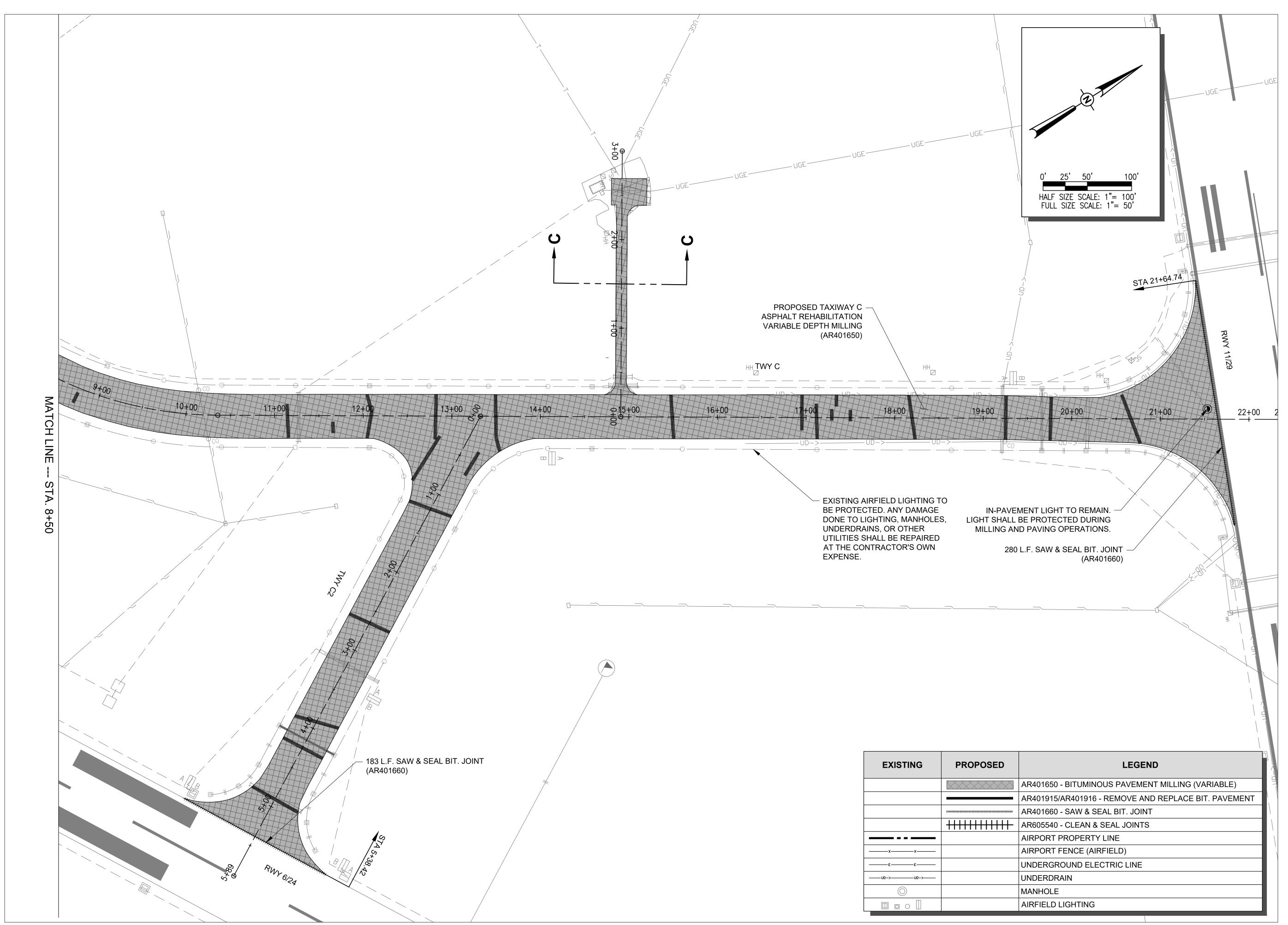
PROJECT NO: 21A0092

CAD FILE: C-103-PREP.DWG
DESIGN BY: LDH 03/08/2022
DRAWN BY: HLE 03/08/2022
REVIEWED BY:

SHEET TITLE

PAVEMENT
PREPARATION PLAN
- TXY C AND C1

EXISTING	PROPOSED	LEGEND
		AR401650 - BITUMINOUS PAVEMENT MILLING (VARIABLE)
		AR401915/AR401916 - REMOVE AND REPLACE BIT. PAVEMENT
		AR401660 - SAW & SEAL BIT. JOINT
	+++++++++++++++++++++++++++++++++++++++	AR605540 - CLEAN & SEAL JOINTS
		AIRPORT PROPERTY LINE
xx		AIRPORT FENCE (AIRFIELD)
——Е——Е—		UNDERGROUND ELECTRIC LINE
UD->		UNDERDRAIN
0		MANHOLE
		AIRFIELD LIGHTING





Hanson Professional Services Inc. 1525 S. 6th Street Springfield, IL 62568 phone: 217-788-2450 fax: 217-788-2503

Illinois Licensed Professional Service Corporation #184-001084

COLES COUNTY AIRPORT

AUTHORITY

COLES COLENTY MEMORIAL AIRPORT

REHABILITATE TAXIWAYS A & C

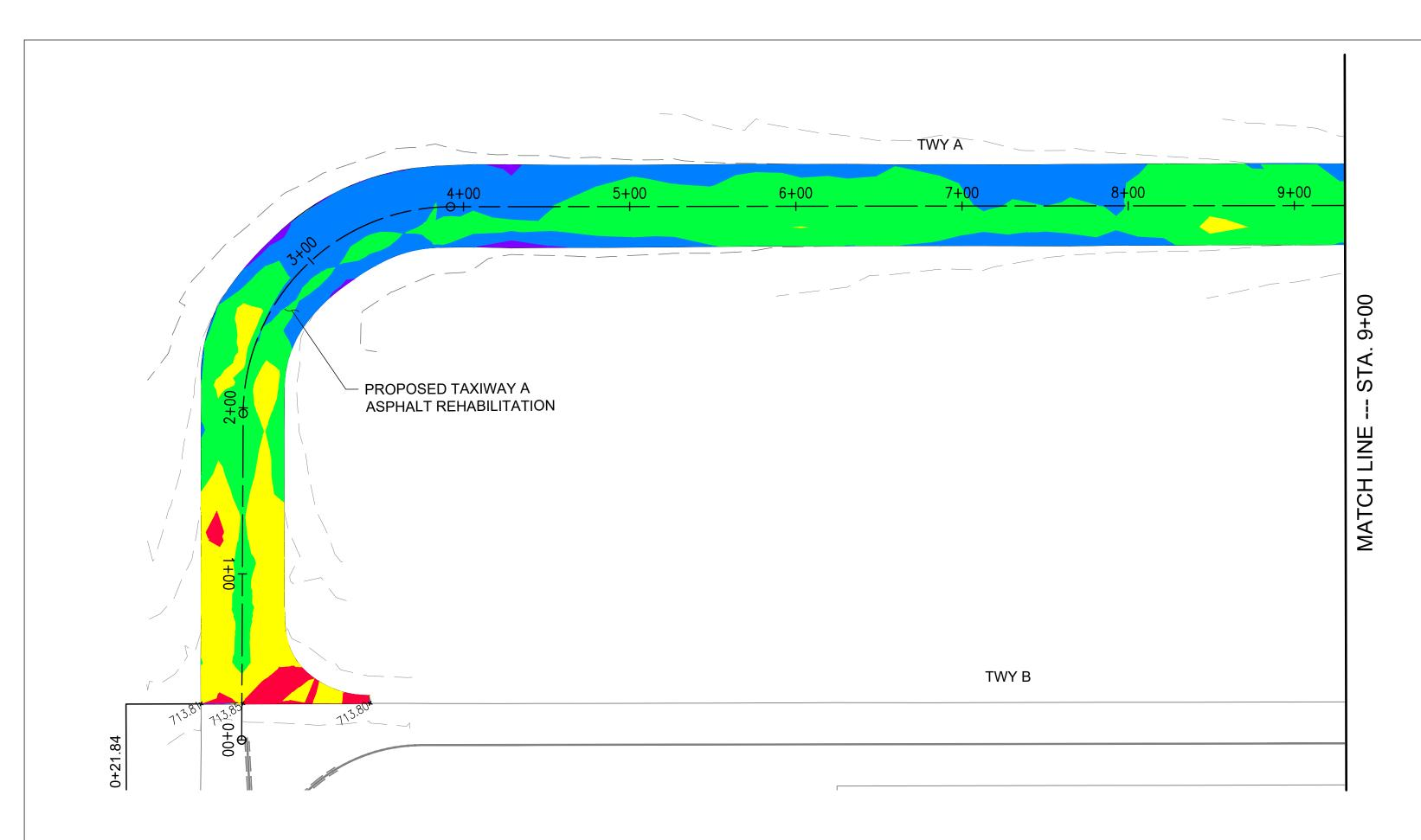
IDA No: MTO-4923
SBG Project No:
3-17-SBGP-TBD
Contract No. CO070

NO.	DATE	DES	CRIPT	ION
INO.	DATE	DES	DWN	REV
ISSUE:	03/25/20)22		
PROJEC	CT NO: 2	1A009	2	
CAD FIL	E: C-103	3-PRE	P.DW	G

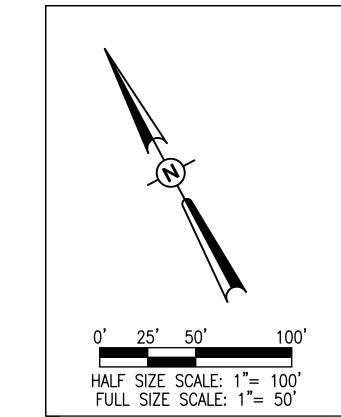
DESIGN BY: LDH 03/08/2022
DRAWN BY: HLE 03/08/2022
REVIEWED BY:

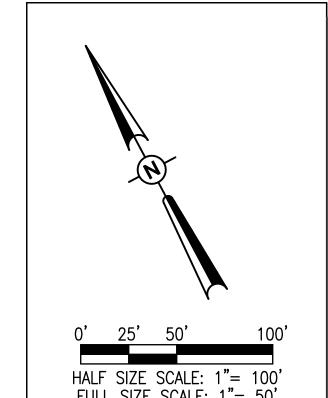
SHEET TITLE

PAVEMENT
PREPARATION PLAN
- TXY C AND C2









REHABILITATE TAXIWAYS A & C

Offices Nationwide www.hanson-inc.com

1525 S. 6th Street

Illinois Licensed

Springfield, IL 62568 phone: 217-788-2450 fax: 217-788-2503

Hanson Professional Services Inc.

Professional Service Corporation #184-001084

COLES COUNTY AIRPORT

AUTHORITY

COLES COLETY MEMORIAL AIRPORT

IDA No: MTO-4923 SBG Project No: 3-17-SBGP-TBD Contract No. CO070

DESCRIPTION NO. DATE DES DWN REV ISSUE: 03/25/2022

PROJECT NO: 21A0092 CAD FILE: C-105-MIL.DWG

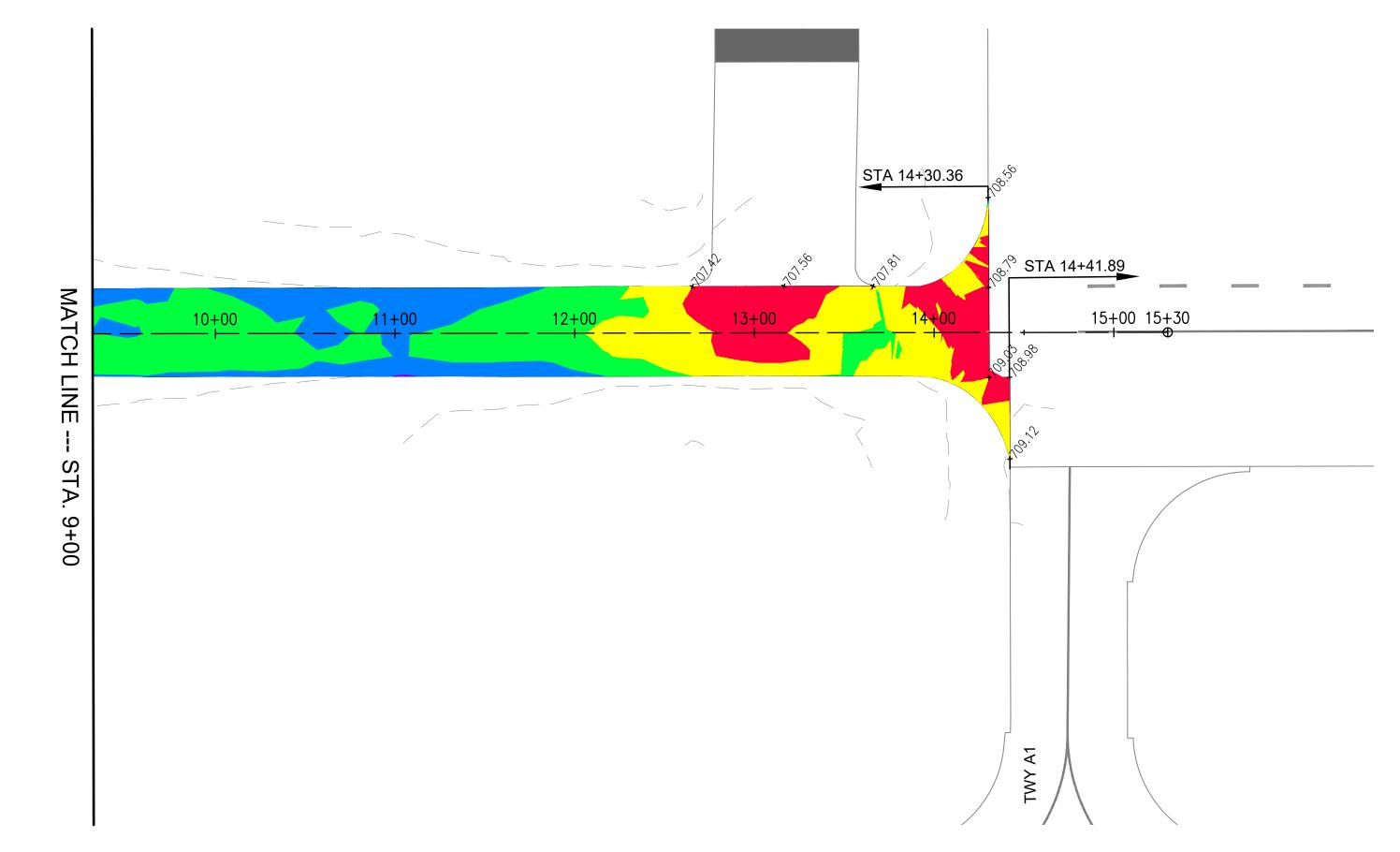
DESIGN BY: LDH 03/17/2022 DRAWN BY: HLE 03/17/2022

REVIEWED BY:

MILLING GRADING

PLAN - TAXIWAY A

SHEET TITLE



SHEET IS INTENDED TO BE PRINTED IN COLOR FOR BEST VISIBILITY.

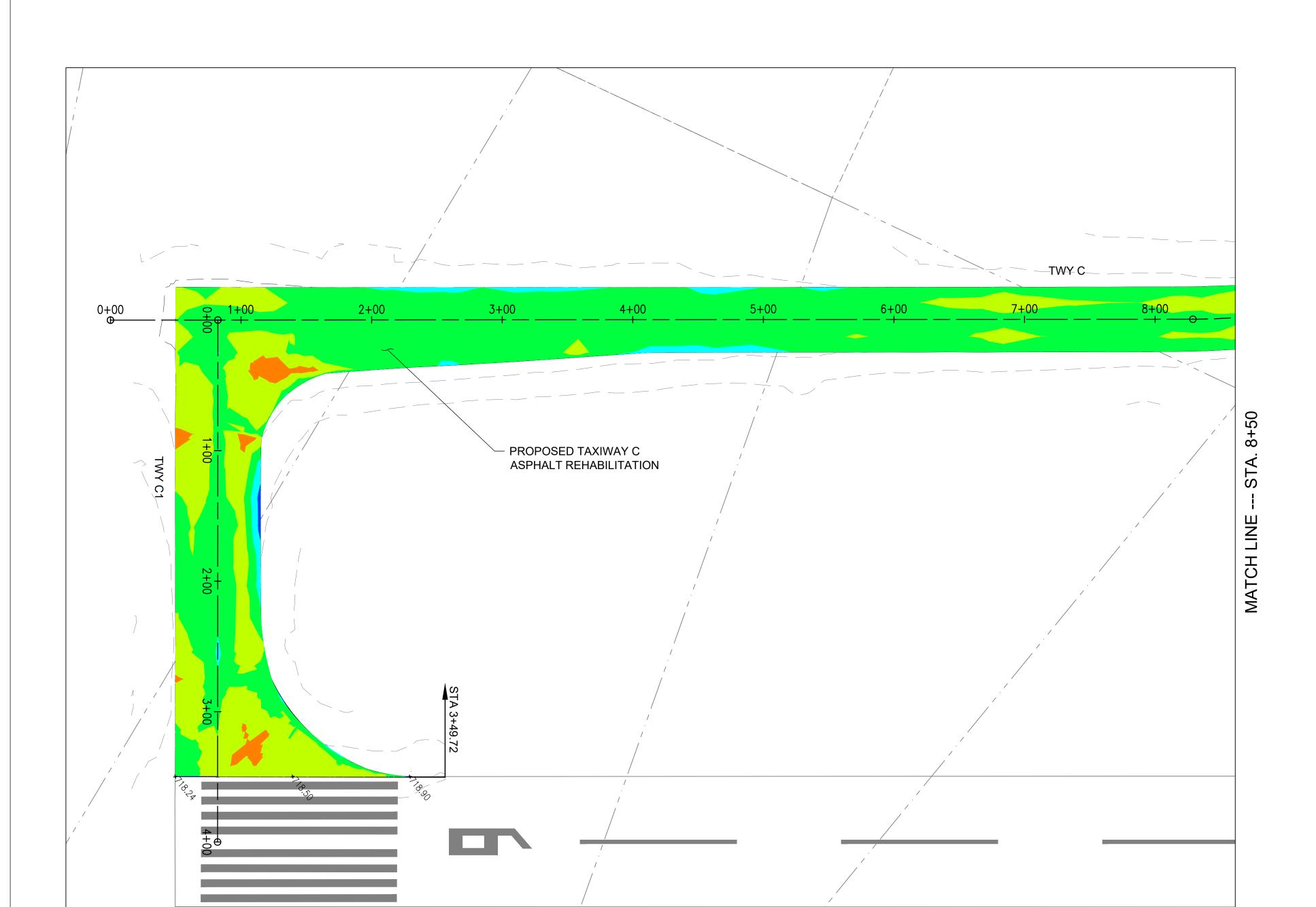
NOTES:

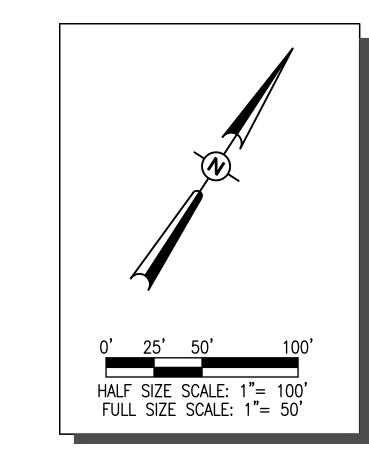
FOLLOWING THE PROJECT AWARD, THE ENGINEER CAN PROVIDE THE RELEVANT AUTOCAD AND CIVIL 3D SURFACE MODEL FILES TO THE AWARDED CONTRACTOR UPON REQUEST TO ASSIST WITH CONSTRUCTION LAYOUT.

	MILLING DEPTH TABLE					
COLOR	OLOR MAX. MILL DEPTH MIN. MILL DEPT					
	-5.0"	-4.0"				
-4.0"		-3.0"				
	-3.0"	-2.0"				
	-2.0"	-1.0"				
	-1.0"	0.0"				

NOTE: THIS PLAN

EXISTING	PROPOSED	LEGEND
		1-FOOT CONTOURS
*1 ¹ 3.7 ⁵	, _{113.15}	ELEVATION





NOTE: THIS PLAN
SHEET IS INTENDED
TO BE PRINTED IN
COLOR FOR BEST
VISIBILITY.

NOTES:

FOLLOWING THE PROJECT AWARD, THE ENGINEER CAN PROVIDE THE RELEVANT AUTOCAD AND CIVIL 3D SURFACE MODEL FILES TO THE AWARDED CONTRACTOR UPON REQUEST TO ASSIST WITH CONSTRUCTION LAYOUT.

MILLING DEPTH TABLE					
COLOR	MAX. MILL DEPTH	MIN. MILL DEPTH			
	-5.0"	-4.0"			
	-4.0"	-3.0"			
	-3.0"	-2.0"			
	-2.0"	-1.0"			
	-1.0"	0.0"			
	COLOR	COLOR MAX. MILL DEPTH -5.0" -4.0" -3.0" -2.0"			

EXISTING	PROPOSED	LEGEND
		1-FOOT CONTOURS
_{*1} \3.15	×1 ^{13.75}	ELEVATION



Offices Nationwide www.hanson-inc.com

Hanson Professional Services Inc. 1525 S. 6th Street Springfield, IL 62568 phone: 217-788-2450 fax: 217-788-2503

Illinois Licensed Professional Service Corporation #184-001084

COLES COUNTY AIRPORT

AUTHORITY

COLES COUNTY MEMORIAL AIRPORT

REHABILITATE TAXIWAYS A & C

IDA No: MTO-4923
SBG Project No:
3-17-SBGP-TBD
Contract No. CO070

	NO.	DATE	DES	CRIPT	ION
	NO.	DAIL	DES	DWN	RE\
I	SSUE:	03/25/20)22		
F	PROJEC	CT NO: 2	1A009	2	

PROJECT NO: 21A0092

CAD FILE: C-105-MIL.DWG

DESIGN BY: LDH 03/17/2022

DRAWN BY: HLE 03/17/2022

REVIEWED BY:

SHEET TITLE

MILLING GRADING PLAN - TXY C AND C1





Hanson Professional Services Inc. 1525 S. 6th Street Springfield, IL 62568 phone: 217-788-2450 fax: 217-788-2503

Illinois Licensed Professional Service Corporation #184-001084

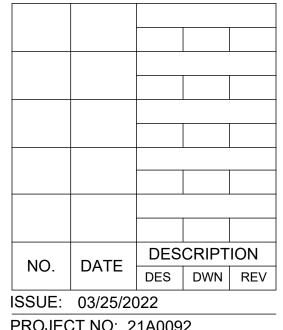
COLES COUNTY AIRPORT

AUTHORITY

COLES COLESTO MEMORIAL AIRPORT

REHABILITATE TAXIWAYS A & C

IDA No: MTO-4923
SBG Project No:
3-17-SBGP-TBD
Contract No. CO070

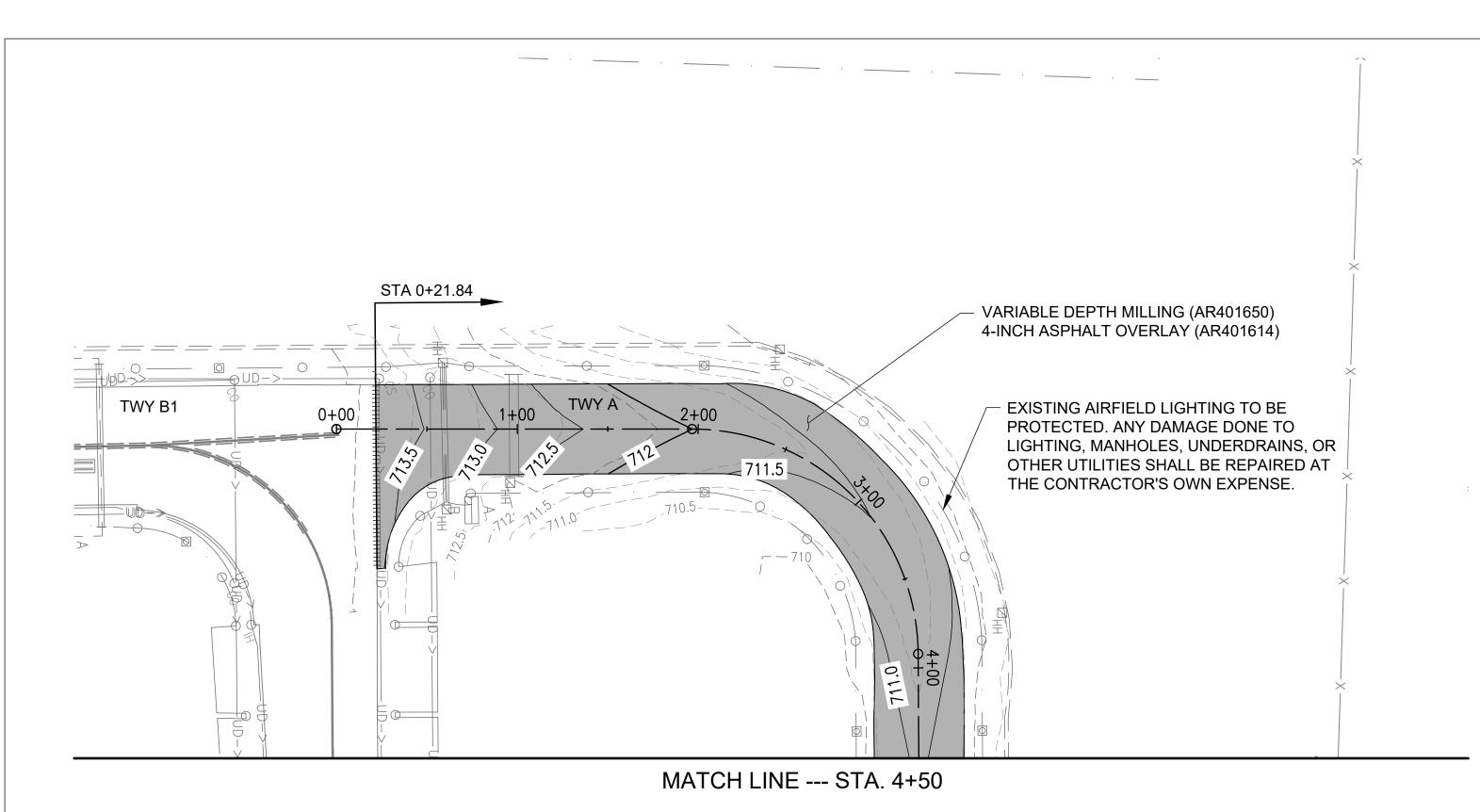


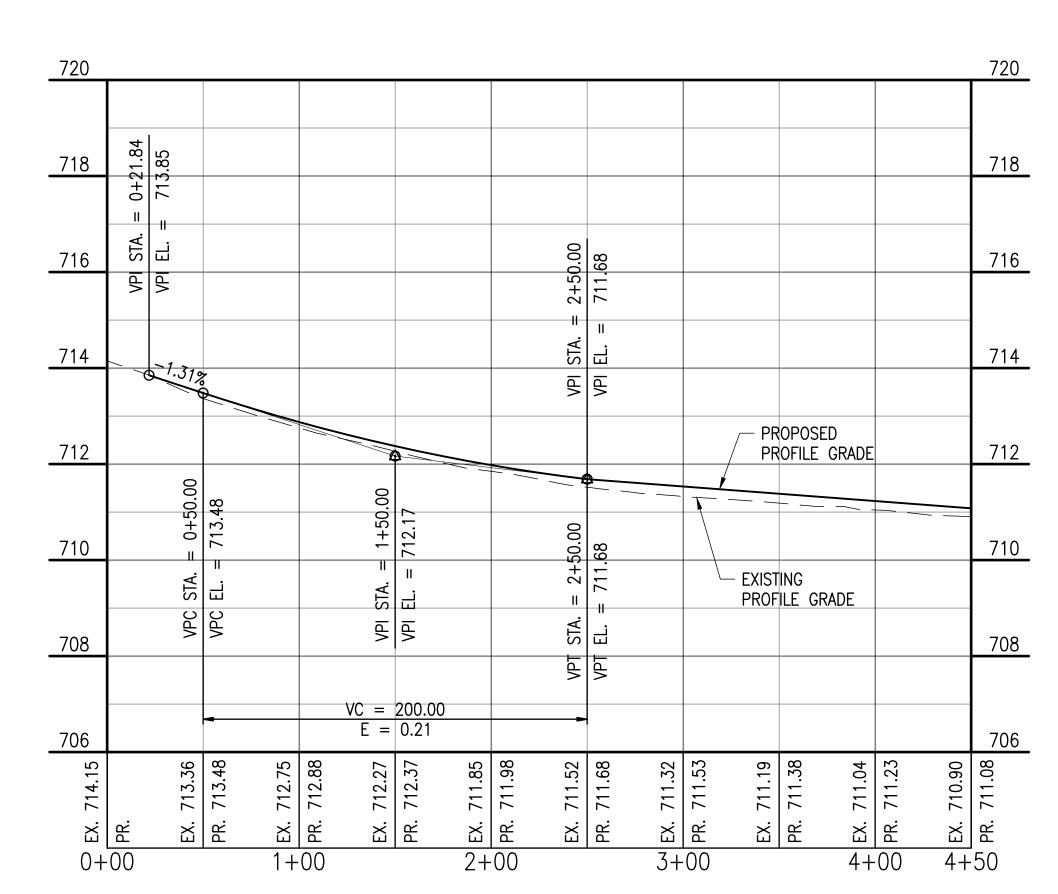
PROJECT NO: 21A0092
CAD FILE: C-105-MIL.DWG
DESIGN BY: LDH 03/17/2022
DRAWN BY: HLE 03/17/2022
REVIEWED BY:

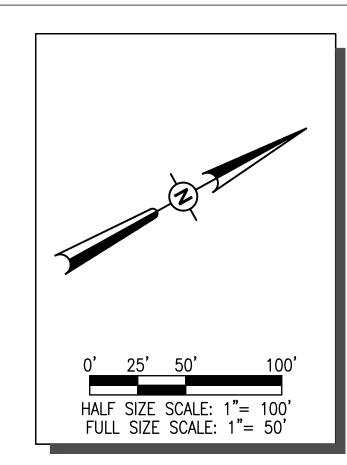
SHEET TITLE

ELEVATION

MILLING GRADING PLAN - TXY C AND C2







PAVING NOTES

- 1. THE CONTRACTOR SHALL AVOID TRACKING TRUCKS AND EQUIPMENT OVER ADJACENT PAVEMENT AREAS UNLESS SUFFICIENT PROTECTION HAS BEEN PROVIDED AND APPROVAL FROM THE AIRPORT MANAGER HAS BEEN GRANTED.
- 2. TRACKING OF TACK COAT, DAMAGE TO THE PAVEMENT, OR DAMAGE TO GROOVED SURFACES WILL REQUIRE THE WORK TO STOP UNTIL ACCEPTABLE PROTECTION OR A CHANGE IN THE CONSTRUCTION METHOD HAS BEEN APPROVED.
- 3. ANY DAMAGE SHALL BE REPAIRED OR RESTORED TO ITS ORIGINAL CONDITIONS AT THE CONTRACTOR'S OWN EXPENSE.



Offices Nationwide www.hanson-inc.com

Hanson Professional Services Inc. 1525 S. 6th Street Springfield, IL 62568 phone: 217-788-2450 fax: 217-788-2503

Illinois Licensed Professional Service Corporation #184-001084



REHABILITATE TAXIWAYS A & C

SBG Project No: 3-17-SBGP-TBD Contract No. CO070

IDA No: MTO-4923

NO.	DATE	DES	CRIPT	ION
INO.	DATE	DES	DWN	REV
ISSUE:	03/25/20)22		
			_	

PROJECT NO: 21A0092
CAD FILE: C-701-PNP.DWG

DESIGN BY: LDH 03/08/2022
DRAWN BY: HLE 03/08/2022

DRAWN BY: HLE 03/08/ REVIEWED BY:

SHEET TITLE

PROPOSED PLAN & PROFILE TXY A - SHEET 1

9+00

709.0

- VARIABLE DEPTH MILLING (AR401650)

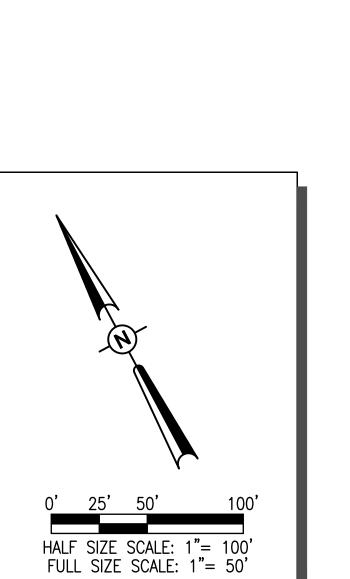
4-INCH ASPHALT OVERLAY (AR401614)

TWY A

5+00

7+00

8+00



STA 14+30.36

13+00

STA 14+41.8<u>9</u>

710

708

706

704

15+00 15+30



Offices Nationwide www.hanson-inc.com

Hanson Professional Services Inc. 1525 S. 6th Street Springfield, IL 62568 phone: 217-788-2450 fax: 217-788-2503

Illinois Licensed
Professional Service Corporation
#184-001084

COLES COUNTY AIRPORT
AUTHORITY
COLES COUNTY MEMORIAL AIRPORT

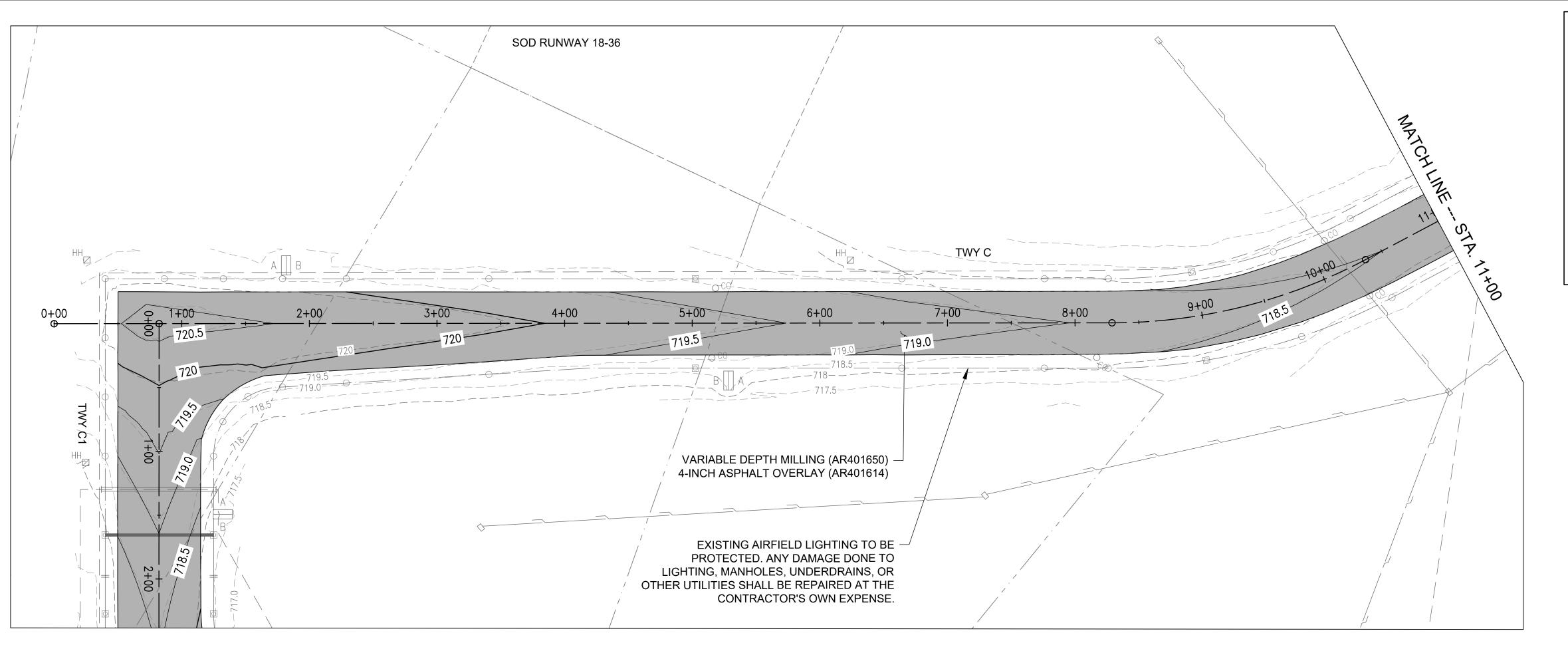
REHABILITATE TAXIWAYS A & C

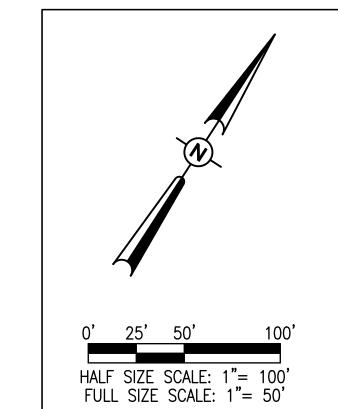
IDA No: MTO-4923

SBG Project No: 3-17-SBGP-TBD Contract No. CO070

NO.	DATE	DES	CRIPT	ION
INO.	DATE	DES	DWN	REV
ISSUE:	03/25/20)22		
PROJEC	CT NO: 2	1A009	2	
CAD FIL	E: C-70	1-PNP	.DWG	
DESIGN	BY: LD	H 03/0	08/202	2
DRAWN	BY: HLE	= 03/0	8/2022	2
REVIEW	/ED BY:			

PROPOSED PLAN & PROFILE TXY A - SHEET 2







Hanson Professional Services Inc. 1525 S. 6th Street Springfield, IL 62568 phone: 217-788-2450 fax: 217-788-2503


Illinois Licensed Professional Service Corporation #184-001084



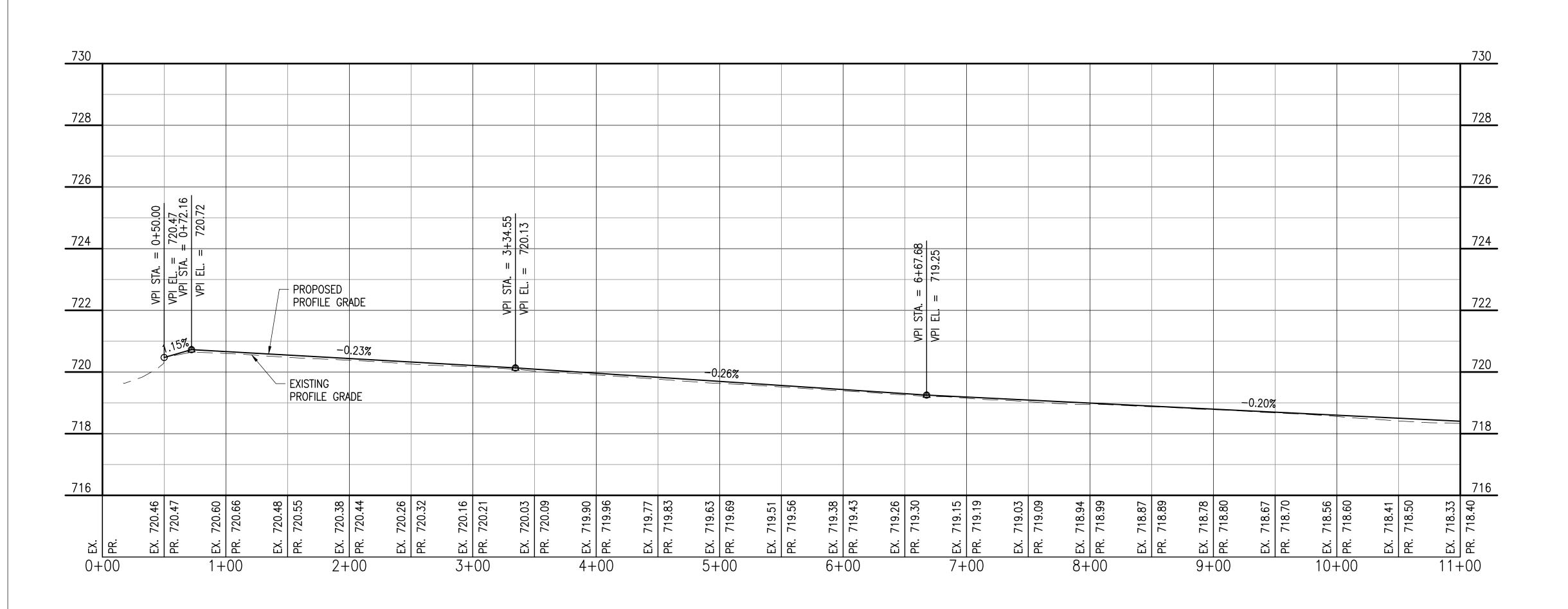
REHABILITATE TAXIWAYS A & C

SBG Project No: 3-17-SBGP-TBD Contract No. CO070

IDA No: MTO-4923



PROPOSED PLAN & PROFILE TXY C - SHEET 1





Hanson Professional Services Inc. 1525 S. 6th Street Springfield, IL 62568 phone: 217-788-2450 fax: 217-788-2503

Illinois Licensed Professional Service Corporation #184-001084

COLES COUNTY AIRPORT
AUTHORITY

COLES COUNTY MEMORIAL AIRPORT

REHABILITATE TAXIWAYS A & C

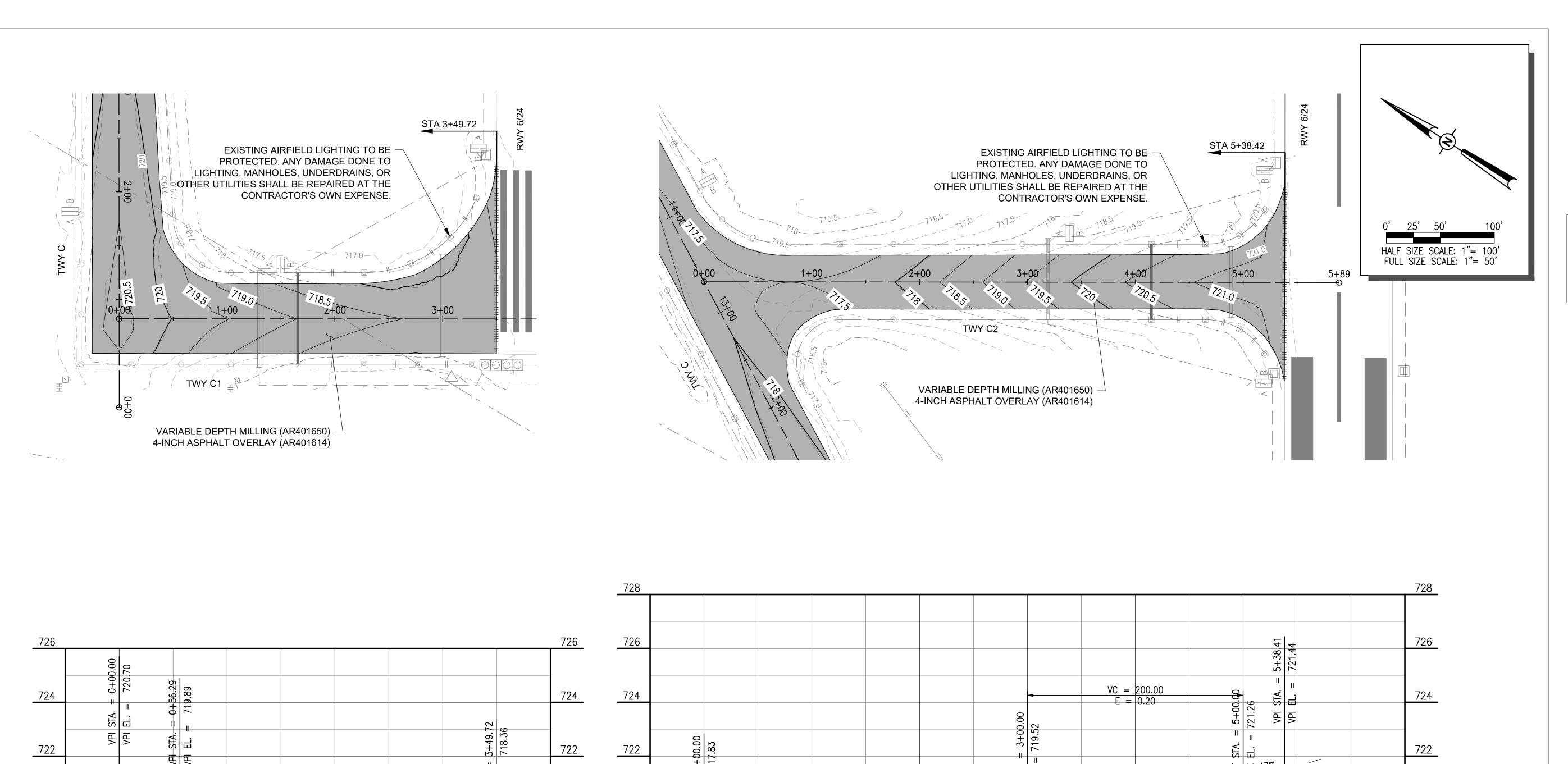
IDA No: MTO-4923

SBG Project No: 3-17-SBGP-TBD Contract No. CO070

NO.	DATE	DES	CRIPT	ION
110.	DAIL	DES	DWN	REV
ISSUE:	03/25/20)22		
PROJEC	CT NO: 2	1A009	2	
CAD FIL	E: C-70	1-PNP	.DWG	
DESIGN	BY: LD	H 03/0	08/202	2
DRAWN	BY: HLE	E 03/0	8/2022	2

PROPOSED PLAN & PROFILE TXY C - SHEET 2

REVIEWED BY:



HANSON

Engineering | Planning | Allied Services

Offices Nationwide www.hanson-inc.com

Hanson Professional Services Inc. 1525 S. 6th Street Springfield, IL 62568 phone: 217-788-2450 fax: 217-788-2503

Illinois Licensed
Professional Service Corporation
#184-001084


COLES COUNTY AIRPORT

AUTHORITY

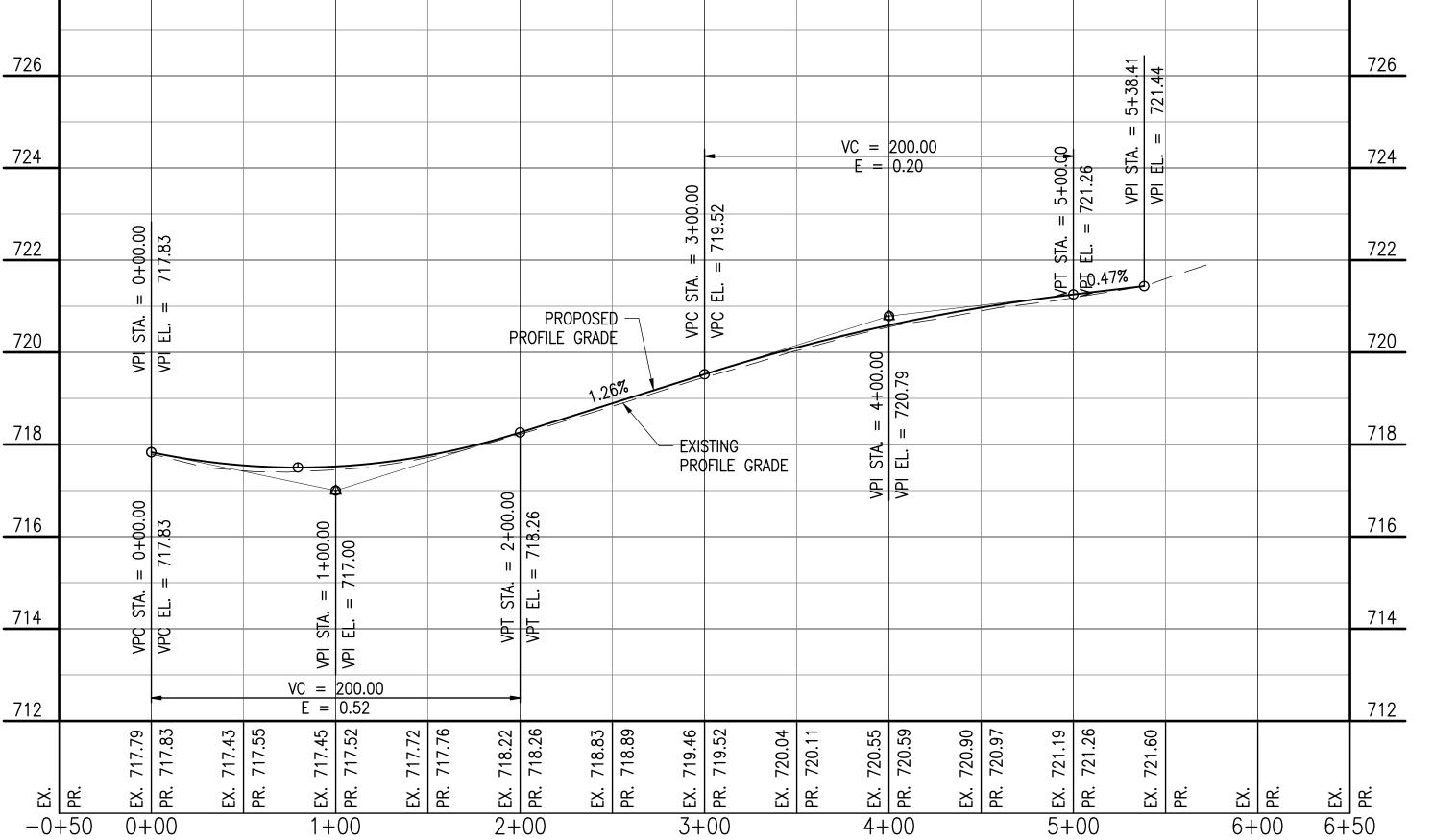
COLES COLINTY MEMORIAL AIRPORT

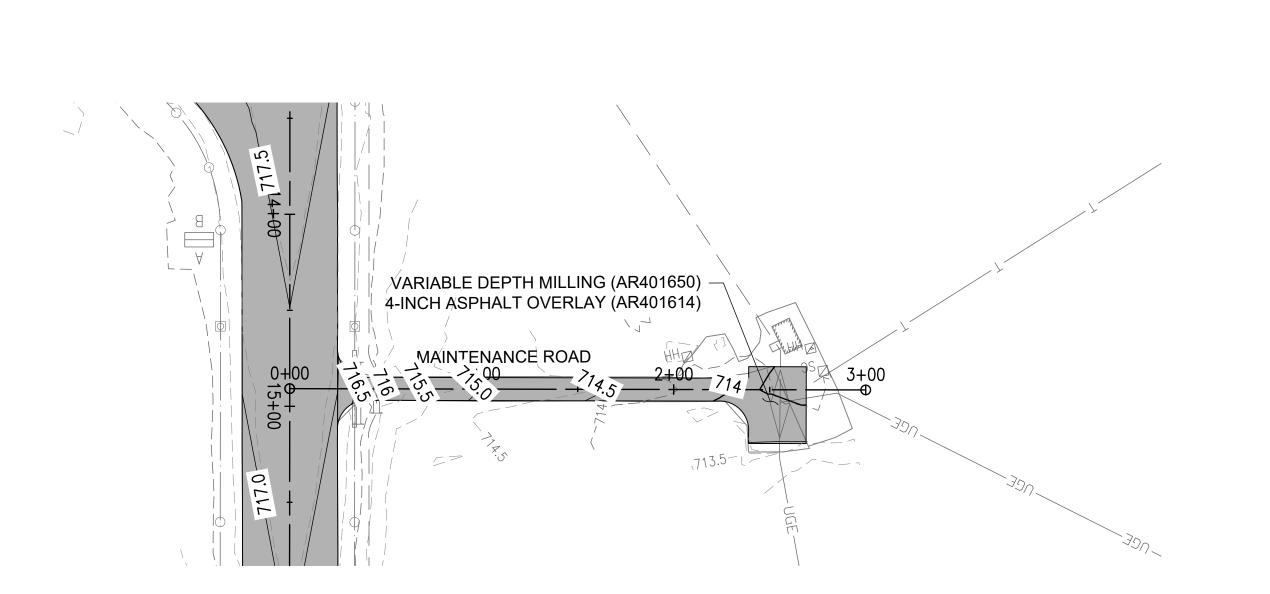
REHABILITATE TAXIWAYS A & C

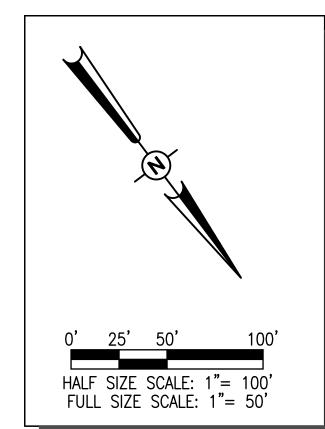
IDA No: MTO-4923
SBG Project No:
3-17-SBGP-TBD
Contract No. CO070

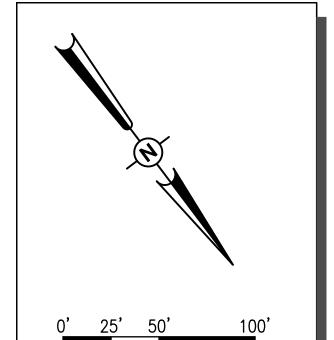


PROPOSED PLAN & PROFILE - TXY C1 & C2









Hanson Professional Services Inc. 1525 S. 6th Street Springfield, IL 62568 phone: 217-788-2450 fax: 217-788-2503

Illinois Licensed Professional Service Corporation #184-001084

COLES COUNTY AIRPORT AUTHORITY COLES COLETY MEMORIAL AIRPORT

REHABILITATE TAXIWAYS A & C

IDA No: MTO-4923 SBG Project No: 3-17-SBGP-TBD Contract No. CO070

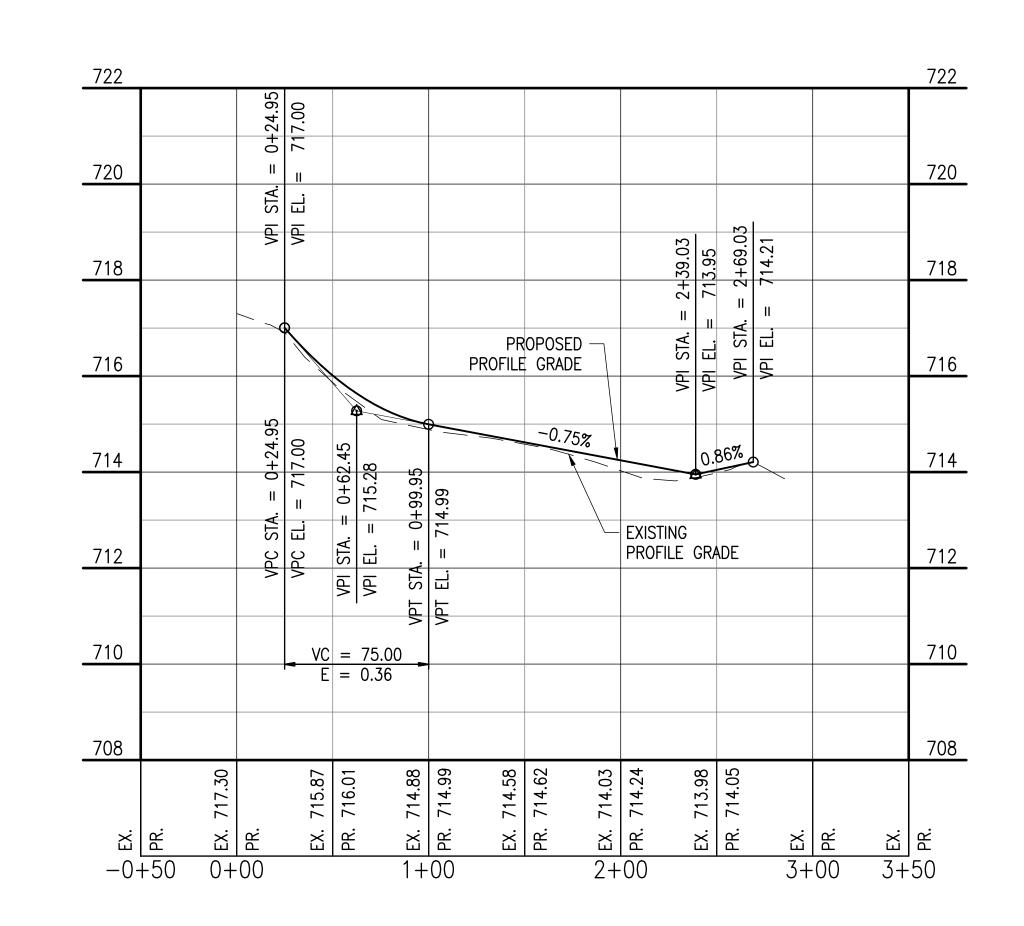
NO. DATE DES DWN REV ISSUE: 03/25/2022 PROJECT NO: 21A0092 CAD FILE: C-701-PNP.DWG

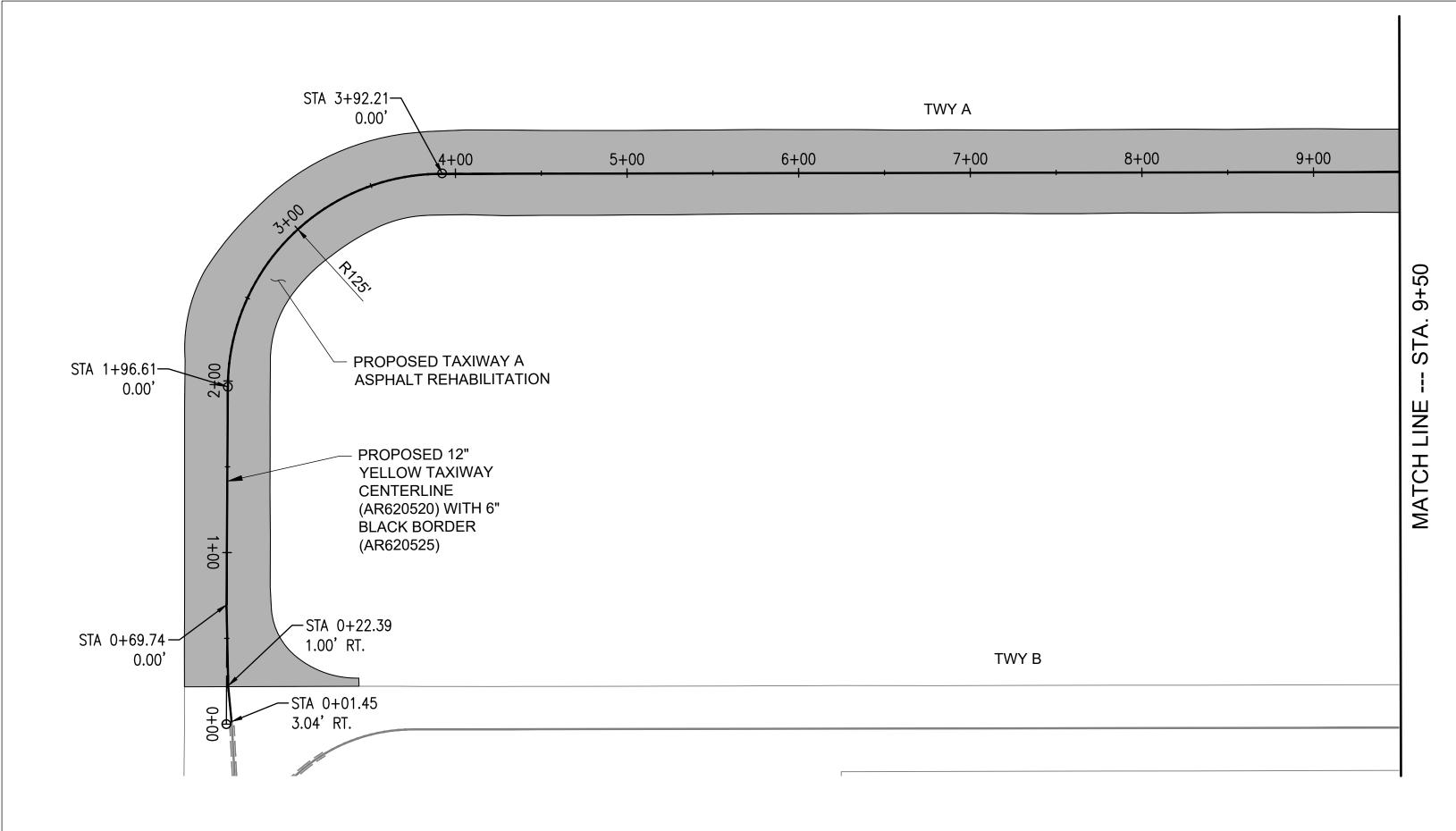
SHEET TITLE

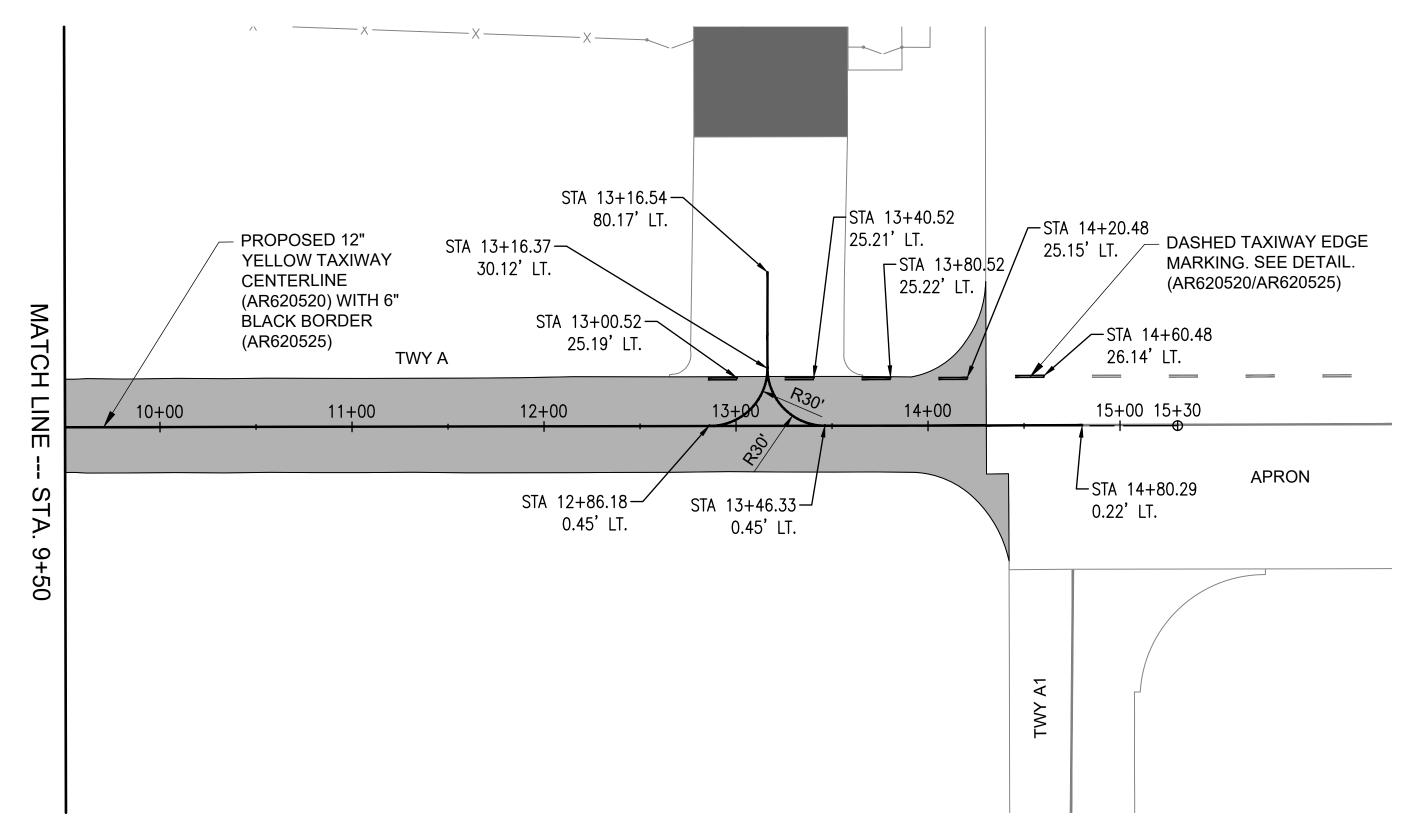
REVIEWED BY:

PROPOSED PLAN & PROFILE -MAINTENANCE ROAD

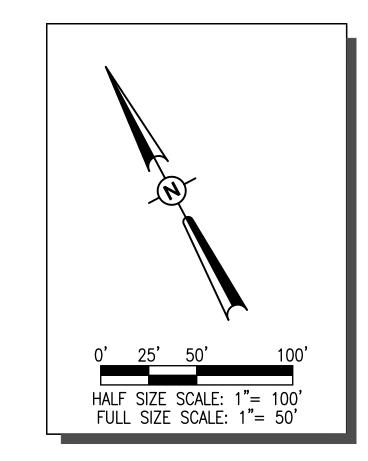
DESIGN BY: LDH 03/08/2022 DRAWN BY: HLE 03/08/2022







MARKING SUMMARY				
ITEM	TOTAL QTY (SF)			
AR620520 PAVEMENT MARKING - WATERBORNE	7253			
AR620525 PAVEMENT MARKING - BLACK BORDER	7467			
AR620555 PREFORMED THERMOPLASTIC	701			
AR620900 PAVEMENT MARKING REMOVAL	1261			



WATERBORNE PAVEMENT MARKING NOTES

- 1. PAVEMENT MARKINGS WILL BE PLACED IN ACCORDANCE WITH ITEM 620 "PAVEMENT MARKING" AS STATED IN THE ILLINOIS STANDARD SPECIFICATIONS FOR CONSTRUCTION OF AIRPORTS, ADOPTED SEPTEMBER 25, 2020 AND REVISED NOVEMBER 12, 2021.
- 2. PAVEMENT MARKING WILL BE APPLIED IN TWO APPLICATIONS.
- 3. WATERBORNE BLACK PAINT SHALL BE USED TO OUTLINE A MINIMUM 6-INCH BORDER AROUND ALL MARKINGS.
- 4. GLASS BEADS SHALL BE APPLIED ON THE SECOND COAT OF MARKING. GLASS BEADS SHALL NOT BE APPLIED TO BLACK PAINT.
- 5. CUT-OFF SHEETS WILL BE REQUIRED TO ENSURE STRAIGHT EDGES.
- 6. THE CONTRACTOR WILL BE RESPONSIBLE FOR RE-MARKING ANY MARKINGS DAMAGED BY CONSTRUCTION ACTIVITIES THAT ARE OUTSIDE OF THE PROPOSED WORK LIMITS.

PAVEMENT MARKING REMOVAL NOTES

DESCRIPTION

"24-6" SURFACE PAINTED HOLDING POSITION SIGN

"11-29" SURFACE PAINTED HOLDING POSITION SIGN

"6" SURFACE PAINTED HOLDING POSITION SIGNS

• THE AREAS OF EXISTING MARKING DESIGNATED FOR REMOVAL MAY ONLY BE REMOVED BY GRINDING. WATER, SHOT, OR SAND BLASTING WILL NOT BE ALLOWED.

MARKING SCHEDULE					
AR620520 - PAVEMENT		BORNE			
DESCRIPTION	UNIT AREA (S.F.)	NO. REQUIRED	TOTAL AREA (S.F.)		
TAXIWAY CENTERLINES	4674	1	4674		
ENHANCED TAXIWAY - TWY C	264	1	264		
ENHANCED TAXIWAY - TWY C1	264	1	264		
ENHANCED TAXIWAY - TWY C2	264	1	264		
HOLDING POSITION - TWY C	154	1	154		
HOLDING POSITION - TWY C1	196	1	196		
HOLDING POSITION - TWY C2	154	1	154		
HOLDING POSITION - RWY 18/36 EAST	154	1	154		
HOLDING POSITION - RWY 18/36 WEST	195	1	195		
RUNWAY EDGE STRIPE	860	1	860		
DASHED TAXIWAY EDGE LINE MARKING	15	5	75		
AR620525 PAVEMENT I	MARKING - BLACK B	ORDER			
DESCRIPTION	UNIT AREA (S.F.)	NO. REQUIRED	TOTAL AREA (S.F.)		
TAXIWAY CENTERLINES	4674	1	4674		
ENHANCED TAXIWAY - TWY C	336	1	336		
ENHANCED TAXIWAY - TWY C1	336	1	336		
ENHANCED TAXIWAY - TWY C2	336	1	336		
HOLDING POSITION - TWY C	243	1	243		
HOLDING POSITION - TWY C1	323	1	323		
HOLDING POSITION - TWY C2	247	1	247		
HOLDING POSITION - RWY 18/36 EAST	242	1	242		
HOLDING POSITION - RWY 18/36 WEST	318	1	318		
RUNWAY EDGE STRIPE	287	1	287		
DASHED TAXIWAY EDGE LINE MARKING	25	5	125		
AR620555 PREFORMED THERMOPLASTIC	C (INCLUDES WHITE,	RED, & BLACK BO	ORDER)		



Offices Nationwide www.hanson-inc.com

Hanson Professional Services Inc. 1525 S. 6th Street Springfield, IL 62568 phone: 217-788-2450 fax: 217-788-2503

Illinois Licensed
Professional Service Corporation
#184-001084



REHABILITATE TAXIWAYS A & C

IDA No: MTO-4923
SBG Project No:
3-17-SBGP-TBD
Contract No. CO070

NO. DATE DESCRIPTION
DES DWN REV

ISSUE: 03/25/2022
PROJECT NO: 21A0092

CAD FILE: C-104-MRK.DWG
DESIGN BY: LDH 03/21/2022
DRAWN BY: HLE 03/21/2022
REVIEWED BY:
SHEET TITLE

MARKING PLAN -TAXIWAY A

TOTAL AREA

(S.F.)

285

110

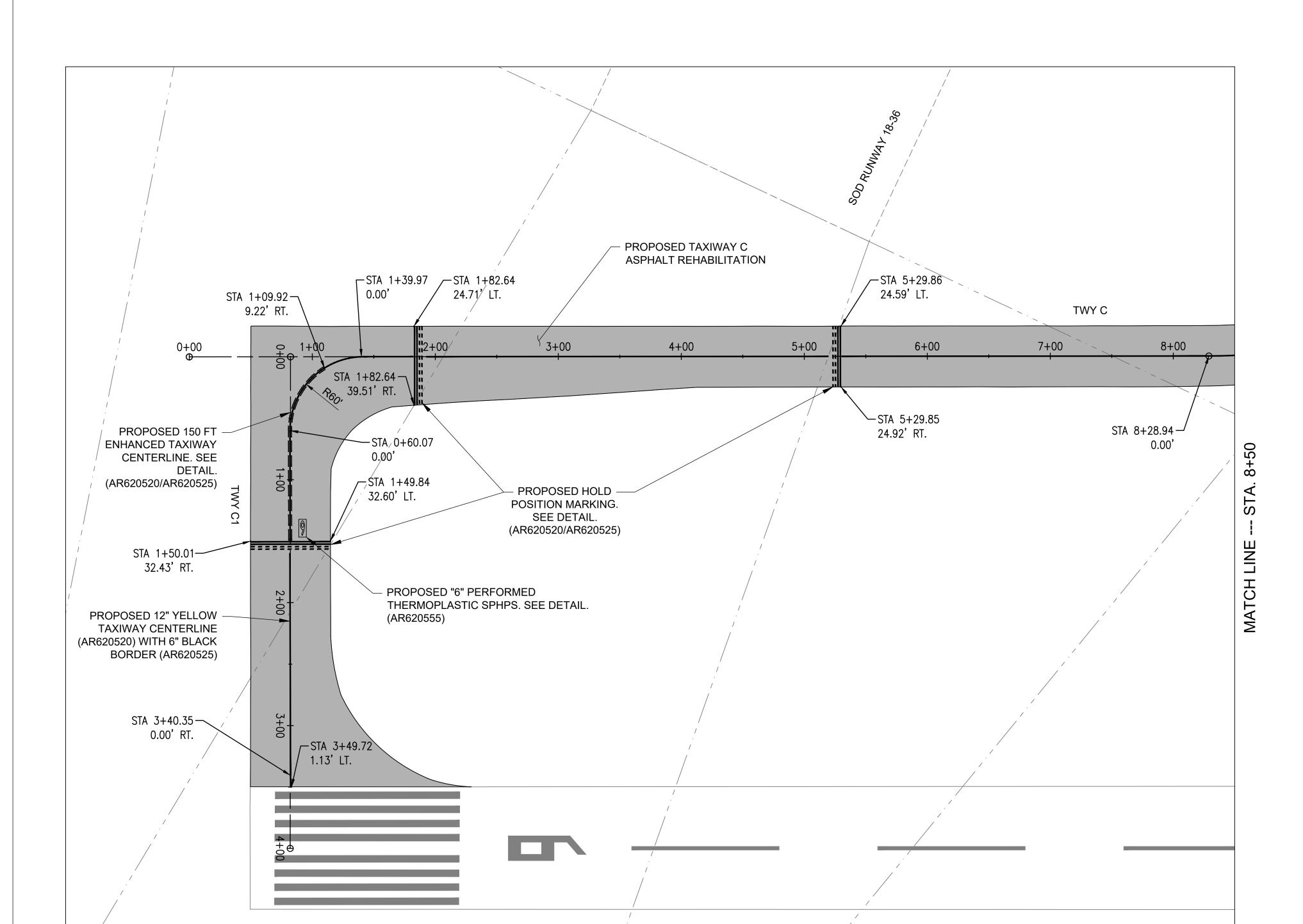
306

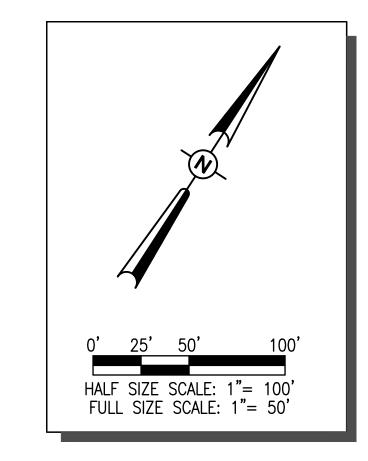
NO. REQUIRED

285

110

306







Hanson Professional Services Inc. 1525 S. 6th Street Springfield, IL 62568 phone: 217-788-2450 fax: 217-788-2503

Illinois Licensed Professional Service Corporation #184-001084

COLES COUNTY AIRPORT

AUTHORITY

COLES COLENTY MEMORIAL AIRPORT

REHABILITATE TAXIWAYS A & C

IDA No: MTO-4923

SBG Project No: 3-17-SBGP-TBD Contract No. CO070

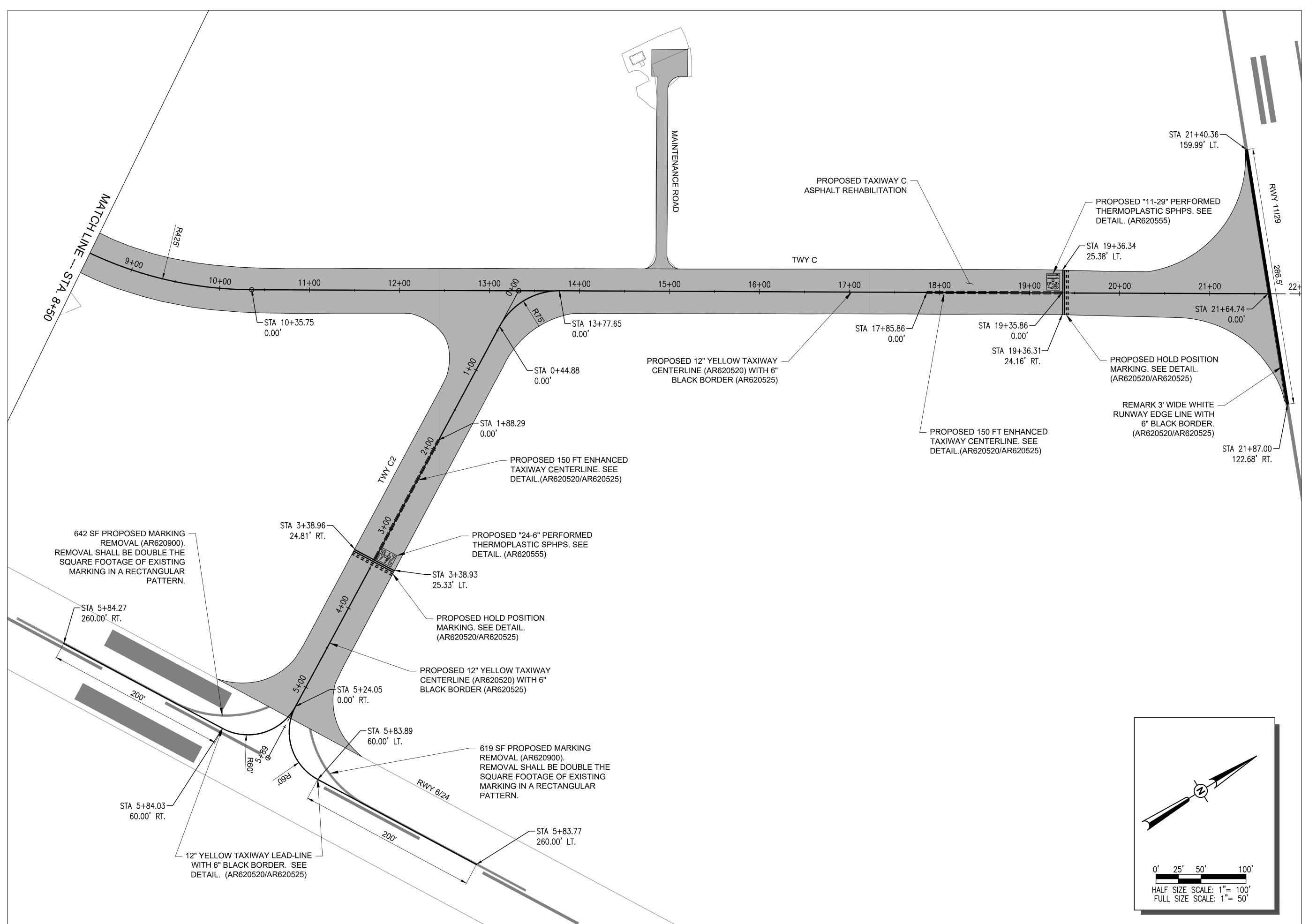
NO.	DATE	DES	CRIPT	ION
NO.	DATE	DES	DWN	REV
SSUE:	03/25/20)22		
PROJECT NO: 21A0092				

DESIGN BY: LDH 03/21/2022 DRAWN BY: HLE 03/21/2022 REVIEWED BY:

CAD FILE: C-104-MRK.DWG

SHEET TITLE

MARKING PLAN - TXY C AND C1





Hanson Professional Services Inc. 1525 S. 6th Street Springfield, IL 62568 phone: 217-788-2450 fax: 217-788-2503

Illinois Licensed
Professional Service Corporation
#184-001084

COLES COUNTY AIRPORT

AUTHORITY

COLES COUNTY MEMORIAL AIRPORT

REHABILITATE TAXIWAYS A & C

SBG Project No: 3-17-SBGP-TBD Contract No. CO070

IDA No: MTO-4923

NO. DATE DESCRIPTION
DES DWN REV

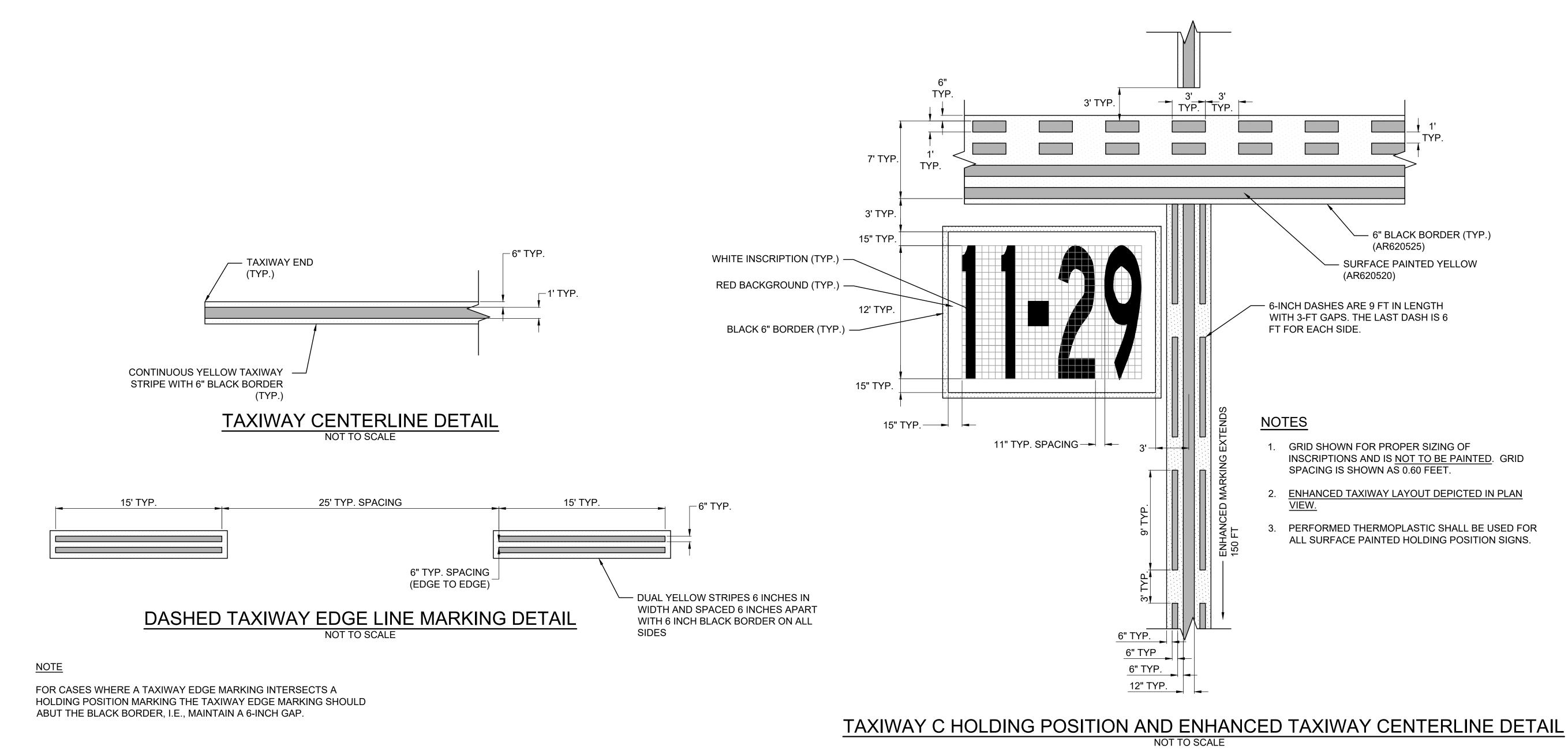
ISSUE: 03/25/2022
PROJECT NO: 21A0092
CAD FILE: C-104-MRK.DWG
DESIGN BY: LDH 03/21/2022

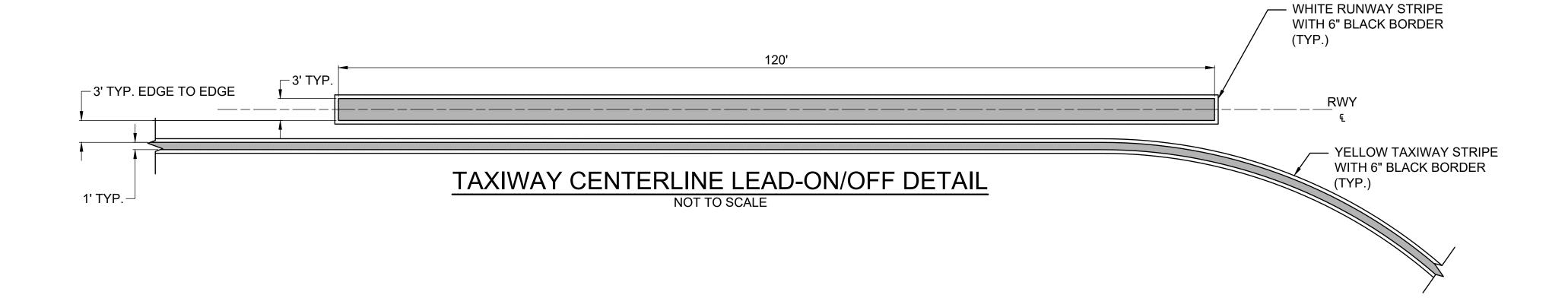
SHEET TITLE

DRAWN BY: HLE 03/21/2022

REVIEWED BY:

MARKING PLAN - TXY C AND C2







Hanson Professional Services Inc. 1525 S. 6th Street Springfield, IL 62568 phone: 217-788-2450 fax: 217-788-2503

Illinois Licensed

Professional Service Corporation #184-001084

COLES COUNTY AIRPORT AUTHORITY 1 COLES COUNTY MEMORIAL AIRPORT

REHABILITATE TAXIWAYS A & C

SBG Project No: 3-17-SBGP-TBD Contract No. CO070

IDA No: MTO-4923

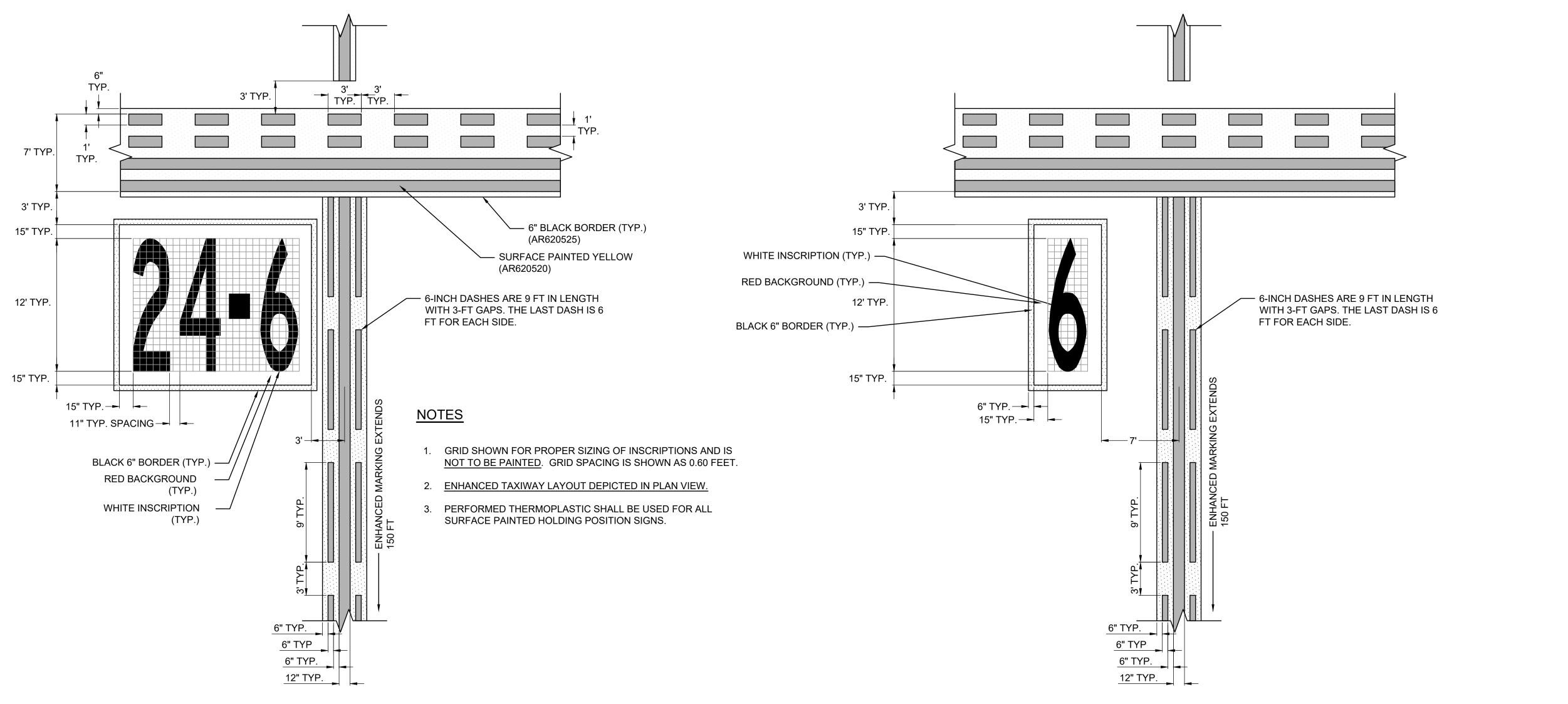
NO.	DATE	DES	CRIPT	ION
INO.	DAIL	DES	DWN	REV
ISSUE:	03/25/20)22		
PROJEC	CT NO: 2	1A009	2	
CAD FIL	E: C-50	1-MRK	.DWG	

MARKING DETAILS -SHEET 1

DESIGN BY: LDH 03/14/2022

DRAWN BY: HLE 03/14/2022

REVIEWED BY:

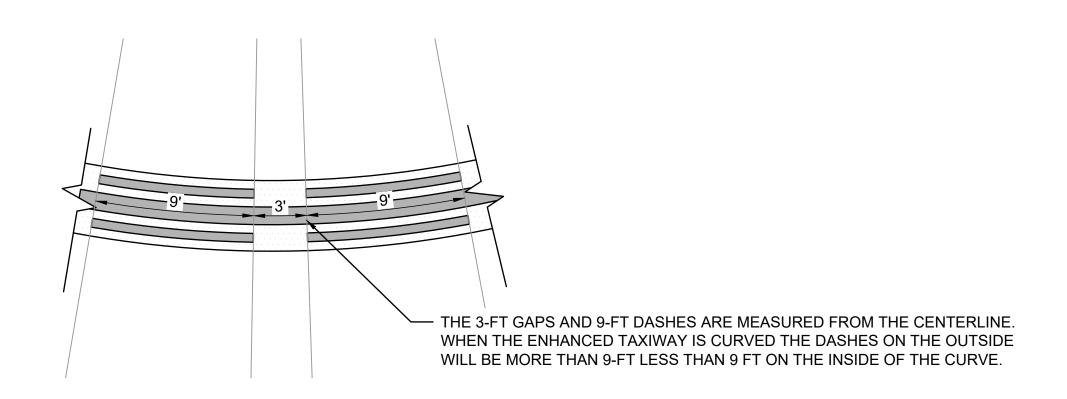


TAXIWAY C2 HOLDING POSITION AND ENHANCED TAXIWAY CENTERLINE DETAIL

TAXIWAY C1 HOLDING POSITION AND ENHANCED TAXIWAY CENTERLINE DETAIL

ENHANCED TAXIWAY CENTERLINE MARKING NOTES:

- 1. TAXIWAY CENTERLINE MARKINGS SHALL BE YELLOW IN COLOR AND OUTLINED IN BLACK.
- 2. TAXIWAY CENTERLINE MARKINGS SHALL BE ENHANCED FOR 150-FT PRIOR TO A RUNWAY HOLDING POSITION MARKING, UNLESS NOTED OTHERWISE. FOR A CURVED TAXIWAY CENTERLINE, THIS DISTANCE SHALL BE MEASURED ALONG THE CENTERLINE BEING ENHANCED TO A DISTANCE OF 150-FT.
- 3. WHERE TWO TAXIWAY CENTERLINES CONVERGE AT OR BEFORE THE RUNWAY HOLDING POSITION MARKING, PARTIAL INNER DASHED LINES LESS THAN 5 FEET AT THE POINT OF CONVERGENCE MAY BE OMITTED.
- 4. DASHES ON EITHER SIDE OF THE TAXIWAY CENTERLINE MUST BE ALIGNED, STARTING AND STOPPING WITH THE DASHES ON THE OPPOSITE SIDE OF THE CENTERLINE. TO ACCOMPLISH THIS FOR CURVED TAXIWAY CENTERLINES, THE MEASUREMENTS FOR THE DASHES AND GAPS SHALL BE MADE AT THE CENTERLINE AND EXTENDED PERPENDICULAR FROM THE CENTERLINE TO OBTAIN THE LOCATIONS OF THE DASHES.
- 5. ENHANCED TAXIWAY CENTERLINE MARKINGS SHALL BE IN ACCORDANCE WITH THE CURRENT EDITION OF FAA AC 150/5340-1, STANDARDS FOR AIRPORT MARKING.
- 6. IF THE CONTRACTOR ELECTS TO "BLOCK PAINT" THE BLACK PAINT AND THEN PAINT EITHER YELLOW OR WHITE PAINT OVER THE BLACK PAINT; ONLY THE VISIBLE BLACK PAINT WILL BE ELIGIBLE FOR PAYMENT.



ENHANCED TAXIWAY CENTERLINE DETAIL ON CURVE



Offices Nationwide www.hanson-inc.com

Hanson Professional Services Inc. 1525 S. 6th Street Springfield, IL 62568 phone: 217-788-2450 fax: 217-788-2503

Illinois Licensed
Professional Service Corporation
#184-001084

COLES COUNTY AIRPORT
AUTHORITY
COLES COLENTY MEMORIAL AIRPORT

REHABILITATE TAXIWAYS A & C

IDA No: MTO-4923
SBG Project No:
3-17-SBGP-TBD
Contract No. CO070

NO.	DATE	DES	CRIPT	ION
INO.	DATE	DES	DWN	REV
ISSUE:	03/25/20)22		
PROJEC	CT NO: 2	1A009	2	
CAD FIL	E: C-50	1-MRK	.DWG	
DESIGN	BY: LD	H 03/	14/202	2
DRAWN	BY: HLE	Ξ 03/1	4/2022	2
REVIEW	/ED BY:			

MARKING DETAILS -SHEET 2



Hanson Professional Services Inc. 1525 S. 6th Street Springfield, IL 62568 phone: 217-788-2450 fax: 217-788-2503

Illinois Licensed Professional Service Corporation #184-001084

COLES COUNTY AIRPORT

AUTHORITY

COLES COLENTY MEMORIAL AIRPORT

REHABILITATE TAXIWAYS A & C

IDA No: MTO-4923
SBG Project No:
3-17-SBGP-TBD
Contract No. CO070

	NO.	DATE	DES	CRIPT	ION
	NO.	DATE	DES	DWN	REV
ĺ	ISSUE:	03/25/20)22		
ĺ	PROJEC	CT NO: 2	1A009	2	
(CAD FIL	E: C-302	2-XS.D	WG	
İ	DESIGN	BY: LD	H 02/2	22/202	2
ĺ	DRAWN	BY: HLE	E 02/2	2/2022	2

PROPOSED CROSS SECTIONS - TWY A -STA. 00+50 TO STA. 4+00

REVIEWED BY:



Hanson Professional Services Inc. 1525 S. 6th Street Springfield, IL 62568 phone: 217-788-2450 fax: 217-788-2503

Illinois Licensed Professional Service Corporation #184-001084



REHABILITATE TAXIWAYS A & C

IDA No: MTO-4923
SBG Project No:
3-17-SBGP-TBD
Contract No. CO070

	NO.	DATE	DES	CRIPT	PTION	
	NO.	DATE	DES	DWN	REV	
	SSUE:	03/25/20)22			
ĺ	PROJECT NO: 21A0092					
(CAD FILE: C-302-XS.DWG					
ļ	DESIGN	BY: LD	H 02/2	22/202	2	
ĺ	DRAWN	BY: HLE	02/2	2/2022	2	

PROPOSED CROSS SECTIONS - TWY A -STA. 4+50 TO STA. 8+00

REVIEWED BY:



Hanson Professional Services Inc. 1525 S. 6th Street Springfield, IL 62568 phone: 217-788-2450 fax: 217-788-2503

Illinois Licensed
Professional Service Corporation
#184-001084



REHABILITATE TAXIWAYS A & C

IDA No: MTO-4923
SBG Project No:
3-17-SBGP-TBD
Contract No. CO070

	NO	DATE	DES	SCRIPTION	
	NO.	DATE	DES	DWN	REV
ĺ	SSUE:	03/25/20)22		
ļ	PROJECT NO: 21A0092				
(CAD FIL	E: C-302	2-XS.E	WG	
ĺ	DESIGN	BY: LD	H 02/2	22/202	2
i	DRAWN	BY: HIE	= 02/2	2/2022	

PROPOSED CROSS SECTIONS - TWY A -STA. 8+50 TO STA. 14+00

REVIEWED BY:



Hanson Professional Services Inc. 1525 S. 6th Street Springfield, IL 62568 phone: 217-788-2450 fax: 217-788-2503

Illinois Licensed Professional Service Corporation #184-001084



REHABILITATE TAXIWAYS A & C

IDA No: MTO-4923
SBG Project No:
3-17-SBGP-TBD
Contract No. CO070

	NO.	DATE	DES	CRIPT	ION
	INO.	DAIL	DES	DWN	REV
ĺ	ISSUE:	03/25/20)22		
ĺ	PROJECT NO: 21A0092				
(CAD FILE: C-302-XS.DWG				
İ	DESIGN	BY: LD	H 02/2	22/202	2
İ	DRAWN	BY: HLE	02/2	2/2022	2

PROPOSED CROSS SECTIONS - TWY C -STA. 00+50 TO STA. 4+00

REVIEWED BY:



Hanson Professional Services Inc. 1525 S. 6th Street Springfield, IL 62568 phone: 217-788-2450 fax: 217-788-2503

Illinois Licensed
Professional Service Corporation
#184-001084

COLES COUNTY AIRPORT
AUTHORITY

COLES COLENTY MEMORIAL AIRPORT

REHABILITATE TAXIWAYS A & C

IDA No: MTO-4923
SBG Project No:
3-17-SBGP-TBD
Contract No. CO070

				1.	
				1.	
	NO.	DATE	DESCRIPTION		
	NO.	DATE	DES	DWN	REV
İ	ISSUE:	03/25/20)22		
ĺ	PROJEC	CT NO: 2	1A009	2	
(CAD FILE: C-302-XS.DWG				
l	DESIGN	BY: LD	H 02/2	22/202	2
ĺ	DRAWN	BY: HLE	E 02/2	2/2022	2

PROPOSED CROSS SECTIONS - TWY C -STA. 4+50 TO STA. 10+00

REVIEWED BY:



Hanson Professional Services Inc. 1525 S. 6th Street Springfield, IL 62568 phone: 217-788-2450 fax: 217-788-2503

Illinois Licensed
Professional Service Corporation
#184-001084

COLES COUNTY AIRPORT

AUTHORITY

COLES COLENTY MEMORIAL AIRPORT

REHABILITATE TAXIWAYS A & C

IDA No: MTO-4923
SBG Project No:
3-17-SBGP-TBD
Contract No. CO070

	NO.	DATE	DES	CRIPT	ION
	INO.	DATE	DES	DWN	REV
ĺ	ISSUE:	03/25/20)22		
ĺ	PROJECT NO: 21A0092				
	CAD FILE: C-302-XS.DWG				
I	DESIGN	BY: LD	H 02/2	22/202	2
ĺ	DRAWN	BY: HLE	02/2	2/2022	2

PROPOSED CROSS SECTIONS - TWY C -STA. 10+50 TO STA. 16+00

REVIEWED BY:



Hanson Professional Services Inc. 1525 S. 6th Street Springfield, IL 62568 phone: 217-788-2450 fax: 217-788-2503

Illinois Licensed Professional Service Corporation #184-001084

COLES COUNTY AIRPORT
AUTHORITY

COLES COUNTY MEMORIAL AIRPORT

REHABILITATE TAXIWAYS A & C

IDA No: MTO-4923
SBG Project No:
3-17-SBGP-TBD
Contract No. CO070

	NO.	DATE	DESCRIPTION		
	INO.	DATE	DES	DWN	REV
	ISSUE:	03/25/20)22		
ĺ	PROJECT NO: 21A0092				
	CAD FILE: C-302-XS.DWG				
İ	DESIGN	BY: LD	H 02/2	22/202	2
ĺ	DRAWN	BY: HIE	= 02/2	2/2022	<u> </u>

PROPOSED CROSS SECTIONS - TWY C -STA. 16+50 TO STA. 20+00

REVIEWED BY:



Hanson Professional Services Inc. 1525 S. 6th Street Springfield, IL 62568 phone: 217-788-2450 fax: 217-788-2503

Illinois Licensed Professional Service Corporation #184-001084



REHABILITATE TAXIWAYS A & C

IDA No: MTO-4923
SBG Project No:
3-17-SBGP-TBD
Contract No. CO070

	NO.	DATE	DESCRIPTION		
	NO.	DATE	DES	DWN	REV
ĺ	ISSUE:	03/25/20)22		
I	PROJEC	T NO: 2	1A009	2	
(CAD FILE: C-302-XS.DWG				
I	DESIGN	BY: LD	H 02/2	22/202	2
ı	DRAWN	BY: HLE	02/2	2/2022	2

PROPOSED CROSS SECTIONS - TWY C -

REVIEWED BY:

SHEET TITLE

STA. 20+50 TO STA. 21+50



Hanson Professional Services Inc. 1525 S. 6th Street Springfield, IL 62568 phone: 217-788-2450 fax: 217-788-2503

Illinois Licensed
Professional Service Corporation
#184-001084



REHABILITATE TAXIWAYS A & C

IDA No: MTO-4923
SBG Project No:
3-17-SBGP-TBD
Contract No. CO070

	NO.	DATE	DESCRIPTION		
	NO.	DATE	DES	DWN	REV
ı	ISSUE:	03/25/20)22		
ı	PROJEC	T NO: 2	1A009	2	
CAD FILE: C-302-XS.DWG					
ı	DESIGN	BY: LD	H 02/2	22/202	2
ı	DRAWN	BY: HLE	02/2	2/2022	2

PROPOSED CROSS SECTIONS - TWY C1 -STA. 00+00 TO STA. 3+49

REVIEWED BY:



Hanson Professional Services Inc. 1525 S. 6th Street Springfield, IL 62568 phone: 217-788-2450 fax: 217-788-2503

Illinois Licensed Professional Service Corporation #184-001084

COLES COUNTY AIRPORT

AUTHORITY

COLES COUNTY MEMORIAL AIRPORT

REHABILITATE TAXIWAYS A & C

IDA No: MTO-4923
SBG Project No:
3-17-SBGP-TBD
Contract No. CO070

	NO.	DATE	DES	CRIPT	ION	
	NO.	DATE	DES	DWN	REV	
İ	ISSUE:	03/25/20)22			
İ	PROJECT NO: 21A0092					
(CAD FILE: C-302-XS.DWG					
ĺ	DESIGN	BY: LD	H 02/2	22/202	2	
i	DRAWN	RV: HIE	= 02/2	2/2023)	

PROPOSED CROSS SECTIONS - TWY C2 -STA. 00+50 TO STA. 4+00

REVIEWED BY:



Hanson Professional Services Inc. 1525 S. 6th Street Springfield, IL 62568 phone: 217-788-2450 fax: 217-788-2503

Illinois Licensed Professional Service Corporation #184-001084



REHABILITATE TAXIWAYS A & C

IDA No: MTO-4923
SBG Project No:
3-17-SBGP-TBD
Contract No. CO070

	NO.	DATE	DESCRIPTION		
	INO.	DAIL	DES	DWN	REV
	ISSUE:	03/25/20)22		
	PROJECT NO: 21A0092				
(CAD FIL	E: C-302	2-XS.C	WG	
ĺ	DESIGN	BY: LD	H 02/2	22/202	2

PROPOSED CROSS

DRAWN BY: HLE 02/22/2022

REVIEWED BY:

SHEET TITLE

SECTIONS - TWY C2 -STA. 4+50 TO STA. 5+00