06-29-12 SPECIAL LETTING ITEM 005

0

0

STATE OF ILLINOIS

DEPARTMENT OF TRANSPORTATION

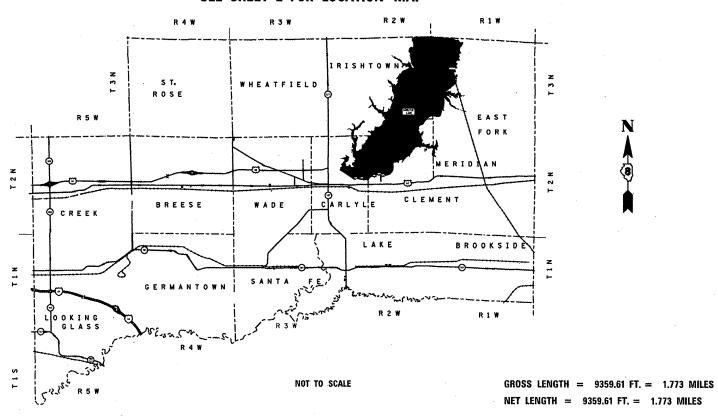
DIVISION OF HIGHWAYS

PROPOSED HIGHWAY PLANS

VARIOUS ROUTES SECTION DIST 8 BRIDGE DECK 2012-3 BRIDGE DECK SEALING CLINTON COUNTY

C-98-044-12

SEE SHEET 2 FOR LOCATION MAP



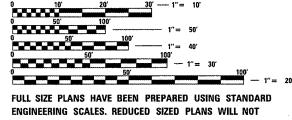
VAR. DIST 8 BRIDGE DECK 2012-3 CLINTON 30 1 ILLINOIS CONTRACT NO. 76F50

D-98-039-12



STATE OF ILLINOIS DEPARTMENT OF TRANSPORTATION

PRINTED BY THE AUTHORITY OF THE STATE OF ILLINOIS



FOR INDEX OF SHEETS, SEE SHEET NO. 3

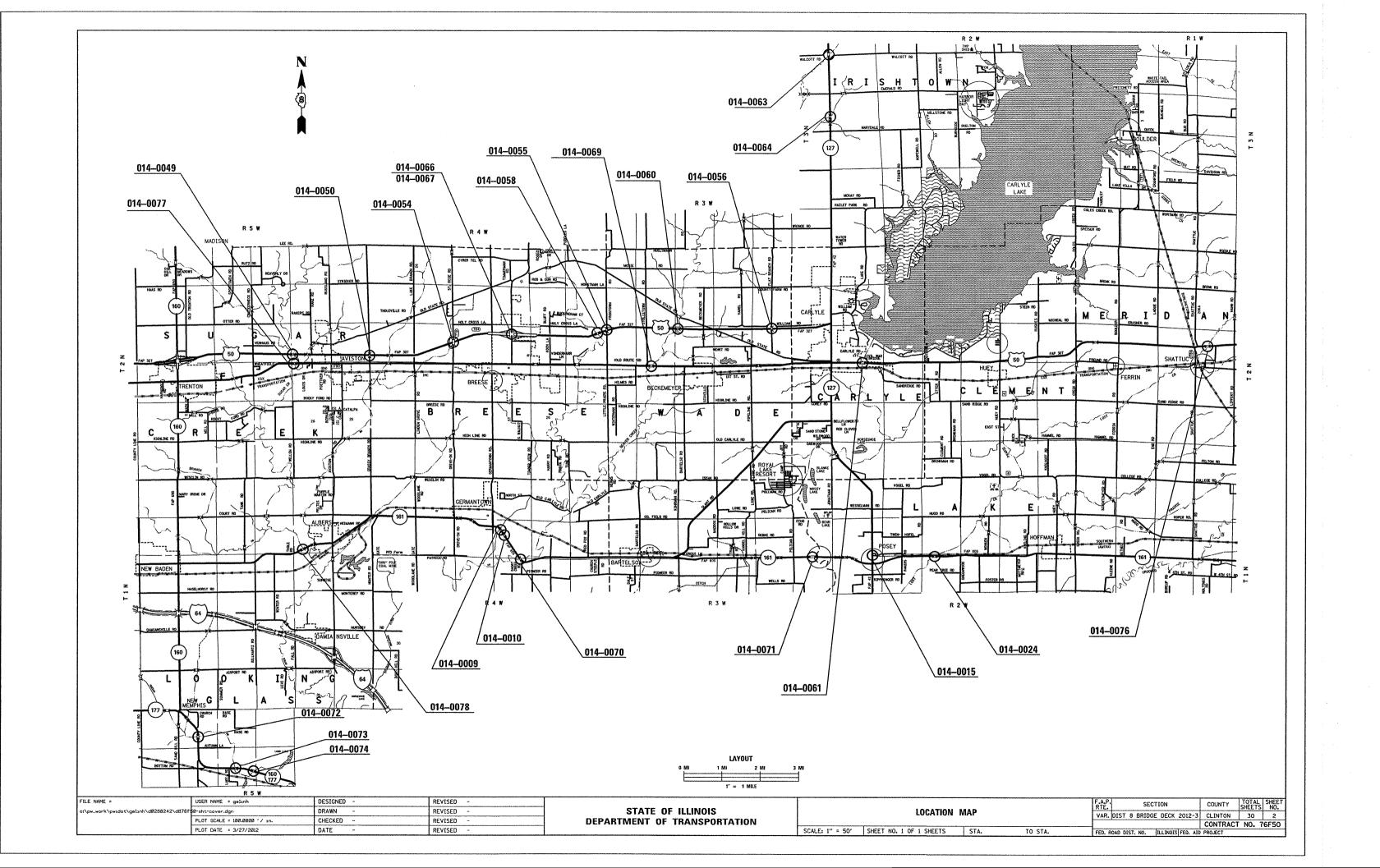
CONFORM TO STANDARD SCALES, IN MAKING MEASUREMENTS ON REDUCED PLANS. THE ABOVE SCALES MAY BE USED.

J.U.L.I.E. JOINT UTILITY LOCATION INFORMATION FOR EXCAVATION 1-800-892-0123

PROJECT ENGINEER PATTI LEBEAU 618-346-3179 PROJECT MANAGER HERVE GELIN 618-346-3323

CONTRACT NO. 76F50

FOR LATITUDE & LONGITUDE, SEE SHEET NO. 3



INDEX OF SHEETS

- COVER SHEET
- 2. LOCATION MAP
- 3. INDEX OF SHEETS, HIGHWAY STANDARDS, GENERAL NOTES, COMMITMENTS
- 4. SUMMARY OF QUANTITIES
- 5. SCHEDULES OF QUANTITIES
- 6. 30. BRIDGE DECK SEALING PLANS

HIGHWAY STANDARDS

000001-06

001006 701201-04

101201-0

701421-04

701901-02

COMMITMENTS

NONE

GENERAL NOTES

- 1. THE STANDARDS AND REVISION NUMBERS SHALL APPLY TO THIS PROJECT.
- 2. ILLINOIS STATE LAW REQUIRES A 48-HOUR NOTICE TO BE GIVEN TO UTILITIES BEFORE DIGGING. FIELD MARKING OF FACILITIES MAY BE OBTAINED BY CONTACTING J.U.L.I.E. (1-800-892-0123 OR 811) OR FOR NON-MEMBERS THE UTILITY COMPANY DIRECTLY.
- 3. UTILITY INTERFERENCES ARE NOT ANTICIPATED ON THIS CONTRACT. IT SHALL BE THE CONTRACTORS RESPONSIBILITY TO COORDINATE HIS CONSTRUCTION ACTIVITIES WITH THE VARIOUS UTILITY OWNERS. ALL POTENTIAL CONFLICTS SHALL BE INVESTIGATED AND REMEDIAL ACTION TAKEN PRIOR TO INTERRUPTION OF THE CONTRACTORS PROGRESS. NO ADDITIONAL COST SHALL BE ADDED TO THE CONTRACT RESULTING FROM UTILITY CONFLICTS.
- 4. THE CONTRACTOR AND THE ENGINEER SHALL BE AWARE THAT NO SURVEY WAS PERFORMED FOR THIS PROJECT. THE STATIONING AND TOPOGRAPHY SHOWN IN THE PLANS WAS CREATED USING MICROFILM AND FIELD MEASUREMENTS. BOTH SHALL BE ASSUMED TO BE APPROXIMATE. THE CONTRACTOR SHALL VERIFY DIMENSIONS AND CONDITIONS IN THE FIELD PRIOR TO CONSTRUCTION AND ORDERING OF MATERIALS.
- 5. THE CONTRACTOR SHALL VERIFY ALL DIMENSIONS AND CONDITIONS IN THE FIELD PRIOR TO CONSTRUCTION AND ORDERING MATERIALS.
- 6. ALL TURF AREAS DISTURBED BY THE CONTRACTOR SHALL BE SEEDED WITH THE APPROPRIATE EROSION CONTROL AS DIRECTED BY THE ENGINEER AT THE CONTRACTOR'S EXPENSE.
- 7. NO OVERNIGHT CLOSURES WILL BE PERMITTED.

BRIDGE LOCATIONS & TRAFFIC DATA

						NET LENGTH	TR	AFFIC DA	TA
STRUCTURE NO.	FACILITY CARRIED	FEATURE CROSSED	LOCATION	LATITUDE	LONGITUDE	(FT)	ADT 2011	% SU	% MU
SN 014-0009	IL 161	WILKEN LAKE	1/2 MI E OF GERMANTOWN	38.5482	89.5319	439.99	4750	4.1	3.8
SN 014-0010	IL 161	SHOAL CREEK	O.6 MI E OF GERMANTOWN	38.54518	89.5293	491.21	4750	4.1	3.8
SN 014-0015	IL 127	SOUTHERN RR	POSEY	38.5366	89.3528	199.08	3550	3.7	7.7
SN 014-0024	IL 161	LOST CREEK	1.7 MI E OF IL 127	38.5366	89.3228	348.72	3650	4.9	5.2
SN 014-0049	US 50	SUGAR CREEK	3 MI E OF TRENTON	38,6159	89.6307	629.08	7500	2.7	9.3
SN 014-0050	SCHUMACHER RD (TR 48)	US 50	5 MI E OF TRENTON	38,6153	89.5941	231.50	7500	2.7	9.3
SN 014-0054	ST. ROSE RD (FAS 778)	US 50	7 MI E OF TRENTON	38,6197	89.5538	262.33	7500	2.7	9.3
SN 014-0055	FROGTOWN RD (TR 90)	US 50	6 MI W OF CARLYLE	38.6234	89.4793	275.42	6050	3.1	9.1
SN 014-0056	FLAT BRANCH RD (TR 126)	US 50	1.5 MI W OF CARLYLE	38.6239	89,4007	226.17	5200	3.5	9.6
SN 014-0058	058 US 50 SHOAL CREEK 2.5		2.5 MI E OF BREESE	38.6214	89.4861	1229.33	6050	3.1	9.1
SN 014-0060	US 50	BEAVER CREEK	4 MI W OF CARLYLE	38.624	89.4463	455.67	5200	3 . 5	9.6
SN 014-0061	US 50	KASKASKIA RIVER	AT CARLYLE	38.6102	89.3581	293.00	6000	4.6	6.7
SN 014-0063	IL 127	FLAT BRANCH CREEK	6.1 MI N OF CARLYLE	38.7275	89.3719	228.79	3200	5.3	13.3
SN 014-0064	IL 127	FLAT BRANCH CREEK	4 MI N OF CARLYLE	38.7029	89.372	145,97	3250	4.8	13.4
SN 014-0066	US 50 EB	N WALNUT ST (CH 11)	BREESE	38.6217	89.5257	155.75	6050	3.1	9.1
SN 014-0067	US 50 WB	N WALNUT ST (CH 11)	BREESE	38.6216	89.5257	155.75	6050	3.1	9.1
SN 014-0069	0ld US 50	BEAVER CREEK	1.2 MI W OF BECKEMEYER	38.6092	89.4588	419.35	5400	4.2	2.3
SN 014-0070	IL 161	SHOAL CREEK	1.5 MI E OF GERMANTOWN	38.5367	89.522	266.25	4750	4.1	3.8
SN 014-0071	IL 161	KASKASKIA RIVER	4.5 MI E OF BARTELSO	38.5365	89.3839	780.42	2250	4	5.8
SN 014-0072	IL 177	QUEENS LAKE BRANCH	0.2 MI E OF NEW MEMPHIS	38.4706	89.6773	182.50	2200	4.5	4
SN 014-0073	IL 177/IL 160	QUEENS LAKE SLOUGH	1 MI E OF NEW MEMPHIS	38.4587	89,6585	540.58	1850	4.3	3.8
SN 014-0074	IL 177/IL 160	KASKASKIA OVERFLOW	1.2 MI E OF NEW MEMPHIS	38.4578	89.6512	345.92	1850	4.3	3.8
SN 014-0076	US 50	LOST CREEK	9.6 MI E OF CARLYLE	38.6155	89.1905	211.83	3700	3.5	12.2
SN 014-0077	OLD US 50	SUGAR CREEK	1.1 MI W OF AVISTON	38.6119	89.63	432.00	4100	1.8	1.2
SN 014-0078	IL 161	SUGAR CREEK	4 MI E OF NEW BADEN	38.5414	89,6266	413.00	5100	2.9	3.5
		l	L	L	TOTAL	9359.61			

FILE NAME =	USER NAME = gelinh	DESIGNED -	REVISED -			F.A.P.	SECTION	N T	COUNTY	TOTAL	SHEET
a:\pw_wark\pwidat\gelinh\dØ288242\d876f	50-sht-cover.dgn	DRAWN -	REVISED -	STATE OF ILLINOIS	GENERAL NOTES	VAR. DI	IST A BRIDGE DE	FCK 2012-3	CLINTON	30	NO.
	PLOT SCALE = 100.0000 '/ in.	CHECKED -	REVISED -	DEPARTMENT OF TRANSPORTATION		17/11/102	131 O BRIDGE BE	LCK ZOIZ 3	CONTRACT	T NO. 7	6F50
	PLOT DATE = 3/27/2012	DATE -	REVISED -		SCALE: 1" = 50' SHEET NO. 1 OF 1 SHEETS STA. TO STA.	FED. ROAD	D DIST. NO. ILLI	INOIS FED. AID			

SUMMARY OF QUANTITIES

	SUMMARY OF QUANTITIES			CONSTRUCTION TYPE CODE		
CODE NO	ITEM	UNIT	TOTAL QUANTITIES	0014		
				0011		
58700300	CONCRETE SEALER	SQ FT	376997	376997		
						·
67100100	MOBILIZATION	L SUM	1	1		
70100310	TRAFFIC CONTROL AND PROTECTION,	L SUM	1	1		
	STANDARD 701421					
70100450	TRAFFIC CONTROL AND PROTECTION,	L SUM	1	1		
	STANDARD 701201					
,						
					~~~~~	

FILE NAME =	USER NAME = gelinh	DESIGNED ~	REVISED ~	
c:\pw_work\pwidot\gelinh\d0288242\d876f	Ø-sht-cover.dgn	DRAWN -	REVISED -	
	PLOT SCALE = 100.0000 '/ in.	CHECKED -	REVISED -	DEPART
	PLOT DATE = 3/27/2012	DATE -	REVISED -	

STATE	OF	ILLINOIS
DEPARTMENT	OF	TRANSPORTATION

ALLEMAN AC ALL			RTE.		SECT	TION		COUNTY	SHEETS	NO.
SUMMARY OF QU	VAR.	DIST	8 BRIDGE	DECK	2012-3	CLINTON	30	4		
								CONTRACT	NO.	76F50
SCALE: 1" = 50' SHEET NO. 1 OF 1 SHEETS	STA.	TO STA.	FED. RO	AD DIS	5T. NO.	ILLINOIS	FED. AID	PROJECT		

# DECK SEALING SCHEDULE

STRUCTURE NO.	LOCATION	CONCRETE SEALER (SQFT)
SN 014-0009	IL 161 OVER WILKEN LAKE, 1/2 MILE E OF GERMANTOWN	17158.41
SN 014-0010	IL 161 OVER SHOAL CREEK OVERFLOW, 0.6 MILE E OF GERMANTOWN	19110.21
SN 014-0015	IL 127 OVER SOUTHERN RR IN POSEY	7504.58
SN 014-0024	IL 161 OVER LOST CREEK, 1.7 MILES E OF IL 127	14017.28
SN 014-0049	US 50 OVER SUGAR CREEK, 3 MILES E OF TRENTON	26985.15
SN 014-0050	SCHUMACHER RD OVER US 50, 5 MILES E OF TRENTON	7599.63
SN 014-0054	ST. ROSE RD OVER US 50, 7 MILES E OF TRENTON	10169.98
SN 014-0055	FROGTOWN RD OVER US 50, 6 MILES W OF CARLYLE	8478.11
SN 014-0056	FLAT BRANCH RD OVER US 50, 1.5 MILES W OF CARLYLE	6959.46
SN 014-0058	US 50 OVER SHOAL CREEK, 2.5 MILES E OF BREESE	53498.17
SN 014-0060	US 50 OVER BEAVER CREEK, 4 MILES W OF CARLYLE	19823.78
SN 014-0061	US 50 OVER KASKASKIA RIVER AT CARLYLE	11059.50
SN 014-0063	IL 127 OVER FLAT BRANCH CREEK, 6.1 MILES N OF CARLYLE	11096.92
SN 014-0064	IL 127 OVER FLAT BRANCH CREEK, 4 MILES N OF CARLYLE	7161.50
SN 014-0066	US 50 EB OVER N WALNUT ST (CH 11) IN BREESE	7530.49
SN 014-0067	US 50 WB OVER N WALNUT ST (CH 11) IN BREESE	7530.49
SN 014-0069	OLD US 50 OVER BEAVER CREEK, 1.2 MILES W OF BECKEMEYER	16538.62
SN 014-0070	IL 161 OVER SHOAL CREEK, 1.5 MILES E OF GERMANTOWN	10671.63
SN 014-0071	IL 161 OVER KASKASKIA RIVER, 4.5 MILES E OF BARTELSO	30613.93
SN 014-0072	IL 177 OVER QUEENS LAKE BRANCH, 0.2 MILE E NEW MEMPHIS	6760.78
SN 014-0073	IL 177/160 OVER QUEENS LAKE SLOUGH, 1 MILE E NEW MEMPHIS	21091.40
SN 014-0074	IL 177/160 OVER KASKASKIA OVERFLOW, 1.2 MILES E NEW MEMPHIS	13218.47
SN 014-0076	US 50 OVER LOST CREEK, 9.6 MILES E OF CARLYLE	7919.92
SN 014-0077	OLD US 50 OVER SUGAR CREEK, 1.1 MILES W OF AVISTON	16992.18
SN 014-0078	IL 161 OVER SUGAR CREEK, 4 MILES E OF NEW BADEN	17506.86
	TOTAL:	376997

REVISED

REVISED

REVISED

REVISED

STATE OF ILLINOIS

**DEPARTMENT OF TRANSPORTATION** 

FILE NAME =

c:\pw_work\pwidot\gelinh\d0288242\d876f\$0-sht-cover.dgn

USER NAME = gelinh

PLOT DATE = 3/27/2012

DESIGNED -

DRAWN -

CHECKED -

DATE

# TRAFFIC CONTROL SCHEDULE

			TC&P STD 701421
STRUCTURE NO.	LOCATION	(L SUM)	(L SUM)
SN 014-0009	IL 161 OVER WILKEN LAKE, 1/2 MILE E OF GERMANTOWN	0.0435	
SN 014-0010	IL 161 OVER SHOAL CREEK, 0.6 MILE E OF GERMANTOWN	0.0435	
SN 014-0015	IL 127 OVER SOUTHERN RR IN POSEY	0.0435	
SN 014-0024	IL 161 OVER LOST CREEK, 1.7 MILES E OF IL 127	0.0435	
SN 014-0049	US 50 OVER SUGAR CREEK, 3 MILES E OF TRENTON	0.0435	
SN 014-0050	SCHUMACHER RD OVER US 50, 5 MILES E OF TRENTON	0.0435	
SN 014-0054	ST. ROSE RD OVER US 50, 7 MILES E OF TRENTON	0.0435	
SN 014-0055	FROGTOWN RD OVER US 50, 6 MILES W OF CARLYLE	0.0435	
SN 014-0056	FLAT BRANCH RD OVER US 50, 1.5 MILES W OF CARLYLE	0.0435	
SN 014-0058	US 50 OVER SHOAL CREEK, 2.5 MILES E OF BREESE	0.0435	
SN 014-0060	US 50 OVER BEAVER CREEK, 4 MILES W OF CARLYLE	0.0435	
SN 014-0061	US 50 OVER KASKASKIA RIVER AT CARLYLE	0.0435	
SN 014-0063	IL 127 OVER FLAT BRANCH CREEK, 6.1 MILES N OF CARLYLE	0.0435	
SN 014-0064	IL 127 OVER FLAT BRANCH CREEK, 4 MILES N OF CARLYLE	0.0435	
SN 014-0066	US 50 EB OVER N WALNUT ST (CH 11) IN BREESE		0.5
SN 014-0067	US 50 WB OVER N WALNUT ST (CH 11) IN BREESE		0.5
SN 014-0069	OLD US 50 OVER BEAVER CREEK, 1.2 MILES W OF BECKEMEYER	0.0435	
SN 014-0070	IL 161 OVER SHOAL CREEK, 1.5 MILES E OF GERMANTOWN	0.0435	
SN 014-0071	IL 161 OVER KASKASKIA RIVER, 4.5 MILES E OF BARTELSO	0.0435	
SN 014-0072	IL 177 OVER QUEENS LAKE BRANCH, O.2 MILE E NEW MEMPHIS	0.0435	
SN 014-0073	IL 177/160 OVER QUEENS LAKE SLOUGH, 1 MILE E NEW MEMPHIS	0.0435	
SN 014-0074	IL 177/160 OVER KASKASKIA OVERFLOW, 1.2 MILES E NEW MEMPHIS	0.0435	
SN 014-0076	US 50 OVER LOST CREEK, 9.6 MILES E OF CARLYLE	0.0435	
SN 014-0077	OLD US 50 OVER SUGAR CREEK, 1.1 MILES W OF AVISTON	0.0435	
SN 014-0078	IL 161 OVER SUGAR CREEK, 4 MILES E OF NEW BADEN	0.0435	
	TOTAL:	1.00	1.00

SCHEDULES OF QUANTITIES

TO STA.

SCALE: 1" = 50' SHEET NO. 1 OF 1 SHEETS STA.

NIE. SECTION COUNTY TOTAL SHEET NO.

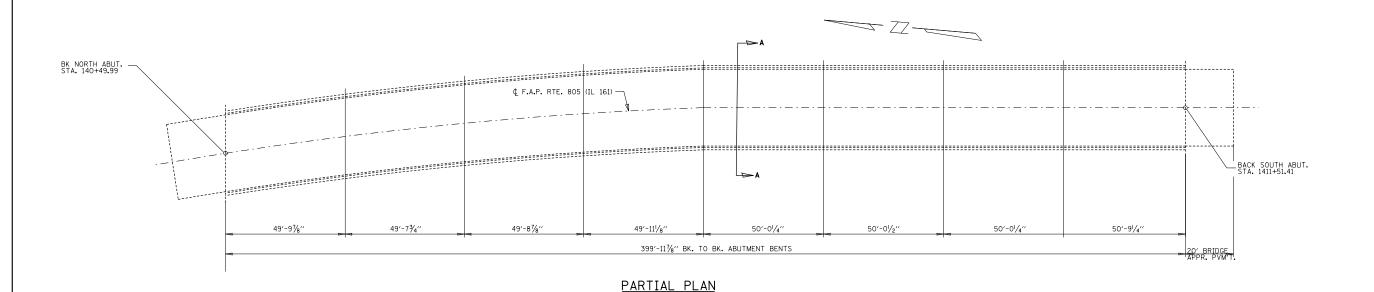
VAR. DIST 8 BRIDGE DECK 2012-3 CLINTON 30 5

CONTRACT NO. 76F50

FED. ROAD DIST. NO. | ILLINOIS | FED. AID | PROJECT

A CONCRETE SEALER SHALL BE APPLIED TO THE SURFACE OF THE DECK, PARAPETS, AND APPROACH PAVEMENTS. SEE SPECIAL PROVISIONS FOR DECK CONCRETE SEALER.

EXISTING PAVEMENT MARKINGS SHALL BE TEMPORARILY COVERED PRIOR TO APPLICATION OF THE DECK SURFACE TREATMENT, TO PREVENT THE MATERIAL FROM BEING APPLIED OVER THE MARKINGS. THE TEMPORARY COVERING SHALL BE REMOVED AFTER THE APPLICATION OF THE DECK SURFACE TREATMENT AND PRIOR TO OPENING TO TRAFFIC. COST INCLUDED WITH CONCRETE SEALER.

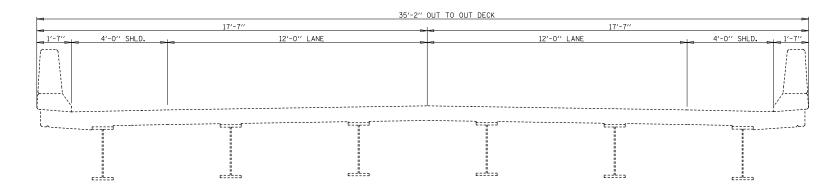


RANGE 4 W

LOCATION SKETCH

ITEM	UNIT	TOTAL
CONCRETE SEALER	SQ. FT.	17159

TOTAL BILL OF MATERIALS



# CROSS SECTION

USER NAME = gelinh DESIGNED -REVISED c:\pw_work\pwidot\gelinh\dØ288242\d876f\$Ø-sht-gennote.dgn DRAWN REVISED PLOT SCALE = 100.0000 '/ in. CHECKED REVISED PLOT DATE = 3/27/2012 DATE REVISED

FILE NAME =

# STATE OF ILLINOIS **DEPARTMENT OF TRANSPORTATION**

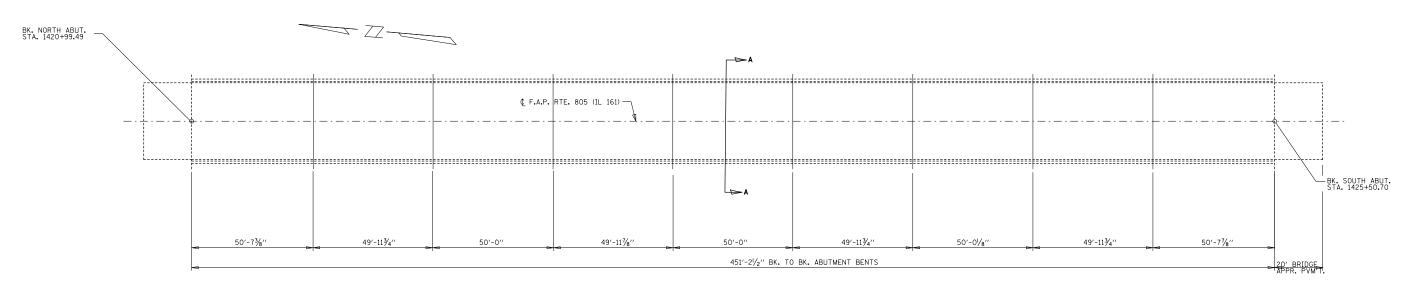
 RTE 161 0\	/ER V	SECTION		014–0019
SHEET NO.	OF	SHEETS	STA.	TO STA.

SCALE:

								TOTAL	CHEET
F.A.P. RTE.			SEC	ΓION			COUNTY	TOTAL	NO.
IVIL.	_					-		JIILL I J	INO.
VAR.	ÞIST	8	BRIDGE	DECK	2012	-3	CLINTON	30	6
						Т	CONTRACT	NO. 7	6F50
FED. RO	DAD D	ST.	NO.	ILLINOIS	FED.	AID	PROJECT		

A CONCRETE SEALER SHALL BE APPLIED TO THE SURFACE OF THE DECK, PARAPETS, AND APPROACH PAVEMENTS. SEE SPECIAL PROVISIONS FOR DECK CONCRETE SEALER.

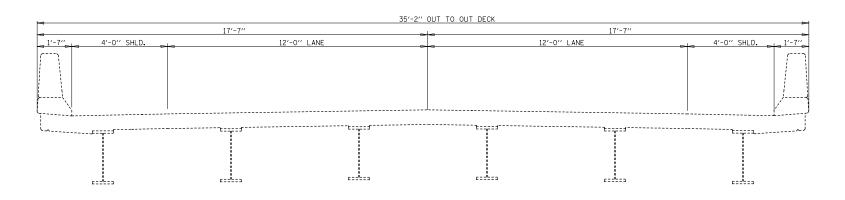
EXISTING PAVEMENT MARKINGS SHALL BE TEMPORARILY COVERED PRIOR TO APPLICATION OF THE DECK SURFACE TREATMENT, TO PREVENT THE MATERIAL FROM BEING APPLIED OVER THE MARKINGS. THE TEMPORARY COVERING SHALL BE REMOVED AFTER THE APPLICATION OF THE DECK SURFACE TREATMENT AND PRIOR TO OPENING TO TRAFFIC. COST INCLUDED WITH CONCRETE SEALER.

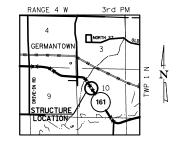


# PARTIAL PLAN

#### TOTAL BILL OF MATERIALS

ITEM	UNIT	TOTAL
CONCRETE SEALER	SQ. FT.	19111





LOCATION SKETCH

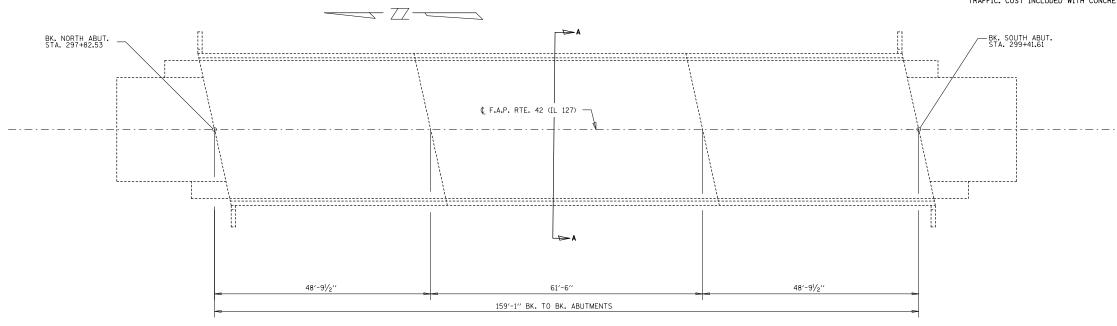
# CROSS SECTION

FILE NAME =	USER NAME = gelinh	DESIGNED -	REVISED -			PLAN & SECTION VIEWS	F.A.P. SECTION	COUNTY TOTAL SHEET
c:\pw_work\pwidot\gelinh\d0288242\d876f	0-sht-gennote.dgn	DRAWN -	REVISED -	STATE OF ILLINOIS	11 10	RTE 161 OVER SHOAL CREEK OVERFLOW - SN 014-0010	VAR. DIST 8 BRIDGE DECK	2012-3 CLINTON 30 7
	PLOT SCALE = 100.00000 '/ in.	CHECKED -	REVISED -	DEPARTMENT OF TRANSPORTATION	IL N	NIE 101 OVEN SHUAL GREEK OVENFLOWY - SIN 014-0010		CONTRACT NO. 76F50
	PLOT DATE = 3/27/2012	DATE -	REVISED -		SCALE:	SHEET NO. OF SHEETS STA. TO STA.	FED. ROAD DIST. NO. ILLINOIS	FED. AID PROJECT

& SECTION	F.A.P. RTE.		SEC	TION		COUNTY	TOTAL SHEETS	SHEET NO.		
CREEK OVERFLOW - SN 014-0010		VAR.	DIST	8 BRIDG	E DECK	2012-3	CLINTON	30	7	
	CONTRACT					NO. 7	6F50			
SHEETS	STA.	TO STA.	FED. R	OAD DI	ST. NO.	ILLINOI:	S FED. AI	D PROJECT		

A CONCRETE SEALER SHALL BE APPLIED TO THE SURFACE OF THE DECK, PARAPETS, AND APPROACH PAVEMENTS. SEE SPECIAL PROVISIONS FOR DECK CONCRETE SEALER.

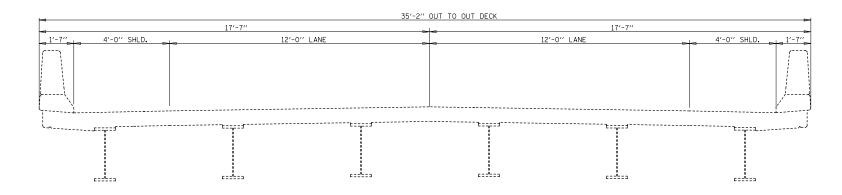
EXISTING PAVEMENT MARKINGS SHALL BE TEMPORARILY COVERED PRIOR TO APPLICATION OF THE DECK SURFACE TREATMENT, TO PREVENT THE MATERIAL FROM BEING APPLIED OVER THE MARKINGS. THE TEMPORARY COVERING SHALL BE REMOVED AFTER THE APPLICATION OF THE DECK SURFACE TREATMENT AND PRIOR TO OPENING TO TRAFFIC. COST INCLUDED WITH CONCRETE SEALER.



# PARTIAL PLAN

# TOTAL BILL OF MATERIALS

ITEM	UNIT	TOTAL
CONCRETE SEALER	SQ. FT.	7505



# CROSS SECTION

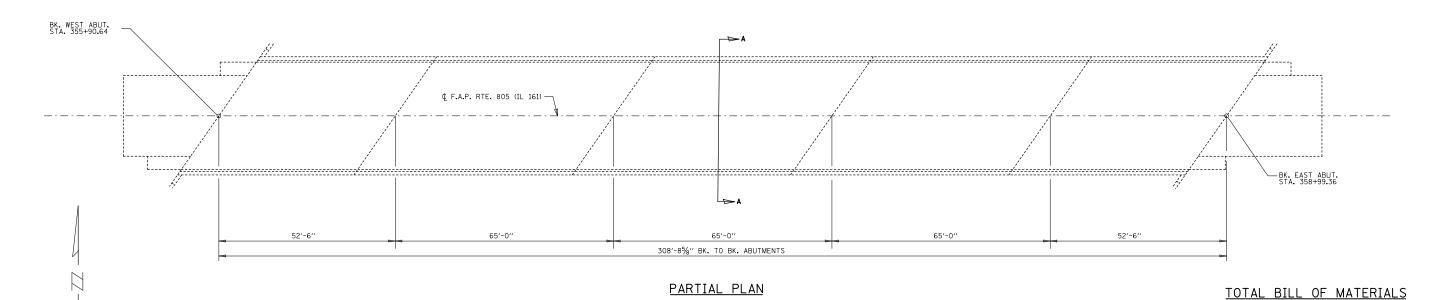
RANGE 4 W		3r	d PM	_	
WESSELMAN	RP				
STRUCTURE LOCATION	<u> </u>	8 TWEN- OSEY 17	RAKERS NO POP	N I MML	$\longrightarrow$ Z $\frown$

LOCATION SKETCH

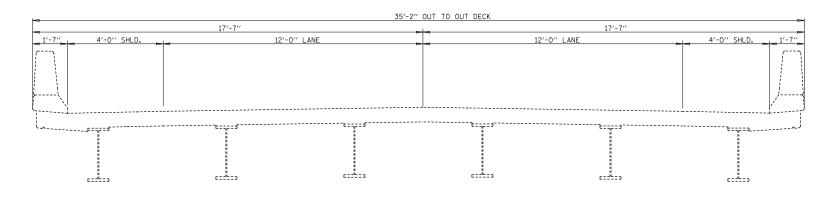
FILE NAME =	USER NAME = gelinh	DESIGNED -	REVISED -			Di	IANI &	SECT	LIUN	VIEWS		F.A.P.		SECTIO	ON	COUNTY	TOTAL	SHEET
c:\pw_work\pwidot\gelinh\dØ288242\d876f	90-sht-gennote.dgn	DRAWN -	REVISED -	STATE OF ILLINOIS		IL RTE 127 0					J 01/L_0015	VAR. DI	IST 8 B	BRIDGE D	DECK 2012-3	CLINTON	30	8
	PLOT SCALE = 100.0000 '/ in.	CHECKED -	REVISED -	DEPARTMENT OF TRANSPORTATION		IL IIIL 127 U	VLII 30	OUTIL		111 - 31	W 014-0013					CONTRAC	T NO.	76F50
	PLOT DATE = 3/27/2012	DATE -	REVISED -		SCALE:	SHEET NO.	OF	SHEE	TS :	STA.	TO STA.	FED. ROAL	D DIST. N	NO. ILL	LINOIS FED. AI	PROJECT		

A CONCRETE SEALER SHALL BE APPLIED TO THE SURFACE OF THE DECK, PARAPETS, AND APPROACH PAVEMENTS. SEE SPECIAL PROVISIONS FOR DECK CONCRETE SEALER.

EXISTING PAVEMENT MARKINGS SHALL BE TEMPORARILY COVERED PRIOR TO APPLICATION OF THE DECK SURFACE TREATMENT, TO PREVENT THE MATERIAL FROM BEING APPLIED OVER THE MARKINGS. THE TEMPORARY COVERING SHALL BE REMOVED AFTER THE APPLICATION OF THE DECK SURFACE TREATMENT AND PRIOR TO OPENING TO TRAFFIC. COST INCLUDED WITH CONCRETE SEALER.



ITEM	UNIT	TOTAL
CONCRETE SEALER	SQ. FT.	14018



# RANGE 2 W 3rd PM HUGO RD B STRUCTURE LOCATION 9 PEAR TREE RD PEAR TREE RD PEAR TREE RD PEAR TREE RD 16

LOCATION SKETCH

# CROSS SECTION

E NAME =	USER NAME = gelinh	DESIGNED -	REVISED -	
ow_work\pwidot\gelinh\dØ288242\d876f	0-sht-gennote.dgn	DRAWN -	REVISED -	
	PLOT SCALE = 100.0000 ' / in.	CHECKED -	REVISED -	
	PLOT DATE = 3/27/2012	DATE -	REVISED -	

STATE OF ILLINOIS	
DEPARTMENT OF TRANSPORTATION	

IL	RTE	161	OVER	LOST CRE	EK – SN	014-0024
	CHEET	- NO	ΟE	CHEETC	CTA	TO CT

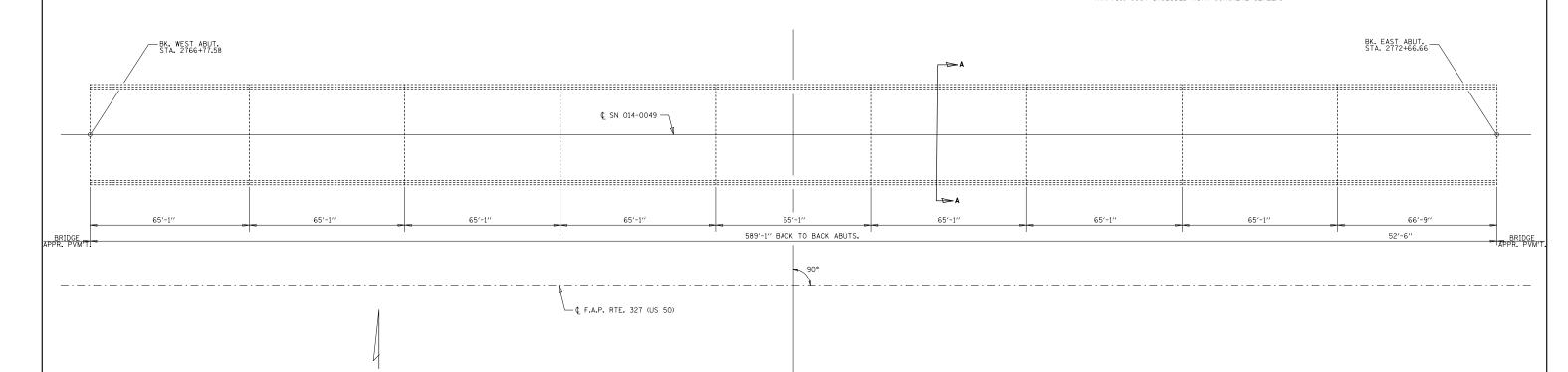
SCALE:

F.A.P. RTE.			SEC	ΓΙΟΝ			COUNTY	TOTAL SHEETS	SHEET NO.
VAR.	DIST	8	BRIDGE	DECK	2012	-3	CLINTON	30	9
						CONTRACT	NO. 7	6F50	
FED. RO	DAD DI	ST.	. NO.	ILLINOIS	FED.	AID	PROJECT		

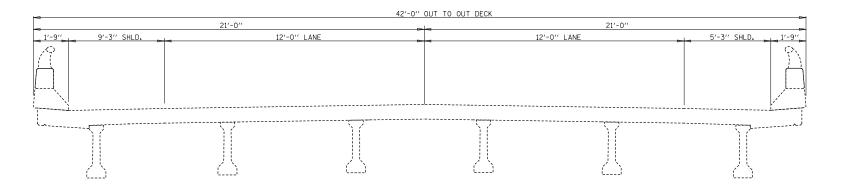


A CONCRETE SEALER SHALL BE APPLIED TO THE SURFACE OF THE DECK, PARAPETS, AND APPROACH PAVEMENTS, SEE SPECIAL PROVISIONS FOR DECK CONCRETE SEALER,

EXISTING PAVEMENT MARKINGS SHALL BE TEMPORARILY COVERED PRIOR TO APPLICATION OF THE DECK SURFACE TREATMENT, TO PREVENT THE MATERIAL FROM BEING APPLIED OVER THE MARKINGS. THE TEMPORARY COVERING SHALL BE REMOVED AFTER THE APPLICATION OF THE DECK SURFACE TREATMENT AND PRIOR TO OPENING TO TRAFFIC. COST INCLUDED WITH CONCRETE SEALER.



u	





TOTAL BILL OF MATERIALS

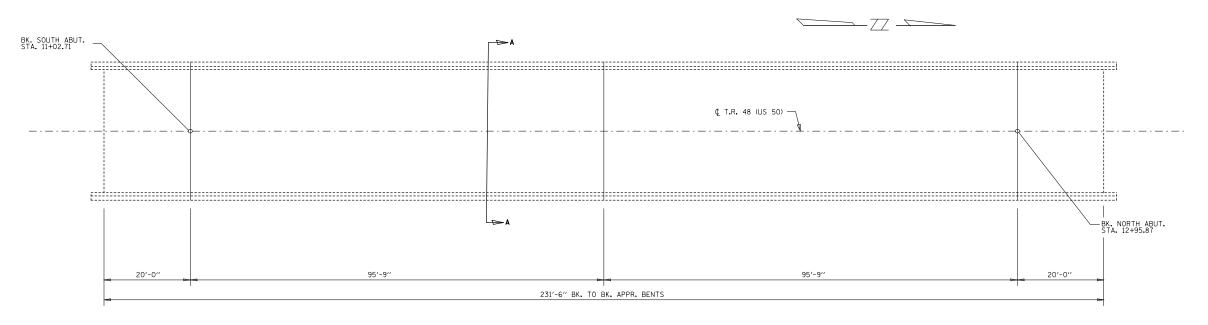
LOCATION SKETCH

# CROSS SECTION

FILE NAME =	USER NAME = gelinh	DESIGNED -	REVISED -			PLAN & SECTION VIEWS	F.A.P. RTE.	SECTION	COUNTY	TOTAL SHEET
c:\pw_work\pwidot\gelinh\d0288242\d876f	Ø-sht-gennote.dgn	DRAWN -	REVISED -	STATE OF ILLINOIS			VAR.	DIST 8 BRIDGE DECK 2012-3	CLINTON	30 10
	PLOT SCALE = 100.0000 '/ in.	CHECKED -	REVISED -	DEPARTMENT OF TRANSPORTATION	US RTE 50 OVER SUGAR CREEK - SN 014-0049			CONTRAC	CT NO. 76F50	
	PLOT DATE = 3/27/2012	DATE -	REVISED -		SCALE:	SHEET NO. OF SHEETS STA. TO STA.	FED. R	OAD DIST. NO.   ILLINOIS FED. AI	D PROJECT	

A CONCRETE SEALER SHALL BE APPLIED TO THE SURFACE OF THE DECK, PARAPETS, AND APPROACH PAVEMENTS. SEE SPECIAL PROVISIONS FOR DECK CONCRETE SEALER.

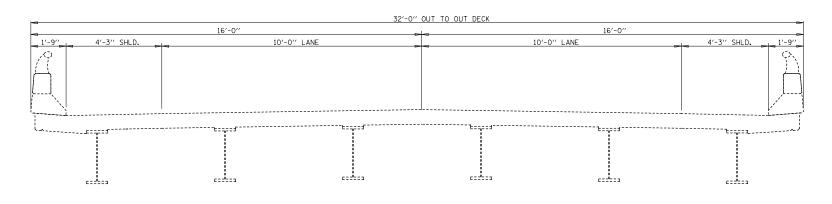
EXISTING PAVEMENT MARKINGS SHALL BE TEMPORARILY COVERED PRIOR TO APPLICATION OF THE DECK SURFACE TREATMENT, TO PREVENT THE MATERIAL FROM BEING APPLIED OVER THE MARKINGS. THE TEMPORARY COVERING SHALL BE REMOVED AFTER THE APPLICATION OF THE DECK SURFACE TREATMENT AND PRIOR TO OPENING TO TRAFFIC. COST INCLUDED WITH CONCRETE SEALER.



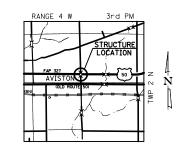
PARTIAL PLAN

#### TOTAL BILL OF MATERIALS

ITEM	UNIT	TOTAL
CONCRETE SEALER	SQ. FT.	7600



CROSS SECTION

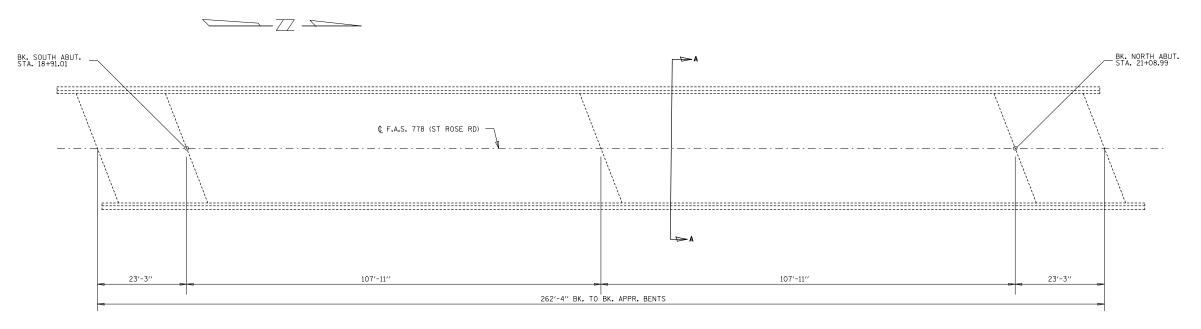


LOCATION SKETCH

FILE NAME =	USER NAME = gelinh	DESIGNED -	REVISED -			PLAN & SECTION VIEWS	F.A.P. SECTION	COUNTY TOTAL SHEET
c:\pw_work\pwidot\gelinh\d0288242\d876f	0-sht-gennote.dgn	DRAWN -	REVISED -	STATE OF ILLINOIS		SCHUMACHER RD (TR 48) OVER US 50 - SN 014-0050	VAR. DIST 8 BRIDGE DECK 2012-	-3 CLINTON 30 11
	PLOT SCALE = 100.0000 '/ in.	CHECKED -	REVISED -	DEPARTMENT OF TRANSPORTATION	3	30HOWACHEN ND (IN 40) OVEN US SU - SN 014-0050	<u>'</u>	CONTRACT NO. 76F50
	PLOT DATE = 3/27/2012	DATE -	REVISED -		SCALE:	SHEET NO. OF SHEETS STA. TO STA.	FED. ROAD DIST. NO. ILLINOIS FED.	

A CONCRETE SEALER SHALL BE APPLIED TO THE SURFACE OF THE DECK, PARAPETS, AND APPROACH PAVEMENTS. SEE SPECIAL PROVISIONS FOR DECK CONCRETE SEALER.

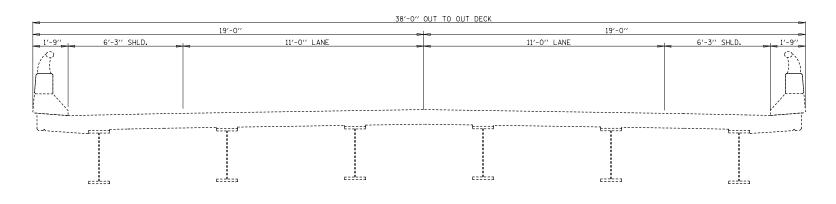
EXISTING PAVEMENT MARKINGS SHALL BE TEMPORARILY COVERED PRIOR TO APPLICATION OF THE DECK SURFACE TREATMENT, TO PREVENT THE MATERIAL FROM BEING APPLIED OVER THE MARKINGS. THE TEMPORARY COVERING SHALL BE REMOVED AFTER THE APPLICATION OF THE DECK SURFACE TREATMENT AND PRIOR TO OPENING TO TRAFFIC. COST INCLUDED WITH CONCRETE SEALER.



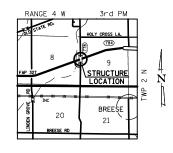
# PARTIAL PLAN

#### TOTAL BILL OF MATERIALS

ITEM	UNIT	TOTAL
CONCRETE SEALER	SQ. FT.	10170



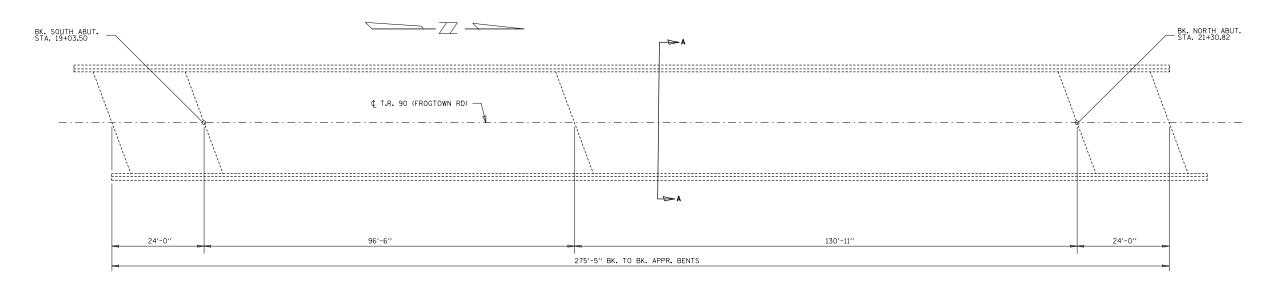
CROSS SECTION



FILE NAME =	USER NAME = gelinh	DESIGNED -	REVISED -			DI	IANI 8.	SECTIO	N VIE	ws		F.A.P.		SECTION		COUNTY	TOTAL	SHEET NO.
c:\pw_work\pwidot\gelinh\dØ288242\d876f	0-sht-gennote.dgn	DRAWN -	REVISED -	STATE OF ILLINOIS	ет					) – SN 014–00	15/	VAR. DIST	T 8 BR	RIDGE DE	CK 2012-3	CLINTON	30	12
	PLOT SCALE = 100.00000 '/ in.	CHECKED -	REVISED -	DEPARTMENT OF TRANSPORTATION	31 1	וויייייייייייייייייייייייייייייייייייי	A3 //0	J) OVEN	03 30	) — 314 U1 <del>4</del> —U	JJ4					CONTRAC	T NO.	6F50
	PLOT DATE = 3/27/2012	DATE -	REVISED -		SCALE:	SHEET NO.	0F	SHEETS	STA.	TO :		FED. ROAD I	DIST. NO	. ILLIN	NOIS FED. AI	D PROJECT		

A CONCRETE SEALER SHALL BE APPLIED TO THE SURFACE OF THE DECK, PARAPETS, AND APPROACH PAVEMENTS. SEE SPECIAL PROVISIONS FOR DECK CONCRETE SEALER.

EXISTING PAVEMENT MARKINGS SHALL BE TEMPORARILY COVERED PRIOR TO APPLICATION OF THE DECK SURFACE TREATMENT, TO PREVENT THE MATERIAL FROM BEING APPLIED OVER THE MARKINGS. THE TEMPORARY COVERING SHALL BE REMOVED AFTER THE APPLICATION OF THE DECK SURFACE TREATMENT AND PRIOR TO OPENING TO TRAFFIC. COST INCLUDED WITH CONCRETE SEALER.



# PARTIAL PLAN

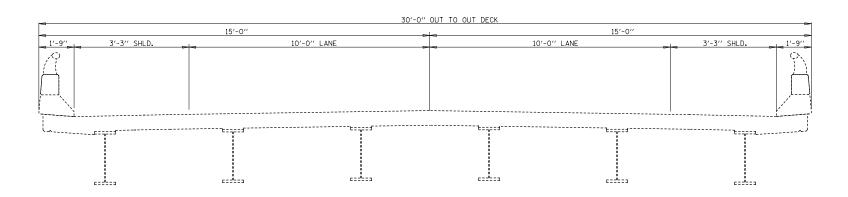
#### TOTAL BILL OF MATERIALS

ITEM	UNIT	TOTAL
CONCRETE SEALER	SQ. FT.	8479

RANGE 3 W 3rd PM

RANGE 4 W

LOCATION SKETCH



#### CROSS SECTION (A-A)

) -	REVISED -	
_	PEVISED -	

	PLAN & SECTION VIEWS	
FROGTOWN	RD (TR 90) OVER US 50 - SN 014-0055	

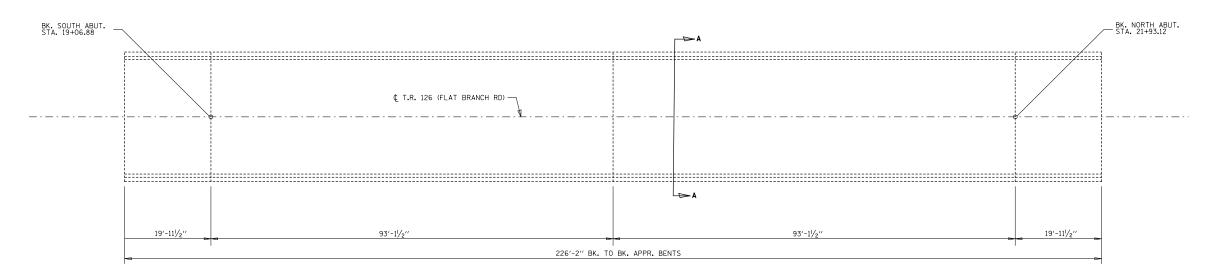
F.A.P. RTE.			SEC	TION				COUNTY	TOTAL SHEETS	SHEET NO.
VAR.	DIST	8	BRIDGE	DECK	20	12-	-3	CLINTON	30	13
							T	CONTRACT	NO. 7	6F50
EED D	OAD DE	~ =	NO	TI I THOTO	1 50	_	ATD	DBO IECT		

FILE NAME =	USER NAME = gelinh	DESIGNED -	REVISED -			PLAN & SECTION VIEWS	F.A.P.	SE	CTION	COUNTY	TOTAL	SHEET
c:\pw_work\pwidot\gelinh\d0288242\d876f	0-sht-gennote.dgn	DRAWN -	REVISED -	STATE OF ILLINOIS	EDUC	GTOWN RD (TR 90) OVER US 50 - SN 014-0055	VAR.	DIST 8 BRID	GE DECK 2012-3	CLINTON	30	13
	PLOT SCALE = 100.00000 '/ in.	CHECKED -	REVISED -	DEPARTMENT OF TRANSPORTATION	rnou			'		CONTRACT	NO. 7	6F50
	PLOT DATE = 3/27/2012	DATE -	REVISED -		SCALE:	SHEET NO. OF SHEETS STA. TO STA.	FED, F	ROAD DIST. NO.	ILLINOIS FED. A	PROJECT		

A CONCRETE SEALER SHALL BE APPLIED TO THE SURFACE OF THE DECK, PARAPETS, AND APPROACH PAVEMENTS. SEE SPECIAL PROVISIONS FOR DECK CONCRETE SEALER.

EXISTING PAVEMENT MARKINGS SHALL BE TEMPORARILY COVERED PRIOR TO APPLICATION OF THE DECK SURFACE TREATMENT, TO PREVENT THE MATERIAL FROM BEING APPLIED OVER THE MARKINGS. THE TEMPORARY COVERING SHALL BE REMOVED AFTER THE APPLICATION OF THE DECK SURFACE TREATMENT AND PRIOR TO OPENING TO TRAFFIC. COST INCLUDED WITH CONCRETE SEALER.

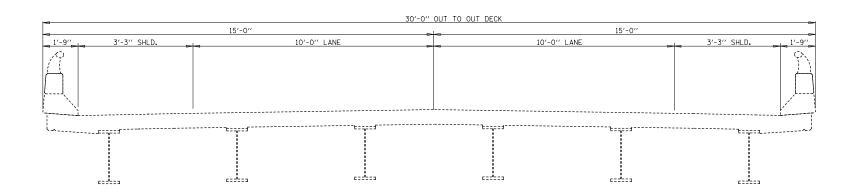




# PARTIAL PLAN

#### TOTAL BILL OF MATERIALS

ITEM	UNIT	TOTAL
CONCRETE SEALER	SQ. FT.	6960



# CROSS SECTION

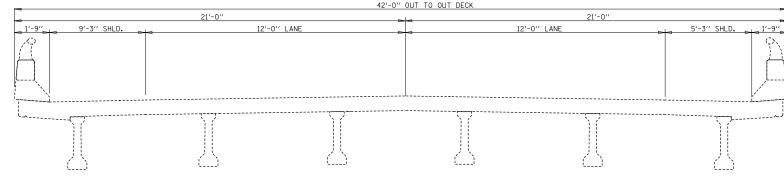
(	A-	A)	

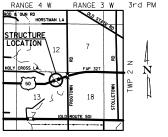
RANGE		3rd F	М	1
COUNTY	FARM RD		Ļ.,	ļ
FLAT BRANCH RD	11	12 CARLYLE		z
STATE 14	STI	FAP 327	27) [	TWP 2
# # #	# #		E	

LOCATION SKETCH

FILE NAME =	USER NAME = gelinh	DESIGNED -	REVISED -	PLAN & SECTION VIEWS F.A.P.					DIAM & SECTION VIEWS				COUNTY	TOTAL SHEET
c:\pw_work\pwidot\gelinh\d0288242\d876f\$0-sht-gennote.dgn		gennote.dgn DRAWN - REVISED -		STATE OF ILLINOIS	FLAT BRANCH RD (TR 126) OVER US 50 - SN 014-0056							ST 8 BRIDGE DECK 2012-	3 CLINTON	30 14
	PLOT SCALE = 100.0000 '/ in.	CHECKED -	REVISED -	DEPARTMENT OF TRANSPORTATION	TLAT DRANGE ND (IN 120) OVER US 30 - 3N 014-0030						CONTRAC	T NO. 76F50		
	PLOT DATE = 3/27/2012	DATE -	REVISED -		SCALE:	SCALE: SHEET NO. OF SHEETS				TO STA.	FED. ROA	D DIST. NO. ILLINOIS FED. A	AID PROJECT	

# GENERAL NOTES A CONCRETE SEALER SHALL BE APPLIED TO THE SURFACE OF THE DECK, PARAPETS, AND APPROACH PAVEMENTS. SEE SPECIAL PROVISIONS FOR DECK CONCRETE SEALER. EXISTING PAVEMENT MARKINGS SHALL BE TEMPORARILY COVERED PRIOR TO APPLICATION OF THE DECK SURFACE TREATMENT, TO PREVENT THE MATERIAL FROM BEING APPLIED OVER THE MARKINGS. THE TEMPORARY COVERING SHALL BE REMOVED AFTER THE APPLICATION OF THE DECK SURFACE TREATMENT AND PRIOR TO OPENING TO BK, WEST ABUT. STA. 3200+08.79 TRAFFIC. COST INCLUDED WITH CONCRETE SEALER. 59′-7′′ 59'-1" 59'-7" 58'-3" 59'-1" 59'-1" 59'-1" 59'-7" 59'-1" 59'-1" 1189'-4" BACK TO BACK ABUTS. BK, EAST ABUT. STA, 3211+92,56 $\lambda''$ 59'-1'' 59'-7" 59'-1'' 59'-1" 59'-7" 59'-1" 59'-1" 59'-1'' 58'-3'' 1189'-4" BACK TO BACK ABUTS. TOTAL BILL OF MATERIALS <u>PARTIAL PLAN</u> 42'-0" OUT TO OUT DECK 21'-0'' 21'-0'' 9'-3" SHLD. 12'-0" LANE 12'-0" LANE 5'-3" SHLD.





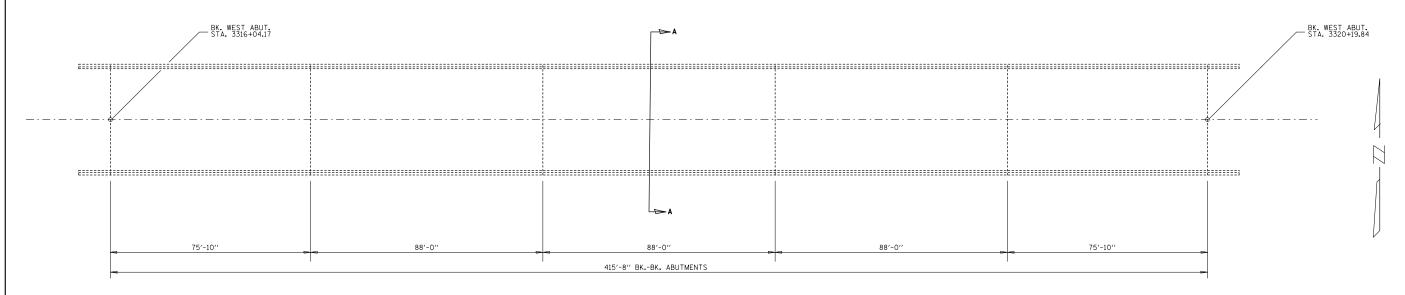
LOCATION SKETCH

# CROSS SECTION

F	LE NAME =	USER NAME = gelinh	DESIGNED -	REVISED -			PLAN & SECTION VIEWS	F.A.P. SECTION	COUNTY TOTAL SHEET
c	\pw_work\pwidot\gelinh\dØ288242\d876f	0-sht-gennote.dgn	DRAWN -	REVISED -	STATE OF ILLINOIS		US RTE 50 OVER SHOAL CREEK - SN 014-0058	VAR. DIST 8 BRIDGE DECK 2012-	3 CLINTON 30 15
		PLOT SCALE = 100.00000 '/ in.	CHECKED -	REVISED -	DEPARTMENT OF TRANSPORTATION		OS TIL JO OVER SHOAL CHEEK - SIV 014-0030		CONTRACT NO. 76F50
		PLOT DATE = 3/27/2012	DATE -	REVISED -		SCALE:	SHEET NO. OF SHEETS STA. TO STA.	FED. ROAD DIST. NO. ILLINOIS FED. A	AID PROJECT

A CONCRETE SEALER SHALL BE APPLIED TO THE SURFACE OF THE DECK, PARAPETS, AND APPROACH PAVEMENTS, SEE SPECIAL PROVISIONS FOR DECK CONCRETE SEALER.

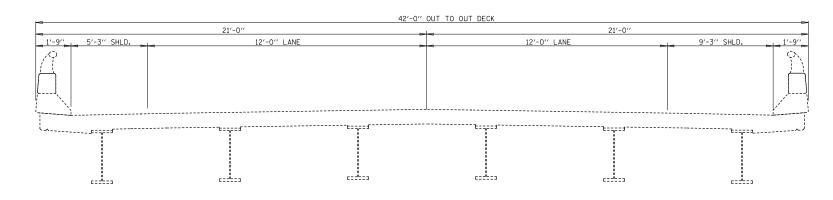
EXISTING PAVEMENT MARKINGS SHALL BE TEMPORARILY COVERED PRIOR TO APPLICATION OF THE DECK SURFACE TREATMENT, TO PREVENT THE MATERIAL FROM BEING APPLIED OVER THE MARKINGS. THE TEMPORARY COVERING SHALL BE REMOVED AFTER THE APPLICATION OF THE DECK SURFACE TREATMENT AND PRIOR TO OPENING TO TRAFFIC. COST INCLUDED WITH CONCRETE SEALER.



# PARTIAL PLAN

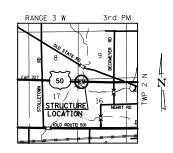
#### TOTAL BILL OF MATERIALS

ITEM	UNIT	TOTAL
CONCRETE SEALER	SQ. FT.	19824



# CROSS SECTION

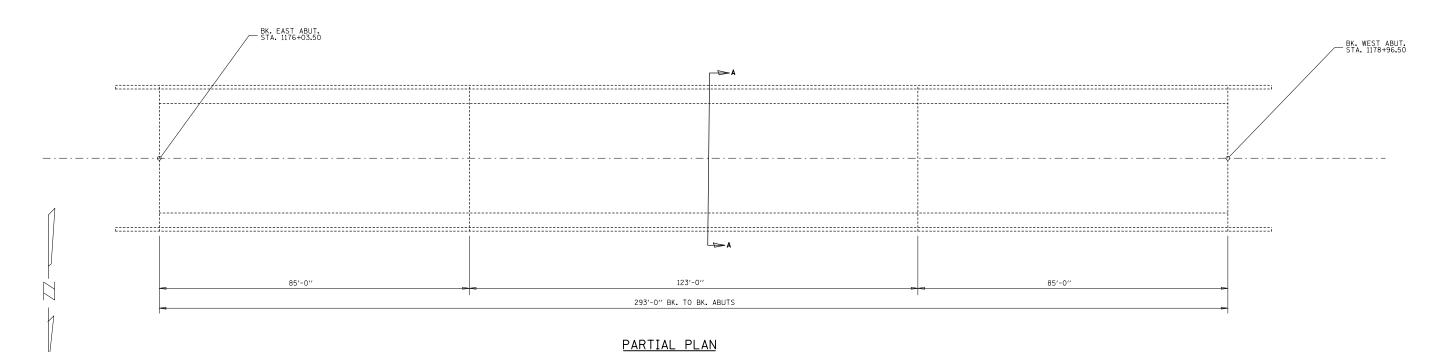
(A-A)



FILE NAME =	USER NAME = gelinh	DESIGNED -	REVISED -			PLAN & SECTION VIEWS	F.A.P. SECTION	COUNTY	TOTAL SHEET SHEETS NO.
c:\pw_work\pwidot\gelinh\d0288242\d876f\$0-sht-gennote.dgn		onnote.dgn DRAWN - REVISED -		STATE OF ILLINOIS		US 50 OVER BEAVER CREEK - SN 014-0060	VAR. DIST 8 BRIDGE DECK 2012-	3 CLINTON	30 16
	PLOT SCALE = 100.0000 '/ in.	CHECKED -	REVISED -	DEPARTMENT OF TRANSPORTATION		03 30 OVER BEAVER CHEEK - 3N 014-0000	•	CONTRACT	NO. 76F50
	PLOT DATE = 3/27/2012	DATE -	REVISED -		SCALE:	SHEET NO. OF SHEETS STA. TO STA.	FED. ROAD DIST. NO. ILLINOIS FED. A	ID PROJECT	

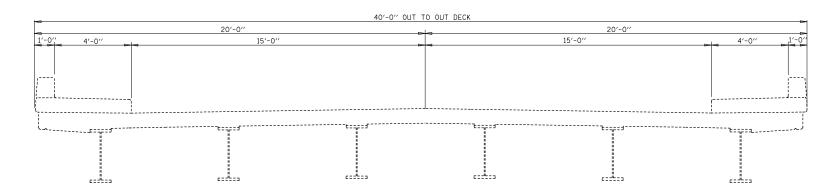
A CONCRETE SEALER SHALL BE APPLIED TO THE SURFACE OF THE DECK, PARAPETS, AND APPROACH PAVEMENTS. SEE SPECIAL PROVISIONS FOR DECK CONCRETE SEALER.

EXISTING PAVEMENT MARKINGS SHALL BE TEMPORARILY COVERED PRIOR TO APPLICATION OF THE DECK SURFACE TREATMENT, TO PREVENT THE MATERIAL FROM BEING APPLIED OVER THE MARKINGS. THE TEMPORARY COVERING SHALL BE REMOVED AFTER THE APPLICATION OF THE DECK SURFACE TREATMENT AND PRIOR TO OPENING TO TRAFFIC. COST INCLUDED WITH CONCRETE SEALER.



# TOTAL BILL OF MATERIALS

ITEM	UNIT	TOTAL
CONCRETE SEALER	SQ. FT.	11060

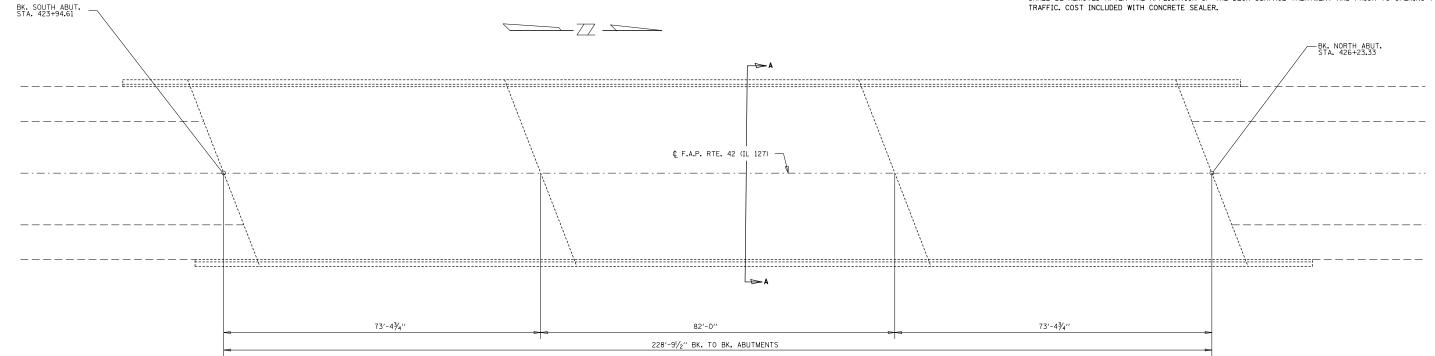


CROSS SECTION

FILE NAME =	USER NAME = gelinh	DESIGNED -	REVISED -			PLAN & SECTION VIEWS	F.A.P. SECTION	COUNTY	TOTAL S	HEET
c:\pw_work\pwidot\gelinh\d0288242\d8	76f5Ø-sht-gennote.dgn	DRAWN -	RAWN - I REVISED - I SIAIF IIF II I INCIIS	US 50 OVER KASKASKIA RIVER – SN 014-0061	VAR. DIST 8 BRIDGE DECK	2012-3 CLINTON	30	17		
	PLOT SCALE = 100.0000 '/ in.	CHECKED -	REVISED -	DEPARTMENT OF TRANSPORTATION	,	02 20 OVER KASKASKIA KIVEK - 2N 014-0001		CONTRAC	T NO. 76	F50
	PLOT DATE = 3/27/2012	DATE -	REVISED -		SCALE:	SHEET NO. OF SHEETS STA. TO STA.	FED. ROAD DIST. NO. ILLINOIS	S FED. AID PROJECT		

A CONCRETE SEALER SHALL BE APPLIED TO THE SURFACE OF THE DECK, PARAPETS, AND APPROACH PAVEMENTS. SEE SPECIAL PROVISIONS FOR DECK CONCRETE SEALER.

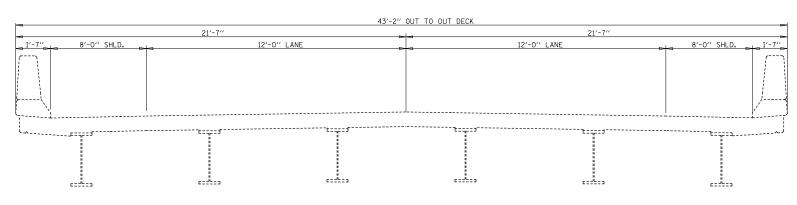
EXISTING PAVEMENT MARKINGS SHALL BE TEMPORARILY COVERED PRIOR TO APPLICATION OF THE DECK SURFACE TREATMENT, TO PREVENT THE MATERIAL FROM BEING APPLIED OVER THE MARKINGS. THE TEMPORARY COVERING SHALL BE REMOVED AFTER THE APPLICATION OF THE DECK SURFACE TREATMENT AND PRIOR TO OPENING TO TRAFFIC. COST INCLUDED WITH CONCRETE SEALER.



# <u>PARTIAL PLAN</u>

# TOTAL BILL OF MATERIALS

ITEM	UNIT	TOTAL
CONCRETE SEALER	SQ. FT.	11097

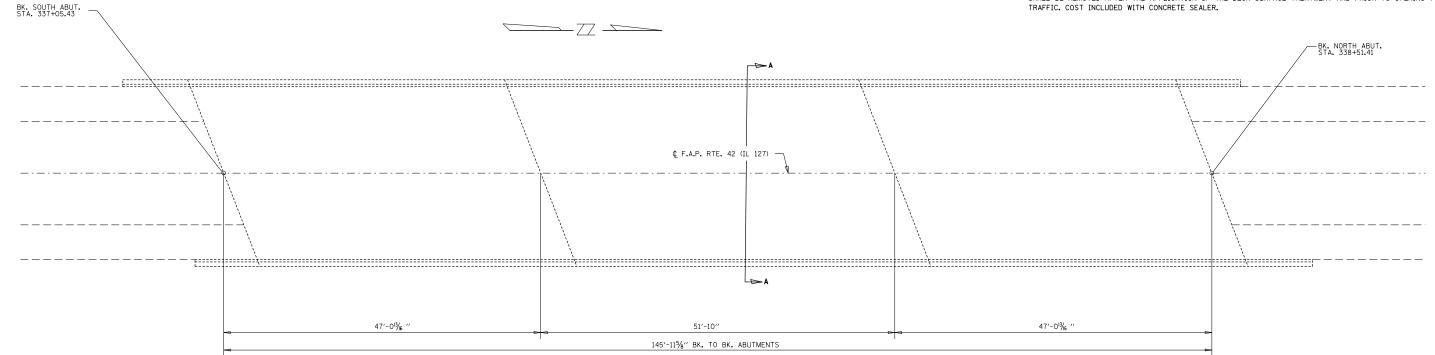


CROSS SECTION

FILE NAME =	USER NAME = gelinh	DESIGNED -	REVISED -			PLAN & SECTION VIEWS	F.A.P. SECTION	COUNTY TOTAL S	HEET
c:\pw_work\pwidot\gelinh\d0288242\d876	50-sht-gennote.dgn	DRAWN -	REVISED -	STATE OF ILLINOIS	II DTE		VAR. DIST 8 BRIDGE DECK 2012-3	3 CLINTON 30	18
	PLOT SCALE = 100.00000 '/ in.	CHECKED -	REVISED -	DEPARTMENT OF TRANSPORTATION	IL KIE	127 OVER FLAT BRANCH CREEK - SN 014-0063	THE PLOT O BRIDGE BEON ESTE	CONTRACT NO. 76	F50
	PLOT DATE = 3/27/2012	DATE -	REVISED -		SCALE:	SHEET NO. OF SHEETS STA. TO STA.	FED ROAD DIST NO TILINOIS FED A		

A CONCRETE SEALER SHALL BE APPLIED TO THE SURFACE OF THE DECK, PARAPETS, AND APPROACH PAVEMENTS. SEE SPECIAL PROVISIONS FOR DECK CONCRETE SEALER.

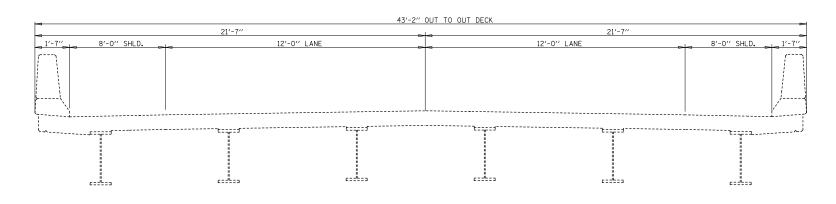
EXISTING PAVEMENT MARKINGS SHALL BE TEMPORARILY COVERED PRIOR TO APPLICATION OF THE DECK SURFACE TREATMENT, TO PREVENT THE MATERIAL FROM BEING APPLIED OVER THE MARKINGS. THE TEMPORARY COVERING SHALL BE REMOVED AFTER THE APPLICATION OF THE DECK SURFACE TREATMENT AND PRIOR TO OPENING TO TRAFFIC. COST INCLUDED WITH CONCRETE SEALER.

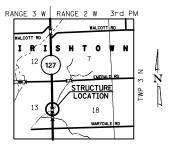


# <u>PARTIAL PLAN</u>

# TOTAL BILL OF MATERIALS

ITEM	UNIT	TOTAL
CONCRETE SEALER	SQ. FT.	7162





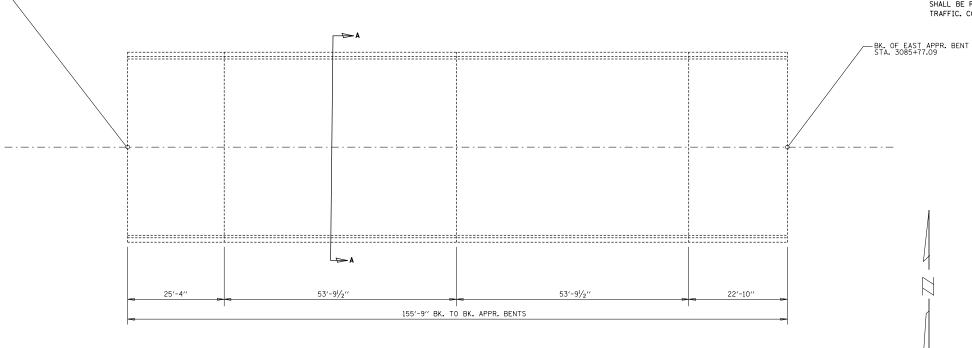
LOCATION SKETCH

# CROSS SECTION

FILE NAME =	USER NAME = gelinh	DESIGNED -	REVISED -			PLAN & SECTION VIEWS	F.A.P. SECTION	COUNTY TOT	AL SHEET
c:\pw_work\pwidot\gelinh\dØ288242\d876f	50-sht-gennote.dgn	DRAWN -	REVISED -	STATE OF ILLINOIS	li DT		VAR- DIST 8 BRIDGE DECK 2012-	3 CLINTON 30	19
	PLOT SCALE = 100.0000 '/ in.	CHECKED -	REVISED -	DEPARTMENT OF TRANSPORTATION	IL KIE	E 127 OVER FLAT BRANCH CREEK - SN 014-0064	With play a Billion Beat Book Early	CONTRACT NO.	. 76F50
	PLOT DATE = 3/27/2012	DATE -	REVISED -		SCALE:	SHEET NO. OF SHEETS STA. TO STA.	FED. ROAD DIST. NO. ILLINOIS FED. A	AID PROJECT	

A CONCRETE SEALER SHALL BE APPLIED TO THE SURFACE OF THE DECK, PARAPETS, AND APPROACH PAVEMENTS. SEE SPECIAL PROVISIONS FOR DECK CONCRETE SEALER.

EXISTING PAVEMENT MARKINGS SHALL BE TEMPORARILY COVERED PRIOR TO APPLICATION OF THE DECK SURFACE TREATMENT, TO PREVENT THE MATERIAL FROM BEING APPLIED OVER THE MARKINGS. THE TEMPORARY COVERING SHALL BE REMOVED AFTER THE APPLICATION OF THE DECK SURFACE TREATMENT AND PRIOR TO OPENING TO TRAFFIC. COST INCLUDED WITH CONCRETE SEALER.

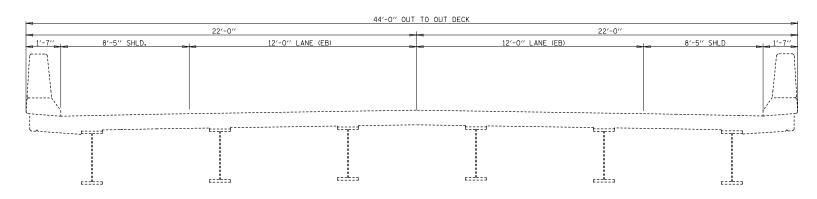


PARTIAL PLAN

BK. OF WEST APPR. BEN<u>T.</u> STA, 3084+21,34

# TOTAL BILL OF MATERIALS

ITEM	UNIT	TOTAL
CONCRETE SEALER	SQ. FT.	7531

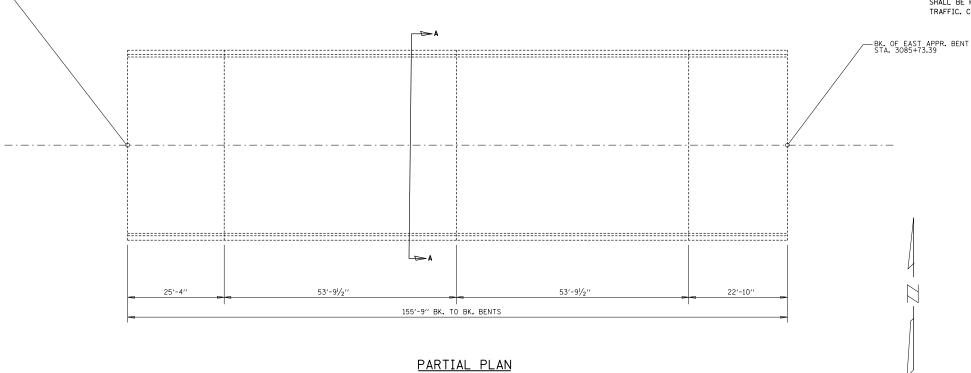


CROSS SECTION

FILE NAME =	USER NAME = gelinh	DESIGNED -	REVISED -			DIAN	.ι . Q G	SECTION	VIEWS	F.A.P.	SECTION	COUNTY	TOTAL SH	HEET NO
c:\pw_work\pwidot\gelinh\d0288242\d876f	90-sht-gennote.dgn	DRAWN -	REVISED -	STATE OF ILLINOIS	PLAN & SECTION VIEWS US 50 (EB) OVER N WALNUT ST (CH 11) – SN 014-0066				VAR. DI	ST 8 BRIDGE DECK 7	012-3 CLINTO	N 30	20	
	PLOT SCALE = 100.0000 '/ in.	CHECKED -	REVISED -	DEPARTMENT OF TRANSPORTATION							CONTR	ACT NO. 76F	50	
	PLOT DATE = 3/27/2012	DATE -	REVISED -		SCALE:	SHEET NO. OF	)F	SHEETS S	TA. TO STA.	FED. ROA'	D DIST. NO. ILLINOIS F	ED. AID PROJECT		

A CONCRETE SEALER SHALL BE APPLIED TO THE SURFACE OF THE DECK, PARAPETS, AND APPROACH PAVEMENTS, SEE SPECIAL PROVISIONS FOR DECK CONCRETE SEALER.

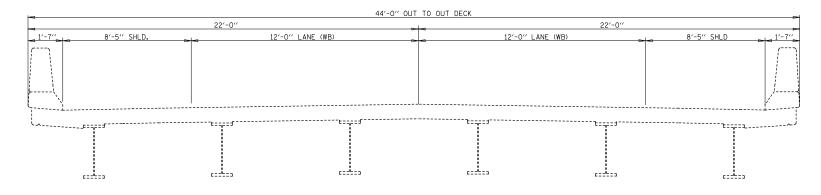
EXISTING PAVEMENT MARKINGS SHALL BE TEMPORARILY COVERED PRIOR TO APPLICATION OF THE DECK SURFACE TREATMENT, TO PREVENT THE MATERIAL FROM BEING APPLIED OVER THE MARKINGS. THE TEMPORARY COVERING SHALL BE REMOVED AFTER THE APPLICATION OF THE DECK SURFACE TREATMENT AND PRIOR TO OPENING TO TRAFFIC. COST INCLUDED WITH CONCRETE SEALER.



#### TOTAL BILL OF MATERIALS

ITEM	UNIT	TOTAL
CONCRETE SEALER	SQ. FT.	7531

LOCATION SKETCH



# CROSS SECTION (A-A)

USER NAME = gelinh DESIGNED -REVISED c:\pw_work\pwidot\gelinh\dØ288242\d876f\$Ø-sht-gennote.dgn DRAWN REVISED PLOT SCALE = 100.0000 '/ in. CHECKED REVISED PLOT DATE = 3/27/2012 DATE REVISED

BK. OF WEST APPR. BENT STA, 3084+17.64

FILE NAME =

# STATE OF ILLINOIS **DEPARTMENT OF TRANSPORTATION**

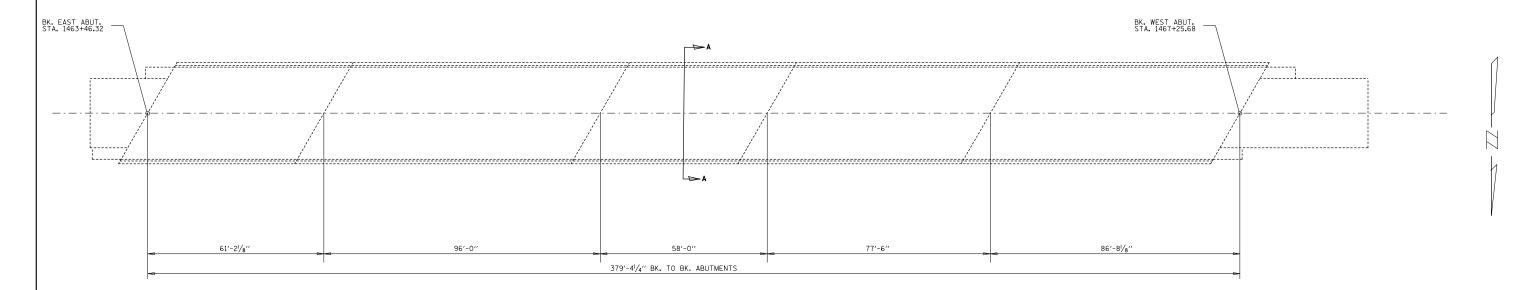
60 (WB) N	WALN	SECTION		S SN 014-0067
SHEET NO.	0F	SHEETS	STA.	TO STA.

SCALE:

F.A.P. RTE.			SEC.	TION			COUNTY	TOTAL SHEETS	SHEET NO.
VAR.	DIST	8	BRIDGE	DECK	201	2-3	CLINTON	30	21
							CONTRACT	NO. 7	6F50
EED D	OAD DI	ст	NO	TI I TNOT	EED	ATD	PPO IECT		

A CONCRETE SEALER SHALL BE APPLIED TO THE SURFACE OF THE DECK, PARAPETS, AND APPROACH PAVEMENTS. SEE SPECIAL PROVISIONS FOR DECK CONCRETE SEALER.

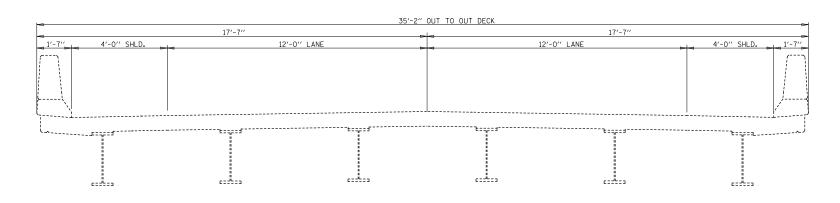
EXISTING PAVEMENT MARKINGS SHALL BE TEMPORARILY COVERED PRIOR TO APPLICATION OF THE DECK SURFACE TREATMENT, TO PREVENT THE MATERIAL FROM BEING APPLIED OVER THE MARKINGS. THE TEMPORARY COVERING SHALL BE REMOVED AFTER THE APPLICATION OF THE DECK SURFACE TREATMENT AND PRIOR TO OPENING TO TRAFFIC. COST INCLUDED WITH CONCRETE SEALER.



# PARTIAL PLAN

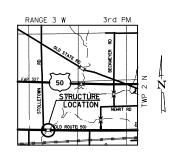
# TOTAL BILL OF MATERIALS

ITEM	UNIT	TOTAL
CONCRETE SEALER	SQ. FT.	16699



# CROSS SECTION

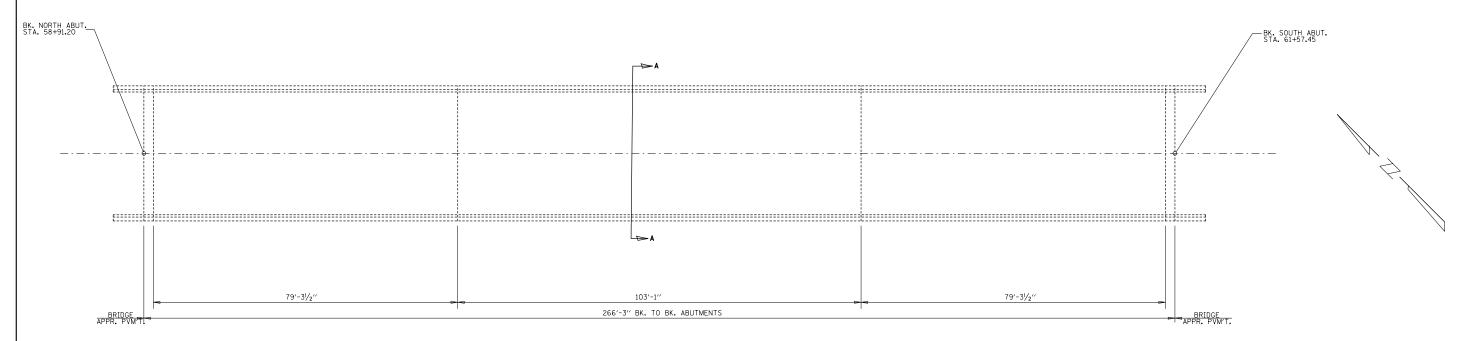
(A-A)



FILE NAME =	USER NAME = gelinh	DESIGNED -	REVISED -		PLAN & SECTION VIEWS		F.A.P. SECTION COUNTY THE	TOTAL SHEET
c:\pw_work\pwidot\gelinh\dØ288242\d876f	90-sht-gennote.dgn	DRAWN -	REVISED -	STATE OF ILLINOIS  OLD US 50 OVER BEAVER CREEK - SN 014-0069			VAR. DIST 8 BRIDGE DECK 2012-3 CLINTON	30 22
	PLOT SCALE = 100.0000 '/ in.	CHECKED -	REVISED -	DEPARTMENT OF TRANSPORTATION		OLD US SU OVER BEAVER GREEK - SIN 014-0009	CONTRACT N	NO. 76F50
	PLOT DATE = 3/27/2012	DATE -	REVISED -		SCALE:	SHEET NO. OF SHEETS STA. TO STA.	FED. ROAD DIST. NO. ILLINOIS FED. AID PROJECT	

A CONCRETE SEALER SHALL BE APPLIED TO THE SURFACE OF THE DECK, PARAPETS, AND APPROACH PAVEMENTS. SEE SPECIAL PROVISIONS FOR DECK CONCRETE SEALER.

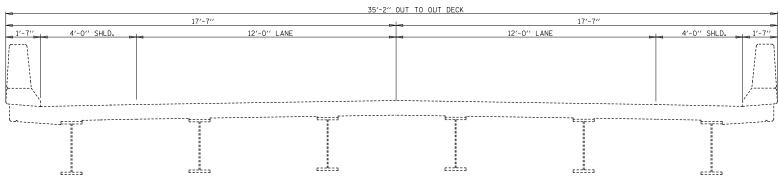
EXISTING PAVEMENT MARKINGS SHALL BE TEMPORARILY COVERED PRIOR TO APPLICATION OF THE DECK SURFACE TREATMENT, TO PREVENT THE MATERIAL FROM BEING APPLIED OVER THE MARKINGS. THE TEMPORARY COVERING SHALL BE REMOVED AFTER THE APPLICATION OF THE DECK SURFACE TREATMENT AND PRIOR TO OPENING TO TRAFFIC. COST INCLUDED WITH CONCRETE SEALER.




# PARTIAL PLAN

#### TOTAL BILL OF MATERIALS

ITEM	UNIT	TOTAL
CONCRETE SEALER	SQ. FT.	10672



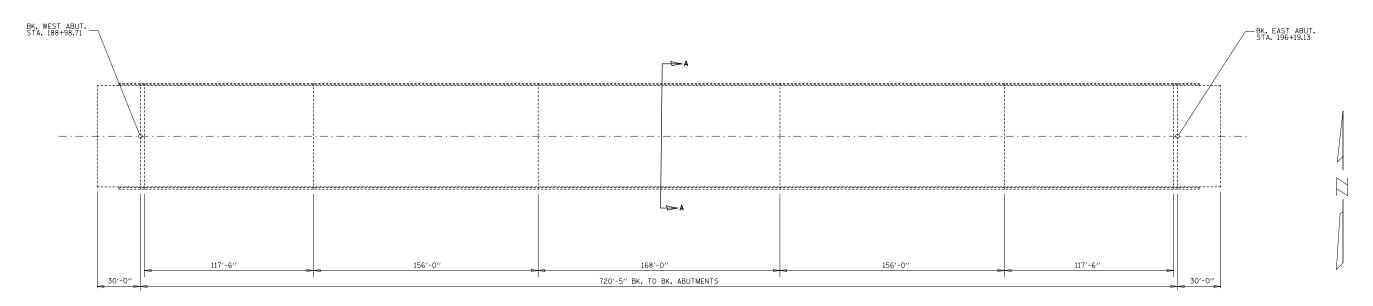


# CROSS SECTION

FILE NAME =	USER NAME = gelinh	DESIGNED -	REVISED -	27.77 27 11.11012		PLAN & SECTION VIEWS	F.A.P. SECTION	COUNTY TOTA	TAL SHEET ETS NO.
c:\pw_work\pwidot\gelinh\dØ288242\c	1876f\$0-sht-gennote.dgn	DRAWN -	REVISED -	STATE OF ILLINOIS		IL RTE 161 OVER SHOAL CREEK - SN 0140-0070	VAR. DIST 8 BRIDGE DECK 2012-3	CLINTON 30	,0 23
	PLOT SCALE = 100.0000 '/ in.	CHECKED -	REVISED -	DEPARTMENT OF TRANSPORTATION		TE TITE TOT OVER SHOAL CHEEK - SIV 0140-0070	<u>'</u>	CONTRACT NO.	0. 76F50
	PLOT DATE = 3/27/2012	DATE -	REVISED -		SCALE:	SHEET NO. OF SHEETS STA. TO STA.	FED. ROAD DIST. NO. ILLINOIS FED. A	ID PROJECT	

A CONCRETE SEALER SHALL BE APPLIED TO THE SURFACE OF THE DECK, PARAPETS, AND APPROACH PAVEMENTS. SEE SPECIAL PROVISIONS FOR DECK CONCRETE SEALER.

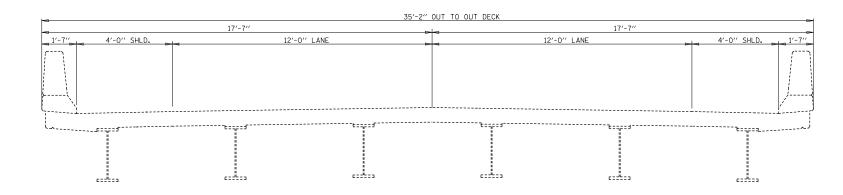
EXISTING PAVEMENT MARKINGS SHALL BE TEMPORARILY COVERED PRIOR TO APPLICATION OF THE DECK SURFACE TREATMENT, TO PREVENT THE MATERIAL FROM BEING APPLIED OVER THE MARKINGS. THE TEMPORARY COVERING SHALL BE REMOVED AFTER THE APPLICATION OF THE DECK SURFACE TREATMENT AND PRIOR TO OPENING TO TRAFFIC. COST INCLUDED WITH CONCRETE SEALER.

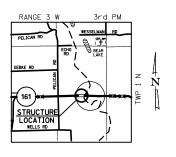


# PARTIAL PLAN

# TOTAL BILL OF MATERIALS

ITEM	UNIT	TOTAL
CONCRETE SEALER	SQ. FT.	30614





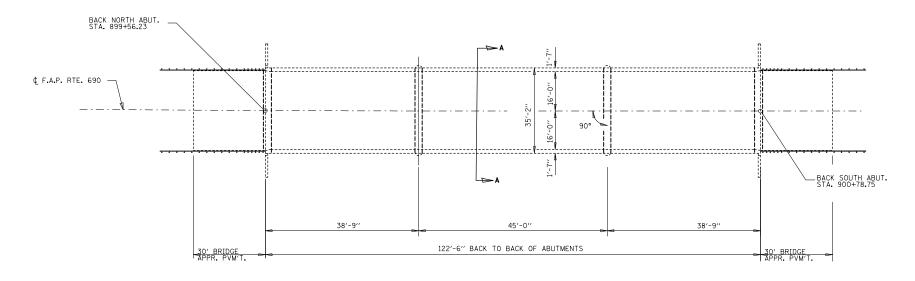
LOCATION SKETCH

# CROSS SECTION

FILE NAME =		USER NAME = gelinh	DESIGNED -	REVISED -		PLAN & SECTION VIEWS	F.A.P. SECTION	COUNTY SHEET
c:\pw_work\pw	widot\gelinh\dØ288242\d876f	0-sht-gennote.dgn	DRAWN -	REVISED -	STATE OF ILLINOIS	IL RTE 161 OVER KASKASKIA RIVER – SN 014–0071	VAR. DIST 8 BRIDGE DECK 2012-3	CLINTON 30 24
		PLOT SCALE = 100.0000 ' / in.	CHECKED -	REVISED -	DEPARTMENT OF TRANSPORTATION	IL RIE 101 UVER KASKASKIA RIVER - SN U14-00/1		CONTRACT NO. 76F50
		PLOT DATE = 3/27/2012	DATE -	REVISED -		SCALE: SHEET NO. OF SHEETS STA. TO STA.	FED. ROAD DIST. NO. ILLINOIS FED. AT	ID PROJECT

A CONCRETE SEALER SHALL BE APPLIED TO THE SURFACE OF THE DECK, PARAPETS, AND APPROACH PAVEMENTS. SEE SPECIAL PROVISIONS FOR DECK CONCRETE SEALER.

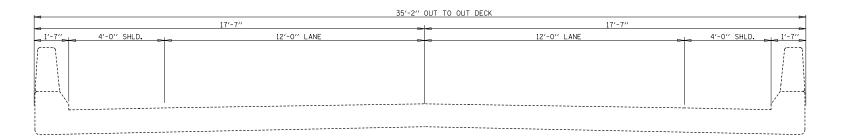
EXISTING PAVEMENT MARKINGS SHALL BE TEMPORARILY COVERED PRIOR TO APPLICATION OF THE DECK SURFACE TREATMENT, TO PREVENT THE MATERIAL FROM BEING APPLIED OVER THE MARKINGS. THE TEMPORARY COVERING SHALL BE REMOVED AFTER THE APPLICATION OF THE DECK SURFACE TREATMENT AND PRIOR TO OPENING TO TRAFFIC. COST INCLUDED WITH CONCRETE SEALER.



# <u>PARTIAL PLAN</u>

# TOTAL BILL OF MATERIALS

ITEM	UNIT	TOTAL
CONCRETE SEALER	SQ. FT.	6761



# CROSS SECTION

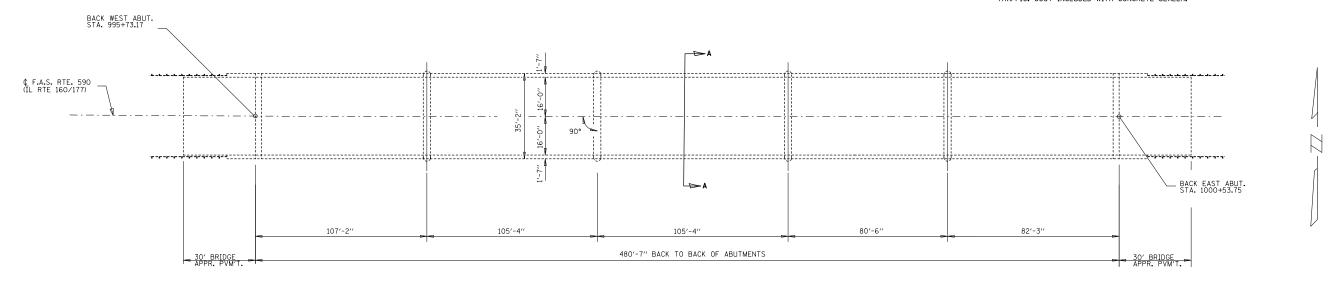


LOCATION SKETCH

FILE NAME =	USER NAME = gelinh	DESIGNED -	REVISED -			DI	LAN &	SECTIO	N VIEWS		F.A.P.	SECTION		COUNTY	TOTAL SH	<u>EET</u>
c:\pw_work\pwidot\gelinh\d0288242\d876	0-sht-gennote.dgn	DRAWN -	REVISED -	STATE OF ILLINOIS	II DTE					- SN 014-0072	VAR. DIS	8 BRIDGE DECK	2012-3	CLINTON	30	25
	PLOT SCALE = 100.00000 '/ in.	CHECKED -	REVISED -	DEPARTMENT OF TRANSPORTATION	IL NIE	1// UVEN	UUEEN3	LAKE	DNAINCH -	- 3N 014-0072				CONTRACT	NO. 76F	50
	PLOT DATE = 3/27/2012	DATE -	REVISED -		SCALE:	SHEET NO.	0F	SHEETS	STA.	TO STA.	FED. ROAD	DIST. NO. ILLINO	IS FED. AID			

A CONCRETE SEALER SHALL BE APPLIED TO THE SURFACE OF THE DECK, PARAPETS, AND APPROACH PAVEMENTS. SEE SPECIAL PROVISIONS FOR DECK CONCRETE SEALER.

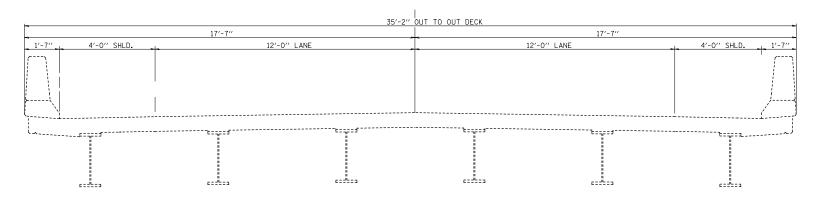
EXISTING PAVEMENT MARKINGS SHALL BE TEMPORARILY COVERED PRIOR TO APPLICATION OF THE DECK SURFACE TREATMENT, TO PREVENT THE MATERIAL FROM BEING APPLIED OVER THE MARKINGS. THE TEMPORARY COVERING SHALL BE REMOVED AFTER THE APPLICATION OF THE DECK SURFACE TREATMENT AND PRIOR TO OPENING TO TRAFFIC. COST INCLUDED WITH CONCRETE SEALER.



# PARTIAL PLAN

# TOTAL BILL OF MATERIALS

ITEM	UNIT	TOTAL
CONCRETE SEALER	SQ. FT.	21092



CROSS SECTION

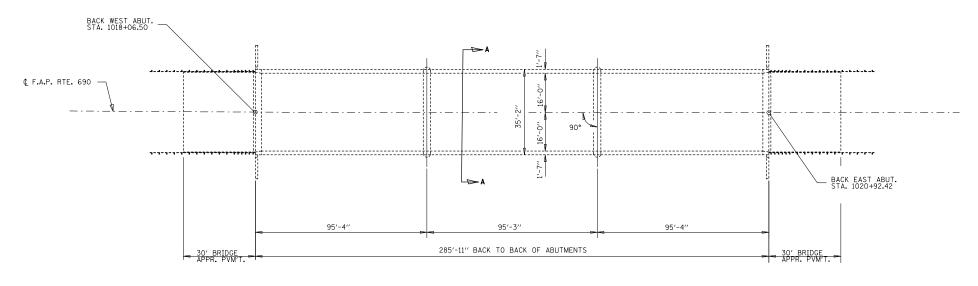
LOCATION SKETCH

STRUCTURE LOCATION

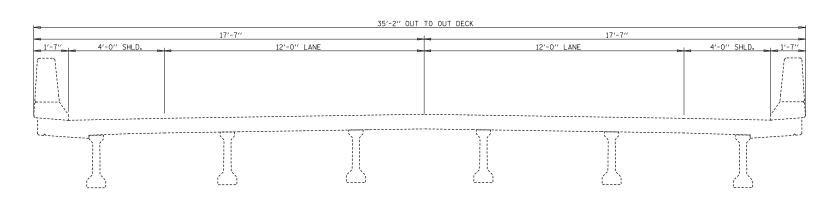
-	FILE NAME =	USER NAME = gelinh	DESIGNED -	REVISED -			PLAN & SECTION VIEWS	F.A.P. SECTION	COUNT	TY TOTAL SHEET SHEET NO.
	c:\pw_work\pwidot\gelinh\dØ288242\d876f	00-sht-gennote.dgn	DRAWN -	REVISED -	STATE OF ILLINOIS	II DTE	177/160 OVER QUEENS LAKE SLOUGH - SN 014-0073	VAR. DIST 8 BRIDGE DEC	K 2012-3 CLINTO	
		PLOT SCALE = 100.0000 '/ in.	CHECKED -	REVISED -	DEPARTMENT OF TRANSPORTATION	IL NIE	171/100 UVEN QUEENS LAKE SLUUGH - SN 014-00/3		CONTR	RACT NO. 76F50
		PLOT DATE = 3/27/2012	DATE -	REVISED -		SCALE:	SHEET NO. OF SHEETS STA. TO STA.	FED. ROAD DIST. NO. ILLIN	DIS FED. AID PROJECT	

A CONCRETE SEALER SHALL BE APPLIED TO THE SURFACE OF THE DECK, PARAPETS, AND APPROACH PAVEMENTS. SEE SPECIAL PROVISIONS FOR DECK CONCRETE SEALER.

EXISTING PAVEMENT MARKINGS SHALL BE TEMPORARILY COVERED PRIOR TO APPLICATION OF THE DECK SURFACE TREATMENT, TO PREVENT THE MATERIAL FROM BEING APPLIED OVER THE MARKINGS. THE TEMPORARY COVERING SHALL BE REMOVED AFTER THE APPLICATION OF THE DECK SURFACE TREATMENT AND PRIOR TO OPENING TO TRAFFIC. COST INCLUDED WITH CONCRETE SEALER.



PARTIAL PLAN



CROSS SECTION

(A-A)



# TOTAL BILL OF MATERIALS

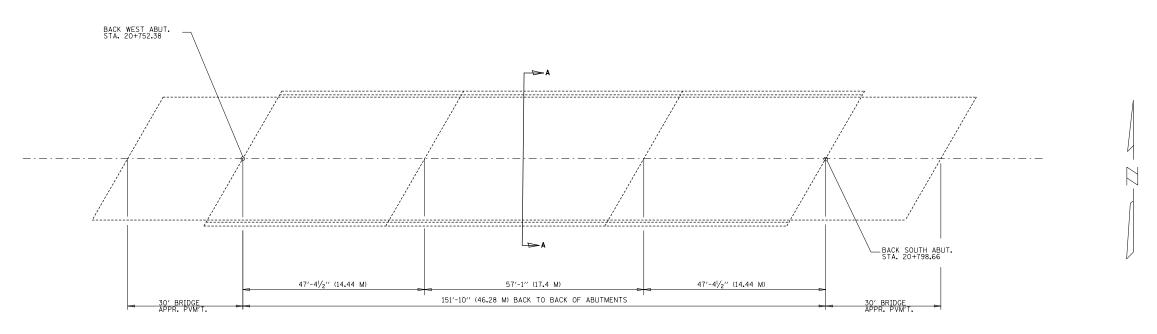
ITEM	UNIT	TOTAL
CONCRETE SEALER	SQ. FT.	13219



FILE NAME =	USER NAME = gelinh	DESIGNED -	REVISED -			DI A	۱NI 2. ۱	SECTION VIEWS		F.A.P	· SECTION	COUNTY	TOTAL S	HEET
c:\pw_work\pwidot\gelinh\d0288242\d876	f\$0-sht-gennote.dgn	DRAWN -	REVISED -	STATE OF ILLINOIS	U DTE 4					VAR.	DIST 8 BRIDGE DECK 2012-3	CLINTON	30	27
	PLOT SCALE = 100.0000 '/ in.	CHECKED -	REVISED -	DEPARTMENT OF TRANSPORTATION	IL KIE 1	///IbU UVER	KASKA	SKIA OVERFLOW	/ – SN 014-0074	77414	PIOT O BRIDGE BEOK EGIE S	CONTRAC	T NO. 76	=50
	PLOT DATE = 3/27/2012	DATE -	REVISED -		SCALE:	SHEET NO.	0F	SHEETS STA.	TO STA.	FED.	ROAD DIST. NO.   ILLINOIS FED. AI			

A CONCRETE SEALER SHALL BE APPLIED TO THE SURFACE OF THE DECK, PARAPETS, AND APPROACH PAVEMENTS. SEE SPECIAL PROVISIONS FOR DECK CONCRETE SEALER.

EXISTING PAVEMENT MARKINGS SHALL BE TEMPORARILY COVERED PRIOR TO APPLICATION OF THE DECK SURFACE TREATMENT, TO PREVENT THE MATERIAL FROM BEING APPLIED OVER THE MARKINGS. THE TEMPORARY COVERING SHALL BE REMOVED AFTER THE APPLICATION OF THE DECK SURFACE TREATMENT AND PRIOR TO OPENING TO TRAFFIC. COST INCLUDED WITH CONCRETE SEALER.



# <u>PARTIAL PLAN</u>

# 35'-2" OUT TO OUT DECK 17'-7" 1'-7" 4'-0" SHLD. 12'-0" LANE 12'-0" LANE 4'-0" SHLD. 1'-7"

....

.....

# CROSS SECTION

0::5::3

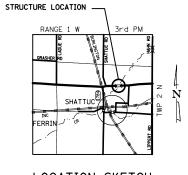
(A-A)

FILE NAME =	USER NAME = gelinh	DESIGNED -	REVISED -			PLAN & SECTION VIEWS	F.A.P. SECTION COUNTY TOTAL SHEET
c:\pw_work\pwidot\gelinh\d0288242\d876f	0-sht-gennote.dgn	DRAWN -	REVISED -	STATE OF ILLINOIS		US 50 OVER LOST CREEK - SN 014-0076	VAR. DIST 8 BRIDGE DECK 2012-3 CLINTON 30 28
	PLOT SCALE = 100.00000 '/ in.	CHECKED -	REVISED -	DEPARTMENT OF TRANSPORTATION		03 30 UVEN LUST CHEEK - 3N UT4-00/0	CONTRACT NO. 76F50
	PLOT DATE = 3/27/2012	DATE -	REVISED -		SCALE:	SHEET NO. OF SHEETS STA. TO STA.	FED. ROAD DIST. NO.   ILLINOIS   FED. AID PROJECT

c::!:::

# TOTAL BILL OF MATERIALS

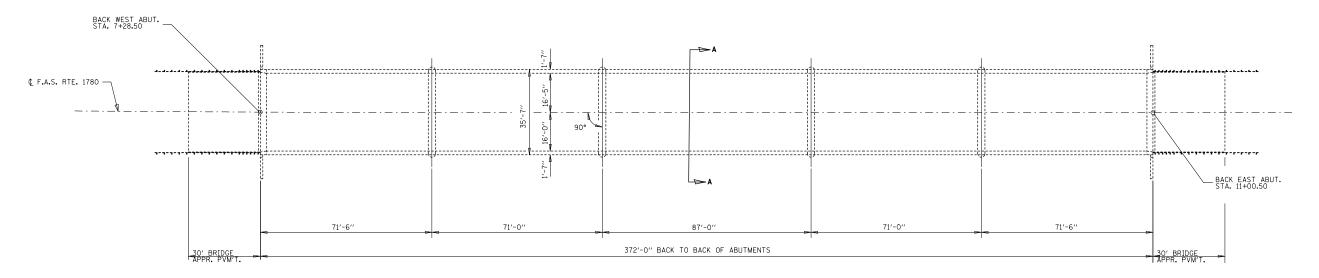
ITEM	UNIT	TOTAL
CONCRETE SEALER	SQ. FT.	7920



LOCATION SKETCH

A CONCRETE SEALER SHALL BE APPLIED TO THE SURFACE OF THE DECK, PARAPETS, AND APPROACH PAVEMENTS. SEE SPECIAL PROVISIONS FOR DECK CONCRETE SEALER.

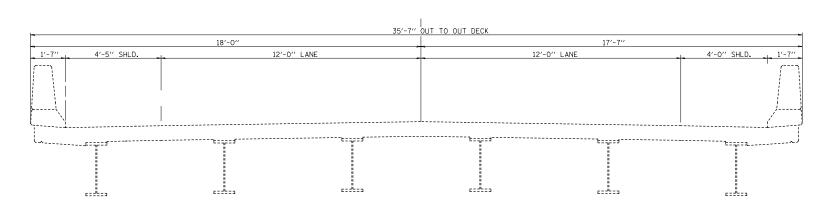
EXISTING PAVEMENT MARKINGS SHALL BE TEMPORARILY COVERED PRIOR TO APPLICATION OF THE DECK SURFACE TREATMENT, TO PREVENT THE MATERIAL FROM BEING APPLIED OVER THE MARKINGS. THE TEMPORARY COVERING SHALL BE REMOVED AFTER THE APPLICATION OF THE DECK SURFACE TREATMENT AND PRIOR TO OPENING TO TRAFFIC. COST INCLUDED WITH CONCRETE SEALER.



# <u>PARTIAL PLAN</u>

TOTAL BILL OF MATERIALS

ITEM	UNIT	TOTAL
CONCRETE SEALER	SQ. FT.	16993

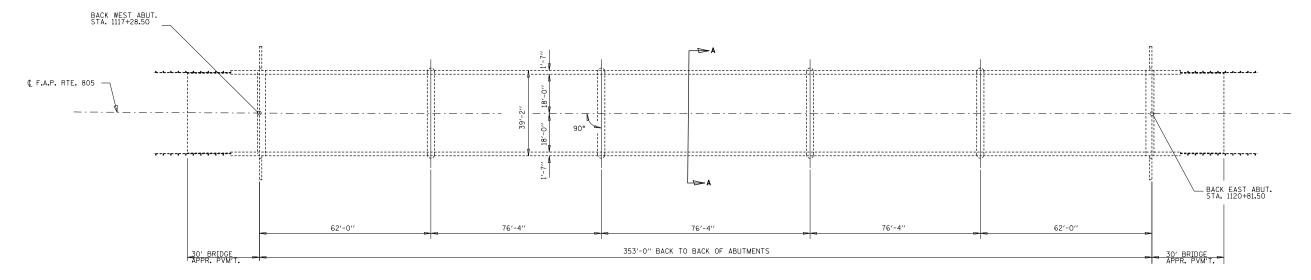


CROSS SECTION

FILE NAME =	USER NAME = gelinh	DESIGNED -	REVISED -			PLAN & SECTION VIEWS	F.A.P. SECTION	COUNTY TO	TOTAL SHEET
c:\pw_work\pwidot\gelinh\dØ288242\d876f	0-sht-gennote.dgn	DRAWN -	REVISED -	STATE OF ILLINOIS	OLD US 50 OVER SUGAR CREEK - SN 014-0077		VAR. DIST 8 BRIDGE DECK 2012-	-3 CLINTON	30 29
	PLOT SCALE = 100.0000 '/ in.	CHECKED -	REVISED -	DEPARTMENT OF TRANSPORTATION	UL	LD 03 30 OVER SOUAR CREEK - SIN 014-0077		CONTRACT N	NO. 76F50
	PLOT DATE = 3/27/2012	DATE -	REVISED -		SCALE:	SHEET NO. OF SHEETS STA. TO STA.	FED. ROAD DIST. NO.   ILLINOIS FED. /	AID PROJECT	

A CONCRETE SEALER SHALL BE APPLIED TO THE SURFACE OF THE DECK, PARAPETS, AND APPROACH PAVEMENTS. SEE SPECIAL PROVISIONS FOR DECK CONCRETE SEALER.

EXISTING PAVEMENT MARKINGS SHALL BE TEMPORARILY COVERED PRIOR TO APPLICATION OF THE DECK SURFACE TREATMENT, TO PREVENT THE MATERIAL FROM BEING APPLIED OVER THE MARKINGS. THE TEMPORARY COVERING SHALL BE REMOVED AFTER THE APPLICATION OF THE DECK SURFACE TREATMENT AND PRIOR TO OPENING TO TRAFFIC. COST INCLUDED WITH CONCRETE SEALER.

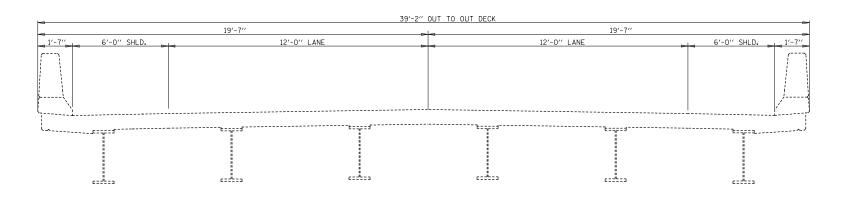


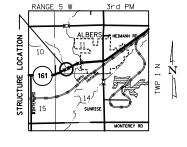
# PARTIAL PLAN



# TOTAL BILL OF MATERIALS

ITEM	UNIT	TOTAL
CONCRETE SEALER	SQ. FT.	17506





LOCATION SKETCH

# CROSS SECTION

FILE NAME =	USER NAME = gelinh	DESIGNED -	REVISED -		PLAN & SECTION VIEWS IL RTE 161 OVER SUGAR CREEK – SN 014–0078					F.A.P.	SECTION		COUNTY	TOTAL	SHEET NO.			
c:\pw_work\pwidot\gelinh\d0288242\d876f	90-sht-gennote.dgn	DRAWN -	REVISED -	STATE OF ILLINOIS									VAR. DIS	T 8 BRIDGE DECK	K 2012-3	CLINTON	30	30
	PLOT SCALE = 100.0000 '/ in.	CHECKED -	REVISED -	DEPARTMENT OF TRANSPORTATION									CONTRAC	T NO. 7	/6F50			
	PLOT DATE = 3/27/2012	DATE -	REVISED -		SCALE:	SHEET NO.	OF	SHEETS	STA.	TO STA.	FED. ROAD	DIST. NO. ILLINO	IS FED. AID	PROJECT				