

0

07-12-2019 LETTING ITEM 058

FOR INDEX OF SHEETS, SEE SHEET NO. 2

STATE OF ILLINOIS

DEPARTMENT OF TRANSPORTATION

SECTION (68,69,70)CJS-1 HUNGIS CONTRACT NO. 76M75

D-98-089-19

LOCATION OF SECTION INDICATED THUS: -

PROPOSED HIGHWAY PLANS

FAP 312 (IL ROUTE 3) SECTION (68, 69, 70)CJS-1 PROJECT NHPP-0PQD(341) **CRACK & JOINT SEAL MONROE COUNTY**

C-98-108-19

BEGIN PROJECT - 0.1 MI S. OF COUNTRY CLUB LN 0.0 M.S.
LAT: 38.3597
LONG: -90.1535

ENGINEERING SCALES, REDUCED SIZED PLANS WILL NOT CONFORM TO STANDARD SCALES. IN MAKING MEASUREMENTS ON REDUCED PLANS, THE ABOVE SCALES MAY BE USED.

JOINT UTILITY LOCATION INFORMATION FOR EXCAVATORS 1-800-892-0123

OR 811

0

PROJECT ENGINEER: TIM PADGETT (618) 346-3325 PROJECT MANAGER: DIANA MURRAY (618) 346-3207

CONTRACT NO. 76M75

END PROJECT - RANDOLPH COUNTY LINE 13.42 M.S. LAT: 38.2122

GROSS LENGTH = 70,857.6 FT. = 13.42 MILE NET LENGTH = 70,857.6 FT. = 13.42 MILE

STATE OF ILLINOIS

PRINTED BY THE AUTHORITY OF THE STATE OF ILLINOIS

INDEX OF SHEETS

- INDEX OF SHEETS, HIGHWAY STANDARDS, GENERAL NOTES, ADT & COMMITMENTS SUMMARY OF QUANTITIES
- LOCATION MAP
- TYPICAL SECTIONS 6
- SCHEDULE OF QUANTITIES CRACK AND JOINT SEALING DETAILS

STANDARDS

	STANDARD SYMBOLS, ABBREVIATIONS AND PATTERNS DECIMAL OF AN INCH AND OF A FOOT
	OFF-RD OPERATIONS, 2L, 2W, MORE THAN 15' (4.5m) AWAY
	OFF-RD OPERATIONS, 2L, 2W, 15' (4.5M) TO 24" (600MM) FROM PAVEMENT EDGE
	OFF-RD OPERATIONS, MULTILANE, 15' (4.5M) TO 24" (600MM) FROM PAVEMENT EDGE
701106-02	OFF-RD OPERATIONS, MULTILANE, MORE THÂN 15' (4.5M) AWAY
701201-05	LANE CLOSURE, 2L, 2W, DAY ONLY, FOR SPEEDS ≥ 45 MPH
701301-04	LANE CLOSURE, 2L, 2W SHORT TERM OPERATIONS
701306-04	LANE CLOSURE, 2L, 2W, SLOW MOVING OPERATIONS DAY ONLY, FOR SPEEDS > 45 MPH
701426-09	LANE CLOSURE, MULTILANE, INTERMITTENT OR MOVING OPER., FOR SPEEDS ≥ 45 MPH
701602-10	URBAN LANE CLOSURE, MULTILANE, 2W WITH BI-DIRECTION LEFT TURN LANE
701701-10	URBAN LANE CLOSURE, MULTILANE INTERSECTION
701901-08	TRAFFIC CONTROL DEVICES

GENERAL NOTES

1. ILLINOIS STATE LAW REQUIRES A 48-HOUR NOTICE TO BE GIVEN TO UTILITIES BEFORE DIGGING. FIELD MARKING OF FACILITIES MAY BE OBTAINED BY CONTACTING J.U.L.I.E. (1-800-892-0123 OR 811) OR FOR NON-MEMBERS THE UTILITY COMPANY DIRECTLY.

UTILITY INTERFERENCES ARE NOT ANTICIPATED ON THIS CONTRACT. IT SHALL BE THE CONTRACTOR'S RESPONSIBILITY TO COORDINATE HIS CONSTRUCTION ACTIVITIES WITH THE VARIOUS UTILITY OWNERS. ALL POTENTIAL CONFLICTS SHALL BE INVESTIGATED AND REMEDIAL ACTIVITIES. ACTION TAKEN PRIOR TO INTERRUPTION OF THE CONTRACTOR'S PROGRESS. NO ADDITIONAL COST SHALL BE ADDED TO THE CONTRACT RESULTING FROM UTILITY CONFLICTS.

- 2. THE CONTRACTOR AND THE ENGINEER SHALL BE AWARE THAT NO SURVEY WAS PERFORMED FOR THIS PROJECT. THE STATIONING WAS CREATED USING MICROFILM AND FIELD MEASUREMENTS. BOTH SHALL BE ASSUMED TO BE APPROXIMATE. THE CONTRACTOR SHALL VERIFY DIMENSIONS AND CONDITIONS IN THE FIELD PRIOR TO CONSTRUCTION AND ORDERING OF
- 3. ALL TURF AREAS DISTURBED BY THE CONTRACTOR SHALL BE SEEDED WITH THE APPROPRIATE EROSION CONTROL AS DIRECTED BY THE ENGINEER AT THE CONTRACTOR'S EXPENSE.
- 4. ANY RAISED REFLECTIVE PAVEMENT MARKERS ENCOUNTERED SHALL BE LEFT IN PLACE. ROUTING SHALL BE GAPPED WHERE RAISED REFLECTIVE PAVEMENT MARKERS ARE ENCOUNTERED SO AS TO LEAVE THEM FUNCTIONAL.
- 5. THE RESIDENT ENGINEER/TECHNICIAN SHALL DETERMINE THE EXACT LOCATION WHERE CRACKS ARE TO BE ROUTED AND FILLED.
- 6. ESTIMATED APPLICATION RATE IS 0.33 LB/FT.
- 7. CARE SHALL BE TAKEN TO AVOID ALL PAVEMENT MARKINGS. ANY PAVEMENT MARKINGS DISTURBED FOR ANY REASON BY THE CONTRACTOR SHALL BE REPAIRED BY THE CONTRACTOR AT HIS OWN EXPENSE.
- 8. ALL STRUCTURES ARE OMITTED FROM THIS CONTRACT.
- 9. NO OVERNIGHT LANE CLOSURES WILL BE ALLOWED ON THIS PROJECT.

TRAFFIC DATA

LOCATION	COUNTRY CLUB LN. TO N. MARKET ST.	N. MARKET ST. TO N. MOORE ST.
2019 ADT	19500 (ACTUAL)	15400 (ACTUAL)
2039 ADT	26300 (ESTIMATED)	20700 (ESTIMATED)
MU%	2.3	2.4
SU%	2.3	2.4

LOCATION	N. MOORE ST. TO IL 156	IL 156 TO S. LIBRARY ST.
2019 ADT	14000 (ACTUAL)	8950 (ACTUAL)
2039 ADT	18900 (ESTIMATED)	12100 (ESTIMATED)
MU%	2.5	3.1
SU%	2.9	4.5

LOCATION	S. LIBRARY ST. TO RANDOLPH COUNTY LINE
2019 ADT	10300 (ACTUAL)
2039 ADT	13900 (ESTIMATED)
MU%	4.4
SU%	5.3

SCALE:

COMMITMENTS NONE

Į	\$MODELNAME\$	PLOT DATE = 6/1/2019	DATE	REVISED	
		PLOT SCALE = 100.1778 ' / in.	CHECKED	REVISED	
	pw:\\planroom.dot.illinois.gov:PWIDOT\Docu	ments\IDOT Offices\District 8\Projects\D876M	7 5)RAMN sta\CADshee <u>ts\D876M75-sh</u> t-gennote	⊶R96VISED	
	FILE NAME =	USER NAME = murrayda	DESIGNED -	KEAIZED	

	INDEX O	SHEETS	S, HIGHW	AY STAN	DARDS	F.A.P. RTE.	SECTION	COUNTY	TOTAL SHEETS	SHEE'
GENERAL NOTES, ADT & COMMITMENTS			312	(68,69,70)CJS-1	MONROE	7	2			
	GENERAL	. INOTES,	אטו ע	OOMMINIT	TENTO			CONTRACT	NO. 7	6M75
	SHEET 1	OF 1	SHEETS	STA.	TO STA.		ILLINOIS FED. A	ID PROJECT		

80% FED 20% STATE

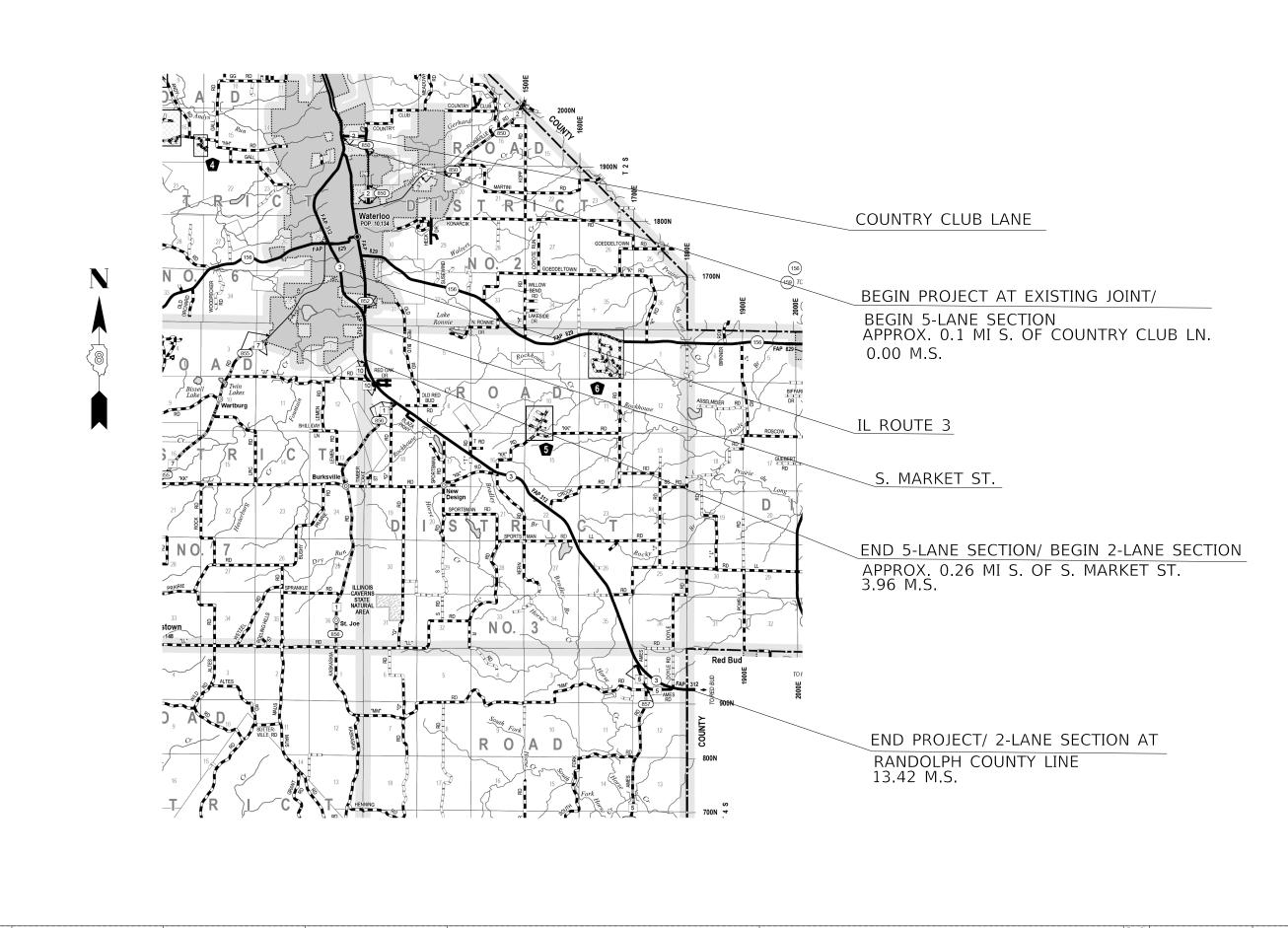
CONSTRUCTION CODE

				ROADWAY	ROADWAY
CODE			TOTAL	0005	0005
NO.	ITEM	UNIT	QUANTITY	URBAN	RURAL
45100100	CRACK ROUTING (PAVEMENT)	FOOT	276737	125453	151284
45100200	CRACK FILLING	POUND	91323	41399	49924
67100100	MOBILIZATION	L SUM	1	0.3	0.7
70100450	TRAFFIC CONTROL AND PROTECTION, STANDARD 701201	L SUM	1		1
70100460	TRAFFIC CONTROL AND PROTECTION, STANDARD 701306	L SUM	1		1
70102632	TRAFFIC CONTROL AND PROTECTION, STANDARD 701602	L SUM	1	1	
70102635	TRAFFIC CONTROL AND PROTECTION, STANDARD 701701	L SUM	1	1	
70200100	NIGHTTIME WORK ZONE LIGHTING	L SUM	1	1	

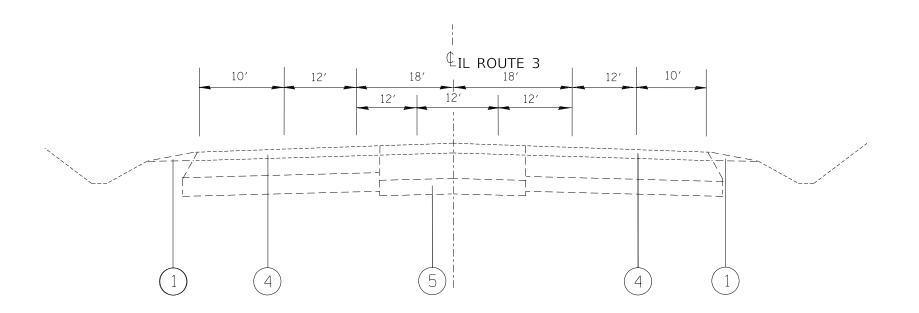
١	FILE NAME =	USER NAME = murrayda	DESIGNED	REVISED	
1	pw:\\planroom.dot.illinois.gov:PWIDOT\Docum	ments\IDOT Offices\District 8\Projects\D876M	7 DRAWN ta\CADshee <u>ts\D876M75-sh</u> t-S00.dgn	REVISED	
		PLOT SCALE = 100.0000 '/ in.	CHECKED	REVISED	
	\$MODELNAME\$	PLOT DATE = 6/3/2019	DATE	REVISED	

SCALE:

	F.A.P. RTE.	SECTION	COUNTY	TOTAL SHEETS	SHEET NO.
SUMMARY OF QUANTITIES	312	(68,69,70)CJS-1	MONROE	7	3
			CONTRACT	NO. 7	76M76
SHEET 1 OF 1 SHEETS STA. TO STA.		TILINOTE EED A	ID DDO IECT		

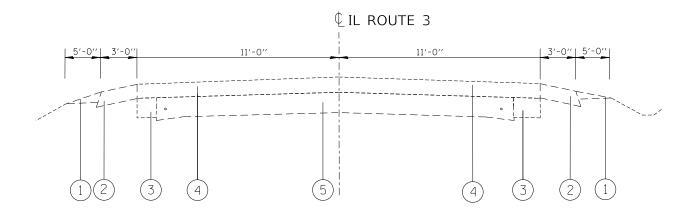


FILE NAME = USER NAME = murrayda DESIGNED	REVISED						F.A.P.	SECTION	COUNTY	SHEETS	SHEET I
pw:\\planroom.dot.illinois.gov:PWIDOT\Documents\IDOT Offices\District 8\Projects\D876M/DRAWData\CABshee <u>ts\D</u> 876M/5-sht-plan.c	gh REVISED	STATE OF ILLINOIS		LOCATION N	/IAP		312	(68,69,70)CJS-1	MONROE	7	4
PLOT SCALE = 100.0000 '/ 10. CHECKED	REVISED	DEPARTMENT OF TRANSPORTATION							CONTRACT	Г NO. 7	76M75
PLOT DATE = 6/1/2019 DATE	REVISED		SCALE: NONE	SHEET NO. 1 OF 1 SHEETS	STA.	TO STA	FED. ROA	AD DIST. NO ILLINOIS FED. AT	D PROJECT		



EXISTING TYPICAL SECTION

(5-LANE SECTION) 0.00 M.S. TO 3.96 M.S.



LEGEND

- 1 EXISTING AGGREGATE WEDGE SHOULDERS, TYPE B
- (2) EXISTING HMA SHOULDERS, 6"
- (3) EXISTING P.C.C WIDENING, 8"
- (4) EXISTING BITUMINOUS RESURFACING, 6"
- (5) EXISTING P.C.C. PAVEMENT, 9"-6"-9"

EXISTING TYPICAL SECTION

(2-LANE SECTION) 3.96 M.S. TO 13.42 M.S.

FILE NAME =	USER NAME = murrayda	DESIGNED	REVISED		TVDIO 11 OFOTIONO	F.A.P. SECTION	COUNTY TOTAL SHEET SHEETS NO.
pw://planroom.dot.illinois.gov:PWIDOT/Docu			dgREVISED -	STATE OF ILLINOIS	TYPICAL SECTIONS	312 (68,69,70)CJS-1	MONROE 7 5
	PLOT SCALE = 100.0000 '/ in.	CHECKED -	REVISED	DEPARTMENT OF TRANSPORTATION			CONTRACT NO. 76M75
\$MODELNAME\$	PLOT DATE = 6/1/2019	DATE	REVISED		SCALE: SHEET 1	ILLINOIS F	ED. AID PROJECT

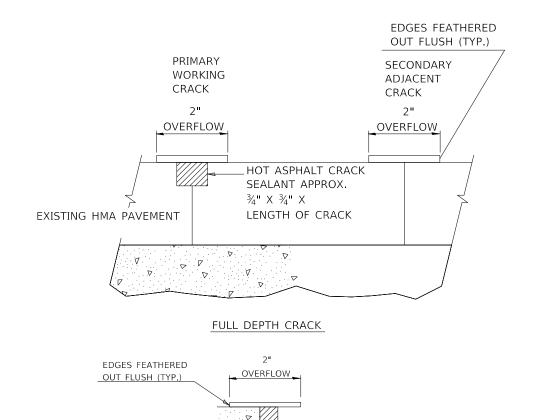
	CRACK AND JOINT SEAL SCHEDULE											
MILE :	TO		LONGITUDINAL CRACK	TRANSVERSE CRACKS	CRACK ROUTING	CRACK FILLING						
			NO. OF JOINTS	FOOT	FOOT	POUND						
5-LANE	SEC	TION										
0.00	0.00 - 3.96		6		125453	41399						
2-LANE SECTION												
3.96	-	13.42	3	1438	151284	49924						
	•		276737	91323								

NO TRANSVERSE CRACKS WERE FOUND IN THE 5-LANE SECTION CRACK FILLING WAS ESTIMATED USING 0.33 POUNDS PER FOOT.

	USER NAME : murrayda DESIGNED - REVISED - .gov:PWIDOT\Documents\IDOT Offices\District 8\Projects\D876M75\RAND\bto\CAB\sheets\D876M75-sht-schedula.8\rangle\vec{E}VISED -					
FILE NAME =	USER NAME = murrayda	DESIGNED	REVISED			
pw:\\planroom.dot.illinois.gov:PWIDOT\Docu	e.RogrVISED					
	PLOT SCALE = 100.0000 '/ in.	CHECKED	REVISED			
\$MODELNAME\$	PLOT DATE = 6/1/2019	DATE	REVISED			

STATE	0F	ILLINOIS
DEPARTMENT C)F 1	TRANSPORTATION

_	COUPDING OF CHANTEE	F.A.P. RTE.	SECTION	COUNTY	COUNTY TOTAL SHEETS	
	SCHEDULE OF QUANTITIES	312	(68,69,70)CJS-1	MONROE	7	6
				CONTRACT	NO. 7	6M75
	SCALE: SHEET 1 OF 1 SHEETS STA TO STA	ILLINOIS FED. AID PROJECT				



TRANSVERSE/LONGITUDINAL JOINT

HMA PAVEMENT
ADJACENT TO
CONCRETE PAVEMENT

ROUTED, CLEANED, AND SEALED

CRACK & JOINT SEALING DETAILS

FILE NAME =		USER NAME = murrayda	DESIGNED	REVISED				F.A.P.	SECTION	COUNTY	TOTAL SHEET
pw://planroom.dot	pwi/\planroom.dot.illinois.gov:PWIDOT\Documents\IDOT Offices\District 8\Projects\D876M/ DRAWD eta\CABshee <u>ts\D</u> 876M75-sht-plan.dgh REVISED -		dgn REVISED	STATE OF ILLINOIS	CRACK & JOINT SEALING DETAILS		312	(68,69,70)CJS-1	MONROE	7 7	
		PLOT SCALE = 100.00000 ' / in.	CHECKED	REVISED	DEPARTMENT OF TRANSPORTATION	SCALE: NONE SHEET NO. 1 OF 1 SHEETS STA TO STA F				CONTRACT	NO. 76M75
		PLOT DATE = 6/1/2019	DATE	REVISED				_ FED. ROAD DIST. NO ILLINOIS FED. AID PF		ID PROJECT	