07-29-2016 LETTING ITEM 046

FOR INDEX OF SHEETS, SEE SHEET NO. 2

STATE OF ILLINOIS

DEPARTMENT OF TRANSPORTATION

D-95-047-16

VAR D5 WEED SPRAYING 2016-2 VARIOUS 13 1

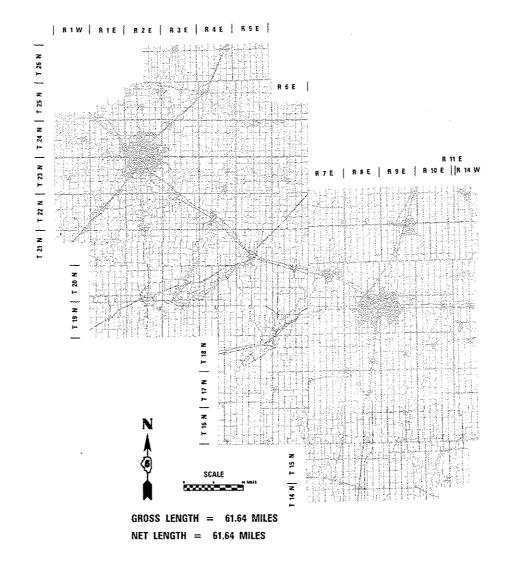
DO DAVESS.

PROPOSED HIGHWAY PLANS

VARIOUS ROUTES SECTION D5 WEED SPRAYING 2016-2

DISTRICT WIDE WEED SPRAYING VARIOUS COUNTIES

C-95-047-16



0 100' 200' 300'—1"= 100'
0 10' 20' 30'—1"= 10'
0 50' 100' 1'= 50'
0 50' 100' 1'= 40'
0 50' 100' 1'= 30' 1'= 30'

FULL SIZE PLANS HAVE BEEN PREPARED USING STANDARD ENGINEERING SCALES. REDUCED SIZED PLANS WILL NOT CONFORM TO STANDARD SCALES. IN MAKING MEASUREMENTS ON REDUCED PLANS, THE ABOVE SCALES MAY BE USED.

J.U.L.I.E.
JOINT UTILITY LOCATION INFORMATION FOR EXCAVATION
1-800-892-0123
OR 811

PHONE NUMBER 217–465–4181
PROJECT ENGINEER: JASON W. STULTS
PROJECT MANAGER: RUSTIN B. KEYS
PROJECT DESIGNER: KARY DAWSON

CONTRACT NO. 70C06


 \supset

DO DAVIES STEPHENON SHOREAGO ROOM ME HENRY LIME

CAMBOLL

OCAL

OC



PRINTED BY THE AUTHORITY OF THE STATE OF ILLINOIS

INDEX OF SHEETS

SHEET NO.	DESCRIPTION
1	COVER SHEET
2	INDEX OF SHEETS, LIST OF HIGHWAY STANDARDS & GENERAL NOTES
3	LOCATION MAP - CHAMPAIGN, PIATT & DEWITT COUNTIES
4	SUMMARY OF QUANTITIES
5-9	SCHEDULE OF QUANTITIES
10	HERBICIDE RESTRICTION MAP - RESTRICTED LOCATIONS
11	SUPPLEMENTAL LOCATION MAP - MCLEAN COUNTY
12-13	SUPPLEMENTAL SCHEDULE OF QUANTITIES

LIST OF HIGHWAY STANDARDS

STANDARD NO.	DESCRIPTION
000001-06	STANDARD SYMBOLS, ABBREVIATIONS AND PATTERNS
701001-02	OFF-RD OPERATIONS, 2L, 2W, MORE THAN 15' (4.5 m) AWAY
701006-05	OFF-RD OPERATIONS, 2L, 2W, 15' (4.5 m) TO 24" (600 mm) FROM PAVEMENT EDGE
701101-05	OFF-RD OPERATIONS, MULTILANE, 15' (4.5 m) TO 24" (600 mm) FROM PAVEMENT EDGE
701106-02	OFF-RD OPERATIONS, MULTILANE, MORE THAN 15' (4.5 m) AWAY
701426-08	LANE CLOSURE, MULTILANE, INTERMITTANT OR MOVING OPER., FOR SPEEDS: 45 MPH
701901-05	TRAFFIC CONTROL DEVICES

GENERAL NOTES

G.N. - 100 ENGLISH UNITS OF MEASUREMENT SHALL GOVERN OVER AND SUPERSEDE ANY METRIC UNITS SHOWN IN THIS CONTRACT. WHERE INCLUDED, METRIC UNITS ARE FOR INFORMATION ONLY.

ELECTRONIC FILES AND/OR ELECTRONIC SURVEY INFORMATION INCLUDING CADD FILES WILL NOT BE AVAILABLE TO THE CONTRACTOR.

RAILROAD PROTECTIVE LIABILITY INSURANCE AND RAILROAD FLAGGING ARE NOT INCLUDED IN THIS CONTRACT. ALL WEED SPRAYING OPERATIONS SHALL STOP 150 FEET EACH SIDE OF THE CENTERLINE OF RAILROAD TRACKS. THE CENTERLINE OF THE RAILROAD TRACKS SHALL BE DETERMINED IN THE FIELD BY THE ENGINEER.

G.N. - X032SPL

AREAS ARE ESTIMATED AND IT IS KNOWN THAT NOT ALL AREAS WILL BE ACCESSIBLE AT THE TIME OF APPLICATION DUE TO WET CONDITIONS OR ADJACENT FIELD CROPS. IN ORDER TO ENSURE THAT ALL PLAN QUANTITIES ARE UTILIZED, SUPPLEMENTAL LOCATIONS ARE LISTED IN THE "SUPPLEMENTAL SCHEDULES" ON SHEETS 12-13. THESE LOCATIONS SHALL BE SPRAYED ONLY IF QUANTITIES REMAIN. THE ENGINEER SHALL APPROVE OF SPRAYING SUPPLEMENTAL LOCATIONS.

THERE ARE NO COMMITMENTS ASSOCIATED WITH THIS PROJECT.

FILE NAME :	USER NAME = dawsonkb	DESIGNED -	REVISED	-
p-1/\11.884EB10(NTE6.11)1noxs.go~1P¥100T\0o	puments/IDOT Offices/District 5/Projects/057	3 〇日本外は Data\Gasign\E578C86-sht-gonnoto.	gREVISED	
	PLOT SCALE = 40.0000 '/ in.	CHECKED -	REVISED	~
\$MCDELNAME\$	PLOT DATE = 5/4/2016	DATE -	REVISED	-

STATI	E OI	F ILLINOIS
DEPARTMENT	0F	TRANSPORTATION

SCALE;

INDEX OF SHEETS, LIST OF		F.A. RTE.	NIII MARINA		SECTION		COUNTY	TOTAL	SHEET NO.
HIGHWAY STANDARDS & GENERAL I	INTES	VAR	05	WEED	SPRAYING	2016-2	VARIOUS	13	2
HOHINA STANDANDO Q GENERAL I	40:E0						CONTRACT	NO.	70006
SHEET OF SHEETS STA.	TO STA.				121 + 240	MEIERD AT	A DDA ICCY		

LOCATION MAP: CHAMPAIGN, PIATT & DEWITT COUNTIES WEED SPRAYING **LOCATIONS** FOOSLAND FISHER GIFFORD RANTOUL FARMER CITY THOMASBORO WAYNESVILLE WAPELLA MANSFIELD ROYAL CHAMPAIGN DEWITT OGDEN CLINTON WELDON DELAND ST JOSEPH BONDVILLE KENNEY URBANA SAVOY HOMER MONTICELLO PHILO TOLONO SADORUS IVESDALE PESOTUM BEMENT BROADLANDS CERRO GORDO **TOWNSHIPS:** LUDLOW, RANTOUL, SOMER, CUNNINGHAM, HAMMOND ATWOOD CHAMPAIGN, SCOTT, SANGAMON, MONTICELLO, WILLOW BRANCH, TEXAS, CLINTONIA, WAPELLA 20 10 15 DESIGNED -REVISED STATE OF ILLINOIS LOCATION MAP ments\IDOT_Offices\District_5\Projects\D5 ODRAMADData\Design\D570006-sht-loca -RF.W46FD 13 3 VAR D5 WEED SPRAYING 2016-2 VARIOUS

DEPARTMENT OF TRANSPORTATION

SHEET

SHEETS STA.

CONTRACT NO. 70C06

CHECKED

DATE

REVISED

SUMMARY OF QUANTITIES

				CONSTRUCTION CODE				
				VARIOUS COUNTIES VARIOUS ROUTES WEED CONTROL	VARIOUS COUNTIES VARIOUS ROUTES WEED CONTROL			
CODE NO.	ITEM	UNIT	TOTAL QUANTITY	0031 RURAL 100% STATE	0031 URBAN 100% STATE			
67100100	MOBILIZATION	L SUM	1	0.6	0.4			
K0029636	ESCORT XP HERBICIDE	POUND	93	54.8	38.2			
X0325947	MILESTONE VM	GALLON	70	41	29			

0

FILE NAME :	USER NAME : dawsorhb	DESIGNED -	REVISED -				F.A. SECTION COUNTY SHEETS	L SHEET
pm/\jt.884EB(DINYEG.1111nos#.gov/PXIDBT\	Octuments\{007 Offices\Quatrict 5\Projects\05	70084990ata\00019n\0578C86-sht-500.dgn	REVISED -	STATE OF ILLINOIS	SUMMARY OF QUANTITIES		VAR DS WEED SPRAYING 2016-2 VARIOUS 13	4
	PLOT SCALE = 48.0000 '/ in.	CHECKED -	REVISED ~	DEPARTMENT OF TRANSPORTATION			CONTRACT NO.	70006
SMCDELNAMES	PLOT DATE . 5/4/2016	DATE -	REVISED -		SCALE: SHEET OF SHEETS STA.	TO STA.	ILLINOIS FEO. AID PROJECT	

US-45 CHAMPAIGN COUNTY

K0029636

X0325947

					K0029636	AU325947	
ROUTE	LOCATION	STARTING LOCATION	ENDING LOCATION	ESTIMATED	ESCORT XP HERBICIDE	MILESTONE VM	URBAN / RURAL
				AREA			
				ACRES	POUND	GALLON	
US-45	ROW TO ROW	FORD / CHAMPAIGN COUNTY LINE	0.25 MILES SOUTH OF MAPLEWOOD CEMETARY	141.21	8.8	6.6	RURAL
US-45	ROW TO ROW	VETERAN'S PARKWAY INTERSECTION SOUTH OF RANTOUL	0.25 MILES SOUTH OF CHANDLER RD.(C.R. 2800N)	3.88	0.2	0.2	URBAN
US-45	SB EOS TO ROW	0.25 MILES SOUTH OF CHANDLER RD. (C.R. 2800N)	C.R. 2400N	48.48	3.0	2.3	URBAN
US-45	NB EOS TO ROW	0.25 MILES SOUTH OF CHANDLER RD. (C.R. 2800N)	C.R. 2400N	18.34	1.1	0.9	URBAN
US-45	MEDIAN	0.25 MILES SOUTH OF CHANDLER RD. (C.R. 2800N)	C.R. 2400N	10.85	0.7	0.5	URBAN
US-45	SB EOS TO ROW	C.R. 2400N	0.35 MILES SOUTH OF FORD HARRIS RD. (C.R. 2000N)	18.32	1.1	0.9	RURAL
US-45	NB EOS TO ROW	C.R. 2400N	0.35 MILES SOUTH OF FORD HARRIS RD. (C.R. 2000N)	23.67	1.5	1.1	RURAL
US-45	MEDIAN	C.R. 2400N	0.35 MILES SOUTH OF FORD HARRIS RD. (C.R. 2000N)	10.98	0.7	0.5	RURAL
US-45	SB EOS TO ROW	0.35 MILES SOUTH OF FORD HARRIS RD. (C.R. 2000N)	NORTH OF I-74 INTERCHANGE	11.7	0.7	0.5	URBAN
US-45	NB EOS TO ROW	0.35 MILES SOUTH OF FORD HARRIS RD. (C.R. 2000N)	NORTH OF I-74 INTERCHANGE	9.64	0.6	0.5	URBAN
US-45	MEDIAN	0.35 MILES SOUTH OF FORD HARRIS RD. (C.R. 2000N)	O'BRIEN DR.	5.34	0.3	0.3	URBAN
			ESTIMATED TOTALS	302.41	18.7	14.3	
			URBAN ESTIMATED TOTALS	108.23	6.6	5.2	
APPLICATIO	N RATES:		RURAL ESTIMATED TOTALS	194.00	12.1	9.1	

MILESTONE: 6.0 OUNCES (LIQUID) / ACRE

\$MODELNAME\$	PLOT DATE = 5/4/2016	DATE -	REVISED -
	PLOT SCALE = 40.0000 '/ in.	CHECKED -	REVISED -
pw:\\ILØ84EBIDINTEG.:ll:nois.gov:PWIDOT\Do	cuments\IDOT Offices\District 5\Projects\D57	DOM: MYMYData\Design\D570C06-sht-schedule.	dRE VISED −
FILE NAME =	USER NAME = dawsonkb	DESIGNED -	REVISED -

STATE OF	ILLINOIS
DEPARTMENT OF	TRANSPORTATION

					F.A. RTE.		SECTION		COUNTY	TOTAL SHEETS	SHEET NO.
	SCHEDULI	E OF QUA	ANTITIES		VAR	D5 N	WEED SPRAYING	2016-2	VARIOUS	13	5
									CONTRACT	NO. 7	0006
SHEET	0F	SHEETS	STA.	TO STA.			ILLINO	S FED. AI	D PROJECT		

I-72 CHAMPAIGN COUNTY

K0029636

X0325947

					K0029636	XU325947	
ROUTE	LOCATION	STARTING LOCATION	ENDING LOCATION	ESTIMATED	ESCORT XP HERBICIDE	MILESTONE VM	URBAN / RURAL
				AREA			
				ACRES	POUND	GALLON	
I -72	WB FENCE TO FENCE	COUNTRY FAIR DRIVE	STRUCTURE OVER RAILROAD	3.18	0.2	0.1	URBAN
I -72	EB FENCE TO FENCE	COUNTRY FAIR DRIVE	STRUCTURE OVER RAILROAD	2.79	0.2	0.1	URBAN
I -72	WB EOS TO FENCE	STRUCTURE OVER RAILROAD	EAST OF I - 72 / I - 57 INTERCHANGE	9.63	0.6	0.5	URBAN
I -72	EB EOS TO FENCE	STRUCTURE OVER RAILROAD	EAST OF I - 72 / I - 57 INTERCHANGE	9.63	0.6	0.5	URBAN
I -72	MEDIAN	STRUCTURE OVER RAILROAD	EAST OF I - 72 / I - 57 INTERCHANGE	4.48	0.3	0.2	URBAN
I -72	WB EOS TO FENCE	EAST OF I - 72 / I - 57 INTERCHANGE	WEST OF I - 72 / I - 57 INTERCHANGE	26.49	1.7	1.2	URBAN
I -72	EB EOS TO FENCE	EAST OF I - 72 / I - 57 INTERCHANGE	WEST OF I - 72 / I - 57 INTERCHANGE	26.49	1.7	1.2	URBAN
I -72	MEDIAN	EAST OF I - 72 / I - 57 INTERCHANGE	WEST OF I - 72 / I - 57 INTERCHANGE	4.34	0.3	0.2	URBAN
I -72	WB EOS TO FENCE	WEST OF I - 72 / I - 57 INTERCHANGE	EAST OF IL 47 INTERCHANGE	28.36	1.8	1.3	URBAN
I -72	EB EOS TO FENCE	WEST OF I - 72 / I - 57 INTERCHANGE	EAST OF IL 47 INTERCHANGE	28.36	1.8	1.3	URBAN
I -72	MEDIAN	WEST OF I - 72 / I - 57 INTERCHANGE	EAST OF IL 47 INTERCHANGE	32.58	2.0	1.5	URBAN
I -72	WB EOS TO FENCE	EAST OF IL 47 INTERCHANGE	WEST OF IL 47 INTERCHANGE	17.81	1.1	0.8	RURAL
I -72	EB EOS TO FENCE	EAST OF IL 47 INTERCHANGE	WEST OF IL 47 INTERCHANGE	17.81	1.1	0.8	RURAL
I -72	MEDIAN	EAST OF IL 47 INTERCHANGE	WEST OF IL 47 INTERCHANGE	4.00	0.3	0.2	RURAL
I -72	WB EOS TO FENCE	WEST OF IL 47 INTERCHANGE	CHAMPAIGN / PIATT COUNTY LINE	19.42	1.2	0.9	RURAL
I -72	EB EOS TO FENCE	WEST OF IL 47 INTERCHANGE	CHAMPAIGN / PIATT COUNTY LINE	19.42	1.2	0.9	RURAL
I -72	MEDIAN	WEST OF IL 47 INTERCHANGE	CHAMPAIGN / PIATT COUNTY LINE	18.26	1.1	0.9	RURAL
	'		ESTIMATED TOTALS	273.05	17.2	12.6	
			URBAN ESTIMATED TOTALS	176.33	11.2	8.1	
APPLICATIO	ON RATES:		RURAL ESTIMATED TOTALS	97.00	6.0	4.5	

MILESTONE: 6.0 OUNCES (LIQUID) / ACRE

FILE NAME =	E NAME = USER NAME = dawsonkb D		REVISED -
pw:\\IL084EBIDINTEG.:ll:no:s.gov:PWIDOT\Do	cuments\IDOT Offices\District 5\Projects\D57	C DRAWA Data\Đesign\D570C06-sht-schedule.	⊎ R EVISED -
	PLOT SCALE = 40.0000 '/ in.	CHECKED -	REVISED -
\$MODELNAME\$	PLOT DATE = 5/4/2016	DATE -	REVISED -

STATE (OF ILLINOIS
DEPARTMENT O	F TRANSPORTATION

					F.A. RTE.		SECTION		COUNTY	TOTAL SHEETS	SHEET NO.
SCHEDULE OF QUANTITIES				VAR	D5 WEED	SPRAYING	2016-2	VARIOUS	13	6	
									CONTRACT	NO. 7	0006
SHEET	0F	SHEETS	STA.	TO STA.			TI I TNO	IS FED. AT	D PROJECT		

I-72 PIATT COUNTY

K0029636

X0325947

ROUTE	LOCATION	STARTING LOCATION	ENDING LOCATION	ESTIMATED	ESCORT XP HERBICIDE	MILESTONE VM	URBAN / RURAL
				AREA			
				ACRES	POUND	GALLON	
I - 72	WB EOS TO FENCE	CHAMPAIGN / PIATT COUNTY LINE	EAST OF IL 10 INTERCHANGE	11.18	0.7	0.5	RURAL
I - 72	EB EOS TO FENCE	CHAMPAIGN / PIATT COUNTY LINE	EAST OF IL 10 INTERCHANGE	11.18	0.7	0.5	RURAL
I - 72	MEDIAN	CHAMPAIGN / PIATT COUNTY LINE	EAST OF IL 10 INTERCHANGE	10.18	0.6	0.5	RURAL
I - 72	WB EOS TO FENCE	EAST OF IL 10 INTERCHANGE	WEST OF IL 10 INTERCHANGE	18.74	1.2	0.9	RURAL
I - 72	EB EOS TO FENCE	EAST OF IL 10 INTERCHANGE	WEST OF IL 10 INTERCHANGE	18.74	1.2	0.9	RURAL
I - 72	MEDIAN	EAST OF IL 10 INTERCHANGE	WEST OF IL 10 INTERCHANGE	3.94	0.2	0.2	RURAL
I - 72	WB EOS TO FENCE	WEST OF IL 10 INTERCHANGE	OVERHEAD SN 074-0026 (WHITE HEATH RD.)	21.86	1.4	1.0	RURAL
I - 72	EB EOS TO FENCE	WEST OF IL 10 INTERCHANGE	OVERHEAD SN 074-0026 (WHITE HEATH RD.)	21.86	1.4	1.0	RURAL
I - 72	MEDIAN	WEST OF IL 10 INTERCHANGE	OVERHEAD SN 074-0026 (WHITE HEATH RD.)	15.61	1.0	0.7	RURAL
I - 72	WB EOS TO FENCE	OVERHEAD SN 074-0026 (WHITE HEATH RD.)	WEST OF WHITE HEATH RD. INTERCHANGE	9.35	0.6	0.4	RURAL
I - 72	EB EOS TO FENCE	OVERHEAD SN 074-0026 (WHITE HEATH RD.)	WEST OF WHITE HEATH RD. INTERCHANGE	9.35	0.6	0.4	RURAL
I - 72	MEDIAN	OVERHEAD SN 074-0026 (WHITE HEATH RD.)	WEST OF WHITE HEATH RD. INTERCHANGE	1.63	0.1	0.1	RURAL
I - 72	WB EOS TO FENCE	WEST OF WHITE HEATH RD. INTERCHANGE	EAST OF IL 105 INTER. (MARKET ST.)	16.39	1.0	0.8	URBAN
I - 72	EB EOS TO FENCE	WEST OF WHITE HEATH RD. INTERCHANGE	EAST OF IL 105 INTER. (MARKET ST.)	16.39	1.0	0.8	URBAN
I - 72	MEDIAN	WEST OF WHITE HEATH RD. INTERCHANGE	EAST OF IL 105 INTER. (MARKET ST.)	15.75	1.0	0.7	URBAN
I - 72	WB EOS TO FENCE	EAST OF IL 105 INTER. (MARKET ST.)	WEST OF IL 105 INTER. (MARKET ST.)	24.62	1.5	1.2	URBAN
I - 72	EB EOS TO FENCE	EAST OF IL 105 INTER. (MARKET ST.)	WEST OF IL 105 INTER. (MARKET ST.)	24.62	1.5	1.2	URBAN
I - 72	MEDIAN	EAST OF IL 105 INTER. (MARKET ST.)	WEST OF IL 105 INTER. (MARKET ST.)	4.88	0.3	0.2	URBAN
	-		ESTIMATED TOTALS	256.27	16.0	12.0	
			URBAN ESTIMATED TOTALS	102.65	6.3	4.9	
PLICATIO	N RATES:		RURAL ESTIMATED TOTALS	153.62	9.7	7.1	

MILESTONE: 6.0 OUNCES (LIQUID) / ACRE

FILE NAME =	USER NAME = dawsonkb	DESIGNED -	REVISED -
pw:\\ILØ84EBIDINTEG.:ll:no:s.gov:PWIDOT\Do	cuments\IDOT Offices\District 5\Projects\D57	00 0RAMM Data\ D esign\D570C06-sht-schedule.	⊭ R EVISED -
	PLOT SCALE = 40.0000 '/ in.	CHECKED -	REVISED -
\$MODELNAME\$	PLOT DATE = 5/4/2016	DATE -	REVISED -

STATE 0	F ILLINOIS
DEPARTMENT OF	TRANSPORTATION

						F.A. RTE.		SECTION		COUNTY	TOTAL SHEETS	SHEET NO.
	SCHEDULE OF QUANTITIES					VAR	D5 WEED	SPRAYING	2016-2	VARIOUS	13	7
										CONTRACT	NO. 7	0006
	SHEET	0F	SHEETS	STA.	TO STA.	ILLINOIS FED, AID PROJECT						

I-72 PIATT COUNTY

K0029636

X0325947

ROUTE	LOCATION	STARTING LOCATION	ENDING LOCATION	ESTIMATED	ESCORT XP HERBICIDE	MILESTONE VM	URBAN / RURAL
				AREA			
				ACRES	POUND	GALLON	
I - 72	WB EOS TO FENCE	WEST OF IL 105 INTER. (MARKET ST.)	EAST OF BRIDGE ST. INTERCHANGE	19.77	1.2	0.9	URBAN
I - 72	EB EOS TO FENCE	WEST OF IL 105 INTER. (MARKET ST.)	EAST OF BRIDGE ST. INTERCHANGE	19.77	1.2	0.9	URBAN
I - 72	MEDIAN	WEST OF IL 105 INTER. (MARKET ST.)	EAST OF BRIDGE ST. INTERCHANGE	14.46	0.9	0.7	URBAN
I - 72	WB EOS TO FENCE	EAST OF BRIDGE ST. INTERCHANGE	WEST OF BRIDGE ST. INTERCHANGE	23.92	1.5	1.1	URBAN
I - 72	EB EOS TO FENCE	EAST OF BRIDGE ST. INTERCHANGE	WEST OF BRIDGE ST. INTERCHANGE	23.92	1.5	1.1	URBAN
I - 72	MEDIAN	EAST OF BRIDGE ST. INTERCHANGE	WEST OF BRIDGE ST. INTERCHANGE	5.99	0.4	0.3	URBAN
I - 72	WB EOS TO FENCE	WEST OF BRIDGE ST. INTERCHANGE	EAST OF IL 48 INTERCHANGE	79.16	4.9	3.7	RURAL
I - 72	EB EOS TO FENCE	WEST OF BRIDGE ST. INTERCHANGE	EAST OF IL 48 INTERCHANGE	79.16	4.9	3.7	RURAL
I - 72	MEDIAN	WEST OF BRIDGE ST. INTERCHANGE	EAST OF IL 48 INTERCHANGE	67.71	4.2	3.2	RURAL
I - 72	WB EOS TO FENCE	EAST OF IL 48 INTERCHANGE	OVERHEAD STRUCTURE IL 48 / PIATT-MACON CO. LINE)	21.34	1.3	1.0	RURAL
I - 72	EB EOS TO FENCE	EAST OF IL 48 INTERCHANGE	OVERHEAD STRUCTURE IL 48 / PIATT-MACON CO. LINE)	21.34	1.3	1.0	RURAL
I - 72	MEDIAN	EAST OF IL 48 INTERCHANGE	OVERHEAD STRUCTURE IL 48 / PIATT-MACON CO. LINE)	3.96	0.2	0.2	RURAL
			ESTIMATED TOTALS	380.50	23.5	17.8	
			URBAN ESTIMATED TOTALS	107.83	6.7	5.0	
APPLICATIO	ON RATES:		RURAL ESTIMATED TOTALS	272.67	16.8	12.8	

MILESTONE: 6.0 OUNCES (LIQUID) / ACRE

,				
OVERHEAD STRUCTURE IL 48 / PIATT-MACON CO. LINE)	21.34	1.3	1.0	RURAL
OVERHEAD STRUCTURE IL 48 / PIATT-MACON CO. LINE)	3.96	0.2	0.2	RURAL
ESTIMATED TOTALS	380.50	23.5	17.8	
URBAN ESTIMATED TOTALS	107.83	6.7	5.0	
RURAL ESTIMATED TOTALS	272.67	16.8	12.8	

PM:\\IL084EBIDINTEG.; ll:nois.gov;PWIDOT\\Delta	FILE NAME =	USER NAME = dawsonkb	DESIGNED -	REVISED -
	pw:\\ILØ84EBIDINTEG.:ll:no:s.gov:PWIDOT\Do	cuments\IDOT Offices\District 5\Projects\D57	DOM: MYMYData\Design\D570C06-sht-schedule.	⊨ R EVISED -
\$MODELNAME\$ PLOT DATE = 5/4/2016 DATE - REVISED -		PLOT SCALE = 40.0000 '/ in.	CHECKED -	REVISED -
TEST SITE STREETS	\$MODELNAME\$	PLOT DATE = 5/4/2016	DATE -	REVISED -

STATE 0	F ILLINOIS
DEPARTMENT OF	TRANSPORTATION

	SCHEDULE OF QUANTITIES						RTE. SECTION			COUNTY	TOTAL SHEETS	SHEET NO.	
							D5	WEED	SPRAYING	2016-2	VARIOUS	13	8
											CONTRACT	NO. 7	0006
	SHEET	OF	SHEETS	STA.	TO STA.	ILLINOIS FED. AID PROJECT							

US-51 DEWITT COUNTY

K0029636

X0325947

					KUU29636	XU325947	
ROUTE	LOCATION	STARTING LOCATION	ENDING LOCATION	ESTIMATED	ESCORT XP HERBICIDE	MILESTONE VM	URBAN / RURAL
				AREA			
				ACRES	POUND	GALLON	
US-51	NB EOS TO ROW	MACON / DEWITT COUNTY LINE	0.1 MILES SOUTH OF SALT CREEK	30.96	1.9	1.5	RURAL
US-51	SB EOS TO ROW	MACON / DEWITT COUNTY LINE	0.1 MILES SOUTH OF SALT CREEK	30.96	1.9	1.5	RURAL
US-51	MEDIAN	MACON / DEWITT COUNTY LINE	0.1 MILES SOUTH OF SALT CREEK	15.75	1.0	0.7	RURAL
US-51	NB EOS TO ROW	0.1 MILES NORTH OF SALT CREEK	0.1 MILES SOUTH OF TEN MILE CREEK (SN 020-0052)	24.59	1.5	1.2	URBAN
US-51	SB EOS TO ROW	0.1 MILES NORTH OF SALT CREEK	0.1 MILES SOUTH OF TEN MILE CREEK (SN 020-0053)	24.59	1.5	1.2	URBAN
US-51	MEDIAN	0.1 MILES NORTH OF SALT CREEK	0.1 MILES SOUTH OF TEN MILE CREEK (SN 020-0053)	15.8	1.0	0.7	URBAN
US-51	NB EOS TO ROW	0.1 MILES NORTH OF TEN MILE CREEK (SN 020-0052)	0.1 MILES SOUTH OF TEN MILE CREEK (SN 020-0051)	8.54	0.5	0.4	RURAL
US-51	SB EOS TO ROW	0.1 MILES NORTH OF TEN MILE CREEK (SN 020-0053)	0.1 MILES SOUTH OF TEN MILE CREEK (SN 020-0050)	8.54	0.5	0.4	RURAL
US-51	MEDIAN	0.1 MILES NORTH OF TEN MILE CREEK (SN 020-0053)	0.1 MILES SOUTH OF TEN MILE CREEK (SN 020-0050)	5.02	0.3	0.2	RURAL
US-51	NB EOS TO ROW	0.1 MILES NORTH OF TEN MILE CREEK (SN 020-0051)	0.1 MILES SOUTH OF TEN MILE CREEK (SN 020-2006)	6.06	0.4	0.3	URBAN
US-51	SB EOS TO ROW	0.1 MILES NORTH OF TEN MILE CREEK (SN 020-0050)	0.1 MILES SOUTH OF TEN MILE CREEK (SN 020-2005)	6.06	0.4	0.3	URBAN
US-51	MEDIAN	0.1 MILES NORTH OF TEN MILE CREEK (SN 020-0050)	0.1 MILES SOUTH OF TEN MILE CREEK (SN 020-2005)	5.37	0.3	0.3	URBAN
US-51	NB EOS TO ROW	0.1 MILES NORTH OF TEN MILE CREEK (SN 020-2006)	WAYNESVILLE RD.	14.58	0.9	0.7	URBAN
US-51	SB EOS TO ROW	0.1 MILES NORTH OF TEN MILE CREEK (SN 020-2005)	WAYNESVILLE RD.	14.58	0.9	0.7	URBAN
US-51	MEDIAN	0.1 MILES NORTH OF TEN MILE CREEK (SN 020-2005)	SOUTH OF WAPELLA	6.28	0.4	0.3	URBAN
US-51	MEDIAN	NORTH OF WAPELLA	WAYNESVILLE RD.	2.27	0.1	0.1	URBAN
US-51	NB EOS TO ROW	WAYNESVILLE RD.	DEWITT / MCLEAN COUNTY LINE	23.45	1.5	1.1	RURAL
US-51	SB EOS TO ROW	WAYNESVILLE RD.	DEWITT / MCLEAN COUNTY LINE	23.45	1.5	1.1	RURAL
US-51	MEDIAN	WAYNESVILLE RD.	DEWITT / MCLEAN COUNTY LINE	15.71	1.0	0.7	RURAL
1			ESTIMATED TOTALS	282.56	17.5	13.4	
			URBAN ESTIMATED TOTALS	120.18	7.4	5.8	
APPLICATIO	N RATES:		RURAL ESTIMATED TOTALS	162.00	10.1	7.6	
APPLICATIO	N RATES:		RURAL ESTIMATED TOTALS	162.00	10.1	7.6	

MILESTONE: 6.0 OUNCES (LIQUID) / ACRE

ı	PHODELINHMES	PLOT DATE = 5/4/2016	DATE -	REVISED -
- 1	\$MODELNAME\$		D. 175	
- 1		PLOT SCALE = 40.0000 '/ in.	CHECKED -	REVISED -
1	pw:\\ILØ84EBIDINTEG.:ll:nois.gov:PWIDOT\Do	cuments\IDOT Offices\District 5\Projects\D57	00 08 MM 00ata\Đesign\D570C06-sht-schedule.	⊭ gR EVISED -
- 1	FILE NAME =	USER NAME = dawsonkb	DESIGNED -	REVISED -

STATE 0	F ILLINOIS
DEPARTMENT OF	TRANSPORTATION

						F.A. RTE.		SECTION		COUNTY	TOTAL SHEETS	SHEE NO.
	SCHEDULE OF QUANTITIES		VAR	D5 W	WEED SPRAYING	2016-2	VARIOUS	13	9			
_										CONTRACT	NO. 7	70006
	SHEET	0F	SHEETS	STA.	TO STA.	TILINOIS FED AID PROJECT						

HERBICIDE RESTRICTION MAP

RESTRICTED LOCATIONS

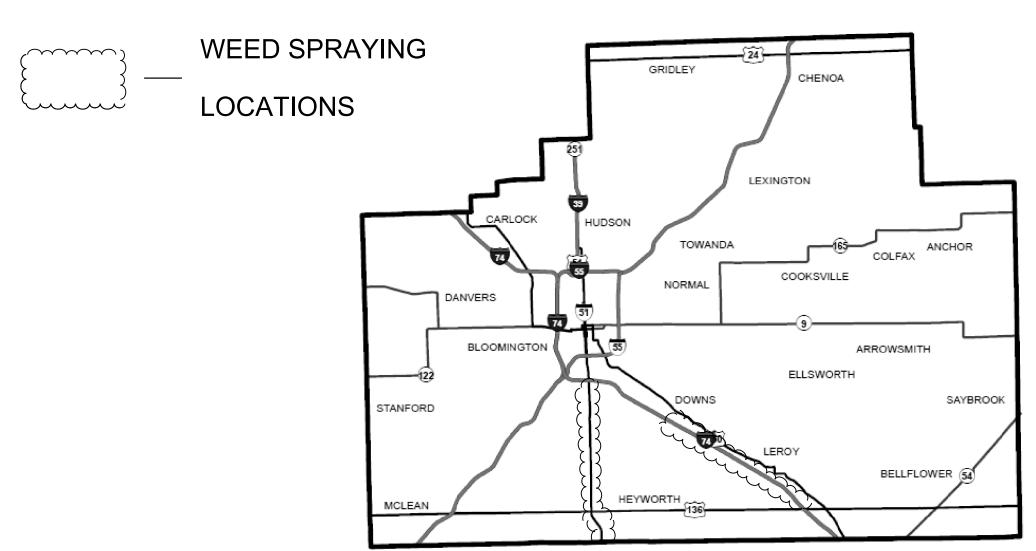
ROUTE	COUNTY	LOCA	LOCATION TYPE OF SENSITIVE A		DESCRIPTION
		BEGINNING	ENDING		
US-45	CHAMPAIGN	500 FT. SOUTH OF COUNTY LINE	1ST RIGHT INTO LUDLOW	ROADSIDE PRAIRIE REMNANT	ALONG SOUTHBOUND ONLY
US-45	CHAMPAIGN	C.R. 3400N	C.R. 3200N	ROADSIDE PRAIRIE REMNANT	ALONG SOUTHBOUND ONLY
US-45	CHAMPAIGN	400 FT. SOUTH OF C.R. 3375N	1,000 FT. NORTH OF C.R. 3200N	THREATENED OR ENDANGERED SPECIES	SOUTHBOUND AND NORTHBOUND
US-45	CHAMPAIGN	200 FT. SOUTH OF C.R. 3200N	400 FT. SOUTH OF C.R. 3200N	DU WETLAND	ALONG SOUTHBOUND ONLY
US-45	CHAMPAIGN	400 FT. NORTH OF CENTURY BLVD.	CENTURY BLVD.	DU WETLAND	ALONG NORTHBOUND ONLY JUST NORTH OF RANTOUL
US-45	CHAMPAIGN	400 FT. SOUTH OF CENTURY BLVD.	CENTURY BLVD.	DU WETLAND	ALONG NORTHBOUND ONLY JUST NORTH OF RANTOUL
US-45	CHAMPAIGN	0.25 MILES SOUTH OF TANNER ST.	WHEAT AVE.	DU WETLAND	ALONG SOUTHBOUND ONLY JUST SOUTH OF RANTOUL
US-45	CHAMPAIGN	0.25 MILES SOUTH OF TANNER ST.	500 FT. N. OF C.R. 2600N (1500E)	ROADSIDE PRAIRIE REMNANT	ALONG SOUTHBOUND ONLY ADJACENT TO RAILROAD
US-45	CHAMPAIGN	200 FT. SOUTH OF CHANDLER RD.	0.25 MILES S. OF CHANDLER RD.	DU WETLAND	ALONG SOUTHBOUND ONLY
US-45	CHAMPAIGN	JUST SOUTH OF C.R. 1500E	500 FT. N. OF C.R. 2600N (1500E)	DU WETLAND	ALONG SOUTHBOUND ONLY
I-72	CHAMPAIGN	COPPER SLOUGH	MILE POST 181.5	THREATENED OR ENDANGERED SPECIES	COPPER SLOUGH TO WEST OF THE I-72 / I-57 INTERCHANGE
I-72	CHAMPAIGN	IL RT. 47 INTERCHANGE	IL RT. 47 INTERCHANGE	DU WETLAND	NORTHWEST QUADRANT OF THE IL RT. 47 INTERCHANGE
I-72	PIATT	IL RT. 10 INTERCHANGE	IL RT. 10 INTERCHANGE	ROADSIDE PRAIRIE REMNANT	EDGE OF THE SOUTHEAST QUADRANT OF THE IL RT. 10 INTERCHANGE
I-72	PIATT	MILE POST 171.0	MILE POST 170.5	ROADSIDE PRAIRIE REMNANT	ENDS APPROX. 1,000 FT. EAST OF OVERHEAD SN 074-0036 (C.R. 1275E)
I-72	PIATT	NEAR MILE POST 165.5	NEAR MILE POST 165.1	INAI SITE & NWI WETLAND	SANGAMON RIVER 0.8 MILES WEST OF IL RT. 105 OVERHEAD STRUCTURE
I-72	PIATT	BRIDGE ST. INTERCHANGE	BRIDGE ST. INTERCHANGE	DU & NWI WETLAND	TOP OF THE NORTHWEST QUADRANT OF THE BRIDGE ST. INTERCHANGE
I-72	PIATT	MILE POST 162.08	MILE POST 160	THREATENED OR ENDANGERED SPECIES	300 FT. EAST OF C.R. 600E OVERHEAD TO 0.5 MILES WEST OF DRAINAGE DITCH
I-72	PIATT	WB ONLY: MILE POST 156.9	WB ONLY: MILE POST 156.65	NWI WETLAND	ADJACENT TO POND JUST WEST OF MAIN ST. (C.R. 100E) OVERHEAD
I-72	PIATT	NEAR MILE POST 156	NEAR MILE POST 156	NWI WETLAND	CENTERS OF THE NORTHEAST & SOUTHEAST QUADRANTS OF THE IL RT. 48 INTERCHANGE
US-51	DEWITT	C.R. 200N	N. OF C.R. 500N	THREATENED OR ENDANGERED SPECIES	AREA NEAR SALT CREEK
US-51	DEWITT	0.25 MILES N. OF IL RT. 10	0.1 MILES N. OF TEN MILE CREEK	THREATENED OR ENDANGERED SPECIES	AREA NEAR TEN MILE CREEK
US-51	DEWITT	WALNUT RD. (C.R. 925E)	0.1 MILES N. OF TEN MILE CREEK	THREATENED OR ENDANGERED SPECIES	AREA NEAR TEN MILE CREEK
US-51	DEWITT	0.6 MILES N. OF C.R. 900N	0.1 MILES N. OF TEN MILE CREEK	THREATENED OR ENDANGERED SPECIES	AREA NEAR TEN MILE CREEK
US-51	DEWITT	C.R. 1000N	C.R. 1100N	ROADSIDE PRAIRIE REMNANT	1.0 MILE SOUTH OF WAPELLA (C.R. 1000N) TO S. LIMITS OF WAPELLA

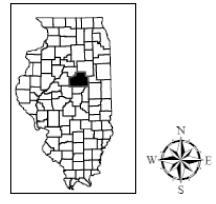
FILE NAME =	USER NAME = dawsonkb	DESIGNED -	REVISED -
pw:\\ILØ84EBIDINTEG.:llinois.gov:PWIDOT\Do	cuments\IDOT Offices\District 5\Projects\D57	DOM: MYMYData\Design\D570C06-sht-schedule.	d €VISED -
	PLOT SCALE = 40.0000 '/ in.	CHECKED -	REVISED -
\$MODELNAME\$	PLOT DATE = 5/4/2016	DATE -	REVISED -

STATE OI	F ILLINOIS
DEPARTMENT OF	TRANSPORTATION

HE	RBICIDE I	F.A. RTE.	SECTION						
RESTRICTED LOCATIONS							D5 WEED SPRAYIN		
	IILSTIIIC	LD LOC	AIIUNS						
ET	OF	SHEETS	STA.	TO STA.				ILL	INO

SUPPLEMENTAL LOCATION MAP: MCLEAN COUNTY







TOWNSHIPS: RANDOLPH, BLOOMINGTON, DOWNS & EMPIRE

FILE NAME =	USER NAME = dawsonkb	DESIGNED -	REVISED -			F.A.	SECTION	COUNTY	TOTAL	JOHEEL					
pw:\\[L084EBIDINTEG.1 Inois.gov:PWIDOT\Documents\[DOT Offices\District 5\Projects\D57etgRAWNDoto\Design\D57etGPC66-sht-location#cREVG6ED -				STATE OF ILLINOIS SUPPLEMENTAL LOCATION MAP						D5	WEED SPRAYING 2016-	2	13	11	
	PLOT SCALE = 40.0000 '/ in.	CHECKED -	REVISED -	DEPARTMENT OF TRANSPORTATION									CONTRAC	CT NO. 7	70006
\$MODELNAME\$	PLOT DATE = 5/4/2016	DATE -	REVISED -		SCALE:	SHEET	0F	SHEETS	STA.	TO STA.		ILLINOIS FED.	AID PROJECT		

SUPPLEMENTAL

SCHEDULE OF QUANTITIES

US-51 MCLEAN COUNTY

K0029636 X0325947

					K0029030	A0323947	
ROUTE	LOCATION	STARTING LOCATION	ENDING LOCATION	ESTIMATED	ESCORT XP HERBICIDE	MILESTONE VM	URBAN / RURAL
				AREA			
				ACRES	POUND	GALLON	
US-51	NB EOS TO ROW	DEWITT / MCLEAN COUNTY LINE	SOUTH OF US 136 INTERCHANGE	16.26	1.0	0.8	RURAL
US-51	SB EOS TO ROW	DEWITT / MCLEAN COUNTY LINE	SOUTH OF US 136 INTERCHANGE	16.26	1.0	0.8	RURAL
US-51	MEDIAN	DEWITT / MCLEAN COUNTY LINE	SOUTH OF US 136 INTERCHANGE	8.81	0.6	0.4	RURAL
US-51	NB EOS TO ROW	SOUTH OF US 136 INTERCHANGE	NORTH OF US 136 INTERCHANGE	11.94	0.7	0.6	RURAL
US-51	SB EOS TO ROW	SOUTH OF US 136 INTERCHANGE	NORTH OF US 136 INTERCHANGE	11.94	0.7	0.6	RURAL
US-51	MEDIAN	SOUTH OF US 136 INTERCHANGE	NORTH OF US 136 INTERCHANGE	2.27	0.1	0.1	RURAL
US-51	NB EOS TO ROW	NORTH OF US 136 INTERCHANGE	0.25 MILES SOUTH OF COUNTY HIGHWAY 34 (C.R. 800N)	50.22	3.1	2.4	RURAL
US-51	SB EOS TO ROW	NORTH OF US 136 INTERCHANGE	0.25 MILES SOUTH OF COUNTY HIGHWAY 34 (C.R. 800N)	50.22	3.1	2.4	RURAL
US-51	MEDIAN	NORTH OF US 136 INTERCHANGE	0.25 MILES SOUTH OF COUNTY HIGHWAY 34 (C.R. 800N)	24.09	1.5	1.1	RURAL
US-51	NB EOS TO ROW	0.25 MILES SOUTH OF COUNTY HIGHWAY 34 (C.R. 800N)	SOUTH OF I-74 INTERCHANGE	18.75	1.2	0.9	URBAN
US-51	SB EOS TO ROW	0.25 MILES SOUTH OF COUNTY HIGHWAY 34 (C.R. 800N)	SOUTH OF I-74 INTERCHANGE	18.75	1.2	0.9	URBAN
US-51	MEDIAN	0.25 MILES SOUTH OF COUNTY HIGHWAY 34 (C.R. 800N)	SOUTH OF I-74 INTERCHANGE	11.00	0.7	0.5	URBAN
			ESTIMATED TOTALS	240.51	14.9	11.5	
			URBAN ESTIMATED TOTALS	48.50	3.1	2.3	
APPLICATIO	N RATES:		RURAL ESTIMATED TOTALS	192.01	11.8	9.2	

MILESTONE: 6.0 OUNCES (LIQUID) / ACRE ESCORT XP HERBICIDE: 1 OUNCE (DRY) / ACRE

FILE NAME =	USER NAME = dawsonkb	DESIGNED -	REVISED -	
pw:\\ILØ84EBIDINTEG.:ll:no:s.gov:PWIDOT\Do	cuments\IDOT Offices\District 5\Projects\D57	00 0RAWW Data\Đesign\D570C06-sht-schedule.	∍ gR EVISED -	i
	PLOT SCALE = 40.0000 '/ in.	CHECKED -	REVISED -	ı
\$MODELNAME\$	PLOT DATE = 5/4/2016	DATE -	REVISED -	<u>L</u>

STATE OF ILLINOIS	
DEPARTMENT OF TRANSPORTATION	

SCALE:

						F.A. RTE.				COUNTY	TOTAL SHEETS	SHEET NO.	
SUPPLEMENTAL SCHEDULE OF QUANTITIES						VAR	D5 V	VEED SPRA	YING	2016-2	VARIOUS	13	12
											CONTRACT	NO. 7	0006
	SHEET	0F	SHEETS	STA.	TO STA.			1	ILLINOI	S FED. Al	D PROJECT		

SUPPLEMENTAL

SCHEDULE OF QUANTITIES

I-74 MCLEAN COUNTY

K0029636 X0325947

					K0029636	X0325947	
ROUTE	LOCATION	STARTING LOCATION	ENDING LOCATION	ESTIMATED	ESCORT XP HERBICIDE	MILESTONE VM	URBAN / RURAL
				AREA			
				ACRES	POUND	GALLON	
I -74	EB EOS TO FENCE	WEST OF CH 36 INTERCHANGE (DOWNS)	EAST OF CH 36 INTERCHANGE (DOWNS)	15.38	1.0	0.7	URBAN
I -74	WB EOS TO FENCE	WEST OF CH 36 INTERCHANGE (DOWNS)	EAST OF CH 36 INTERCHANGE (DOWNS)	15.38	1.0	0.7	URBAN
I -74	MEDIAN	WEST OF CH 36 INTERCHANGE (DOWNS)	EAST OF CH 36 INTERCHANGE (DOWNS)	2.67	0.2	0.1	URBAN
I -74	WB EOS TO FENCE	EAST OF CH 36 INTERCHANGE (DOWNS)	WEST OF CH 21 INTERCHANGE (LEROY)	43.24	2.7	2.0	RURAL
I -74	EB EOS TO FENCE	EAST OF CH 36 INTERCHANGE (DOWNS)	WEST OF CH 21 INTERCHANGE (LEROY)	43.24	2.7	2.0	RURAL
I -74	MEDIAN	EAST OF CH 36 INTERCHANGE (DOWNS)	WEST OF CH 21 INTERCHANGE (LEROY)	44.78	2.8	2.1	RURAL
I -74	WB EOS TO FENCE	WEST OF CH 21 INTERCHANGE (LEROY)	EAST OF CH 21 INTERCHANGE (LEROY)	23.07	1.4	1.1	RURAL
I -74	EB EOS TO FENCE	WEST OF CH 21 INTERCHANGE (LEROY)	EAST OF CH 21 INTERCHANGE (LEROY)	23.07	1,4	1.1	RURAL
I -74	MEDIAN	WEST OF CH 21 INTERCHANGE (LEROY)	EAST OF CH 21 INTERCHANGE (LEROY)	4.01	0.3	0.2	RURAL
I -74	WB EOS TO FENCE	EAST OF CH 21 INTERCHANGE (LEROY)	WEST OF US 136 INTERCHANGE	16.76	1.0	0.8	RURAL
I -74	EB EOS TO FENCE	EAST OF CH 21 INTERCHANGE (LEROY)	WEST OF US 136 INTERCHANGE	16.76	1.0	0.8	RURAL
I -74	MEDIAN	EAST OF CH 21 INTERCHANGE (LEROY)	WEST OF US 136 INTERCHANGE	11.00	0.7	0.5	RURAL
I -74	WB EOS TO FENCE	WEST OF US 136 INTERCHANGE	EAST OF US 136 INTERCHANGE	22.07	1.4	1.0	RURAL
I -74	EB EOS TO FENCE	WEST OF US 136 INTERCHANGE	EAST OF US 136 INTERCHANGE	22.07	1.4	1.0	RURAL
I -74	MEDIAN	WEST OF US 136 INTERCHANGE	EAST OF US 136 INTERCHANGE	6.67	0.4	0.3	RURAL
'			ESTIMATED TOTALS	310.17	19.4	14.4	
			URBAN ESTIMATED TOTALS	33.43	2.2	1.5	
APPLICATION RATES:			RURAL ESTIMATED TOTALS	276.74	17.2	12.9	
					1		1

MILESTONE: 6.0 OUNCES (LIQUID) / ACRE

FILE NAME =	USER NAME = dawsonkb	DESIGNED -	REVISED -				F.A. SECTION	COUNTY TOTAL SHEET NO.	
px:\\L084EBIDINTEG.ill:nois.gov:PWIDOT\Documents\IDOT Offices\District 5\Projects\D57 c0RXWM Doto\Besign\D570C06-sht-schedule_s c EVISED -				STATE OF ILLINOIS	SUPPLEMENTAL SCHEDULE OF QUANTITIES VAR D5 WEED SPRAYING 2016-2 VARIOL				
	PLOT SCALE = 40.0000 '/ in.	CHECKED -	REVISED -	DEPARTMENT OF TRANSPORTATION				CONTRACT NO. 70C06	
\$MODELNAME\$	PLOT DATE = 5/4/2016	DATE -	REVISED -		SCALE:	SHEET OF SHEETS STA. TO STA.	ILLINOIS	FED. AID PROJECT	