07-31-2015 LETTING ITEM 040

INDEX OF SHEETS

1. COVER SHEET & SIGNATURE

2-3. GENERAL NOTES & JOB SPECIFIC NOTES

4-5. SUMMARY OF QUANTITIES

. TYPICAL SECTION

7-8. SCHEDULE OF QUANTITIES

9-10. DETECTOR LOOP INFORMATION SHEET

11. PLAN VIEW AND PAVEMENT MARKING

12. LINE DIAGRAM & PATCHING UNITS

13-15. CADD STANDARDS

HIGHWAY STANDARD

701602-07

701901-04

780001-05

CADD STANDARD - INCLUDED AS SHEETS 13-15.

780001

ADT 15,900 /2013

MU 1.26% /2013 SU 3.14% /2013



FULL SIZE PLANS HAVE BEEN PREPARED USING STANDARD ENGINEERING SCALES. REDUCED SIZED PLANS WILL NOT CONFORM TO STANDARD SCALES. IN MAKING MEASUREMENTS ON REDUCED PLANS, THE ABOVE SCALES MAY BE USED.

J.U.L.I.E.
JOINT UTILITY LOCATION INFORMATION FOR EXCAVATION
1-800-892-0123
OR 811

PROJECT ENGINEER: Christopher Maushard, 309-671-3453
PROJECT MANAGER: George Ramia, 309-671-3467

CONTRACT NO. 68C66 CATALOG NO. 035277-00D

STATE OF ILLINOIS

DEPARTMENT OF TRANSPORTATION

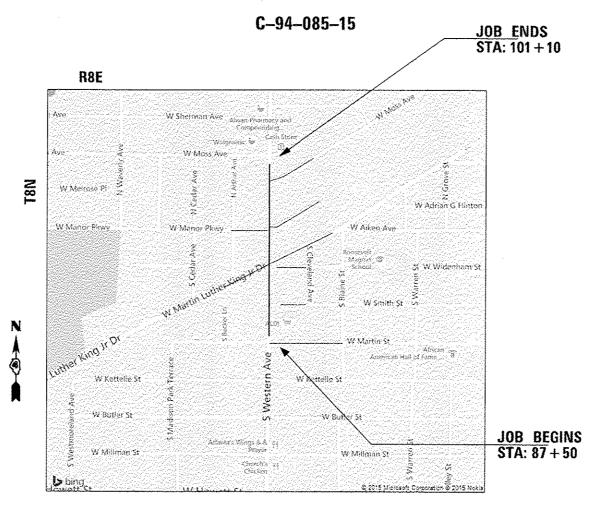
DIVISION OF HIGHWAYS

PROPOSED HIGHWAY PLANS

FAP 671 ROUTE IL 8

SECTION 9–I

TYPE of IMPROVEMENT: PARTIAL DEPTH PATCHING
PEORIA COUNTY




GROSS LENGTH = 1360 FT = 0.258 MILE NET LENGTH = 1360 FT. = 0.258 MILE

| F.A.P | SECTION | COUNTY | TOTAL | SHEET NO. |
|-------|--------------|----------|-------|--------------|
| 671 | 9-1 | PEORIA | 15 | 1 |
| RTE. | L 8 ILLINOIS | CONTRACT | NO. 6 | 8066 |

D-94-047-15



Partial Depth Patching on IL 8 (Western Ave) from 100' North of Moss Ave to 450' South of Martin Luther King Drive in Peoria



PRINTED BY THE AUTHORITY OF THE STATE OF ILLINOIS

GENERAL NOTES

ENVIRONMENTAL REVIEWS

Prior to the use of any proposed borrow areas, use areas (temporary access roads, detours, run-arounds, etc.) and/or waste areas, the Contractor shall file the required environmental resource request surveys according to Section 107.22 of the Standard Specifications. These surveys are required in order for the Department to conduct cultural and biological resource surveys for the proposed site.

The required environmental resource documentation shall include the following:

- * BDE Form 2289 (Cultural and Natural Resources Review of Borrow Areas)
- * BDE Form 2290 (Waste/Use Area Review)
- * A location map showing the size limits and location of the use area
- * Color photographs depicting the use area * Borrow Area Entry Agreement form * D4 Pl0101

Prior to any waste materials being removed from the construction site the required environmental resource surveys shall be obtained and filed by the Contractor. Excess waste products removed from the construction site shall be disposed of as required in Section 202.03 of the Standard Specifications.

Any protruding metal bars shall be removed prior to the disposal of broken concrete at approved disposal sites.

Please note that a minimum of four weeks shall be allowed for the District to obtain the required wastesite environmental clearances and six weeks for the required borrow site environmental clearances.

JOB SPECIFIC NOTES

The Resident Engineer shall call Paul Grant, Traffic Signal Operation Technician, days before setting up traffic Control (309)671-4474

| FILE HAME = | USER NAME & Kaithor | DESIGNED - | REVISED - | • | | 5 A D 571 | SECTION, 9-1 | | TOTAL | SHEET |
|-----------------|------------------------------|------------|-----------|------------------------------|------------------------------------|-------------------|------------------|--------|--------|-------|
| western eveldgn | | DRAWN - | REVISEO - | STATE OF ILLINOIS | | F.A.P SII | SECTION: 9-1 | COUNTY | SHEETS | NQ. |
| | PLOT SCALE = 200.0000 1/ 10. | CHECKED - | REVISEO - | DEPARTMENT OF TRANSPORTATION | GENERAL NOTES & JOB SPECIFIC NOTES | 07E ti 8 | CONTRACT, SACSS | DEADER | 15 | 2 |
| Default | PLOT DATE . 5/13/2015 | CATE - | REVISED - | | | 1 151 11. 11. 11. | VOINTINGT, BUUDO | PEUNIA | " | - 1 |

GENERAL NOTES

COMMITMENTS

Commitments are not to be altered without the written approval of all parties to which the commitment was made. NO COMMITMENTS WERE MADE

PROPERTY OWNER ACCESS REQUIREMENT

Access must be maintained to all existing properties during construction per Article 107.09 unless arrangements are made in writing by the Contractor with the property owners with a copy to the Engineer for short-term closures.

CONSECUTIVE SIDE STREET (ROAD) CLOSURE - PROHIBITED

- 1. No two consecutive side streets (roads) may be closed at the same time during construction. The Contractor must alternate streets (roads).
- 2. Adjacent sideroads will not be closed simultaneously.
 BLR Standard 21 shall be used for all local road closures without any entrances within the closed area. BLR Standard 22 can be used where it is necessary to allow local traffic access.

The following mixture requirements are applicable to this project:

| Mixture use(s): | Partial Depth Patching (2.5") |
|--|-------------------------------|
| AC/PG: | 64–22 |
| Design Air Voids: | 4.0% N = 50 |
| Mixture Composition: (Mixture Gradation) | IL 9.5 |
| Friction Aggregate: | Mix D (dolomite only) |
| Quality Management Program: | QCQA |

Note: 1) Individual lift thickness of each mix type will be no less than 3 times nominal maximum aggregate size and no more than 6 times nominal maximum aggregate size, unless otherwise approved by the engineer.

2) For design purposes, mixtures weight for all mixes is determined to be 112.0 lb/s.y-in., unless otherwise noted.

3) Sublot sizes for PFP and QCQA mixes will be 1000 tons, unless otherwise agreed to by the Engineer and the paving Contractor.

| FILE A | YAME 2 | USER NAME = kaithbr | DESIGNED - | REVISED - | | | F.A.P 671 | SECTION, 9-1 | COUNTY | TOTAL SHEET |
|---------|-----------|------------------------------|------------|-----------|------------------------------|------------------------------------|-----------|-----------------|---------|-------------|
| +45.147 | rn avædgn | | ORAWN - | REVISED - | STATE OF ILLINOIS | GENERAL NOTES & JOB SPECIFIC NOTES | | | 200.1(1 | SHEETS NO. |
| ļ | | PLOT SCALE = 200.0000 1/ in. | CHECKED - | REVISED - | DEPARTMENT OF TRANSPORTATION | | RTE. IL 8 | CONTRACT: 68CGG | PEORIA | 15 3 |
| Defaul | 11 | PLOT DATE = \$/13/2015 | DATE - | REVISED - | | | | | I | |

| | | | | CONSTRUC | 11014 0005 |
|--|--|--|----------|----------------|--|
| | | | | URBAN | |
| | | | T | 100% STATE | |
| CODE | ITEM | UNIT | TOTAL | | |
| NO. | 1 1 5" IAL | 0,47,1 | QUANTITY | 0005 PEORIA | |
| | | | | FEURIA | |
| | | | | | |
| 67100100 | MOBILIZATION | L SUM | | 1 | |
| | | | | | |
| 70102632 | TRAFFIC CONTROL AND PROTECTION, STANDARD 701602 | L SUM | 1 | 1 | - |
| 70103815 | TRAFFIC CONTROL SURVEILLANCE | CAL DA | 10 | 10 | |
| | | | | | |
| 70106800 | CHANGEABLE MESSAGE SIGN | CAL MO | 5 | 5 | |
| | | | | | |
| 70107006 | PAVEMENT MARKING BLACKOUT TAPE, 6" | FOOT | 8808 | 8808 | |
| 70300100 | SHORT-TERM PAVEMENT MARKING | FOOT | 5840 | 5840 | |
| | | 1,00 | | 5550 | |
| 70300210 | TEMPORARY PAVEMENT MARKING - LETTERS AND SYMBOLS | SO FT | 125 | 125 | ······································ |
| · | | | | | |
| 70300220 | TEMPORARY PAVEMENT MARKING - LINE 4" | FOOT | 5783 | 5783 | |
| 70300250 | TENDODADY DAVENENT MADVING . : INC . 9" | 5007 | 2015 | | |
| 10300250 | TEMPORARY PAVEMENT MARKING - LINE 8" | FOOT | 1215 | 1215 | |
| 70300280 | TEMPORARY PAVEMENT MARKING - LINE 24" | FOOT | 99 | 99 | |
| | · | | | | |
| 70301000 | WORK ZONE PAVEMENT MARKING REMOVAL | SQ FT | 6351 | 6351 | |
| ************************************** | | | | | |
| 78009000 | MODIFIED URETHANE PAVEMENT MARKING - LETTERS AND SYMBOLS | SO FT | 125 | 125 | |
| 78009004 | MODIFIED URETHANE PAVEMENT MARKING - LINE 4" | FOOT | 5783 | 5783 | |
| | | und control of the co | | | |
| 78009008 | MODIFIED URETHANE PAVEMENT MARKING - LINE 8" | . FOOT | 1215 | 1215 | |
| | | | | | |

SPECIALTY ITEM

| FILE NAME : | USER NAME + +++++ | DESIGNED - | REVISED - |
|-----------------|------------------------------|------------|-----------|
| vastern avaldgo | | DRAWN - | REVISED - |
| | PLOT SCALE = 200,0000 1/ 10. | CHECKED - | REVISED - |
| Oafault. | PLOT DATE * 5/13/2015 | DATE - | REVISED - |

STATE OF ILLINOIS
DEPARTMENT OF TRANSPORTATION

SUMMARY OF QUANTITIES

CONSTRUCTION CODE

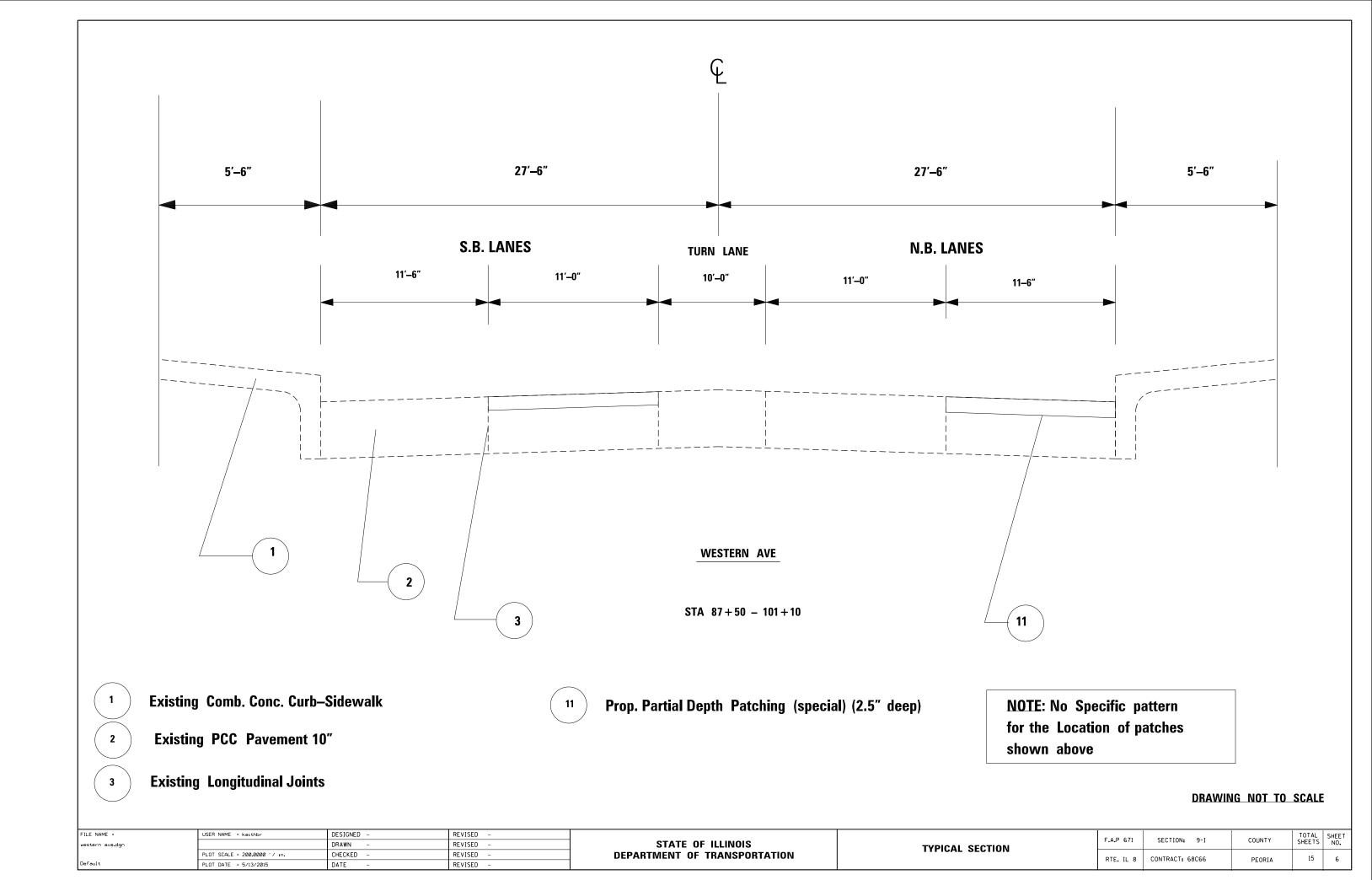
| F,A,P 671 | SECTION: 9-1 | COUNTY | TOTAL SHEETS | NO. NO. |
|-----------|-----------------|--------|-----------------|------------|
| RTE. IL 8 | CONTRACT: 68C66 | PEORIA | 15 | 4 |

| | | | | CONSTRUCTI | UN LUDE |
|---|---|--|--|--|---|
| | | | | URBAN | |
| CODE | | | TOTAL | 100% STATE | ······································ |
| NO. | ITEM | UNIT | QUANTITY | 0005 | , , , , , , , , , , , , , , , , , , , |
| | · · · · · · · · · · · · · · · · · · · | | COANTITI | PEOR1A | |
| | | the state of the s | | | |
| 8009024 | MODIFIED URETHANE PAVEMENT MARKING - LINE 24" | FOOT | 99 | 99 | |
| 2556100 | PARTIAL DEPTH PATCHING (SPECIAL) | SQ YD | 932 | 932 | |
| | TANTAC DECIMENTATION OF ECTAE. | 30 10 | 336 | 338 | |
| 4421000 | PARTIAL DEPTH PATCHING | TON | 1 30 | 130 | |
| A confined | | | | | |
| 7830060 | GROOVING FOR RECESSED PAVEMENT MARKING, LETTERS AND SYMBOLS | SO FT | 125 | 125 | |
| 7830070 | GROOVING FOR RECESSED PAVEMENT MARKING 5" | FOOT | 5783 | 5783 | |
| | UNOVERSE ON REGESSES CATEMENT MARKETOS | 17001 | 3103 | 3163 | |
| 7830076 | GRODVING FOR RECESSED PAVEMENT MARKING 9" | FOOT | 1215 | 1215 | |
| | | | | | *************************************** |
| 7830090 | GROOVING FOR RECESSED PAVEMENT MARKING 25" | FOOT | 99 | 99 | |
| | | | | | |
| | | | | | |
| | | | | | *************************************** |
| | | | | | ~~ |
| | | | | | |
| | | | | | |
| | | | | | |
| | | | | | |
| | | | | and the state of t | |
| 1 | <u> </u> | | | And the second s | |
| | | | | 12.1.1.1.1.1.1.1.1.1.1.1.1.1.1.1.1.1.1. | |
| | | | egylately de la companya de la compa | 7 | |
| | | | | | |

STATE OF ILLINOIS
DEPARTMENT OF TRANSPORTATION

SUMMARY OF QUANTITIES

| F.A.P 671 | SECTION: 9-1 | COUNTY | TOTAL SHEETS | SHEET NO. |
|-----------|-----------------|--------|-----------------|--------------|
| RTE. IL 8 | CONTRACT: 68C66 | PEORIA | 15 | 5 |



| | | | | | TEMPORARY 8 | MODIFIED UR | ETHANE PAVEME | NT MARKING | | PAV'T |
|----------|----|--------|--------|-----------|-------------|-------------|---------------|------------|---------|----------|
| | | | | LINE - 4" | LINE - 4" | LINE - 4" | LINE-8" | LINE-24" | LETTERS | MARKING |
| | | | LENGTH | | CENTER | | CROSSWALK | CROSS | AND | BLACKOUT |
| LOCATION | | | | (DOUBLE) | LANE | (EDGE)+CL | +LEFT TURN | BAR | SYMBOLS | TAPE 6" |
| | | | | YELLOW | YELLOW | WHITE | WHITE | WHITE | WHITE | |
| | | | FT | FT | FT | FT | FT | FT | SQ FT | FT |
| | | | | | | | | | | |
| 87+50 | ТО | 90+00 | 250 | | 625 | 625 | | | | 1,250 |
| 90+00 | ТО | 90+60 | 60 | 120 | 75 | 150 | | | | 465 |
| 90+60 | ТО | 90+80 | 20 | 40 | | 50 | | | | 130 |
| 90+80 | ТО | 91+90 | 110 | 220 | | 275 | 110 | 33 | 31.2 | 1,129 |
| 91+90 | ТО | 92+70 | 80 | | | | 460 | | | |
| 92+70 | ТО | 93+70 | 100 | 200 | | 250 | 100 | 33 | 31.2 | 1,044 |
| 93+70 | ТО | 94+00 | 30 | 60 | | 75 | | | | 195 |
| 94+00 | ТО | 94+65 | 65 | 130 | | 163 | | | | 423 |
| 94+65 | ТО | 95+25 | 60 | 120 | | 150 | 60 | | 31.2 | 572 |
| 95+25 | ТО | 95+75 | 50 | | | | | | | |
| 95+75 | ТО | 97+35 | 160 | | 400 | 400 | | | | 800 |
| 97+35 | ТО | 98+35 | 100 | 200 | 125 | 250 | | | | 775 |
| 98+35 | ТО | 98+60 | 25 | 50 | | 63 | | | | 163 |
| 98+60 | ТО | 99+45 | 85 | 170 | | 213 | 85 | 33 | 31.2 | 917 |
| 99+45 | ТО | 100+20 | 75 | | | | 400 | | | |
| 100+20 | ТО | 101+10 | 90 | 360 | | 225 | | | | 945 |
| | | | | | | | | | | 0 |
| ' | | • | | | | | | | | 0 |
| SUBTOTAL | | | | 1,670 | 1,225 | 2,888 | | | | |
| TOTAL | | | | | 5,783 | , | 1,215 | 99 | 125 | 8,808 |

| TRAF CONTROL SURVEILLANCE | CAL DAY |
|---------------------------|---------|
| JOBSITE | 10 |
| TOTAL | 10 |

| MOBILIZATION | L SUM |
|--------------|-------|
| JOB SITE | 1 |
| TOTAL | 1 |

| TRAF CONT & PROT STD 701602 | L. SUM |
|-----------------------------|--------|
| JOBSITE | 1 |
| TOTAL | 1 |

| 1 2 3 | NO. | | SIZE | | PARTIAL DEPTH | PARTIAL DEPTH |
|-----------------------|----------|--------|-------|-------|----------------|---------------|
| PATCHING | OF | LENGTH | WIDTH | DEPTH | PATCHING (SPL) | PATCHING |
| UNITS | PATCHES | FT | FT | INCH | SQ YD | TONS |
| | N.B. | | | | | |
| 1 | 13 | 4 | 12 | 2.50 | 69 | 10 |
| | 2 | 10 | 12 | 2.50 | 27 | 4 |
| 2 | 11 | 4 | 12 | 2.50 | 59 | 8 |
| 3 | 22 | 4 | 12 | 2.50 | 117 | 16 |
| | 2 | 30 | 12 | 2.50 | 80 | 11 |
| - | TURN LAN | • | | | | |
| 1 | 1 | 10 | 7 | 2.50 | 8 | 1 |
| | 4 | 4 | 7 | 2.50 | 12 | 2 |
| 2 | 4 | 4 | 7 | 2.50 | 12 | 2 |
| 3 | 4 | 4 | 7 | 2.50 | 12 | 2 |
| | 1 | 30 | 7 | 2.50 | 23 | 3 |
| | S.B. | | | | | |
| 1 | 21 | 4 | 12 | 2.50 | 112 | 16 |
| | 2 | 10 | 12 | 2.50 | 27 | 4 |
| 2 | 14 | 4 | 12 | 2.50 | 75 | 10 |
| 3 | 28 | 4 | 12 | 2.50 | 149 | 21 |
| | 2 | 30 | 12 | 2.50 | 80 | 11 |
| L D N G IT U D IN A L | 2 | 80 | 2 | 2.50 | 36 | 5 |
| LONGITUDINAL | 1 | 150 | 2 | 2.50 | 33 | 5 |
| | TOTAL | | | | 932 | 130 |

<u>NOTE</u>: PROVIDE TRANSVERSE VERTICAL FACE FOR ALL PATCHES SO THAT SHOVING EFFECT IS MINIMIZED.

$\underline{\mathsf{NOTE}}\!\!:\mathsf{DO}\:\mathsf{NOT}\:\mathsf{MILL}\:\mathsf{DETECTOR}\:\mathsf{LOOPS}$

| | | | SHORT-TERM | WORK ZONE |
|-----------|-----------------|--------|------------|-----------|
| 1 | LOCATIONS | | PAVEMENT | PVT. MRK. |
| | | | MARKING | REMOVAL |
| STATION | ATION TO STATIO | | FT | SQ FT |
| 86+50 | TO 92+70 | | 2,480 | 827 |
| 92+70 | ТО | 95+15 | 980 | 327 |
| 95+15 | ТО | 95+75 | 240 | 80 |
| 95+75 | ТО | 101+10 | 2,140 | 713 |
| TAPE FROM | TRAFFIC CO | ONTROL | | 4,404 |
| TOTALS | TOTALS | | 5,840 | 6,351 |

FILE NAME = western ave.dgn

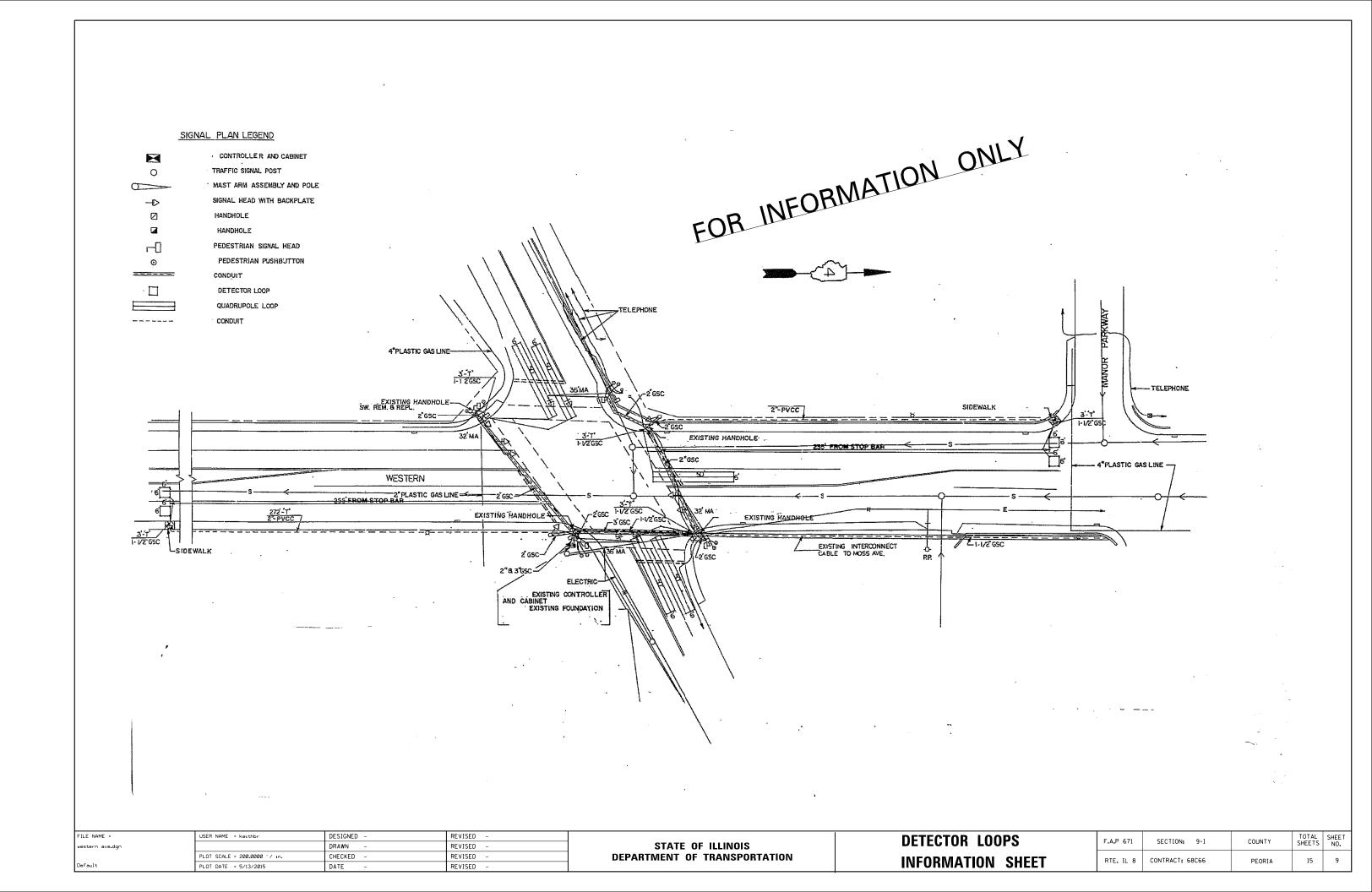
| USER NAME = keithbr | DESIGNED - | REVISED - |
|-------------------------------|------------|-----------|
| | DRAWN - | REVISED - |
| PLOT SCALE = 200.0000 ' / in. | CHECKED - | REVISED - |
| PLOT DATE = 5/13/2015 | DATE - | REVISED - |

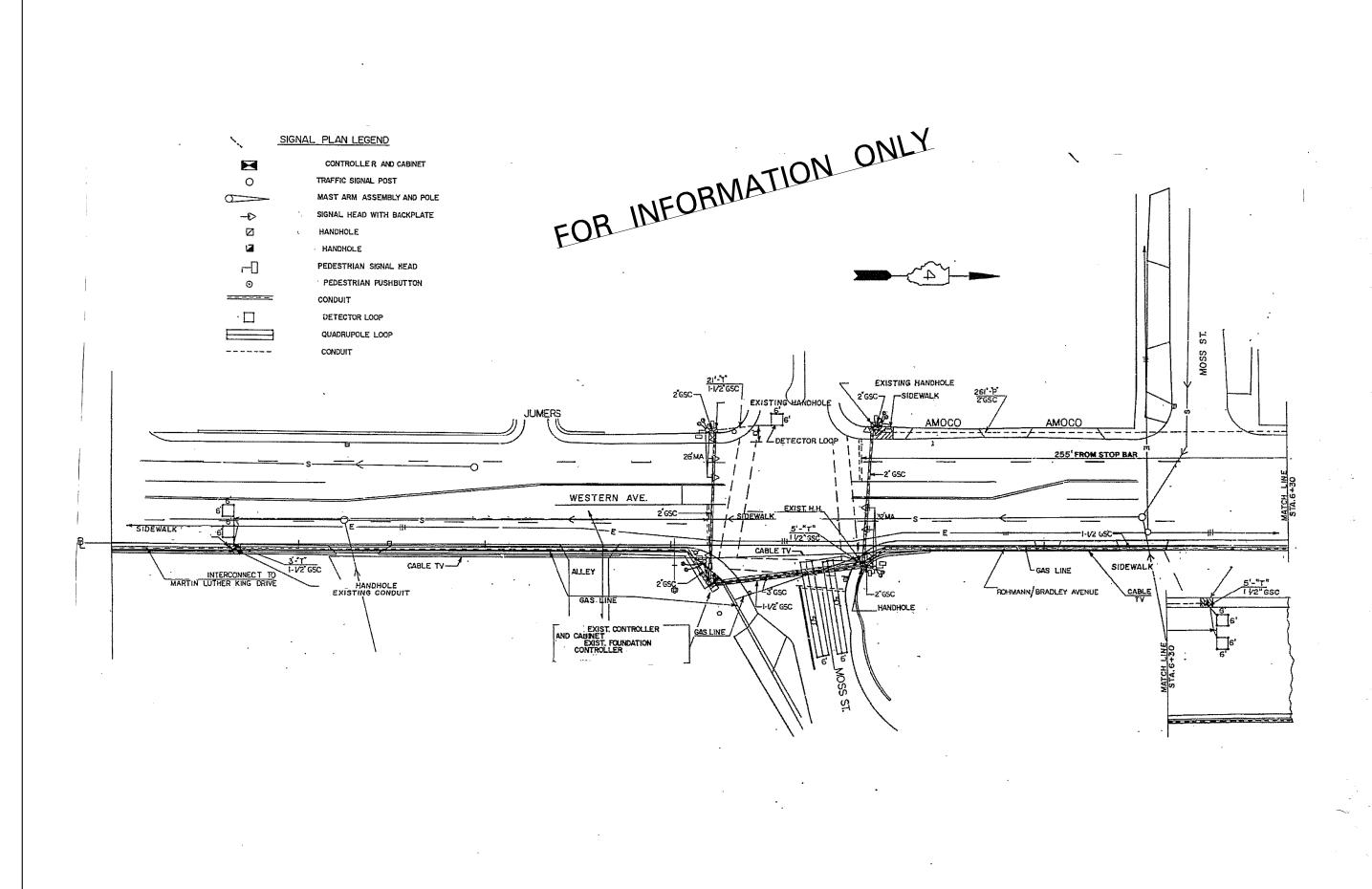
| .A.P 671 | SECTION: 9-I | COUNTY | TOTAL SHEETS | SHEET NO. |
|-----------|-----------------|--------|-----------------|--------------|
| RTE. IL 8 | CONTRACT: 68C66 | PEORIA | 15 | 7 |

| | | | | GRO | OVING FOR RECES | SSED PAVEMENT | MARKING | | |
|----------|----|--------|--------|----------|-----------------|---------------|------------|-------|---------|
| | | | | 5" | 5" | 5" | 9" | 25" | LETTERS |
| | | | LENGTH | | CENTER | | CROSSWALK | CROSS | AND |
| LOCATION | I | | | (DOUBLE) | LANE | (EDGE)+CL | +LEFT TURN | BAR | SYMBOLS |
| | | | FT | FT | FT | FT | FT | FT | SQ FT |
| | | | | | | | | | |
| 87+50 | ТО | 90+00 | 250 | | 625 | 625 | | | |
| 90+00 | ТО | 90+60 | 60 | 120 | 75 | 150 | | | |
| 90+60 | ТО | 90+80 | 20 | 40 | | 50 | | | |
| 90+80 | ТО | 91+90 | 110 | 220 | | 275 | 110 | 33 | 31.2 |
| 91+90 | ТО | 92+70 | 80 | | | | 460 | | |
| 92+70 | ТО | 93+70 | 100 | 200 | | 250 | 100 | 33 | 31.2 |
| 93+70 | ТО | 94+00 | 30 | 60 | | 75 | | | |
| 94+00 | ТО | 94+65 | 65 | 130 | | 163 | | | |
| 94+65 | ТО | 95+25 | 60 | 120 | | 150 | 60 | | 31.2 |
| 95+25 | ТО | 95+75 | 50 | | | | | | |
| 95+75 | ТО | 97+35 | 160 | | 400 | 400 | | | |
| 97+35 | ТО | 98+35 | 100 | 200 | 125 | 250 | | | |
| 98+35 | ТО | 98+60 | 25 | 50 | | 63 | | | |
| 98+60 | ТО | 99+45 | 85 | 170 | | 213 | 85 | 33 | 31.2 |
| 99+45 | ТО | 100+20 | 75 | | | | 400 | | |
| 100+20 | ТО | 101+10 | 90 | 360 | | 225 | | | |
| | | | | | | | | | |
| | | | | | | | | | |
| SUBTOTAL | | | | 1,670 | 1,225 | 2,888 | | | |
| TOTAL | | | | | 5,783 | | 1,215 | 99 | 125 |

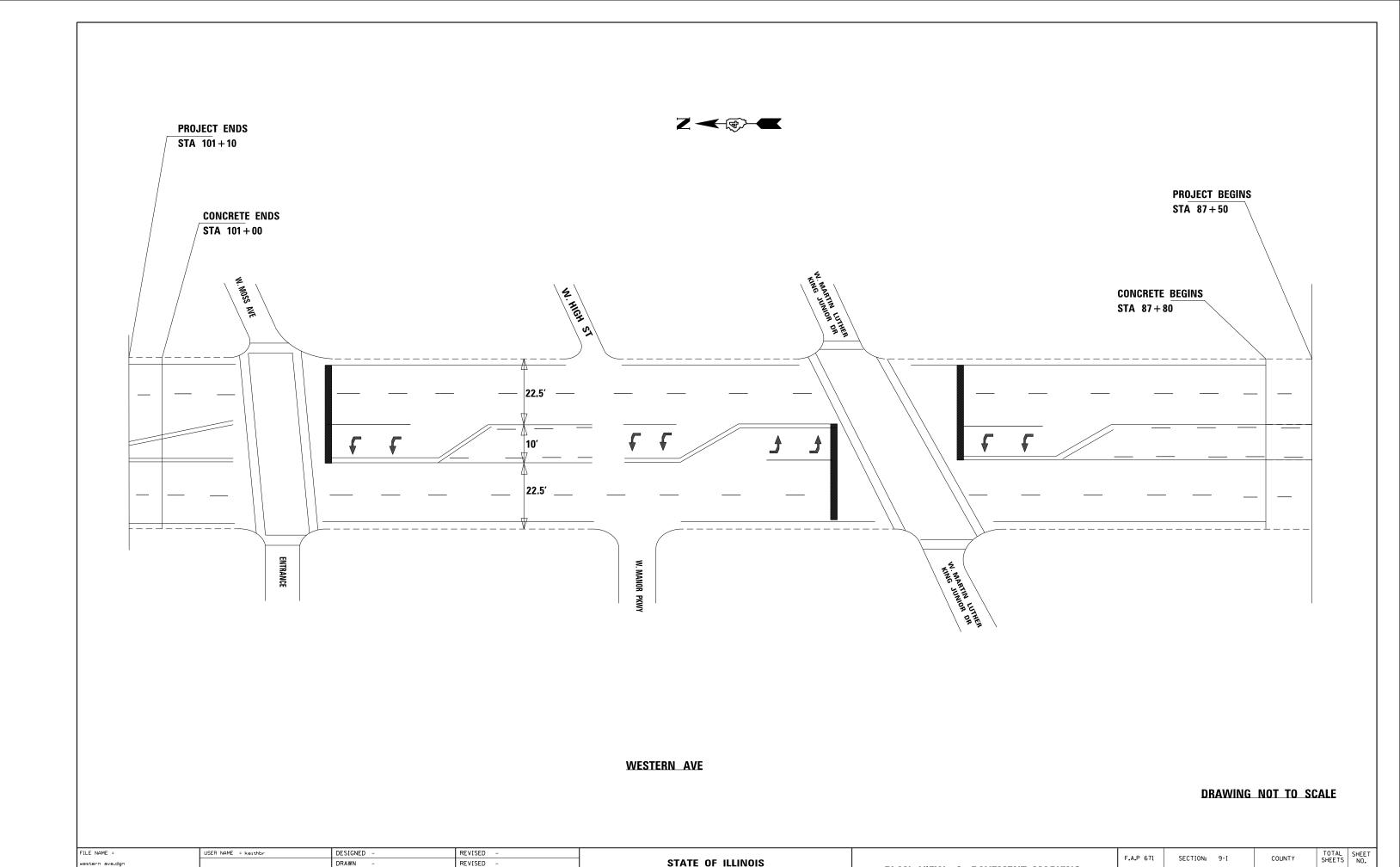
| | CHANGEABLE |
|----------------------------|------------|
| LOCATIONS | MESSAGE |
| | SIGN |
| | CAL MO |
| S.B. UNIVERSITY | 1 |
| S.B. FARMINGTON RD (IL8) | 1 |
| E.B. MARTIN LUTHER KING DR | 1 |
| N.B. WESTERN AVE | 1 |
| S.B. WESTERN AVE | 1 |
| | |
| TOTALS | 5 |

| FILE NAME = | USER NAME = keithbr | DESIGNED - | REVISED - |
|-----------------|-------------------------------|------------|-----------|
| western ave.dgn | | DRAWN - | REVISED - |
| | PLOT SCALE = 200.0000 ' / in. | CHECKED - | REVISED - |
| Default | PLOT DATE = 5/13/2015 | DATE - | REVISED - |





| FILE NAME = | USER NAME = keithbr | DESIGNED - | REVISED - | | DETECTOR LOOPS | FAP 671 SECTION: 9-1 | COUNTY | TOTAL SHEE |
|-----------------|------------------------------|------------|-----------|------------------------------|-------------------|---------------------------|---------|------------|
| western ave.dgn | | DRAWN - | REVISED - | STATE OF ILLINOIS | DETECTOR LOUPS | SECTION: 51 | CODIVIT | SHEETS NO. |
| | PLOT SCALE = 200.0000 '/ in. | CHECKED - | REVISED - | DEPARTMENT OF TRANSPORTATION | INFORMATION SHEET | RTF. II 8 CONTRACT: 68C66 | PEORIA | 15 16 |
| Default | PLOT DATE = 5/13/2015 | DATE - | REVISED - | | INFORMATION SHEET | 11121 12 0 | TEOMIA | |



STATE OF ILLINOIS
DEPARTMENT OF TRANSPORTATION

DRAWN

CHECKED -

PLOT SCALE = 200.0000 '/ in.

PLOT DATE = 5/13/2015

western ave.dgn

REVISED

REVISED

REVISED -

F.A.P 671

RTE. IL 8

PLAN VIEW & PAVEMENT MARKING

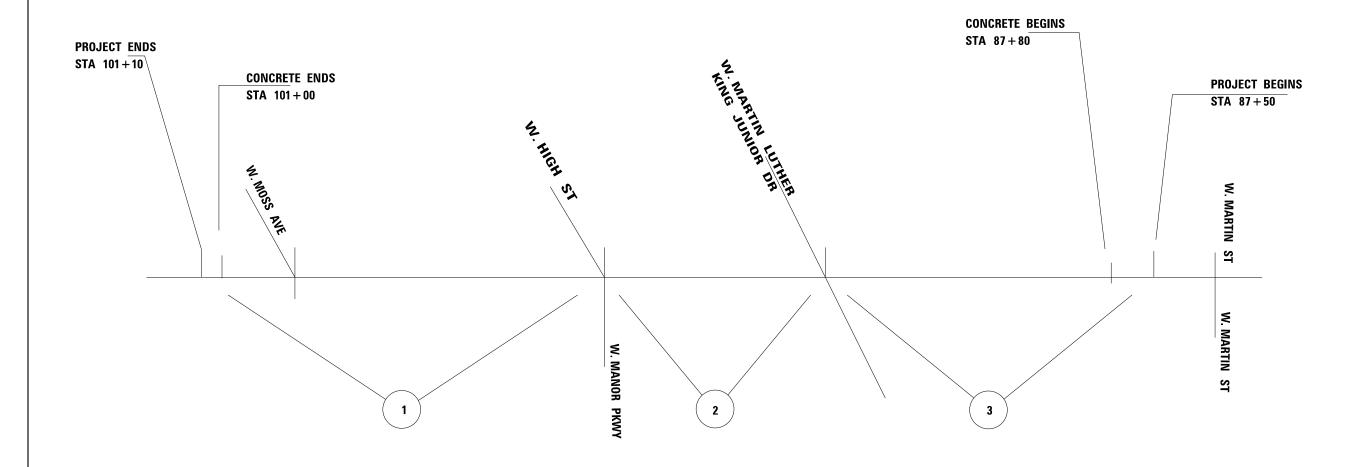
SECTION: 9-I

CONTRACT: 68C66

COUNTY

15



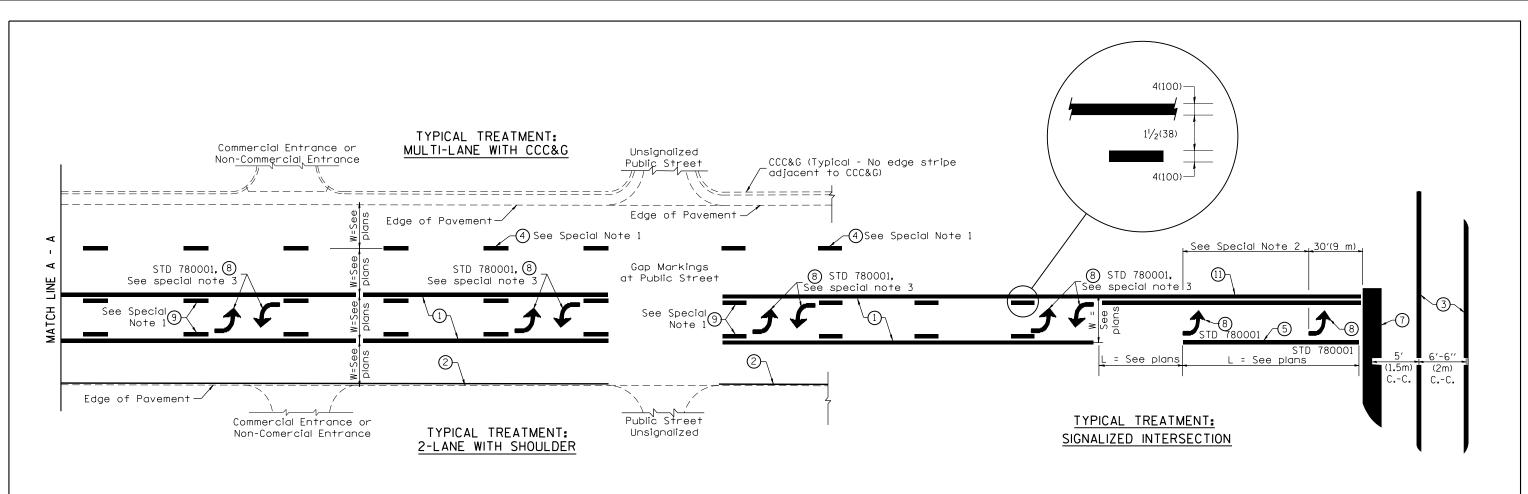


WESTERN AVE

DRAWING NOT TO SCALE

| FILE NAME = | USER NAME = keithbr | DESIGNED - | REVISED - | | | F.A.P 671 | SECTION: Q I | COLINTY | TOTAL SHEET |
|-----------------|-------------------------------|------------|-----------|--|---------------------------------|-----------|------------------|---------|-------------|
| western ave.dgn | | DRAWN - | REVISED - | STATE OF ILLINOIS DEPARTMENT OF TRANSPORTATION | LINE DIAGRAM & PATCHING UNITS | F.A.P 671 | SECTION: 9-1 | COUNTY | SHEETS NO. |
| | PLOT SCALE = 200.0000 ' / in. | CHECKED - | REVISED - | DEPARTMENT OF TRANSPORTATION | ENTE DIMENSION & FATORING SINTO | DTE TI O | CONTRACT: 68C66 | DEODIA | 15 12 |
| Default | PLOT DATE = 5/13/2015 | DATE - | REVISED - | | | KIL. IL O | CONTINACT: GOCGO | FEURIA | 10 12 |



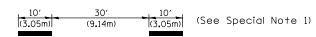


FLUSH PAVED MEDIAN: TWO-WAY LEFT TURN LANE WITH ONE-WAY LEFT TURN LANE AT SIGNALIZED INTERSECTION

TYPICAL PAVEMENT MARKING LEGEND

(Note: This is a District Standard Legend. Some elements may not apply to specific project.)


- 1) 4(100) Solid (Yellow)
- (2) 4(100) Solid (White)
- 3 2-6(150) Crosswalk @ 6'-6" (2m)min C.-C. (White)
 2-8(200) Crosswalk @ 6'-6" (2m)min C.-C. (White) (When traffic signals are present.)
- 4 6(150) Skip-Dash (White)



- (5) 8(200) Solid (White)
- (a) 12(300) Diagonal (White) (Item (b) is shown on Std. 780001)
- (7) 24(600) Stop Bar (White)
- 8 Letters & Arrows

(See Std. 780001 and Special Notes 2 & 3)

9 4(100) Skip-Dash (Yellow)



(1) (12(300) Diagonal (Yellow) (See Table A)

(11) 4(100) Double Solid (Yellow)

Table A) 45° (10) 45° (11) See Table A

SPECIAL NOTES

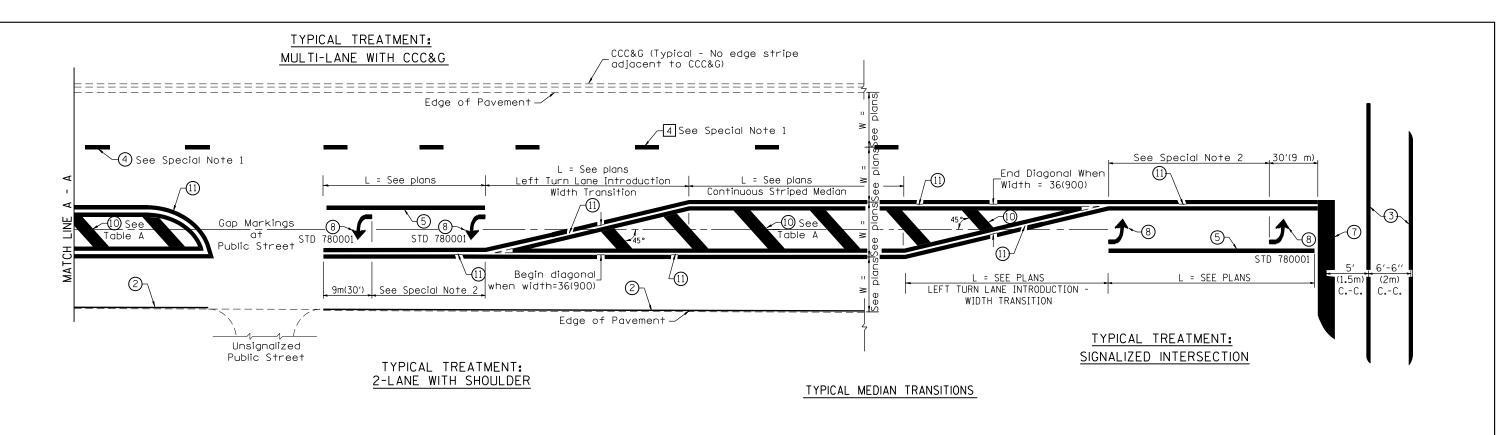
- Skip-Dash markings will be centered between both ends of city blocks and shall be placed in alignment transversly across the pavement.
- 2. The following shall apply to arrows located in one-way left turn lanes:
 - A. A minimum of two (2) arrows is required.
 - B. The maximum spacing between arrows is 80′ (24 m).
 - C. Arrows shall be evenly spaced if three (3) or more are required.
- 3. The following shall apply to arrow pairs located in two-way left turn lanes:
 - A. A minimum of two (2) arrow pairs is required.

 B. The maximum spacing between arrow pairs
 - B. The maximum spacing between arrow pairs is 200′ (61 m).
 - C. Arrow pairs shall be evenly spaced if three (3) or more are required.
 - D. The spacing between Bi Directional Left Turn Arrows is 33' (10 m).

GENERAL NOTES

- 1. Refer to State Standard 780001 for additional Pavement Markings including letters & arrows.
- See Plans for Pavement Markings adjacent to curbed islands and medians, and through lane reductions.

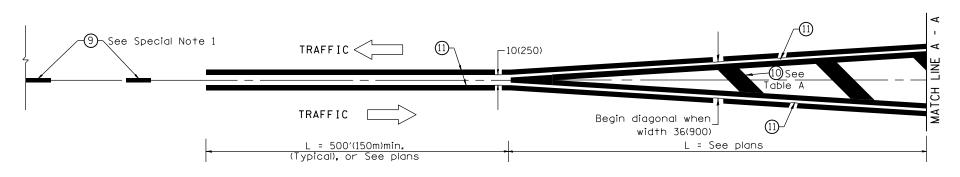
| 01-01-97 RENUM. F-8.03, NEW REVISION BOX | T.P. | 10-16-06 | REVISED TO 2007 SPEC. | | | F.A.P 671 | SECTION, Q-I | COUNTY | TOTAL | SHEET |
|--|------|----------|-----------------------|------------------------------|-------------------------------|-----------|-------------------|--------|--------|-------|
| 02-07-97 ADD BI DIRECTIONAL DIMENSION | J.A. | | | STATE OF ILLINOIS | TYPICAL PAVEMENT MARKINGS | 1.4.1 071 | SECTION: 9-1 | COUNTY | SHEETS | NO. |
| 10-97 CORRECT BI DIRECTIONAL DIMENSION | J.A. | | | DEPARTMENT OF TRANSPORTATION | TITICAL PAVEIVIENT IVIANNINGS | RTF II 8 | CONTRACT: 68C66 | PEORIA | 15 | 13 |
| 08-02 ADD CROSSWALK DMNS. WITH T.S. | M.A. | | | | | | CONTINUE TO COCCO | FEORIA | " | " |



FLUSH PAVED MEDIAN: RESTRICTED LEFT TURN LANE

TABLE A RECOMMENDED SPACING BETWEEN DIAGONAL LINES

| SPEED LIMIT RANGE | CONTINUOUS | CONTINUOU



MEDIAN INTRODUCTION - WIDTH TRANSITIONS

All dimensions are in inches (millimeters) unless otherwise noted.

INTERSECTION CHANNELIZATION

| | | STATE OF ILLINOIS | TYPIONI DAVENIENT MARRYINGO | F.A.P 671 | SECTION: 9-I | COUNTY | TOTAL SHEET: | _ SHEE |
|--|--|------------------------------|-----------------------------|-----------|-----------------|--------|-----------------|----------|
| | | DEPARTMENT OF TRANSPORTATION | TYPICAL PAVEMENT MARKINGS | RTE. IL 8 | CONTRACT: 68C66 | PEORIA | 15 | 12 |

STATE OF ILLINOIS

DEPARTMENT OF TRANSPORTATION

HOT MIX ASPHALT SURFACE REMOVAL (COLD MILLING)

NOT TO SCALE

04-20-98 REMOVED MILLING DETAIL FROM STANDARD

09-08-98 CORRECT NOTE LEADER PLACEMENT

10-16-06 REVISED TO 2007 SPEC.

J.A.

R.W.

TOTAL SHEET NO.

15

COUNTY

PEORIA

CONTRACT: 68C66