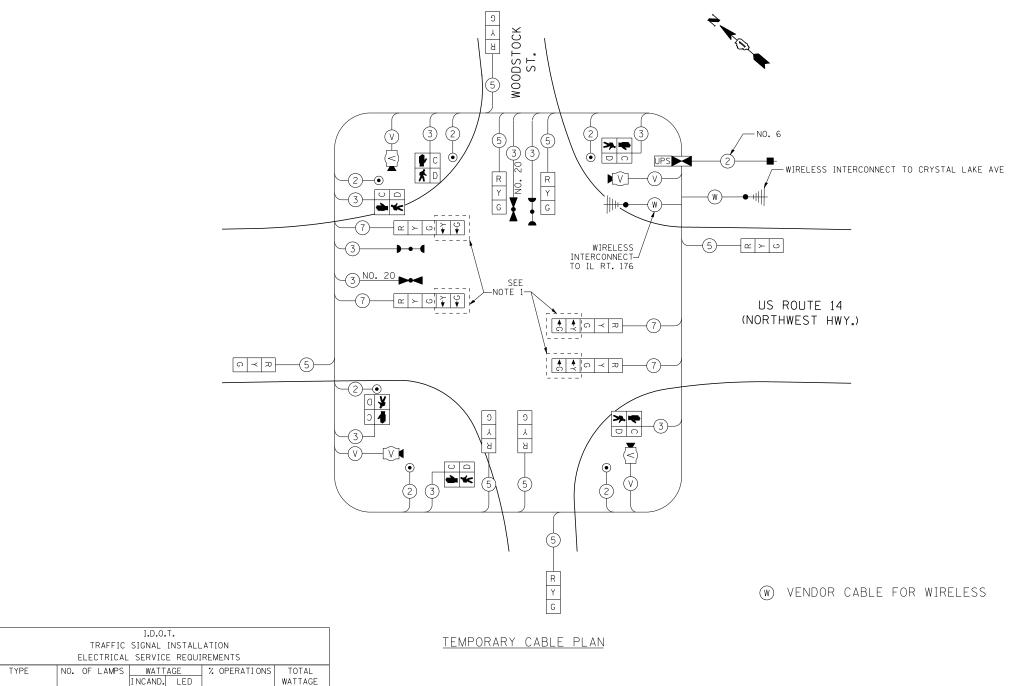
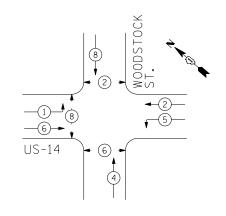


(YELLOW)

(GREEN)



TEMPORARY CONTROLLER SEQUENCE



## TEMPORARY PHASE DESIGNATION DIAGRAM

## **LEGEND**

**→ \*** DUAL ENTRY PHASE

**★** SINGLE ENTRY PHASE

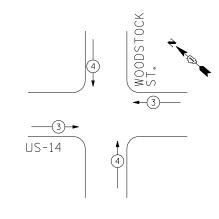
**₽** OVERLAP

→ (\*)— PEDESTRIAN PHASE

NUMBER REFERS TO ASSOCIATED PHASE

NOTES:
1. PHASES 1 AND 5 SHALL NOT BE ACTIVATED UNTIL LEFT-TURN LANES HAVE BEEN ESTABLISHED ON US RTE 14 DURING STAGE 1. THE CORRESPONDING LEFT-TURN ARROW SECTIONS SHALL BE BAGGED AND DEACTIVATED WHILE PHASES 1 AND 5 ARE

## TEMPORARY EMERGENCY VEHICLE PREEMPTION SEQUENCE



PROPOSED EMERGENCY VEHICLE PREEMPTORS		
EMERGENCY VEHICLE PREEMPTOR	3	4
MOVEMENT	<b>+</b>	# ↑

100 WEST WOODSTOCK ST CRYSTAL LAKE, ILLINOIS 60014

PHONE:

FILE NAME :

...\D162517-SHT-TS43.dgn

MIKE WIDHALM (815) 263-5624 COMED

CITY OF CRYSTAL LAKE

ENERGY SUPPLY: CONTACT:

NCAND. LED

17

25

15

12

25

100

150

0.50

0.25

0.25

0.10

1.00

1.00

135

135

135

12

90

100

150

USER NAME = rswanson DESIGNED -REVISED JW DRAWN AB REVISED CHECKED BS REVISED PLOT DATE = 10/11/2013 DATE 10/15/2013 REVISED

102

75

45

9.6

150

100

150

631.6

STATE OF ILLINOIS **DEPARTMENT OF TRANSPORTATION** 

TEMPORARY CABLE PLAN, PHASE DESIGNATION DIAGRAM, AND EMERGENCY VEHICLE PREEMPTION SEQUENCE US RTE. 14 AND WOODSTOCK ST. SCALE: NONE SHEET NO. OF SHEETS STA.

SECTION COUNTY MCHENRY 431 306 305 27R-3 CONTRACT NO. 62517