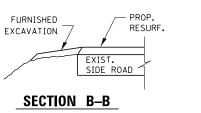
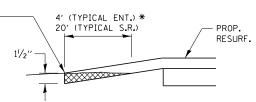


EDGE OF PROPOSED PAVEMENT OR HMA SHLD. MIN. 20' URBAN SEE DETAIL A SIDE ROADS PRIVATE & COMMERCIAL ENTRANCES

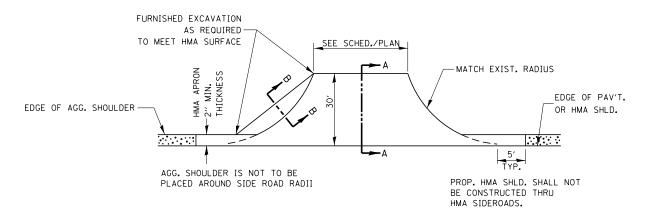
SECTION A-A DETAILS AT ENTRANCES & SIDE ROADS



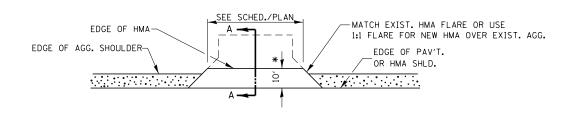
THE COST OF REMOVAL AT EXISTING HMA OR_
P.C.C. LOCATIONS SHALL BE PAID FOR PER
SO. YD. BY THE APPROPRIATE PAY ITEM.
REMOVAL AT THE EXISTING AGG. LOCATIONS
SHALL BE INCIDENTAL TO THE HMA. A-3
LOCATIONS SHALL BE FEATHER TAPERED.



DETAIL A



PLAN AT SIDE ROADS



PLAN AT PRIVATE & COMMERCIAL ENTRANCES

(DO NOT RESURFACE FIELD ENTRANCES)

* PROPOSED HMA RESURFACING AT PUBLIC EDUCATIONAL FACILITY ENTRANCES SHALL BE EXTENDED TO THE RIGHT-OF-WAY LIMITS.

FILE	NAME =	USER NAME = Schwankerg	DESIGNED -	REVISED -								F.A.P.	SECTION	COUNTY	CHEETS	SHEET NO.
c:\p	w_work\pwidot\schwankerg\d0256657\D	366752-sht-details.DGN	DRAWN -	REVISED -	STATE OF ILLINOIS	DETAILS					681	(113,114)RS-4	LIVINGSTON	18	15	
		PLOT SCALE = 100.0000 '/ in.	CHECKED -	REVISED -	DEPARTMENT OF TRANSPORTATION								CONTRACT		6752	
		PLOT DATE = 6/6/2014	DATE -	REVISED -		SCALE: SHEET NO. OF SHEETS			SHEETS	STA.	TO STA.	ILLINOIS FED. AID PROJECT				