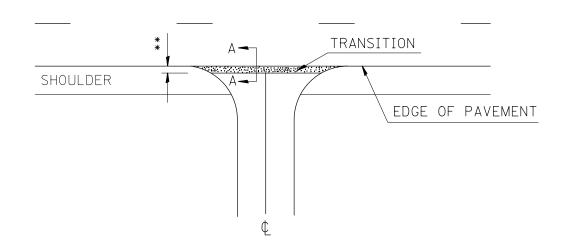


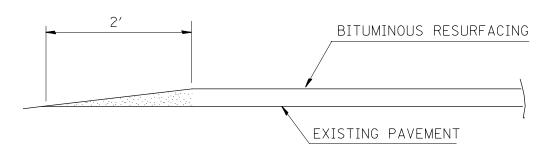
TRANSITION DETAIL SECTION A-A BUTT-JOINT ADDITION



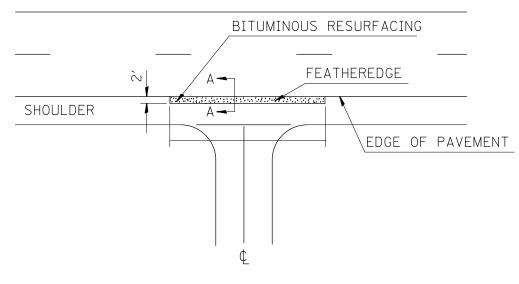
SIDEROAD DETAIL

*EOP	**TOTAL
ELEVATION	TRANSITION
CHANGE	LENGTH
3/4′′	3.5′
1′′	5′
1-1/2′′	7.5′
2′′	10′
2-1/2"	12.5′
3′′	15′
3-1/2′′	17.5′
4′′	20′
4-1/2"	22.5′
5′′	25′
5-1/2′′	27.5′
6′′	30′

NOTE:
WHERE THE HMA TRANSITION IS MATCHING
INTO AN EXISTING HMA SIDE ROAD
SURFACE, A MILLED BUTT JOINT SHALL
BE CONSTRUCTED WITHIN THE LIMITS
OF THE TOTAL TRANSITION LENGTH
ON THE LOCAL ROUTE.



FEATHEREDGE DETAIL
SECTION A-A



ENTRANCE DETAIL

									*FAP 805/FAS 795					
FILE NAME =	USER NAME = conoverpj	DESIGNED -	REVISED -						F.A.	SECTIO	ON	COUNTY	TOTAL S	SHEE
c:\pw_work\pwidot\conoverpj\d0374170\d8	'6g93-sht-details.dgn	DRAWN -	REVISED -	STATE OF ILLINOIS	SIDEROAD & ENTRANCE DETAILS				*	(61-1-1,101,1	102)RS-1	MARION	25	23
	PLOT SCALE = 100.0000 '/ in.	CHECKED -	REVISED -	DEPARTMENT OF TRANSPORTATION							CONTRACT NO. 76G93			
PL	PLOT DATE = 5/7/2014	DATE -	REVISED -	SCA	SCALE:	SHEET NO. 1 OF 1 SHEETS	STA.	TO STA.	FED. ROAD	DIST. NO. IL	LLINOIS FED. AID			