


Site Plan – Total Site 3.0 Acres

SCALE

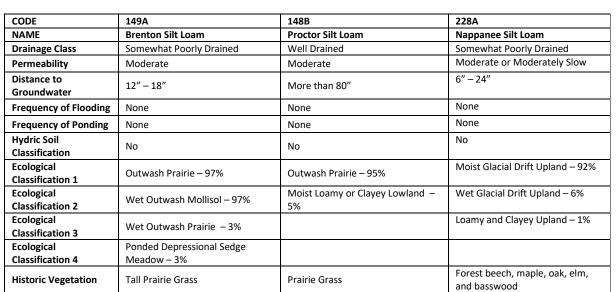
1000 Feet



1941 Aerial Photo

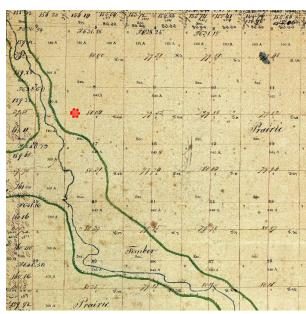


USGS Soil Map (Soil Description Table Below)





2015 Aerial Photo



1821 Historic Vegetation Map

## Three Rivers Rest Area EB 0025-21-GRUN

I-80 EB, MM 117.1 East of Morris, IL 60450

County: Grundy (41.431394, -88.345367)
Team Section: 351 - Morris

Drawn By: Andy Stahr

Site Plan



Approximate Property Line



Topographic Contour Lines (10' Intervals)



Soil Type Divider Lines



Prairie Areas – 2.5 Acres



Savanna Areas – 0.5 Acres



02/28/2024



District 3 – 700 E Norris Drive, Ottawa, IL 61350 Bureau of Operations – (815) 434-8445