08-04-2023 LETTING ITEM 053

STATE OF ILLINOIS DEPARTMENT OF TRANSPORTATION

FOR INDEX OF SHEETS, SEE SHEET NO. 2

Ο

Ο

Ο

Ο

TRAFFIC DATA

2021 ADT = 16800 (ACTUAL) 2023 ADT = 17200 (ESTIMATED) 2043 ADT = 21800 (ESTIMATED) SU = 1.9% MU = 1.8%

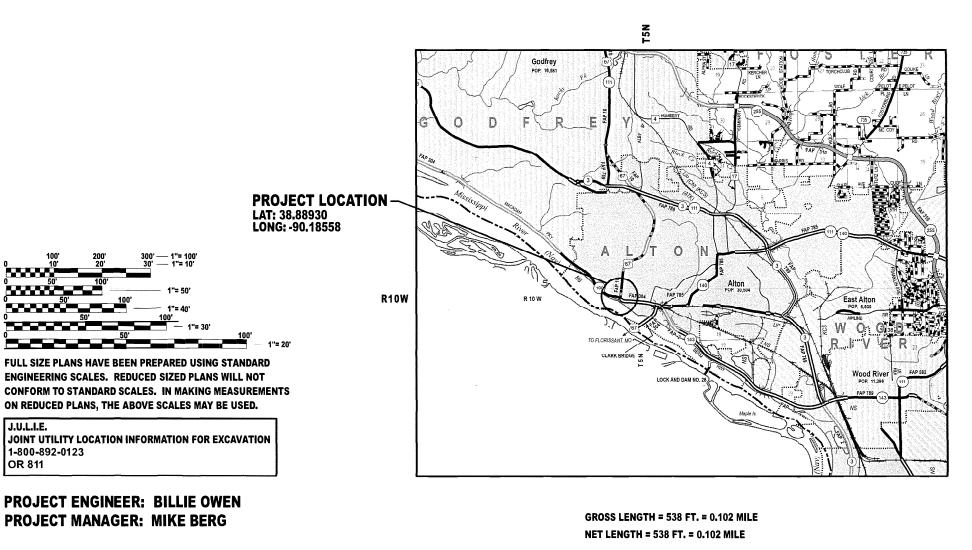
PROPOSED **HIGHWAY PLANS**

FAP ROUTE 304 (US 67) SECTION 406N-1 PROJECT NHPP-8H4D(252) **INTERSECTION IMPROVEMENT MADISON COUNTY**


Ν

(8)

C-98-122-22











D-98-090-22

REV. - MS

INDEX OF SHEETS

- COVER 1
- 2 HIGHWAY STANDARDS, GENERAL NOTES, & COMMITMENTS
- 3-4 SUMMARY OF QUANTITIES
- 5 TYPICAL SECTIONS
- SCHEDULE OF QUANTITIES 6
- 7 REMOVAL SHEET
- PLAN & PAVEMENT MARKING SHEET 8
- ELEVATIONS AND DETAILS SHEET 9

HIGHWAY STANDARDS

000001-08	STANDARD SYMBOLS, ABBREVIATIONS AND PATTERNS
001006	DECIMAL OF AN INCH AND OF A FOOT
442101-09	CLASS B PATCHES
604051-04	FRAME AND GRATE TYPE 11
604001-05	FRAME AND LIDS TYPE 1
606001-08	CONCRETE CURB TYPE B AND COMB. CONCRETE CURB AND GUTTER
701601-09	URBAN LANE CLOSURE, MULTILANE WITH NONTRAVERSABLE MEDIAN
701901-08	TRAFFIC CONTROL DEVICES
720006-04	SIGN PANEL ERECTION DETAILS
782001-01	CURB REFLECTORS
420001-10	PAVEMENT JOINTS
420701-03	PAVEMENT WELDED WIRED REINFORCEMENT
606301-04	PCC ISLANDS AND MEDIANS
780001-05	TYPICAL PAVEMENT MARKINGS

GENERAL NOTES

1. UTILITIES KNOWN TO HAVE FACILITIES WITHIN THE PROJECT AREA:

	ABOVE GROUND	BELOW GROUND
CHARTER COMMUNICATIONS, INC.	Х	Х
AT&T ILLINOIS	Х	Х
ILLINOIS AMERICAN WATER CO.		Х
AMEREN ILLINOIS	Х	Х
CITY OF ALTON (SANITARY)		Х
CITY OF ALTON (LIGHTING)	Х	Х
WOOD RIVER DRAINAGE AND LEVEE DISTRICT		Х

2. THE RESIDENT ENGINEER SHALL VERIFY THE EXISTENCE OF HIGHWAY LIGHTING, INTELLIGENT TRANSPORTATION SYSTEMS (I.T.S.) UTILITIES, AND/OR ELECTRICAL CABLES ASSOCIATED WITH TRAFFIC SIGNALS WITHIN THE PROJECT LIMITS. IF ANY OF THESE EXIST WITHIN THE PROJECT LIMITS, AND IF THESE ITEMS REQUIRE LOCATING, THE CONTRACTOR SHALL BE DIRECTED TO DO SO ACCORDING TO SECTION 803 OF THE STANDARD SPECIFICATIONS. THIS WORK SHALL BE PAID FOR ACCORDING TO ARTICLE 109.04 OF THE STANDARD SPECIFICATIONS.

3. THE CONTRACTOR SHALL PROVIDE POSITIVE AND ADEQUATE DRAINAGE AT ALL TIMES.

4. ALL ELEVATIONS REFER TO THE USGS MEAN SEA LEVEL DATUM.

5. FOUR CHANGEABLE MESSAGE SIGNS SHALL BE PROVIDED FOR THIS CONTRACT, THEY SHALL BE PLACED TWO WEEKS PRIOR TO ANY LANE CLOSURE. THE EXACT LOCATIONS SHALL BE DETERMINED BY THE ENGINEER. 6. THE DEPARTMENT STRONGLY ENCOURAGES THE PRIME CONTRACTOR AND THEIR APPROVED

FEDERALLY FUNDED HIGHWAY CONSTRUCTION CAREERS TRAINING PROGRAM (HCCTP) TO HELP MEET WORKFORCE AND TRAINEE GOALS. THIS PROGRAM ISTRAINING MINORITIES, WOMEN AND DISADVANTAGED INDIVIDUALS IN HIGHWAY CONSTRUCTION-RELATED SKILLS, E.G., MATH FOR THE TRADES, JOB READINESS, TECHNICAL SKILLS COURSEWORK (CARPENTRY, CONCRETE FLATWORK, BLUEPRINT READING, SITE PLANS, SITE WORK, TOOLS USE, ETC.) AND OSHA 10 HOUR CERTIFICATION, TO PREPARE THEM FOR A CAREER IN THE HIGHWAY CONSTRUCTION TRADES, GRADUATES ARE WELL-TRAINED AND READY TO BECOME PRODUCTIVE ENTRY-LEVEL CONSTRUCTION WORKERS.

7. NO OVERNIGHT LANE CLOSURES WILL BE PERMITTED.

COMMITMENTS

ALL LANES OF US 067 SHALL BE OPEN TO TRAFFIC DURING THE 2024 SOLAR ECLIPSE FROM 7:00 A.M. ON SATURDAY APRIL 6 2024 THOUGH 10:00 P.M ON MONDAY APRIL 8, 2024

USER NAME =	DESIGNED -	REVISED	INDEX, STANDARDS,				F.A.P.	SECTION	COUNTY	TOTAL	SHEET		
	DRAWN	REVISED	STATE OF ILLINOIS GENERAL NOTES & COMMITMENTS			304	406N-1	MADISON	9	2			
PLOT SCALE = 0.16666633 ' / in.	CHECKED	REVISED	DEPARTMENT OF TRANSPORTATION		DEPARTMENT OF TRANSPORTATION GENERAL NOTES & COMMITMENTS			3	· · ·		CONTRAC	T NO. 76R4	47
 PLOT DATE = 5/11/2023	DATE	REVISED	s	SCALE: 1"=50'	SHEET 1 OF 1 SHEE	TS STA+	TO STA+		ILLINOIS FE	D. AID PROJECT			

SUB-CONTRACTORS TO HIRE MINORITY, WOMEN AND DISADVANTAGED INDIVIDUALS FROM ITS CONTACT THE DISTRICT 8 EEO OFFICE AT 618-346-3360 AND/OR THE HCCTP COORDINATOR AT 618-874-6528 TO LEARN MORE ABOUT THE PROGRAM AND FOR ASSISTANCE IN MEETING WORKFORCE AND TRAINEE GOALS.

REV. SK

80% FED

20% STATE

I	CONSTR.	CODE

				ROADWAY
CODE			TOTAL	0005
NO.	ITEM	UNIT	QUANTITY	URBAN
10200800	AGGREGATE SURFACE COURSE, TYPE B	TON	24	24
44000500	COMBINATION CURB AND GUILER REMOVAL	FOOT	197	197
44200050	WELDED WIRE REINFORCEMENT	SQ YD	184	184
44200964	CLASS B PATCHES, TYPE IV, 9 INCH	SQ YD	184	184
44201298	DOWEL BARS 1 1/4"	EACH	100	100
44213200	SAW CUTS	FOOT	394	394
44213204	TIE BARS 3/4"	EACH	120	120
60255500	MANHOLES TO BE ADJUSTED	EACH	1	1
		EACH	1	1
60403700	LIDS, TYPE 1, OPEN LID	EACH	1	1
60404800	FRAMES AND GRATES, TYPE 11	EACH	1	1
60605900	COMBINATION CONCRETE CURB AND GUTTER, TYPE B-9.12	FOOT	383	383
60618300	CONCRETE MEDIAN SURFACE, 4 INCH	SQ FT	740	740
57100100	MODULIZATION		1	1
0/100100	MOBILIZATION	L SUM	1	T
70102630	TRAFFIC CONTROL AND PROTECTION, STANDARD 701601	L SUM	1	1

CODE NO .	ITEM
70103815	TRAFFIC CONTROL SURVEILLANCE
70107025	CHANGEABLE MESSAGE SIGN
70300100	SHORT TERM PAVEMENT MARKING
70300150	SHORT TERM PAVEMENT MARKING REMOVAL
70300221	TEMPORARY PAVEMENT MARKING - LINE 4" - PAI
70300261	TENPORARY PAVEMENT MARKING - LINE 12" - PA
72400710	RELOCATE SIGN PANEL - TYPE 1
78001110	PAINT PAVEMENT MARKING - LINE 4"
78001150	PAINT PAVEMENT MARKING - LINE 12"
70200020	
78200020	CUPB REFLECTORS
89502380	REMOVE EXISTING HANDHOLE
X0350810	BOLLARD REMOVAL
X4402020	CONCRETE MEDIAN SURFACE REMOVAL
X4403300	CONCRETE MEDIAN REMOVAL

* SPECIALTY ITEM

80% FED

20% STATE

			CONSTR: CODE
			ROADWAY
		TOTAL	0005
	UNIT	QUANTITY	URBAN
	CAL DA	14	14
	CAL DA	56	56
	FOOT	68	68
	SQ FT	23	23
г	FOOT	538	538
١T	FOOT	206	206
	SQ FT	5	5
	FOOT	538	538
	FOOT	206	206
	EACH	10	10
	EACH	1	1
	EACH	6	6
	SQ FT	413	413
	SQ FT	152	152
		1	

			SECT	TION		COUNTY	TOTAL SHEETS	SHEET NO.
UANTITIES		304	406N-1			MADISON	9	3
						CONTRACT	NO. 76R	47
TS STA+	TO STA+	ILLINOIS FED. AID PROJECT						

80% FED

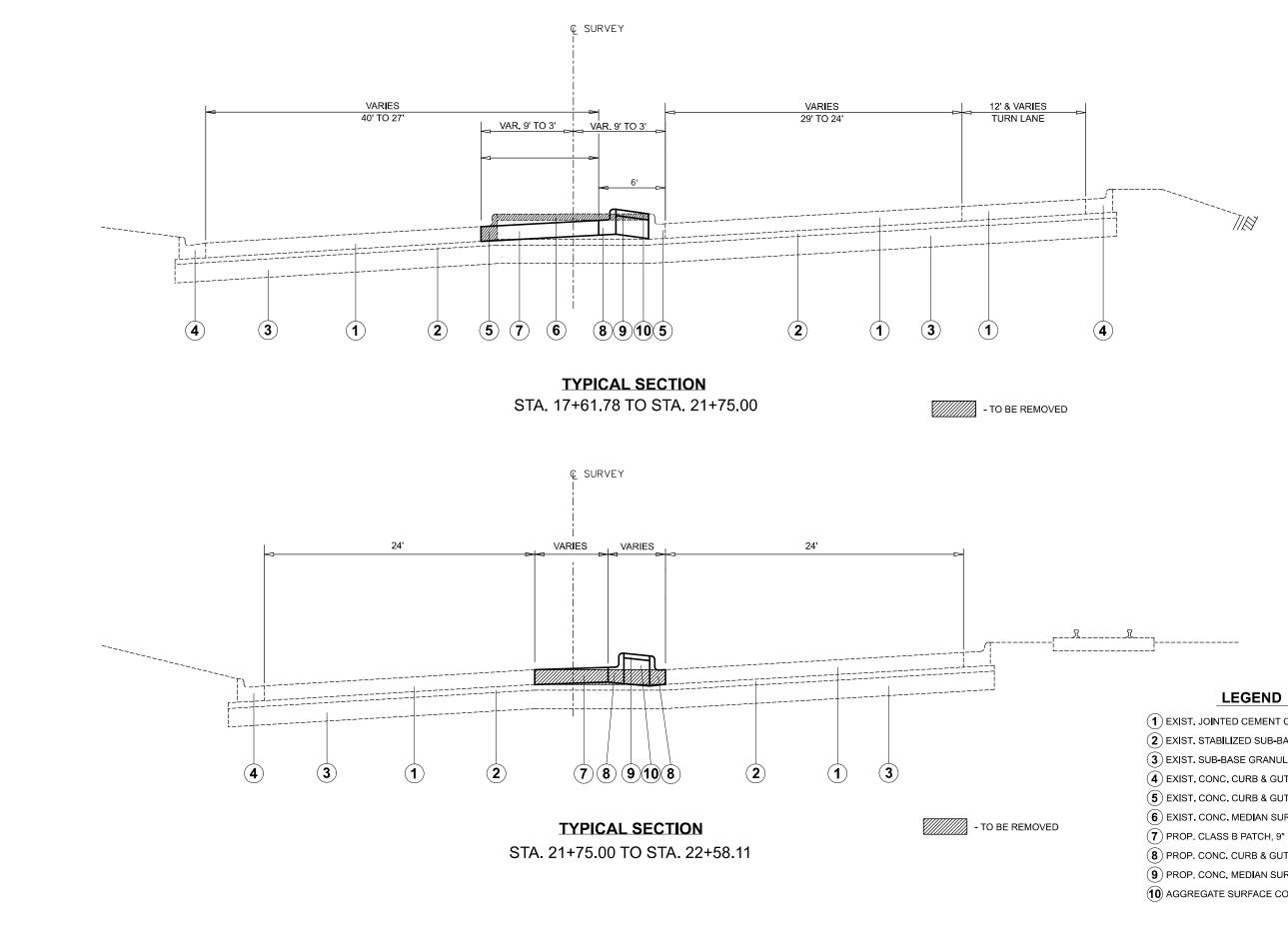
20% STATE

CONSTR. CODE

				ROADWAY
CODE			TOTAL	0005
NO.	ITEM	UNIT	QUANTITY	URBAN
X6050500	REMOVE FRAME AND GRATES, SPECIAL	EACH	1	1
X6350120	DELINEATOR REMOVAL	EACH	23	23

ODELN.	
:: \$M	
NODEL ILE N	

USER NAME =	DESIGNED	REVISED					F.A.P. SECTION	COUNTY TOTAL SHEET
	DRAWN	REVISED	STATE OF ILLINOIS SUMMARY OF QUANTITIES DEPARTMENT OF TRANSPORTATION		SUMMARY OF QUANTITIES	304 406N-1	MADISON 9 4	
PLOT SCALE = 0.16666633 ' / in.	CHECKED	REVISED				CONTRACT NO. 76R47		
PLOT DATE = 5/11/2023	DATE	REVISED		SCALE: 1"=50'	SHEET 2 OF 2 SHEETS STA+ TO STA+	ILLINOIS FED.	AID PROJECT	



USER NAME =	DESIGNED	REVISED					
	DRAWN	REVISED	STATE OF ILLINOIS		T	YPICA	L SEC
PLOT SCALE = 0.16666633 '/ in.	CHECKED	REVISED	DEPARTMENT OF TRANSPORTATION				
PLOT DATE = 5/11/2023	DATE	REVISED		SCT#15992	SHEET 1	OF 1	SHEET

LEGEND

- (1) EXIST. JOINTED CEMENT CONCRETE PAVEMENT, 9"
- (2) EXIST. STABILIZED SUB-BASE, 4"
- (3) EXIST. SUB-BASE GRANULAR MATERIAL, TYPE A 12"
- (4) EXIST. CONC. CURB & GUTTER, TYPE B 6.24
- (5) EXIST. CONC. CURB & GUTTER, TYPE B 9.12
- (6) EXIST. CONC. MEDIAN SURFACE, 4"
- (8) PROP. CONC. CURB & GUTTER, TYPE B 9.12
- (9) PROP. CONC. MEDIAN SURFACE, 4"
- (10) AGGREGATE SURFACE COURSE, TYPE B

CTIONS		SECT	TION	COUNTY	TOTAL SHEETS	SHEET NO.
		406	406N-1		9	5
				CONTRACT	NO. 76	R47
ETS STA. <u>+</u> TO STA.	+		ILLINOIS FED. A	ID PROJECT		

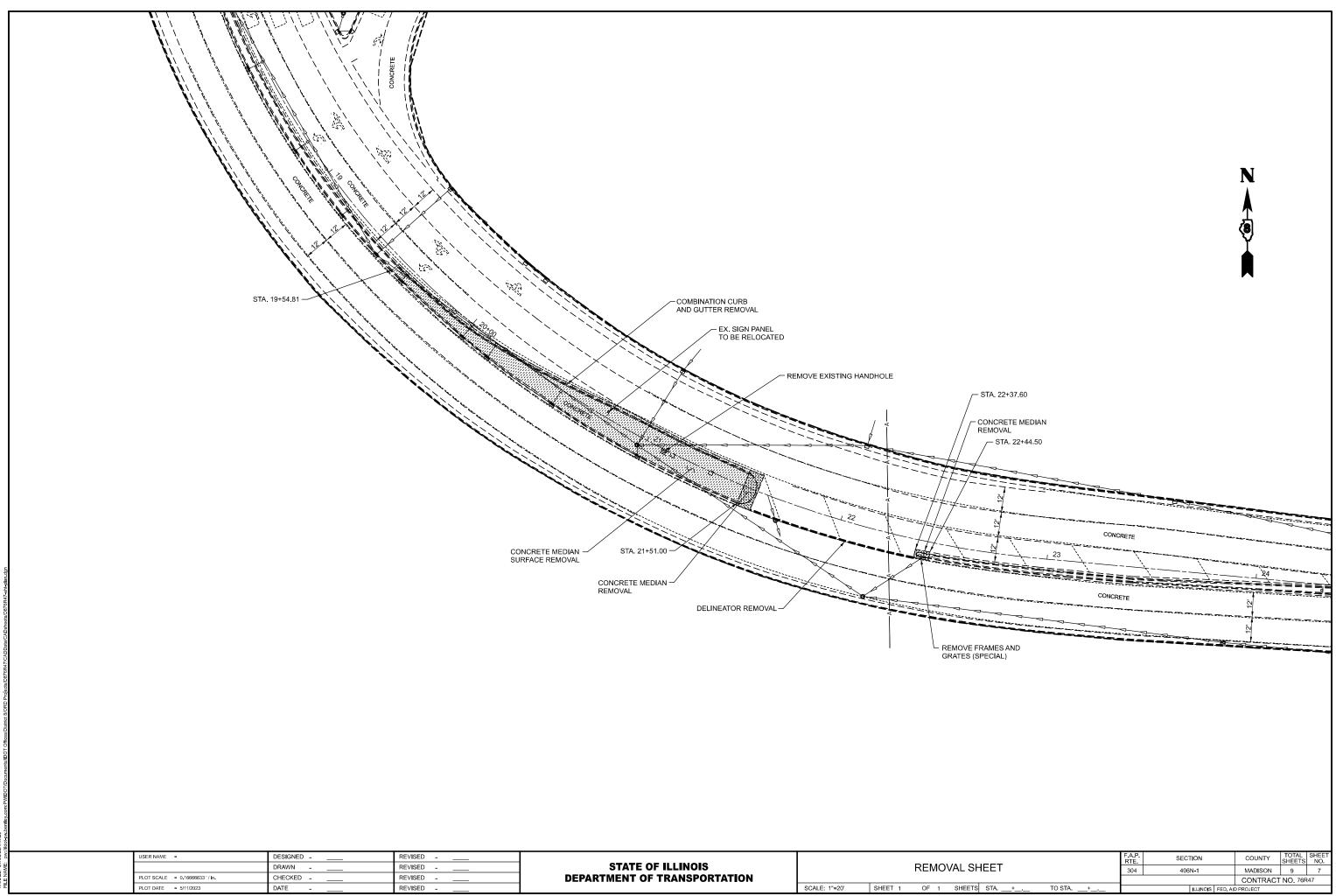
				REMOV	AL SCHEDULE				
LOCATION		DN	COMB. CURB AND GUTTER REMOVAL	CONCRETE MEDIAN SURFACE REMOVAL	CONCRETE MEDIAN REMOVAL	REMOVE EXIST. HANDHOLE	BOLLARD REMOVAL	DELINEATOR REMOVAL	REMOVE FRAMES AND GRATES (SPECIAL)
STA.	STA. TO STA		FOOT	SQ FT	SQ FT	EACH	EACH	EACH	EACH
19+54.81	9+54.81 TO 21+58.11		197	413			6		
	21+10.00					1			
21+51.00 TO 21+58.11		21+58.11			125				
21+58.11	21+58.11 TO 22+44.50							23	
	22+37.00				27				1
	TOTAL		197	413	152	1	6	23	1

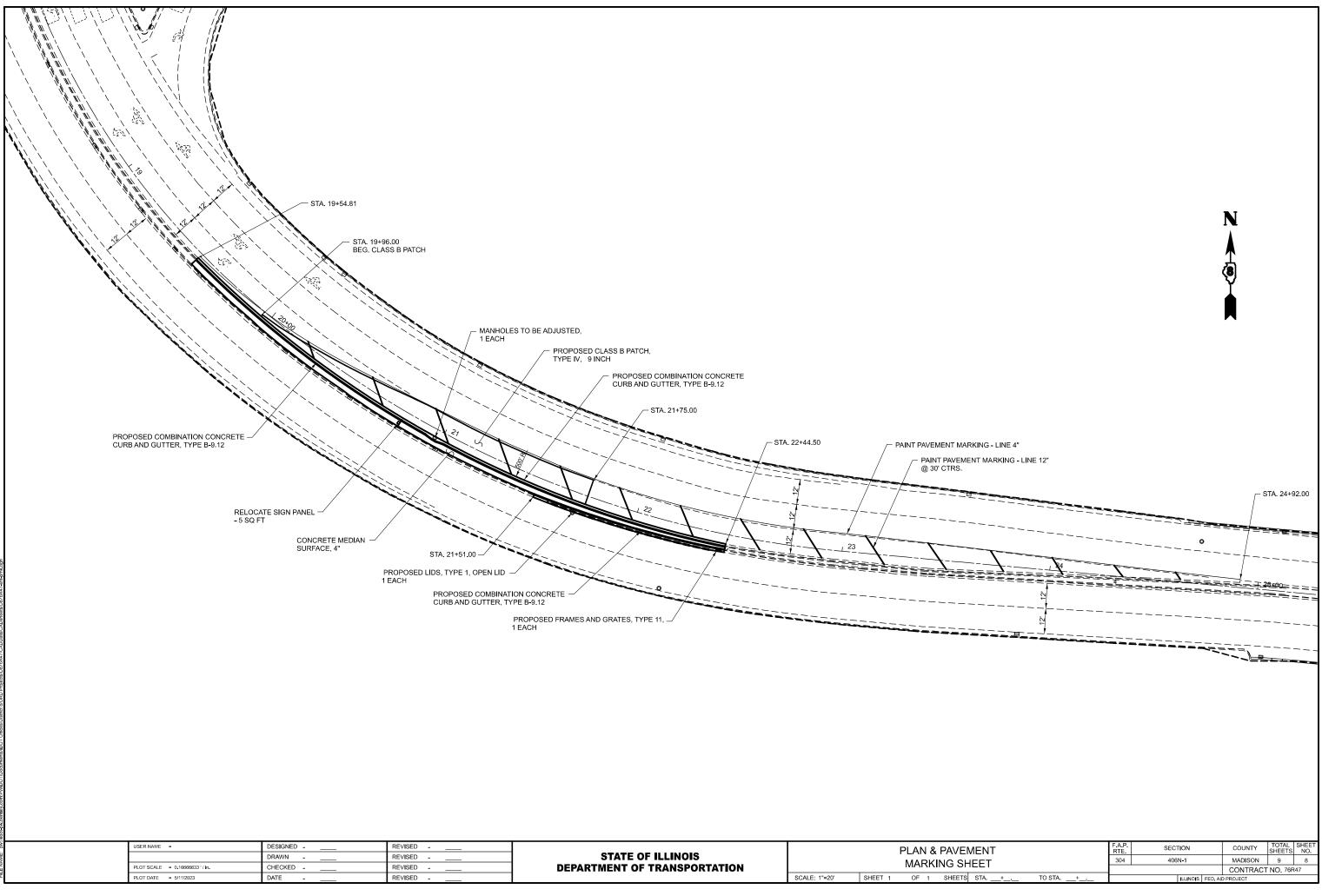
PAVEMENT MARKING SCHEDULE									
LOCATION			PAINT/T	EMPORARY	SHORT-TERM	SHORT-TERM			
			4" LINE	12" LINE	PAVEMENT	PAVEMENT			
			YELLOW SOLID	YELLOW SOLID	MARKING	MARKING REMOVAL			
STA.	то	STA.	FOOT	FOOT	FOOT	SQFT			
19+54.81	ТО	24+92.00	538	206	68	23			
-	ΓΟΤΑΙ	L	538	206	68	23			

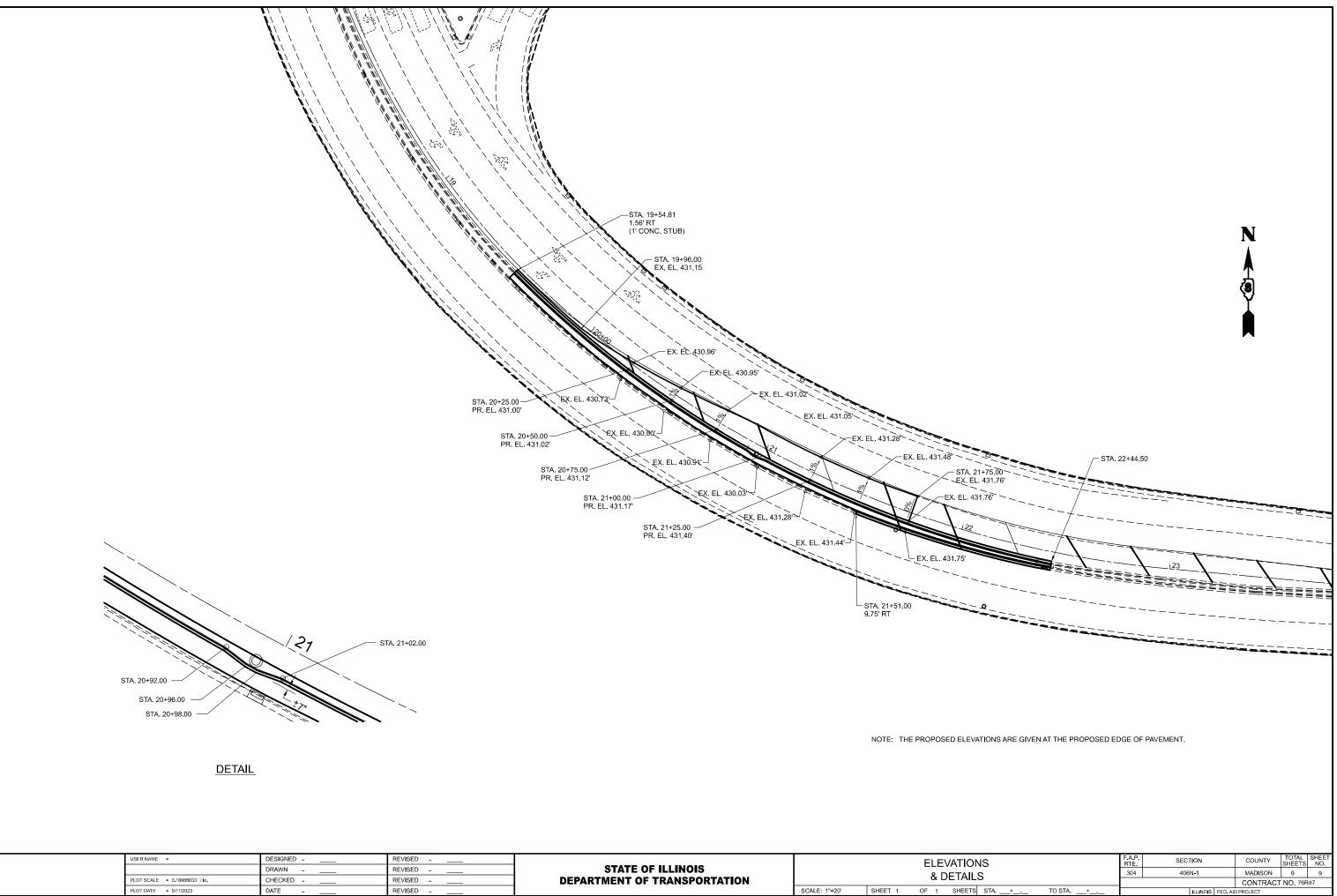
PATCHING SCHEDULE										
			CLASS B PATCH, TYPE-IV, 9"	WELDED WIRE REINFORCEMENT	SAW CUTS	DOWEL BARS 1 1/4"	TIE BARS 3/4"			
STA.	ТО	STA.	SQ YDS	SQ YDS	FOOT	EACH				
19+96.00	10	21+/5.00	184	184	394	100	120			
	TOTA	AL	184	184	394	100	120			

PROPOSED MEDIAN SCHEDULE									
LOCATION		EB\WB	COMB. CONCRETE CURB & CONCRETE ME GUTTER, TYPE B-9.12 SURFACE,		AGGREGATE SURFACE COURSE, TYPE B	CURB REFLECTORS			
			FOOT	SQ FT	TON	FACH			
19+54.81	22+44.50	WB	289.5	740.0	24.0	7			
21+51.00	-51.00 22+44.50		93.5	740.0	24.0	2			
ТОТ	TOTAL		383	740	24	10			

USER NAME =	DESIGNED	REVISED	STATE OF ILLINOIS DEPARTMENT OF TRANSPORTATION		F.A.P. RTE	SECTION	COUNTY TOTAL SHEE	.T
	DRAWN	REVISED		SCHEDULES	304	406N-1	MADISON 9 6	-
PLOT SCALE = 0.16666633 ' / in.	CHECKED	REVISED		DEPARTMENT OF TRANSPORTATION				-
PLOT DATE = 5/11/2023	DATE	REVISED		SCALE: 1"=50' SHEET 1 OF 1 SHEETS STA+ TO STA+	CONTRACT NO. 76R			
								_







ELNAME\$	//ildot-pw.bentley.co	
Ö	:wd	
L: \$N	NAME:	
MODE	FILE N	

USER NAME =	DESIGNED	REVISED				ELE\	VATIONS
	DRAWN	REVISED	STATE OF ILLINOIS				
PLOT SCALE = 0.16666633 ' / in.	CHECKED	REVISED	DEPARTMENT OF TRANSPORTATION			άD	ETAILS
PLOT DATE = 5/11/2023	DATE	REVISED		SCALE: 1"=20'	SHEET 1	OF 1	SHEETS S