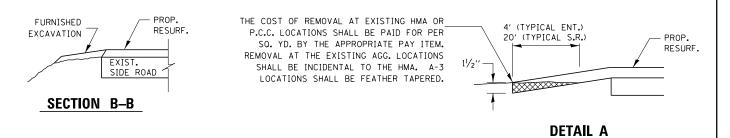
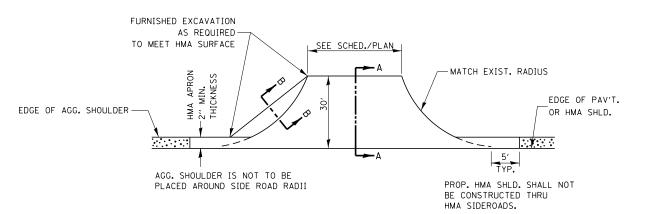
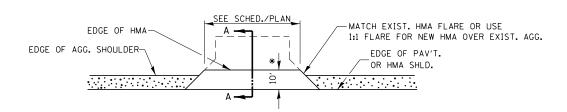
MIN. 30' RURAL OR HMA SHLD. MIN. 20' URBAN SEE DETAIL A SIDE ROADS PRIVATE & COMMERCIAL ENTRANCES SECTION A-A DETAILS AT ENTRANCES & SIDE ROADS





PLAN AT SIDE ROADS



PLAN AT PRIVATE & COMMERCIAL ENTRANCES

(DO NOT RESURFACE FIELD ENTRANCES)

| | SAW CUT (INCIDENTAL) | |
|------------------------|--|----------------------|
| | REMOVE BY UNIFORM CUT (REMOVAL INCIDENTAL TO MILLING OPERATIONS) | _EXISTING SURFACE |
| DIRE HMA SURF. | ECTION OF | |
| HMA SURFACE REMOVAL | ROUNDED EDGE FROMMILLING OPERATIONS | |

NOTE:

WHEN MILLING OPERATIONS PRODUCE A ROUNDED EDGE, THEN A SAW CUT SHALL BE USED TO MANUFACTURE A PERPENDICULAR EDGE AS SHOWN IN THE DETAIL. THE ENGINEER SHALL BE THE SOLE JUDGE CONCERNING THE USE OF THIS DETAIL

HMA DETAIL AT BUTT JOINTS

| FILE NAME = | USER NAME = carpenterdj | DESIGNED - | REVISED - | | | | | DETA | All S | | F.A.P. | SECTION | | TOTAL SHEET |
|--|-------------------------------|------------|-----------|------------------------------|---------|-------|----|--------|-------|-----------------------|----------|------------------|------------|-------------|
| c:\pw_work\pwidot\carpenterdj\d0119037\[| 366429-details.dgn | DRAWN - | REVISED - | STATE OF ILLINOIS | DETAILO | | | | 840 | (140)RS-7 & (141)RS-4 | KANKAKEE | 13 10 | | |
| | PLOT SCALE = 100.0000 ' / in. | CHECKED - | REVISED - | DEPARTMENT OF TRANSPORTATION | | | | | | | | | CONTRACT N | NO. 66429 |
| \$MODELNAME\$ | PLOT DATE = 6/11/2014 | DATE - | REVISED - | | SCALE: | SHEET | OF | SHEETS | STA. | TO STA. | | ILLINOIS FED. AI | | |