

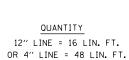
## **PAVEMENT MARKINGS AT RAILROAD-HIGHWAY GRADE CROSSING**

(W10-1)

SHALL EXTEND ACROSS ALL APPROACH LANES AND SEPARATE RXR SYMBOLS SHALL

BE PLACED ADJACENT TO EACH OTHER IN EACH LANE. WHEN THE PAVEMENT MARKING SYMBOL

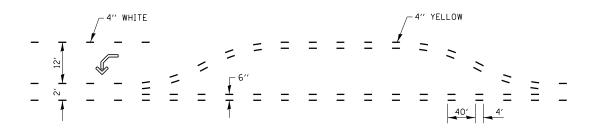
IS USED, A PORTION OF THE SYMBOL SHOULD BE LOCATED DIRECTLY ADJACENT TO THE ADVANCE WARNING SIGN (W10-1).

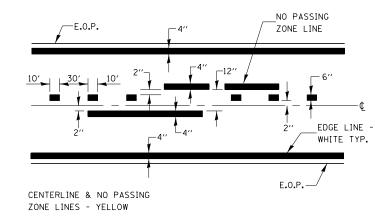


12′

(TYP.)

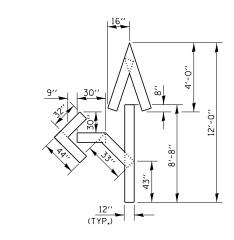
6'-8





## **PAVEMENT MARKING**

FILE NAME =	USER NAME = carpenterdj	DESIGNED -	REVISED -					DETA			F.A.P.	SECTION	COUNTY TOTAL SHI
c:\pw_work\pwidot\carpenterdj\d0119037\D	366429-details.dgn	DRAWN -	REVISED -	STATE OF ILLINOIS				DLIF			840	(140)RS-7 & (141)RS-4	KANKAKEE 13 1
	PLOT SCALE = 100.0000 ' / in.	CHECKED -	REVISED -	DEPARTMENT OF TRANSPORTATION	840 (140)RS-7 & (141)RS-4 KANKAKE	CONTRACT NO. 664							
\$MODELNAME\$	PLOT DATE = 6/11/2014	DATE -	REVISED -		SCALE:	SHEET	OF	SHEETS	STA.	TO STA.		ILLINOIS FED. AID PROJECT	



QUANTITY 12" LINE = 29 LIN. FT. OR 4" LINE = 87 LIN. FT.

## SHORT-TERM PAVEMENT MARKING FOR MEDIANS AND ARROWS