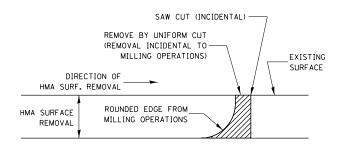


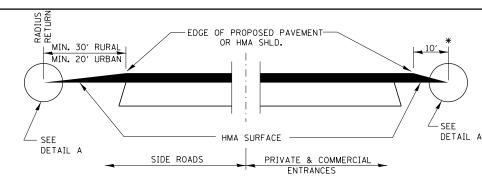
TURNOUT FOR HISTORICAL MARKER STA. 724 + 33 , 43' RT.



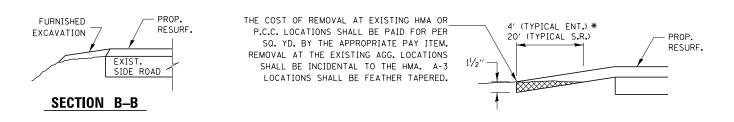
NOTE

WHEN MILLING OPERATIONS PRODUCE A ROUNDED EDGE, THEN A SAW CUT SHALL BE USED TO MANUFACTURE A PERPENDICULAR EDGE AS SHOWN IN THE DETAIL. THE ENGINEER SHALL BE THE SOLE JUDGE CONCERNING THE USE OF THIS DETAIL

HMA DETAIL AT BUTT JOINTS



SECTION A-A DETAILS AT ENTRANCES & SIDE ROADS



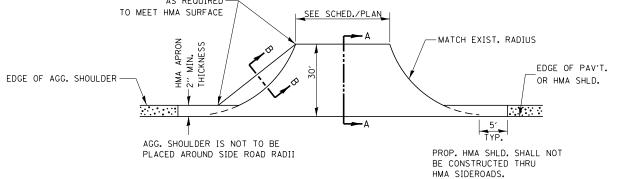
FURNISHED EXCAVATION

AS REQUIRED

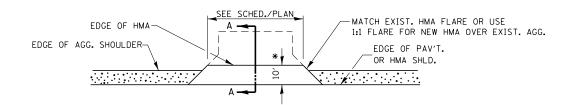
TO MEET HMA SURFACE

SEE SCHED./PLAN

DETAIL A



PLAN AT SIDE ROADS



PLAN AT PRIVATE & COMMERCIAL ENTRANCES

(DO NOT RESURFACE FIELD ENTRANCES)

* PROPOSED HMA RESURFACING AT PUBLIC EDUCATIONAL FACILITY ENTRANCES SHALL BE EXTENDED TO THE RIGHT-OF-WAY LIMITS.

FILE NAME =	USER NAME = carpenterdj	DESIGNED -	REVISED -								F.A.P.	SECTION	COUNTY	TOTAL SHEET
c:\pw_work\pwidot\carpenterdj\d024833!\[366A95-sht-details.dgn	DRAWN -	REVISED -	STATE OF ILLINOIS		DETAILS					332	(6,K-15d)RS-3	KANKAKEE	16 13
	PLOT SCALE = 328.083 '/ in.	CHECKED -	REVISED -	DEPARTMENT OF TRANSPORTATION									CONTRAC	T NO. 66A95
	PLOT DATE = 6/10/2014	DATE -	REVISED -	SI	SCALE:	SHEET	OF	SHEETS	STA.	TO STA.	ILLINOIS FED. AID PROJECT			