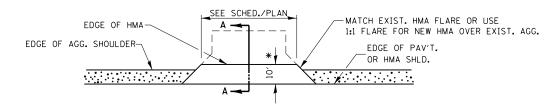
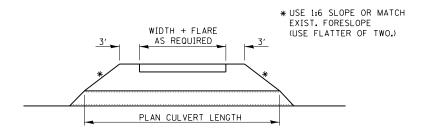


PLAN AT SIDE ROADS

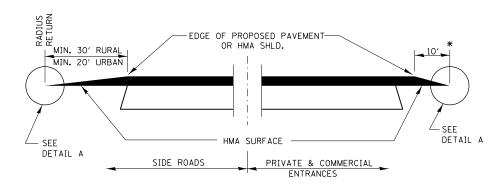


PLAN AT PRIVATE & COMMERCIAL ENTRANCES

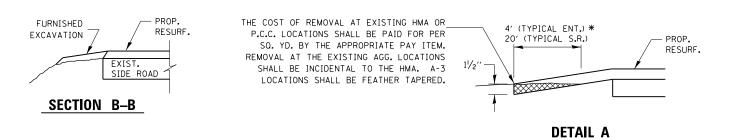
(DO NOT RESURFACE FIELD ENTRANCES)



FIELD ENTRANCE DETAIL



SECTION A-A DETAILS AT ENTRANCES & SIDE ROADS



FILE NAME =	USER NAME = duncanbd	DESIGNED -	REVISED -		DETAILS					F.A.P	SECTION	COUNTY	TOTAL SHEET	
c:\pw_work\pwidot\duncanbd\d0296614\D36	6C07-sht-details.dgn	DRAWN -	REVISED -	STATE OF ILLINOIS	DETAILO				46	(1,1Z)RS-4	LASALLE	54 50		
	PLOT SCALE = 100.0000 ' / in.	CHECKED -	REVISED -	DEPARTMENT OF TRANSPORTATION							CONTRACT NO. 66CO7			
	PLOT DATE = 6/14/2014	DATE -	REVISED -	SCA		SHEET NO.	OF	SHEETS	STA.	TO STA.	ILLINOIS FED. AID PROJECT			