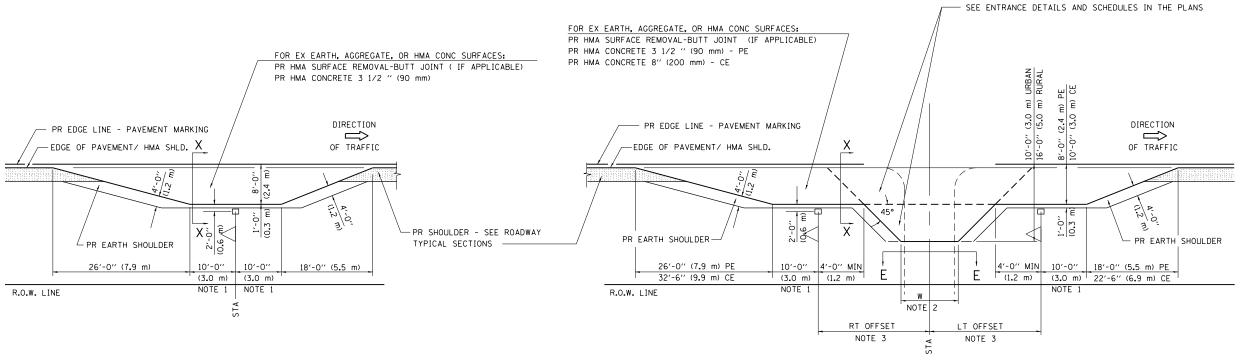
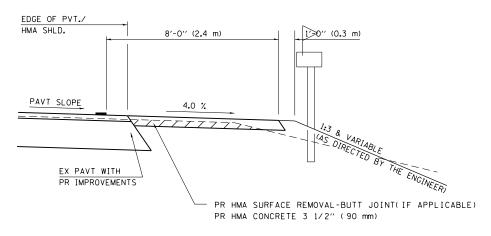
## **DETAILS OF MAILBOX TURNOUTS**



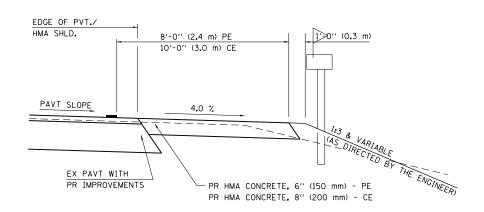
**PLAN - MAILBOX TURNOUTS** 

PLAN - COMBINED MAILBOX TURNOUT WITH TRAILING OR LEADING ENTRANCE



## SECTION X-X THRU MAILBOX TURNOUT ALSO APPLIES TO MAILBOX TURNOUTS COMBINED WITH EX EARTH, AGGREGATE, OR HMA PE & FE

( DETAIL APPLIES WHEN M.B. TURNOUT DOES NOT EXIST. IF EXISTING, TREAT SAME AS ENTRANCE.)



SCALE:

## SECTION X-X THRU MAILBOX TURNOUT COMBINED WITH EX HMA CONC & PC CONC PE & CE

( DETAIL APPLIES WHEN M.B. TURNOUT DOES NOT EXIST. IF EXISTING, TREAT SAME AS ENTRANCE.)

NOTE 1 IF MORE THAN ONE MAILBOX IS PRESENT,
DIMENSION FROM CENTER OF END MAILBOX.

NOTE 2 FOR ENTRANCE LAYOUT DIMENSIONS AND SECTIONS A-A & E-E REFER TO THE SCHEDULES IN THE PLANS.

NOTE 3 BOTH LT OR RT OFFSETS FOR MAILBOX SHOWN
USE OFFSET DIMENSION PER SCHEDULE AND
REFER TO LAYOUT SHOWN ON THE PLAN.

ALL DIMENSIONS ARE IN INCHES ( MILLIMETERS ) UNLESS OTHERWISE SHOWN.

FILE NAME =	E = USER NAME = sparksgw		-		REVISED	-	2/19/03	JCN
c:\pw_work\pwidot\sparksgw\d0333796\D67			-	CADD	REVISED	-	4/01/04	JCN
DefeMT PPP.DGN	PLOT SCALE = 40.0000 '/ in.	CHECKED	-	JCN	REVISED	-		
Default INT FFF.DGIN	PLOT DATE = Jun-13-2014 01:54:05PM	DATE	-	FEBRUARY 23, 1999	REVISED	-		

## STATE OF ILLINOIS DEPARTMENT OF TRANSPORTATION

DIST.	6 DETAILS	FOR R	URAL/UR	BAN E	NT., MAILBOX	F.A.P. RTE.	SECT
					TTER (3P-PROJ.)	506	(124)RS-2,
	SHEET 19	OF 19	SHEETS	CTA	TO 514		
	SHEET 19	OF 19	SHEE I S	SIA.	TO STA.		

F.A.P. RTE.	SECTION	COUNTY	TOTAL SHEETS	SHEET NO.
506	(124)RS-2,(125)RS-3	HANCOCK	19	19
		CONTRACT	NO. 7	2G02
	ILLINOIS FED. AI	D PROJECT		