INDEX OF SHEETS

SUMMARY OF QUANTITIES

PROPOSED PLAN SHEETS

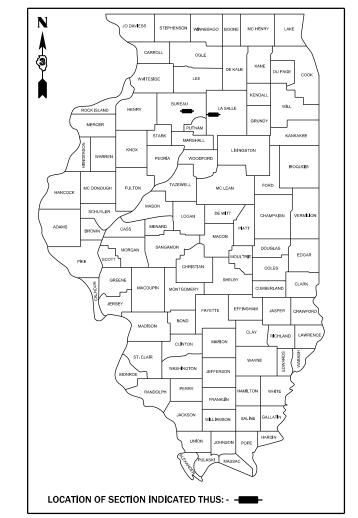
COVER SHEET
GENERAL NOTES

SCHEDULES

STATE OF ILLINOIS DEPARTMENT OF TRANSPORTATION

**BUREAU AND LASALLE

D-93-076-21



STATE OF ILLINOIS DEPARTMENT OF TRANSPORTATION SUBMITTED July 13, 20 21 REGIONAL ENGINEER August 13, 2021 ENGINEER OF DESIGN AND ENVIRONMENT August 13, 2011

PRINTED BY THE AUTHORITY OF THE STATE OF ILLINOIS

PROPOSED

HIGHWAY PLANS

HIGHWAY STANDARDS

878001-11 CONCRETE FOUNDATION DETAILS

000001-08 STANDARD SYMBOLS, ABBREVIATIONS AND PATTERNS
001006 DECIMAL OF AN INCH AND OF A FOOT
701101-05 OFF-ROAD OPERATIONS, MULTILANE, 15' (4.5 m) TO 24" (600 mm) FROM PAVEMENT EDGE
701106-02 OFF-ROAD OPERATIONS, MULTILANE, MORE THAN 15' (4.5 m) AWAY
701456-05 PARTIAL EXIT RAMP CLOSURE FREEWAY/EXPRESSWAY
720001-01 SIGN PANEL MOUNTING DETAILS
720006-04 SIGN PANEL ERECTION DETAILS
701901-08 TRAFFIC CONTROL DEVICES

FAI 80 (I-80)
SECTION D3 SFY WARNING SIGNS 2022-01
PROJECT: HSIP - 6AGP (496)
CHANGEABLE SPEED WARNING SIGNS
BUREAU & LASALLE COUNTIES

C-93-110-21



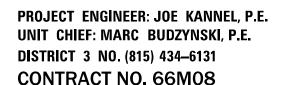
FULL SIZE PLANS HAVE BEEN PREPARED USING STANDARD ENGINEERING SCALES. REDUCED SIZED PLANS WILL NOT CONFORM TO STANDARD SCALES. IN MAKING MEASUREMENTS ON REDUCED PLANS. THE ABOVE SCALES MAY BE USED.

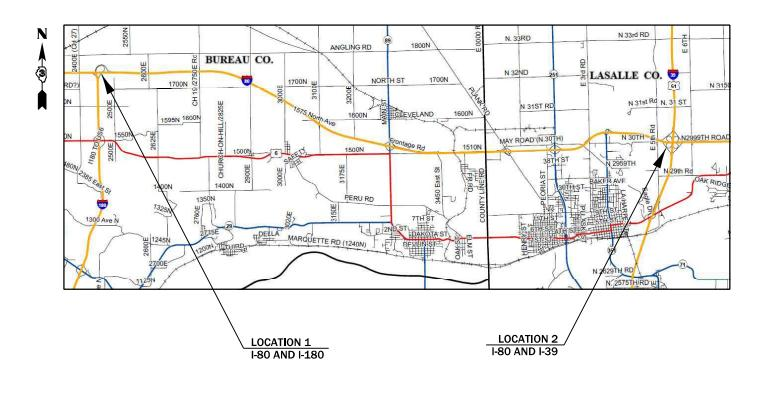
J.U.L.I.E.

 \circ

JOINT UTILITY LOCATION INFORMATION FOR EXCAVATION 1–800–892–0123

OR 811





GROSS & NET LENGTH = VARIOUS SPOT LOCATIONS

REV. 8/3/21 REV. 7/26/21

GENERAL NOTES

FOR STABILIZATION, ALL TYPE III BARRICADES WILL REQUIRE A MINIMUM OF FOUR SAND BAGS PER BARRICADE.

ANY REFERENCE TO A STANDARD IN THESE PLANS SHALL BE INTERPRETED TO MEAN THE EDITION AS INDICATED BY THE SUBNUMBER SHOWN IN THE LIST OF STANDARDS OR THE COPY INCLUDED IN THESE PLANS.

THE CONTRACTOR SHALL CONTACT JULIE AT LEAST 48 HOURS PRIOR TO EXCAVATION TO DETERMINE WHICH UTILITIES ARE IN THE AREA.

COMMITMENTS:

*D3 SFY WARNING SIGNS 2022-01 **BUREAU AND LASALLE

USER NAME = budzynskim	DESIGNED - DRAWN -	REVISED -	STATE OF ILLINOIS	1
PLOT SCALE = 100.0000 / in	CHECKED -	REVISED -	DEPARTMENT OF TRANSPORTATION	Ĺ
PLOT DATE = 7/13/2021	DATE -	REVISED -		SCALE:
			,	

		050				F.A.I. RTE	SECTION	COUNTY	TOTAL SHEETS	SHEET NO.
		GEN	ERAL NO	IES		VAR	*	**	12	2
								CONTRACT	66M08	
ALE:	SHEET	OF	SHEETS	STA.	TO STA.	ILLINOIS FED. AID PROJECT				

				CONSTRUC	TION CODE
				BUREAU CO.	LASALLE CO.
				SAFETY	SAFETY
CODE			TOTAL	0021	0021
NO.	ITEM	UNIT	QUANTITY	RURAL	RURAL
				90% FED 10% STATE	90% FED 10% STATE
67100100	MOBILIZATION	L SUM	1	0.5	0.5
87502720	TRAFFIC SIGNAL POST, ALUMINUM 18 FT.	EACH	7	3	4
87800100	CONCRETE FOUNDATION, TYPE A	FOOT	21	9	12
X0320030	PERMANENT RADAR SPEED SIGN	EACH	7	3	4
X7010216	TRAFFIC CONTROL AND PROTECTION, (SPECIAL)	L SUM	1	0.5	0.5

*D3 SFY WARNING SIGNS 2022-01 **BUREAU AND LASALLE

USER NAME = budzynskim	DESIGNED -	REVISED -								F.A.I. RTE	SECTION	COUNTY	TOTAL	SHEET
	DRAWN -	REVISED -	STATE OF ILLINOIS		SU	UMMARY	' OF QU <i>F</i>	ANTITITES		VAR	*	**	12	3
PLOT SCALE = 100 0000 / in	CHECKED -	REVISED -	DEPARTMENT OF TRANSPORTATION									CONTRAC	T 66M08	,
PLOT DATE = 7/13/2021	DATE -	REVISED -		SCALE:	SHEET	OF	SHEETS	STA.	TO STA.		ILLINOI	S FED. AID PROJECT		

CHANGEABLE SPEED MESSAGE SIGN SCHEDULE							
			PROPOSED	CONCRETE	TRAFFIC	PERMANENT	
LOCATION	STA	OFFSET	TADVISORY	FOUNDATION	SIGNAL POST	RADAR SPEED	
			SPEED	TYPE A	ALUMINUM, 18'	SIGN	
				FOOT	EACH	EACH	
I-80 / I-39 RAMPS							
I-80 EB TO I-39 SB	174+38	15' RT	50 MPH	3	1	1	
I-80 WB TO I-39 NB	273+35	15' RT	50 MPH	3	1	1	
I-39 NB to I-80 EB	225+85	15' RT	50 MPH	3	1	1	
I-39 SB to I-80 WB	122+55	15' RT	50 MPH	3	1	1	
LASALLE COUNTY TOTAL				12	4	4	
I-80 / I-180 RAMPS							
I-80 WB to I-180 SB	775+12	15' RT	50 MPH	3	1	1	
I-180 NB to I-80 EB	1628+83	15' RT	40 MPH	3	1	1	
I-180 NB to I-80 WB	690+24	31' LT	35 MPH	3	1	1	
BUREAU COUNTY TOTAL				9	3	3	
TOTAL				21	7	7	

*D3 SFY WARNING SIGNS 2022-01 **BUREAU AND LASALLE

USER NAME = budzynskim	DESIGNED -	REVISED -							F.A.I. RTF	SECTION	COUNTY	TOTAL SHEET
	DRAWN -	REVISED -	STATE OF ILLINOIS			SC	CHEDULES		VAR	*	**	12 4
PLOT SCALE = 100.0000 / in	CHECKED -	REVISED -	DEPARTMENT OF TRANSPORTATION								CONTRAC	T 66M08
PLOT DATE = 7/13/2021	DATE -	REVISED -		SCALE:	SHEET	OF	SHEETS STA.	TO STA.		ILLINOIS FED. A	ID PROJECT	

CONCRETE FOUNDATION, TY A TRAFFIC SIGNAL POST, ALUMINUM, 18 FT PERMANENT RADAR SPEED SIGN – RAMP STA 174+38 15' RT PC STA 179+38 — 0 50' 100'

*D3 SFY WARNING SIGNS 2022-01 **BUREAU AND LASALLE

COUNTY TOTAL SHEETS

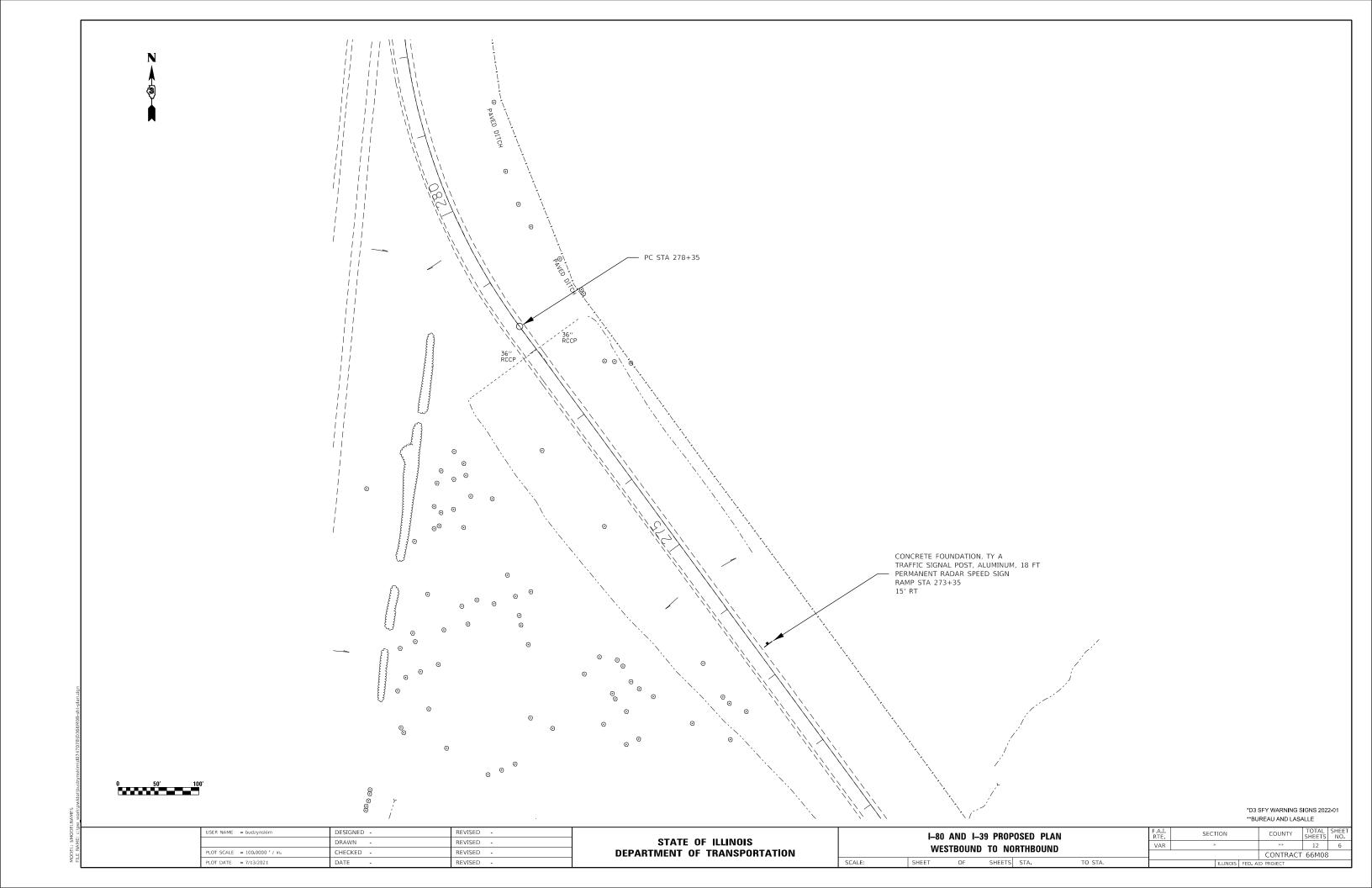
** 12

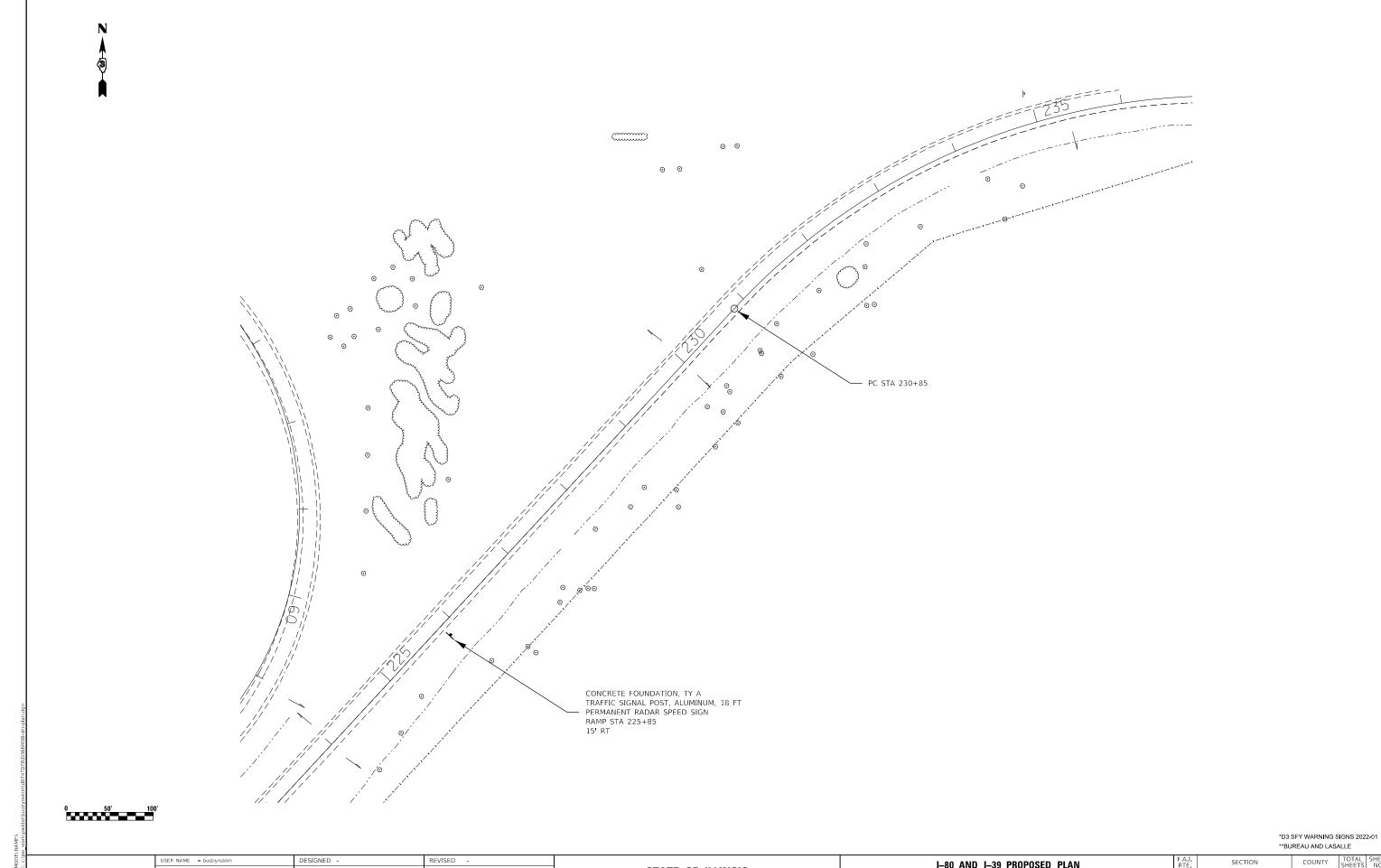
CONTRACT 66M08 SECTION I-80 AND I-39 PROPOSED PLAN EASTBOUND TO SOUTHBOUND OF SHEETS STA. TO STA.

TATION

SCALE:

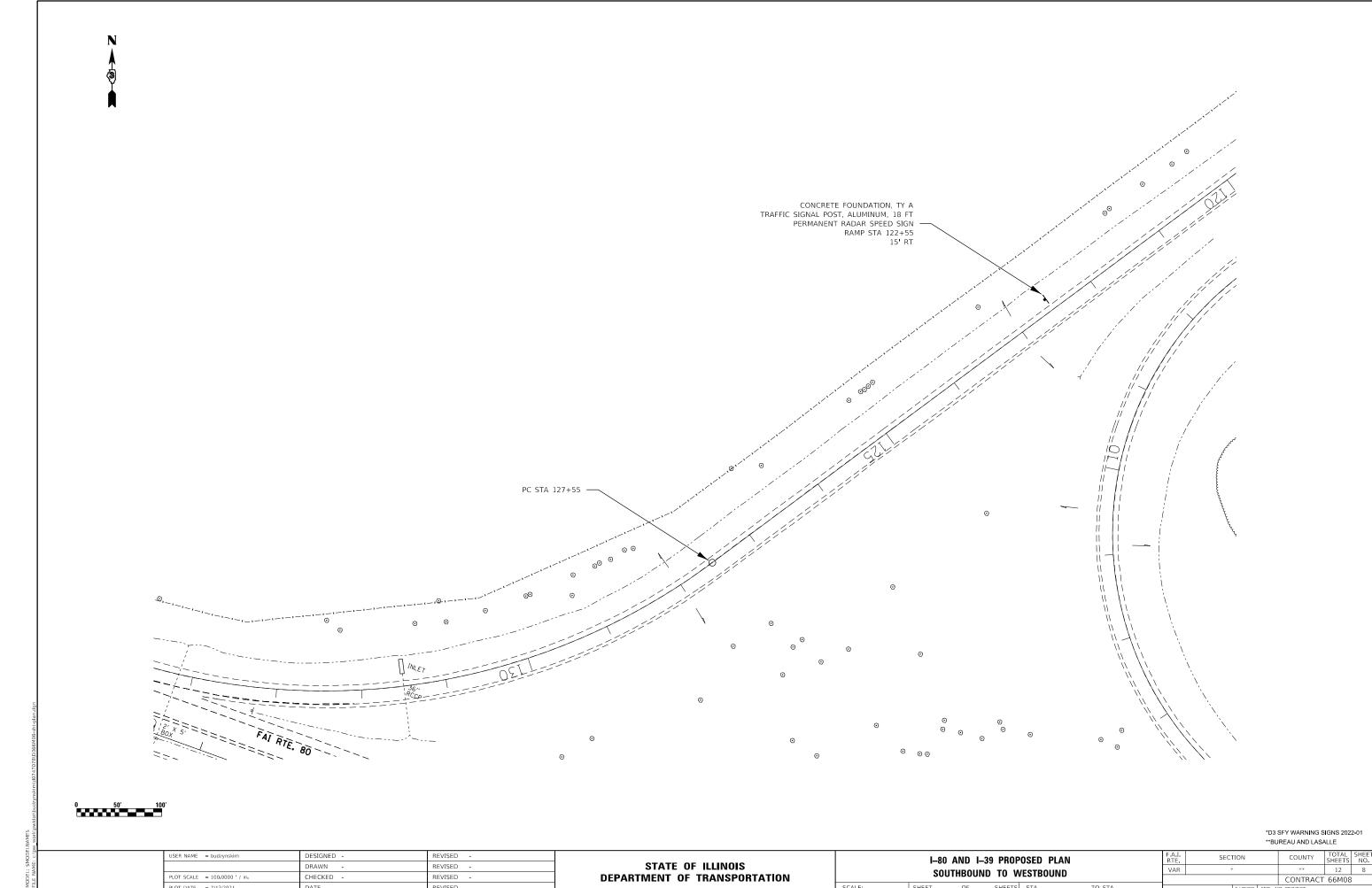
USER NAME = budzynskim	DESIGNED -	REVISED -	
	DRAWN -	REVISED -	STATE OF ILLINOIS
PLOT SCALE = 100.0000 / in	CHECKED -	REVISED -	DEPARTMENT OF TRANSPORTA
PLOT DATE = 7/13/2021	DATE -	REVISED -	





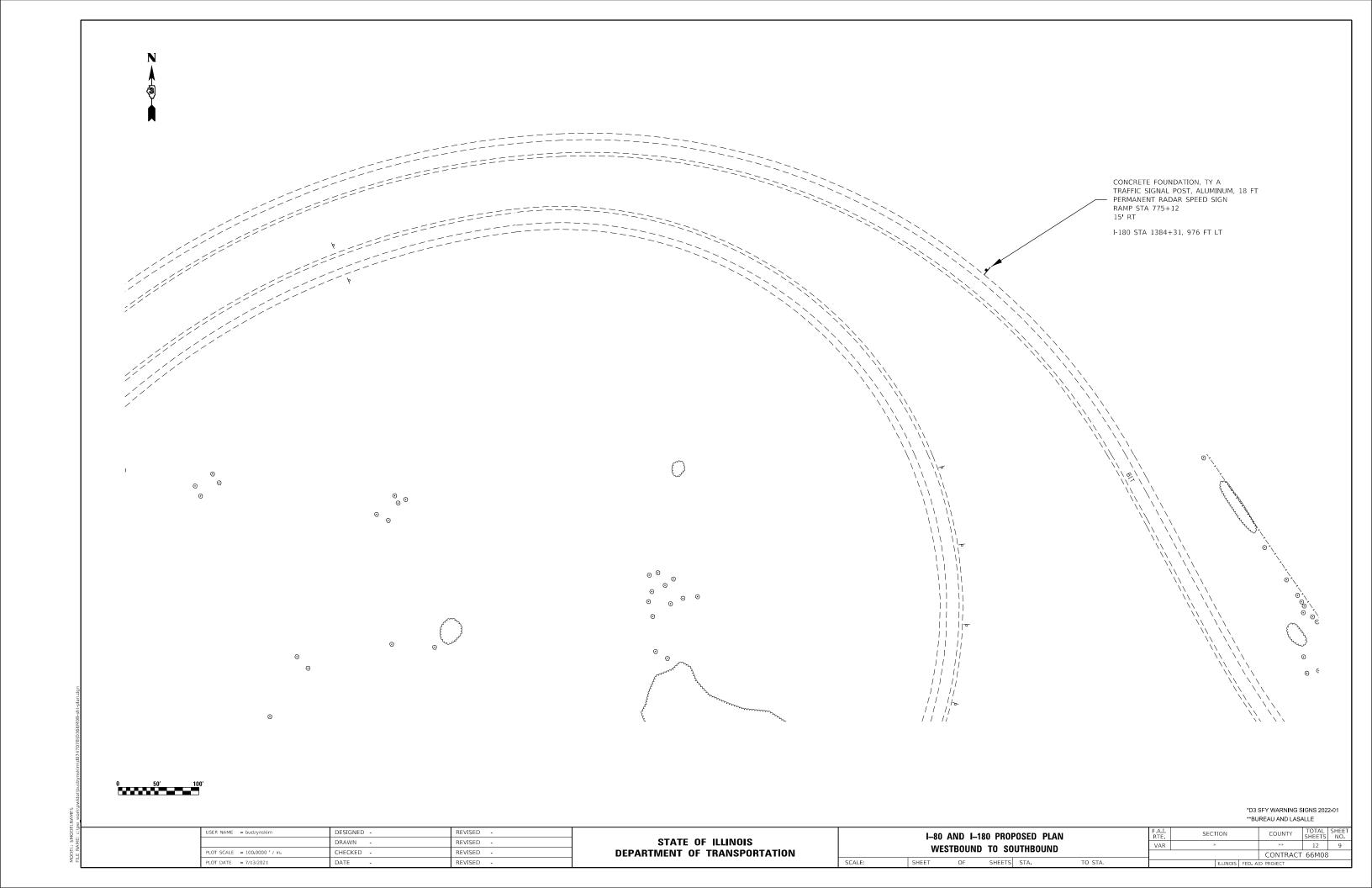
USER NAME = budzynskim DESIGNED - REVISED - STATE OF ILLINOIS DEPARTMENT OF TRANSPORTATION

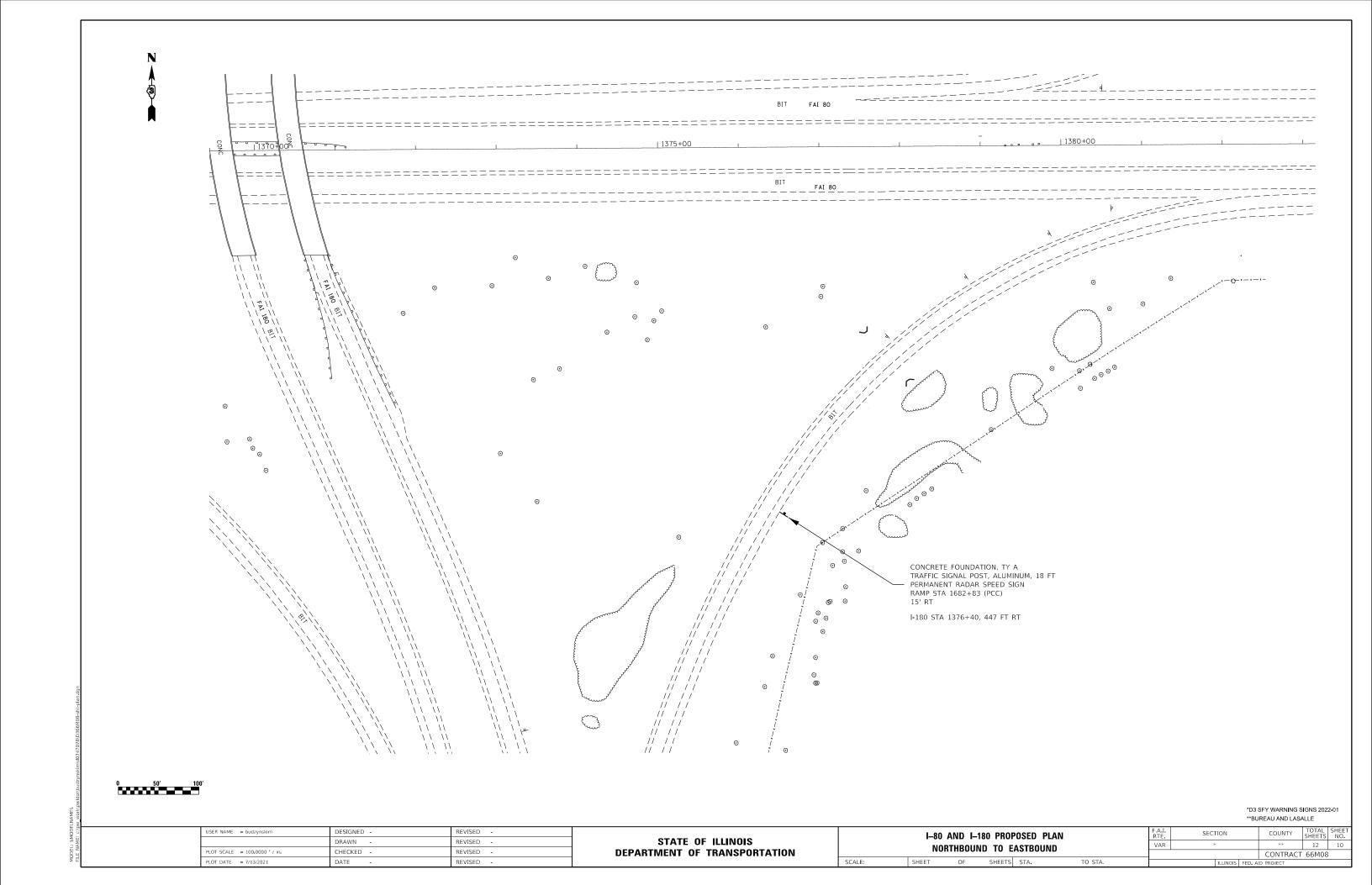
| USER NAME = budzynskim | DESIGNED - REVISED - STATE OF ILLINOIS DEPARTMENT OF TRANSPORTATION | SHEET OF SHE

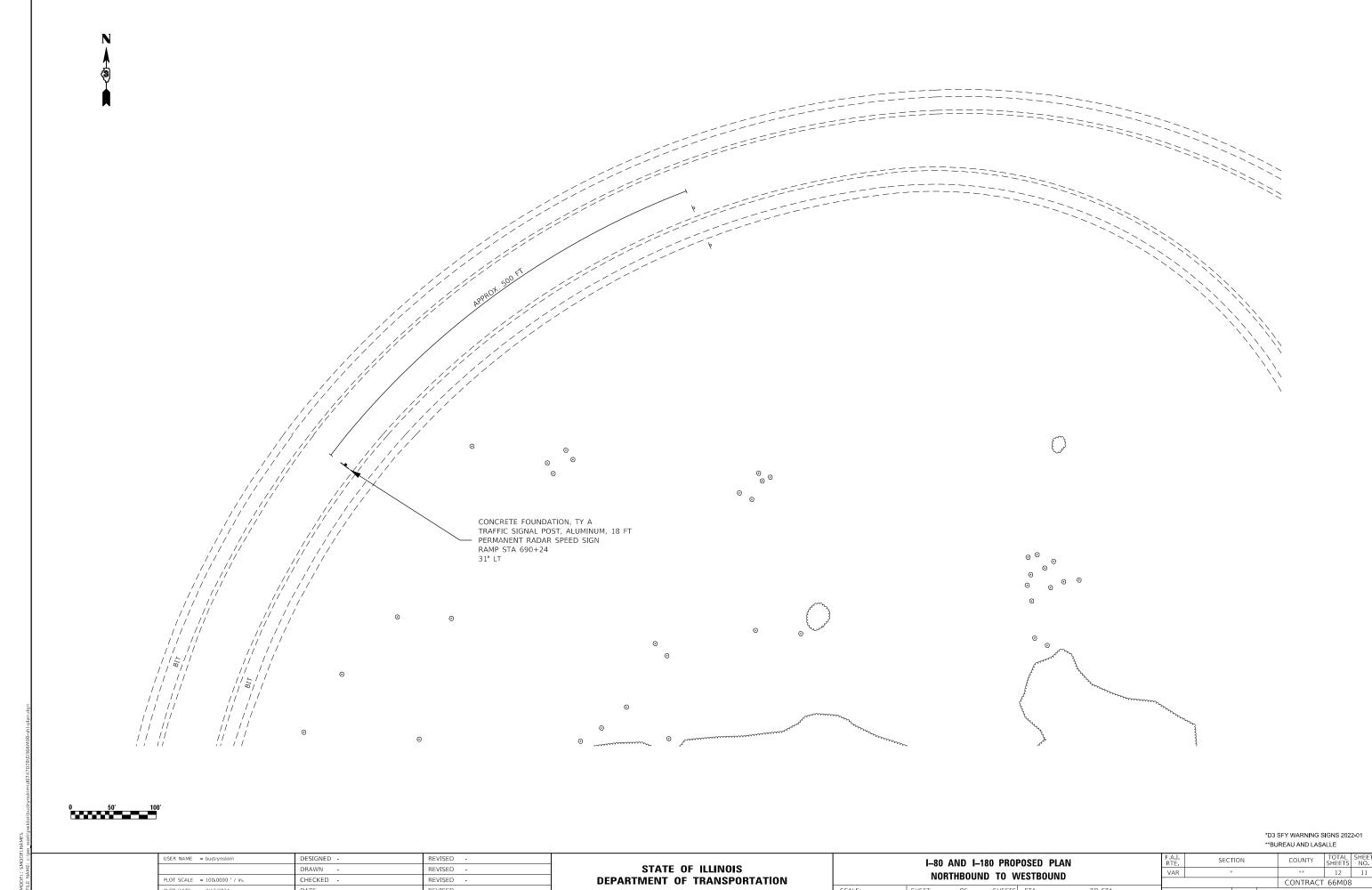


OF SHEETS STA.

TO STA.





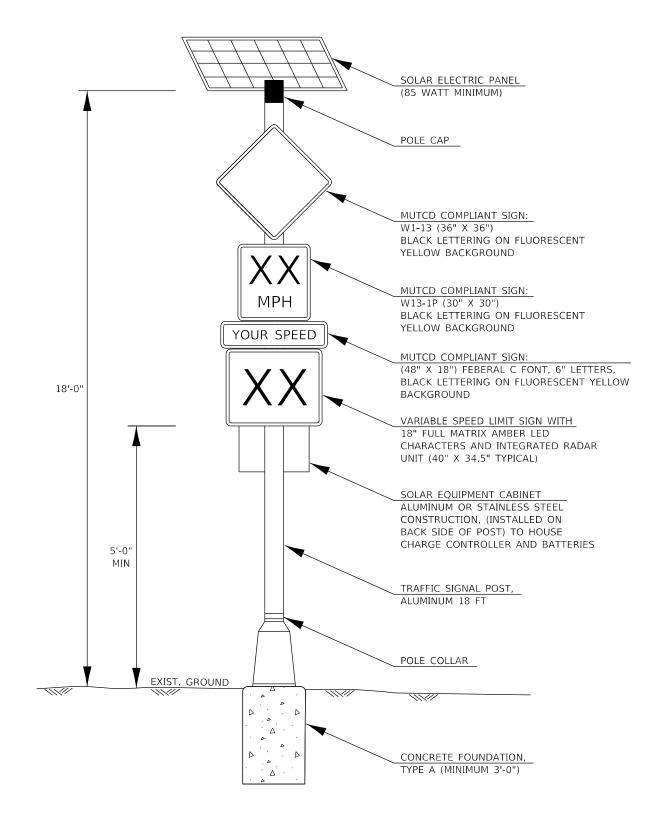


DATE

STATE OF ILLINOIS
DEPARTMENT OF TRANSPORTATION

NORTHBOUND TO WESTBOUND OF SHEETS STA.

TO STA.



PERMANENT RADAR SPEED SIGN DETAIL

NOT TO SCALE

DESIGN NOTES:

SCALE:

- 1. THE TRAFFIC SIGNAL POST SPECIFIED SHALL BE INSTALLED ON A CONCRETE FOUNDATION, TYPE A (SEE HIGHWAY STANDARD 878001).
- 2. TYPE ZZ SHEETING SHALL BE USED ON ALL SIGN PANELS.
- 3. MOUNTING HARDWARE ON ALL SIGNS SHALL ALLOW FOR VERTICAL ADJUSTMENTS IN THE FIELD.
- 4. THE CONTRACTOR SHALL BE RESPONSIBLE FOR RESTORING ALL AREAS DISTURBED BY SIGN CONSTRUCTION OPERATIONS. THE COST OF THIS WORK WILL NOT BE PAID FOR SEPARATELY, BUT SHALL BE CONSIDERED INCIDENTAL TO THE RADAR SPEED SIGN.

USER NAME = budzynskim	DESIGNED -	REVISED -
	DRAWN -	REVISED -
PLOT SCALE = 100 0000 / in	CHECKED -	REVISED -
PLOT DATE = 7/13/2021	DATE -	REVISED -

STATE OF ILLINOIS
DEPARTMENT OF TRANSPORTATION

MODEL: \$MODELNAMES
FILE NAME: c:\pw work\pwidot\budzvnskim