09-18-2015 LETTING ITEM 017

FOR INDEX OF SHEETS, SEE SHEET NO. 2

IMPROVEMENT LOCATED IN THE VILLAGES OF ADDISON AND WOOD DALE

IMPROVEMENT LOCATION

SN 022-0109

TRAFFIC DATA

2012 ADT (MILL ROAD): 3,500 2014 ADT (I-290): 134,800

POSTED SPEED LIMIT

MILL ROAD: 30 MPH I-290: 55 MPH

STATE OF ILLINOIS

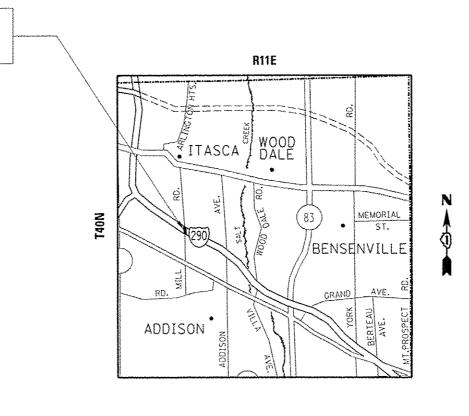
DEPARTMENT OF TRANSPORTATION

DIVISION OF HIGHWAYS

PROPOSED HIGHWAY PLANS

FAU ROUTE 2625 – MILL ROAD OVER I–290 (DWIGHT D. EISENHOWER EXPY) SECTION (22–1HB–6)BP BRIDGE PAINTING DUPAGE COUNTY

C-91-395-15



J.U.L.I.E. JOINT UTILITY LOCATION INFORMATION FOR EXCAVATION 1–800–892–0123 OR 811

PROJECT ENGINEER: J. ALAIN MIDY (847) 221–3056 PROJECT MANAGER: ISSAM RAYYAN (847) 705–4178 **ADDISON TOWNSHIP**

GROSS LENGTH = 294.00 FT. = 0.056 MILE NET LENGTH = 294.00 FT. = 0.056 MILE

0

0


0

Ο

CONTRACT NO. 62B17

	F.A.U RTE.	SECTION	COUNTY	TOTAL	SHEET NO.
1	2625	(22-1HB-6)8P	DUPACE	10	1
1		ILLINOIS	CONTRAC	T NO. E	2B17





PRINTED BY THE AUTHORITY OF THE STATE OF ILLINOIS

INDEX OF SHEETS

- 1. COVER SHEET
- 2. INDEX OF SHEETS, STATE STANDARDS AND GENERAL NOTES
- 3. SUMMARY OF QUANTITIES
- 4-7 EXISTING BRIDGE PLANS
- 8. SINGLE AND MULTI-LANE WEAVE (TC-09)
- 9. TRAFFIC CONTROL FOR SHOULDER CLOSURES AND PARTIAL RAMP CLOSURES (TC-17)
- 10. FREEWAY/EXPRESSWAY SIGNING FOR FLAGGING OPERATIONS AT WORK ZONE OPENINGS ON FREEWAYS/EXPRESSWAYS (TC-18)

STATE	STANDARDS
-------	-----------

- OFF-ROAD OPERATIONS, MULTILANE, 15' TO 24" FROM PAVEMENT EDGE 701101-04
- 701400-08 APPROACH TO LANE CLOSURE, FREEWAY/EXPRESSWAY
- 701401-09 LANE CLOSURE, FREEWAY/EXPRESSWAY
- 701446-06 TWO LANE CLOSURE, FREEWAY/EXPRESSWAY
- TRAFFIC CONTROL, SETUP AND REMOVAL, FREEWAY/EXPRESSWAY 701428
- 701901-04 TRAFFIC CONTROL DEVICES

GENERAL NOTES

1. BEFORE STARTING ANY EXCAVATION. THE CONTRACTOR SHALL CALL "J.U.L.I.E." AT (800) 892-0123 OR 811 FOR FIELD LOCATIONS OF BURIED ELECTRIC, TELEPHONE AND GAS UTILITIES. 48 HOUR NOTIFICATION IS REQUIRED.

2. THE CONTRACTOR SHALL COORDINATE CONSTRUCTION ACTIVITIES WITH UTILITY COMPANIES, AND THE VILLAGES OF ADDISON AND WOOD DALE.

THE CONTRACTOR WILL NOT BE ALLOWED TO SET UP A YARD OR FIELD OFFICE ON STATE PROPERTY WITHOUT WRITTEN PERMISSION FROM THE DEPARTMENT.

4. IT SHALL BE THE CONTRACTOR'S RESPONSIBILITY TO VERIFY ALL DIMENSIONS AND CONDITIONS EXISTING IN THE FIELD PRIOR TO CONSTRUCTION AND ORDERING OF MATERIALS.

5.

6. THESE PLANS HAVE BEEN PREPARED FROM NOTES RECEIVED FROM THE BUREAU OF MAINTENANCE BRIDGE INSPECTORS.

8. IT SHALL BE THE CONTRACTOR'S RESPONSIBILITY TO PROTECT AND PRESERVE THE EXISTING BRIDGE LIGHTING AT ANY LOCATION THAT LIGHTING IS ENCOUNTERED ADJACENT TO AN AREA TO BE CLEANED AND PAINTED.

9. TREE CLEARING FOR PAINTING ACCESS SHALL BE DONE ACCORDING TO ARTICLE 201.10

BID FOR THE WORK.

GENERAL PAINT NOTES

CLEANING AND PAINTING OF THE EXISTING STRUCTURAL STEEL SHALL BE AS SPECIFIED. IN THE SPECIAL PROVISION FOR "CLEANING AND PAINTING EXISTING STEEL STRUCTURES". ALL EXISTING STEEL SHALL BE CLEANED PER NEAR WHITE BLAST CLEANING - SSPC-SPIO. ALL EXISTING STEEL SHALL BE PAINTED ACCORDING TO THE REQUIREMENTS OF PAINT SYSTEM 1-02/E/U. THE COLOR OF THE FINAL FINISH COAT FOR ALL INTERIOR STEEL SURFACES SHALL BE GRAY, MUNSELL NO. 58 7/1. THE COLOR OF THE FINAL FINISH COAT FOR THE EXTERIOR AND BOTTOM FLANGE OF THE FASCIA BEAMS SHALL BE REDDISH BROWN, MUNSELL NO 2.5YR 3 / 4

2. ALL ITEMS (SUCH AS, BUT NOT LIMITED TO: CONDUITS, BRACKETS, AND DECK DRAINS) ATTACHED TO THE OUTSIDE OF THE FASCIA BEAMS SHOULD BE CLEANED AND PAINTED.

3. A MINIMUM OF TWO (2) AIR MONITOR WILL BE REQUIRED TO MONITOR ABRASIVE BLASTING OPERATIONS FOR ALL STRUCTURES. SEE SPECIAL PROVISION FOR "CONTAINMENT AND DISPOSAL OF LEAD PAINT CLEANING RESIDUE"

FILE NAME :	USER NAME = dehhane	DESIGNED -	REVISED -		INDEX O	F SHEETS, S	TATE ST	ΓΔΝΠΔΙ	ans
pm//IL\$84EBIOINTEG.;]];noi+.goviPWIDDT/Oo	uments/1007_Offices/Oistrict_I/Projects/013	BBRANNata Design 0139515-sht-gernote.dg	REVISED -	STATE OF ILLINOIS					
	PLOT SCALE + 100.0000 1/ 10-	CHECKED -	REVISED -	DEPARTMENT OF TRANSPORTATION		MILL ROA	U UVEN	H-290	<i>{</i> 3.
Default	PLOT DATE + 7/8/2015	DATE -	REVISED -		SCALE:	SHEET 1	OF 1	SHEETS	S

THE CONTRACTOR SHALL CONTACT THE DISTRICT ONE TRAFFIC CONTROL SUPERVISOR AT (847)705-4151 A MINIMUM OF 72 HOURS IN ADVANCE OF BEGINNING WORK.

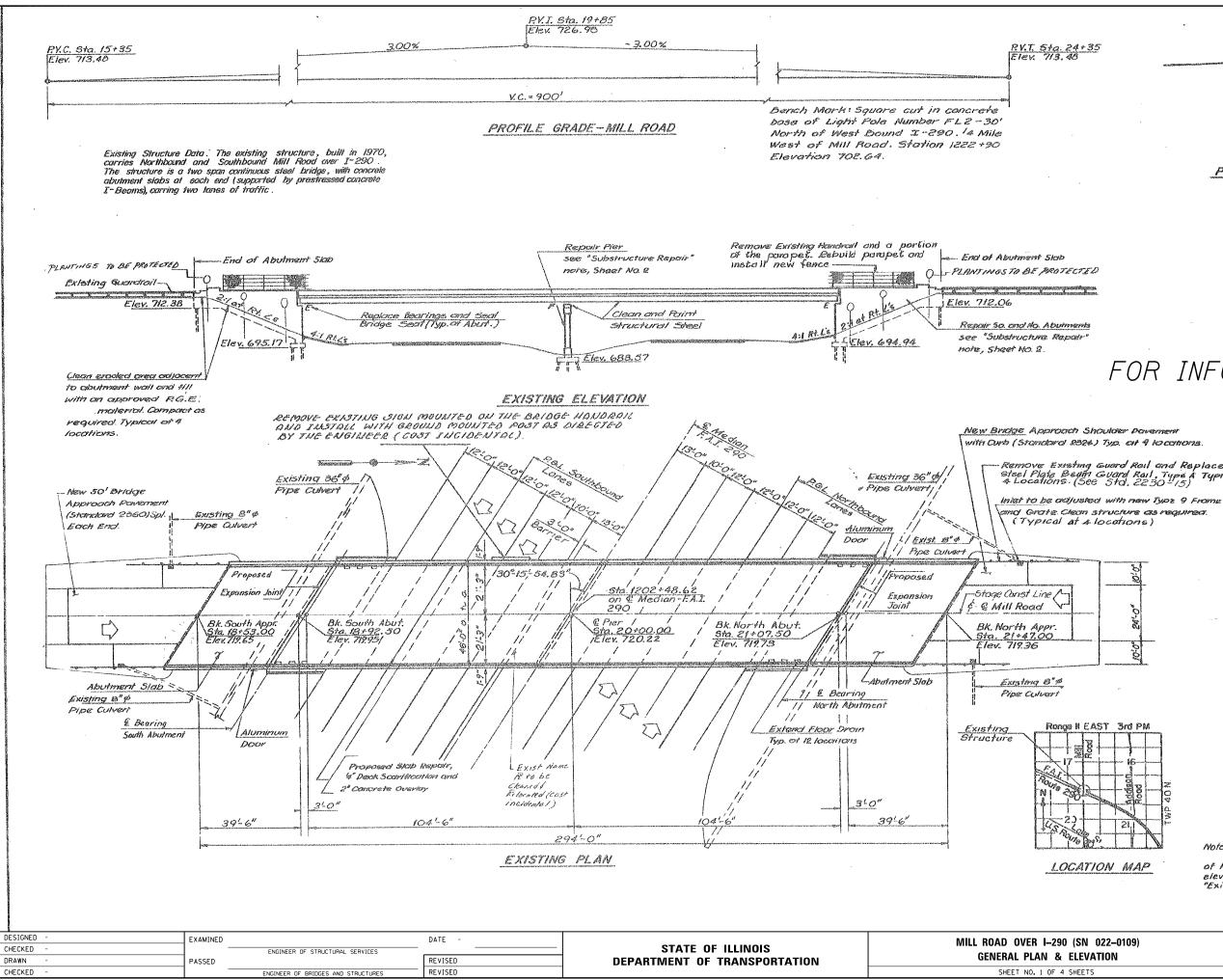
7. DO NOT SCALE PLANS FOR CONSTRUCTION DIMENSIONS.

10. PLAN DIMENSIONS AND DETAILS RELATIVE TO EXISTING PLANS ARE SUBJECT TO NOMINAL CONSTRUCTION VARIATIONS. THE CONTRACTOR SHALL FIELD VERIFY EXISTING DIMENSIONS AND DETAILS AFFECTING NEW CONSTRUCTION AND MAKE NECESSARY APPROVED ADJUSTMENTS PRIOR TO CONSTRUCTION OR ORDERING OF MATERIALS. SUCH VARIATIONS SHALL NOT BE CAUSE FOR ADDITIONAL COMPENSATION FOR A CHANGE IN SCOPE OF THE WORK, HOWEVER, THE CONTRACTOR WILL BE PAID FOR THE QUANTITY ACTUALLY FURNISHED BASED AT THE UNIT PRICE

		F.A.U RTE.	SECTION	COUNTY TOTAL SHEE SHEETS NO.						
		2625	(22-1HB-6)8P	DUPAGE	10	2				
.14. 022-	-0103			CONTRAC	r NO.	62817				
TA,	TO STA.		ILLINDIS FED. A	ID PROJECT						

			URBAN	:									
	SUMMARY OF QUANTITIES				0	ONSTRUCT	ION TYPE	CODE			SUMMARY OF O	JANTITIES	
CODE N		UNIT	TOTAL	0014						CODE NO	I	ЕМ	UNIT
6700040	0 ENGINEER'S FIELD OFFICE. TYPE A	CAL MO	3	3									
6710010	0 MOBILIZATION	LSUM		1									
7020010	D NIGHTTIME WORK ZONE LIGHTING	LSUM	1	1									
			-	-									
X701101	5 TRAFFIC CONTROL AND PROTECTION	LSUM	1	1									
	(EXPRESSWAYS)										·		
2000711	2 CONTAINMENT AND DISPOSAL OF LEAD PAINT	LSUM	1	1									
	CLEANING RESIDUES												
Z001050	CLEANING AND PAINTING STEEL BRIDGE NO. 1	LSUM	www.	l									
											`		
							1177-1177-1177-1177-1177-1177-1177-117				-		·
								· · · · · · · · · · · ·			,		
												······································	
FILE NAME :		SIGNED -		REVISED								MILL ROAD OV	/FR L_200 /S
p=i\\1084E81DINT	ECJIIIndiago PHIDDT Documentalido" offices Datato Phrojects 03595/5000040 Design 03395984 PLOT SCALE + 8000000 '/ In. CHG PLOT BATE + 7/8/2015 0A1	ECKED -		REVISED REVISED REVISED	-		[S	TATE OF I ENT OF TR	LLINOIS RANSPORTATION	SCALE:		RY OF QUANT

-		,	·····	C	ONSTRUCT	ION TYPE	CODE		
	TOTAL QUANTITIES								
~									
-									
~~					······································				
_									
_									
_									
									_
					· · · · · · · · · · · · · · · · · · ·				
					·			<u> </u>	
_									
_									
-									
-							, <u> </u>		
-									
-									
								· <u>_</u>	
									~
							<i>.</i>		
				F.A.U				TOTAL	SHEFT
1	022–0109) FIES			F.A.U RTE. 2625	SEC 1 (22-1HE		DUPACE	TOTAL HEETS 10	3
-) STA.		FED. R	DAD D157. NO. 1	ILLINOIS FED. ALC	CONTRACT PROJECT	NU. 6	2817



	1208+00
	Sta.
	P.O.T.
PROFILE GRADE	<i>u</i>
F.A.I. 290	

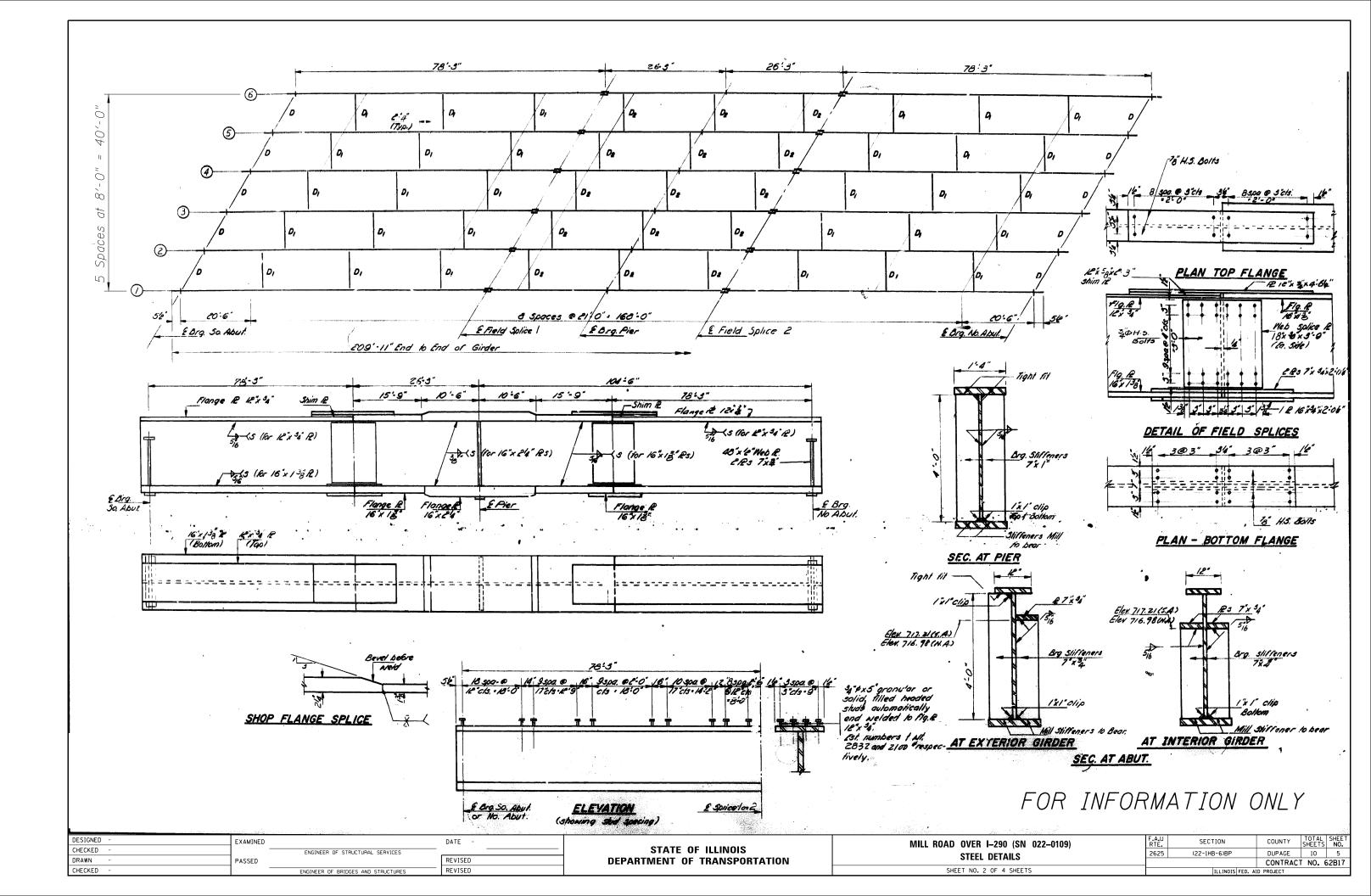
+0.356%

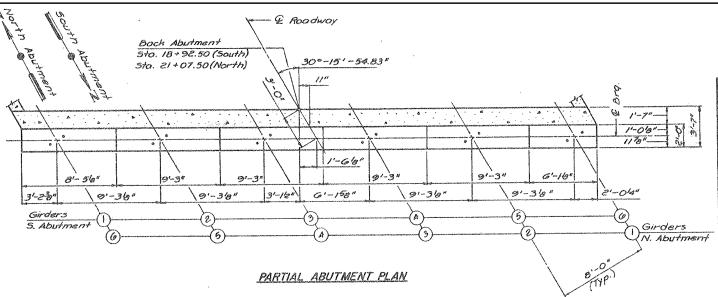
FOR INFORMATION ONLY

Remove Existing Guard Rail and Replace with steel Plate Beam Guard Rail, Type & Typical at 4 Locations (See Std. 2230-15)

Notes The proposed widening and stationing of F.A.I. Route 290 and the proposed elevations of Mill Road are shown in "Existing Plan" and "Existing Elevation"

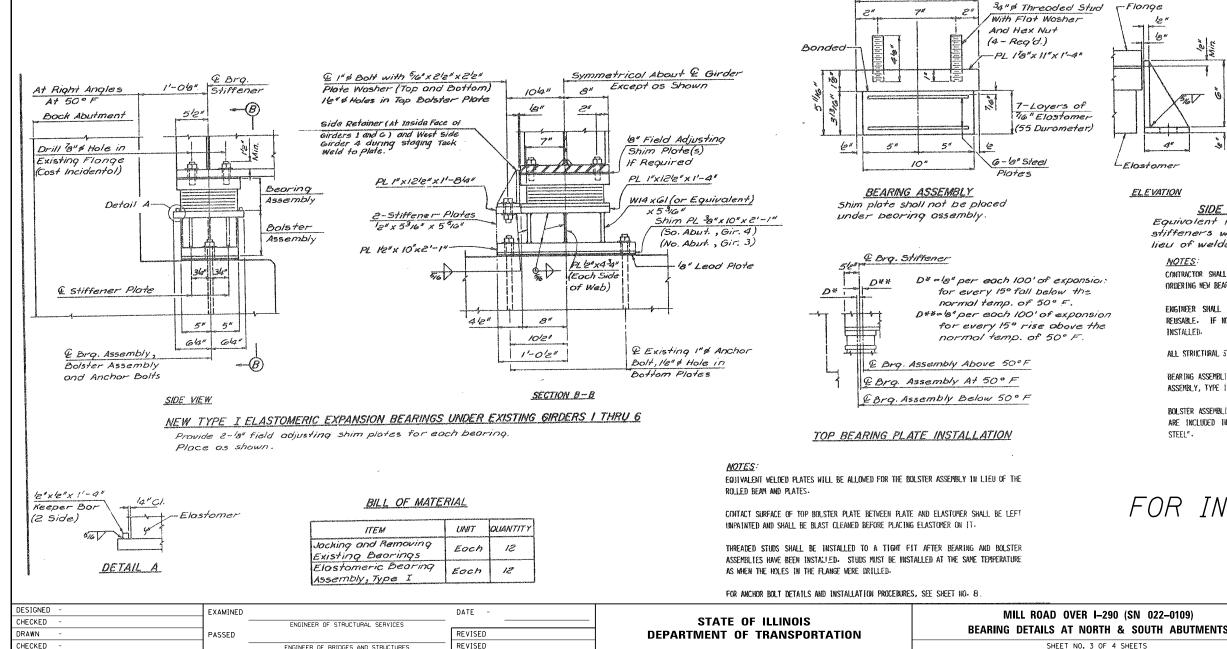
F.A.U RTE	SECTION	COUNTY	TOTAL SHEETS	SHEET NO.				
2625	(22-1HB-6)BP	DUPAGE	10	4				
CONTRACT NO. 62B								
ILLINOIS FED. AID PROJECT								
	RTE.	RTE. SECTION 2625 (22-1HB-6)BP	RTE. SECTION COUNT 2625 (22-1HB-6)BP DUPAGE CONTRACT	RTE. SECTION COUNTY SHEETS 2625 (22-1HB-6)BP DUPAGE 10 CONTRACT NO. 6				

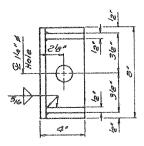




& Bearing Assembly

11"





PLAN

SIDE RETAINER Equivalent rolled ongle with stiffeners will be ollowed in lieu of welded plates.

CONTRACTOR SHALL VERIFY DIMENSIONS OF EXISTING BEARINGS REFORE REMOVING AND ORDERING NEW BEARINGS.

ENGINEER SHALL DETERMINE IF EXISTING ANCHOR BOLTS, WASHERS AND NUTS ARE REUSABLE. IF NOT, NEW ANCHOR BOLTS, MASHERS AND NUTS SHALL BE FURNISHED AND

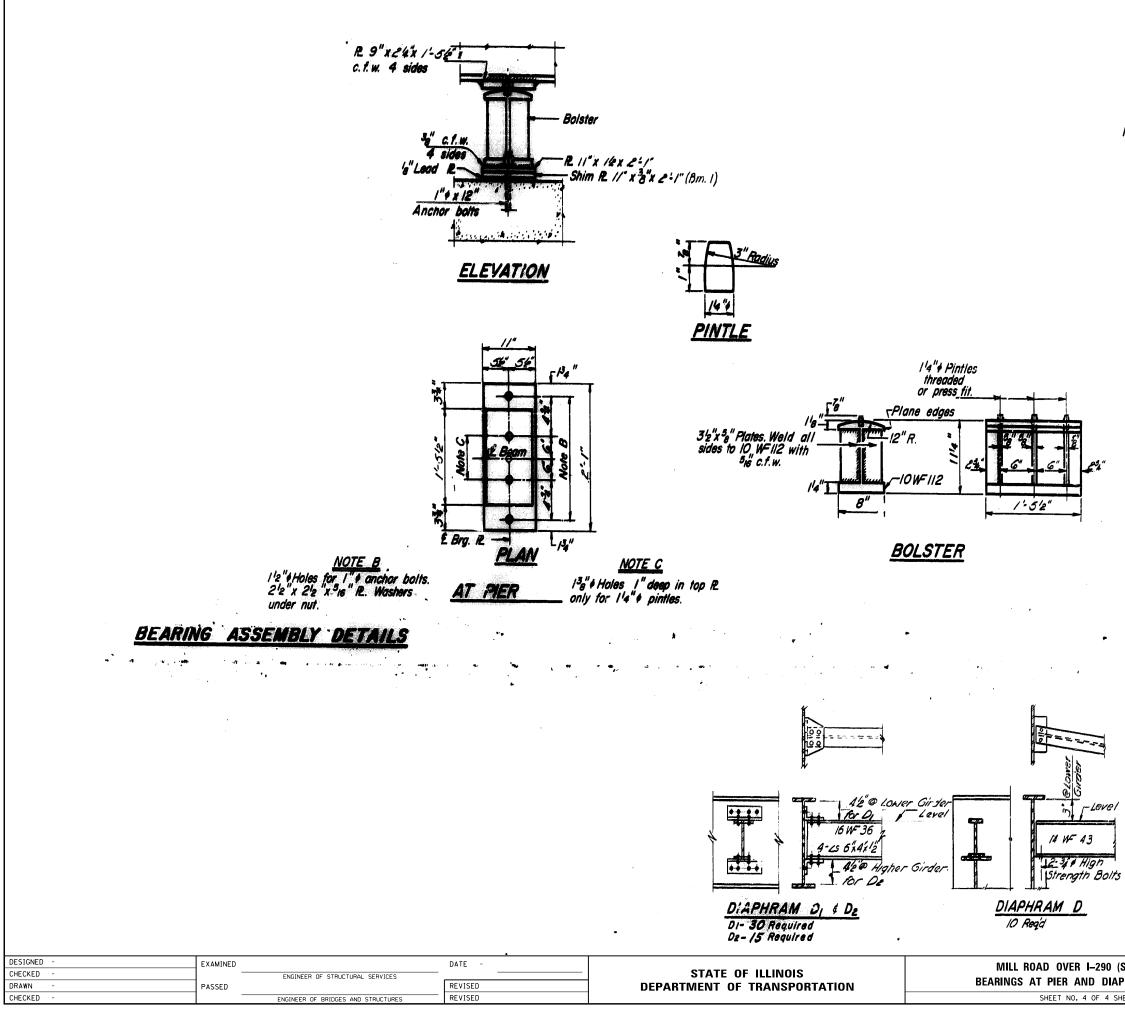
ALL STRICTIRAL STEEL SHALL BE AASHTO M-183.

BEARING ASSEMBLIES ARE INCLUDED IN THE UNIT BID PRICE FOR "ELASTOMERIC BEARING ASSEMBLY, TYPE 1".

BOLSTER ASSEMBLIES, SHIM PLATES, LEAD PLATES, SIDE RETAINERS ARE INCLUDED IN THE UNIT BID PRICE FOR "FURNISHING AND ERECTING STRUCTURAL

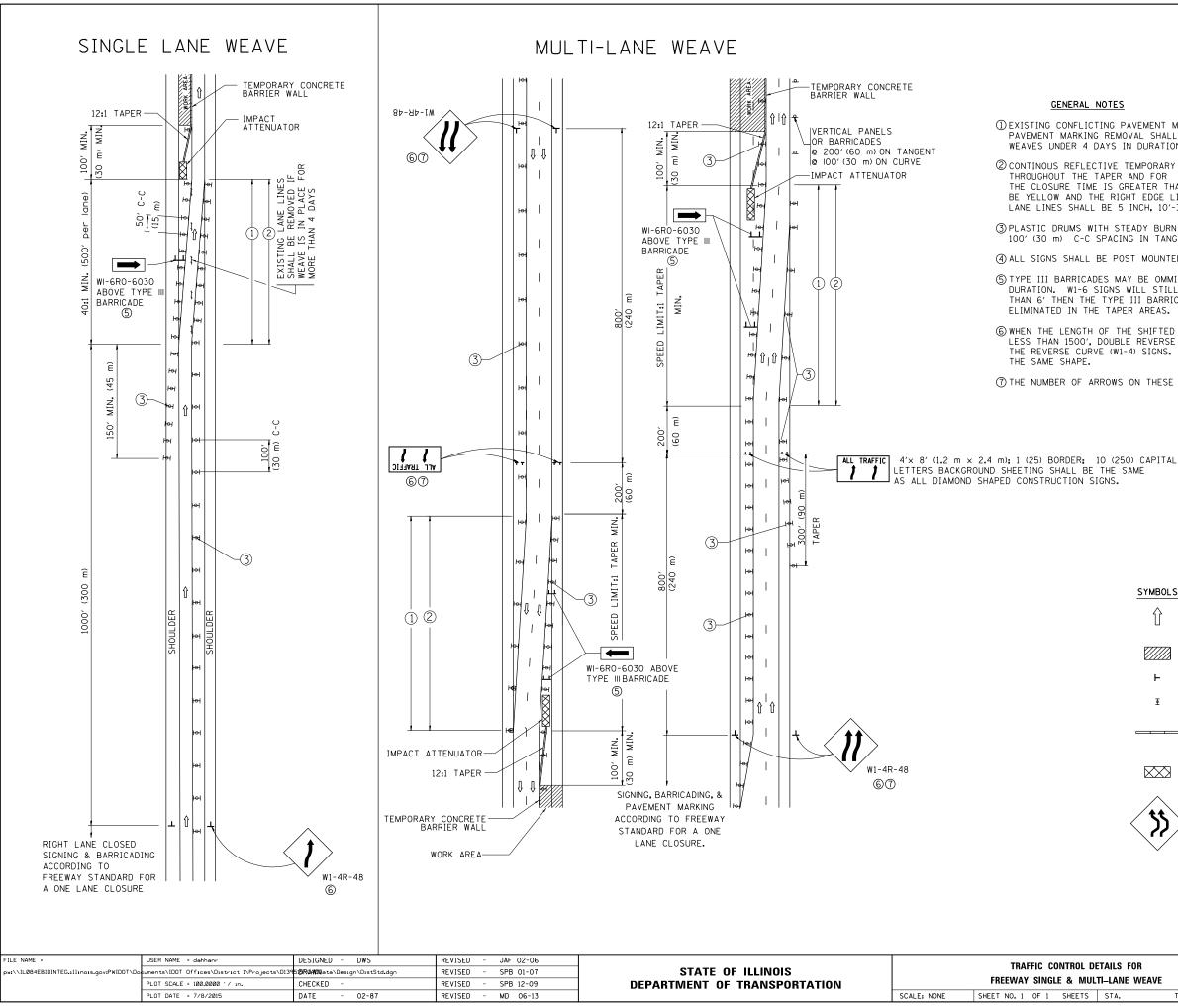
FOR INFORMATION ONLY

F.A.U RTE.	SECTION	COUNTY	TOTAL SHEETS	SHEET NO.					
2625	(22-1HB-6)BP	DUPAGE	10	6					
		CONTRACT NO. 62B17							
ILLINOIS FED. AID PROJECT									
	RTE.	RTE. SECTION 2625 (22-1HB-6)BP	RTE. SECTION COUNT 2625 (22-1HB-6)BP DUPAGE CONTRACT	RTE. SECTION COUNTY SHEETS 2625 (22-1HB-6)BP DUPAGE 10 CONTRACT NO. 6					



FOR INFORMATION ONLY

90 (SN 022-0109)	F.A.U RTE.	SECTION	COUNTY	TOTAL SHEETS	SHEET NO.				
DIAPHRAGM DETAILS	2625	(22-1HB-6)BP	DUPAGE	10	7				
DIAI IIIAOMI DETAILS			CONTRAC	T NO. 6	52B17				
4 SHEETS	ILLINOIS FED. AID PROJECT								



① EXISTING CONFLICTING PAVEMENT MARKING LINES SHALL BE REMOVED. PAVEMENT MARKING REMOVAL SHALL NOT BE REQUIRED FOR SINGLE LANE WEAVES UNDER 4 DAYS IN DURATION.

② CONTINOUS REFLECTIVE TEMPORARY PAVEMENT MARKING TAPE SHALL BE PLACED THROUGHOUT THE TAPER AND FOR 300' (90 m) ALONG SIDE THE WORK AREA WHERE THE CLOSURE TIME IS GREATER THAN FOURTEEN DAYS. THE LEFT EDGE LINE SHALL BE YELLOW AND THE RIGHT EDGE LINE SHALL BE WHITE. FOR MULTI-LANE WEAVES LANE LINES SHALL BE 5 INCH, 10'-30' (3 m-9 m) SKIP DASH, WHITE.

(3) PLASTIC DRUMS WITH STEADY BURN LIGHTS AT 50' (15 m) C-C SPACING IN TAPERS AND 100' (30 m) C-C SPACING IN TANGENTS.

(4) ALL SIGNS SHALL BE POST MOUNTED IF THE CLOSURE TIME EXCEEDS FOUR DAYS.

(5) TYPE III BARRICADES MAY BE OMMITTED FOR SINGLE-LANE WEAVES UNDER 24-HOURS IN DURATION. W1-6 SIGNS WILL STILL BE REQUIRED. IF THE WIDTH OF OFFSET IS LESS THAN 6' THEN THE TYPE III BARRICADE WITH ATTACHED ARROW SIGN PANEL CAN BE

(6) WHEN THE LENGTH OF THE SHIFTED SEGMENT (DISTANCE BETWEEN WEAVE POINTS) IS THE REVERSE CURVE (W1-4) SIGNS. ARROWS ON THE 4'X8' "ALL TRAFFIC" SIGNS SHALL BE

(7) THE NUMBER OF ARROWS ON THESE SIGNS SHALL MATCH THE NUMBER OF LANES OPEN TO TRAFFIC.

SYMBOLS

- **î**₽ DIRECTION OF TRAFFIC
- WORK AREA
- SIGN ON PORTABLE OR PERMANENT SUPPORT
- TYPE II BARRICADE OR DRUM WITH MONO-DIRECTIONAL ₫ STEADY BURNING LIGHT

TEMPORARY CONCRETE BARRIER WALL

 \mathbb{X}

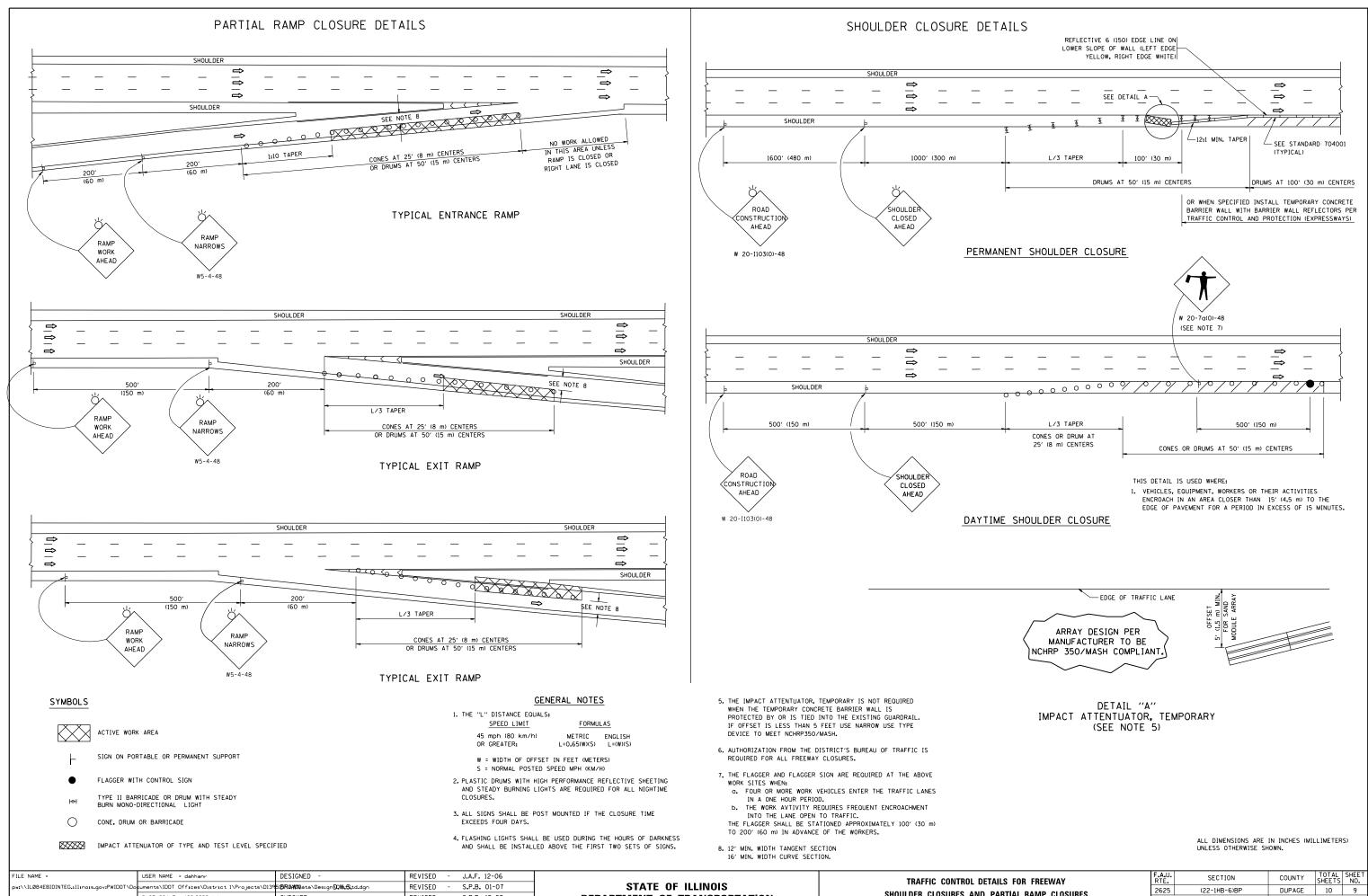
IMPACT ATTENUATOR

W24-1-48

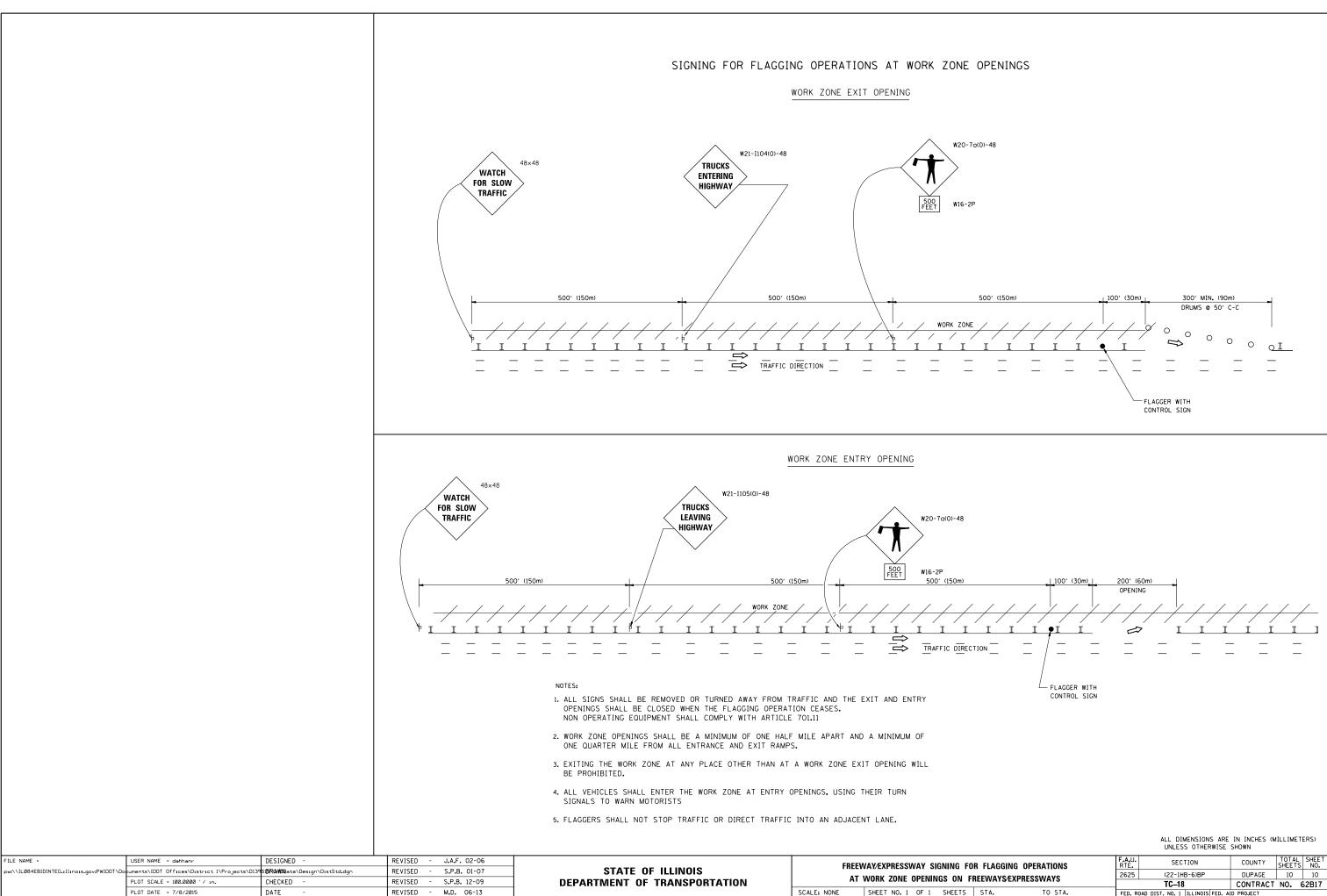
7

ALL DIMENSIONS ARE IN INCHES (MILLIMETERS) UNLESS OTHERWISE SHOWN

DETAILS FOR		F.A.U. RTE.	SECTION	COUNTY	TOTAL SHEETS	SHEET NO.						
ILTI-LANE WEAVE			2625	(22-1HB-6)BP	DUPAGE	10	8					
	LII-LANE WEAVE			TC-09	CONTRACT	NO. 6	52B17					
	STA.	TO STA.	FED. ROAD DIST. NO. 1 ILLINOIS FED. AID PROJECT									



FILE NAME =	USER NAME = dahhanr	DESIGNED -		J.A.F. 12-06			TRAFFIC CON	TROI DF	TAILS	FOR FREE	WAY	F.A.U. RTE.	SECTION	COUNTY	TOTAL SHEET SHEETS NO.
· ·	\IL084EBIDINTEG.1111no1s.gov:PWIDDT\Documents\IDDT_Offices\District_1\Projects\D13 61BR04UD oto\Design DDWsG itd.dgn			S.P.B. 01-07	STATE OF ILLINOIS		SHOULDER CLOSURES AND PARTIAL RAMP CLOSURES						(22-1HB-6)BP	DUPAGE	10 9
	PLOT SCALE = 100.0000 '/ in.	CHECKED -		S.P.B. 12-09	DEPARTMENT OF TRANSPORTATION							_	TC–17	CONTRACT	T NO. 62B17
	PLOT DATE = 7/8/2015	DATE - 11-96	REVISED -	M.D. 06-13		SCALE: NONE	SHEET NO. 1 OF	1 SHEE	ETS	STA.	TO STA.	FED. ROAD	DIST. NO. 1 ILLINOIS FED. A	ID PROJECT	



				UNLESS OTHERWISE SHOWN					
FOR FLAGGING OPERATIONS		F.A.U. RTE.	SECTION			COUNTY	TOTAL SHEETS	SHEET NO.	
FREEWAYS/EXPRESSWAYS			2625	(22-1HB-6)BP		DUPAGE	10	10	
			TC-18			CONTRACT	NO. 0	52B17	
	STA.	TO STA.	FED. ROAD DIST. NO. 1 ILLINOIS FED. AID PROJECT						