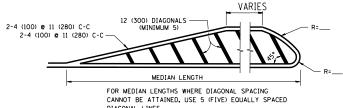


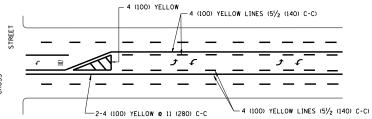
4' (1.2 m) OUTSIDE TO NO DIAGONALS OUTSIDE OF LINES \_\_ 2-4 (100) YELLOW @ 11 (280) C-C

## 4' (1.2 m) WIDE MEDIANS ONLY

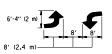


DIAGONAL LINE SPACING: 50' (15 m) C-C (LESS THAN 30MPH (50 km/h)) 75' (25 m) C-C 30MPH (50 km/h) TO 45MPH (70 km/h)) 150' (45 m) C-C (MORE THAN 45MPH (70 km/h))

## MEDIANS OVER 4' (1.2 m) WIDE

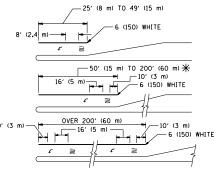


A MINIMUM OF TWO PAIRS OF TURN ARROWS SHALL BE USED, WHITE IN COLOR. ADDITIONAL PAIRS SHALL BE PLACED AT 200' (60 m) TO 300' (90 m) INTERVALS.



MEDIAN WITH TWO-WAY LEFT TURN LANE

# TYPICAL PAINTED MEDIAN MARKING

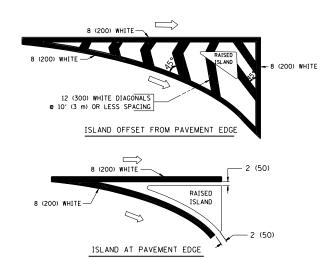


FULL SIZE LETTERS 8' (2.4 m) AND ARROWS SHALL BE USED.  $\P$  AREA = 15.6 SO. FT. (1.5 m² )  $\P$  AREA = 20.8 SO. FT. (1.9 m²)

\* TURN LANES IN EXCESS OF 400' (120 m) IN LENGTH MAY HAVE AN ADDITIONAL SET OF ARROW - "ONLY" INSTALLED MIDWAY BETWEEN THE OTHER TWO SETS OF ARROW - "ONLY".

TYPICAL LEFT (OR RIGHT) TURN LANE

## TYPICAL TURN LANE MARKING



# TYPICAL ISLAND MARKING

| TYPE OF MARKING   | WIDTH OF LINE   |                                    |   | CDACING / DEMARKS  |
|---|---|------------------------------------|---|--|
| TYPE OF MARKING   | WIDTH OF LINE   | PATTERN                            | COLOR   | SPACING / REMARKS  |
| CENTERLINE ON 2 LANE PAVEMENT   | 4 (100)   | SKIP-DASH                          | YELLOW  | 10' (3 m) LINE WITH 30' (9 m) SPACE  |
| CENTERLINE ON MULTI-LANE UNDIVIDED PAVEMENT   | 2 @ 4 (100)   | SOLID                              | YELLOW  | 11 (280) C-C   |
| NO PASSING ZONE LINES:<br>FOR ONE DIRECTION<br>FOR BOTH DIRECTIONS                                | 4 (100)<br>2 @ 4 (100)  | SOLID<br>SOLID                     | YELLOW<br>YELLOW  | 5½ (140) C-C FROM SKIP-DASH CENTERLINE<br>11 1280) C-C<br>OMIT SKIP-DASH CENTERLINE BETWEEN  |
| LANE LINES  | 4 (100)<br>5 (125) ON FREEWAYS  | SKIP-DASH<br>SKIP-DASH             | WHITE<br>WHITE  | 10' (3 m) LINE WITH 30' (9 m) SPACE  |
| DOTTED LINES (EXTENSIONS OF CENTER, LANE OR TURN LANE MARKINGS)                                   | SAME AS LINE BEING EXTENDED   | SKIP-DASH                          | SAME AS LINE BEING<br>EXTENDED                          | 2' (600) LINE WITH 6' (1.8 m) SPACE  |
| EDGE LINES  | 4 (100)   | SOLID                              | YELLOW-LEFT<br>WHITE-RIGHT                              | OUTLINE MOUNTABLE MEDIANS IN<br>YELLOW: EDGE LINES ARE NOT<br>USED NEXT TO BARRIER CURB  |
| TURN LANE MARKINGS  | 6 (150) LINE; FULL<br>SIZE LETTERS &<br>SYMBOLS (8' (2.4m))   | SOLID                              | WHITE   | SEE TYPICAL TURN LANE MARKING DETAIL   |
| TWO WAY LEFT TURN MARKING   | 2 @ 4 (100)<br>EACH DIRECTION<br>8' (2.4m) LEFT ARROW   | SKIP-DASH<br>AND SOLID<br>IN PAIRS | YELLOW  | 10' (3 m) LINE WITH 30' (9 m) SPACE FOR<br>SKIP-DASH: 5½ (140) C-C BETWEEN SOLID<br>LINE AND SKIP-DASH LINE<br>SEE TYPICAL TWO-WAY LEFT TURN<br>MARKING DETAIL     |
| CROSSWALK LINES (PEDESTRIAN)<br>A. DIAGONALS (BIKE & EQUESTRIAN)<br>B. LONGITUDINAL BARS (SCHOOL) | 2 @ 6 (150)<br>12 (300) @ 45°<br>12 (300) @ 90°   | SOLID<br>SOLID<br>SOLID            | WHITE<br>WHITE<br>WHITE                                 | NOT LESS THAN 6' (1.8 m) APART<br>2' (600) APART<br>2' (600) APART<br>5EE TYPICAL CROSSWALK MARKING DETAILS.   |
| STOP LINES  | 24 (600)  | SOLID                              | WHITE   | PLACE 4' (1,2 m) IN ADVANCE OF AND PARALLEL TO CROSSMALK, IF PRESENT, OTHERWISE, PLACE AT DESIRED STOPPING POINT. PARALLEL TO CROSSROAD CENTERLINE, WHERE POSSIBLE |
| PAINTED MEDIANS   | 2 @ 4 (100) WITH<br>12 (300) DIAGONALS<br>@ 45°<br>NO DIAGONALS USED FOR<br>4' (1.2 m) WIDE MEDIANS | SOLID                              | YELLOW:<br>TWO WAY TRAFFIC<br>WHITE:<br>ONE WAY TRAFFIC | 11 (280) C-C FOR THE DOUBLE LINE<br>SEE TYPICAL PAINTED MEDIAN MARKING.  |
| GORE MARKING AND<br>CHANNELIZING LINES  | 8 (200) WITH 12 (300)<br>DIAGONALS @ 45°  | SOLID                              | WHITE   | DIAGONALS:<br>15' (4.5 m) C-C (LESS THAN 30MPH (50 km/h))<br>20' (6 m) C-C 30MPH (50 km/h) TO 45MPH (70 km/h))<br>30' (9 m) C-C (OVER 45MPH (70 km/h))             |
| RAILROAD CROSSING   | 24 (600) TRANSVERSE<br>LINES; "RR" IS 6' (1.8 m)<br>LETTERS; 16 (400)<br>LINE FOR "X"               | SOLID                              | WHITE   | SEE STATE STANDARD 780001<br>AREA OF:<br>"R"*3.6 SO. FT. (0.33 m²) EACH<br>"X"*54.0 SO. FT. (5.0 m²)   |
| SHOULDER DIAGONALS  | 12 (300) <b>@</b> 45°   | SOLID                              | WHITE - RIGHT<br>YELLOW - LEFT                          | 50' (15 m) C-C (LESS THAN 30MPH (50 km/h))<br>75' (25 m) C-C (30 MPH (50 km/h) TO 45MPH (70 km/h))<br>150' (45 m) C-C (0VER 45MPH (70 km/h))                       |

FOR FURTHER DETAILS ON PAVEMENT MARKING REFER TO STANDARD SPECIFICATIONS FOR ROAD AND BRIDGE CONSTRUCTION AND STATE STANDARD 780001.

All dimensions are in inches (millimeters) unless otherwise shown.

| FILE NAME =                             | USER NAME = hardnettbr       | DESIGNED - | EVERS    | REVISED | -T. RAMMACHER | 10-27-94 |
|---|------------------------------|------------|----------|---------|---------------|----------|
| c:\pw_work\pwidot\hardnettbr\d0337694\D | stStd.dgn                    | DRAWN -    |          | REVISED | -C. JUCIUS    | 09-09-09 |
|   | PLOT SCALE = 100.0000 '/ in. | CHECKED -  |          | REVISED | -             |          |
|   | DLOT DATE - 7/10/2014        | DATE       | 07 10 00 | DEVICED |               |          |

TYPICAL CROSSWALK MARKING

DETAIL "B"

| STATE                               | 0F | ILLINOIS |  |  |
|-------------------------------------|----|----------|--|--|
| <b>DEPARTMENT OF TRANSPORTATION</b> |    |          |  |  |

|  | DISTRICT ONE              |                         | F.A. P.<br>RTE. | SECTION | COUNTY     | TOTAL<br>SHEETS                                   | SHEET<br>NO. |    |  |
|--|---------------------------|-------------------------|-----------------|---------|------------|---|--------------|----|--|
|  | TYPICAL PAVEMENT MARKINGS |                         |                 | 330     | (1&1Y)RS-3 | LAKE  | 60           | 48 |  |
|  |                           |                         |                 | TC-13   |            | CONTRACT NO.60VO3                                 |              |    |  |
|  | SCALE: NONE               | SHEET NO. 1 OF 1 SHEETS | STA.            | TO STA. | FED. RC    | FED. ROAD DIST. NO. 1   ILLINOIS FED. AID PROJECT |              |    |  |