09-19-14 LETTING ITEM 035

FOR INDEX OF SHEETS, SEE SHEET NO. 2

0

0

0

0

STATE OF ILLINOIS

DEPARTMENT OF TRANSPORTATION

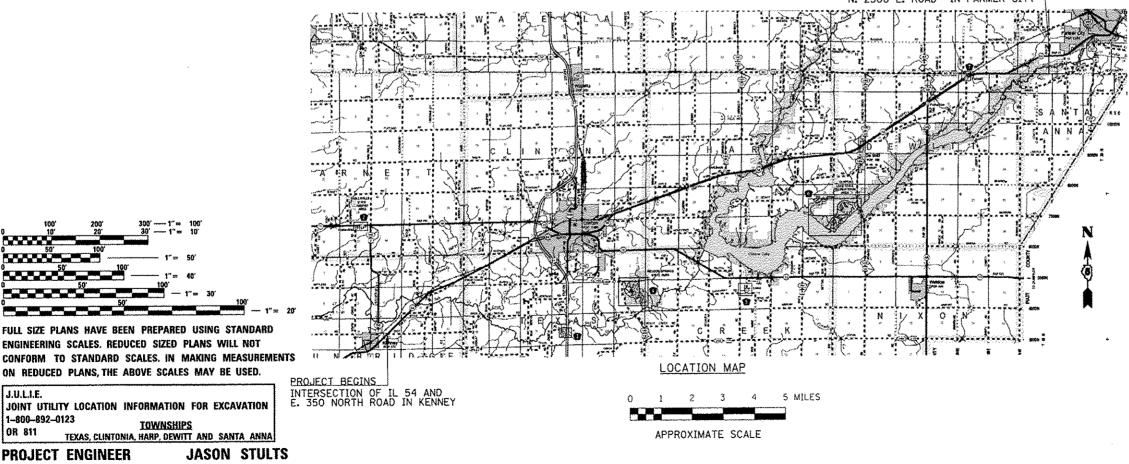
**DIVISION OF HIGHWAYS** 

**PROPOSED** HIGHWAY PLANS

> **FAP ROUTE 71 (IL 54) SECTION D5 EAB CONTROL 2015-1**

**EMERALD ASH BORER CONTROL KENNEY TO FARMER CITY DEWITT COUNTY** 

C-95-037-14



GROSS LENGTH = 114,787.20 FT. = 21.740 MILE

NET LENGTH = 114,787.20 FT. = 21.740 MILE

D-95-037-14

LOCATION OF SECTION INDICATED THUS: -

71 D5 EAB CONTROL 2015-1 DEWITT 5 1

STATE OF ILLINOIS DEPARTMENT OF TRANSPORTATION SUBMITTED JUNE 25

PRINTED BY THE AUTHORITY OF THE STATE OF ILLINOIS

PROJECT ENGINEER **PROJECT MANAGER** 

**RUSTIN KEYS BRIAN CASTRO** 

(217) 465-4181

**DESIGNER** 

1-800-892-0123

**CONTRACT NO. 70A82** 

## INDEX OF SHEETS

- 1 COVER
- 2 INDEX AND GENERAL NOTES
- 3 SUMMARY OF QUANTITIES
- 4 PRAIRIE REMNANT LOCATIONS
- 5 WETLAND LOCATION

## **HIGHWAY STANDARDS**

000001-06	STANDARD SYMBOLS, ABBREVIATIONS AND PATTERNS
001006	DECIMAL OF AN INCH AND OF A FOOT
701001-02	OFF-ROAD OPERATIONS, 2L, 2W, MORE THAN 15' (4.5 M) AWAY
701006-05	OFF-ROAD OPERATIONS, 2L, 2W, 15' (4.5 M) TO 24" (600 MM) FROM PAVEMENT EDGE
701201-04	LANE CLOSURE, 2L, 2W, DAY ONLY, FOR SPEEDS >= 45 MPH
701301-04	LANE CLOSURE, 2L, 2W, SHORT TIME OPERATIONS
701311-03	LANE CLOSURE, 2L, 2W, MOVING OPERATIONS - DAY ONLY
701901-03	TRAFFIC CONTROL DEVICES

## **GENERAL NOTES**

#### G.N. - 100

ENGLISH UNITS OF MEASUREMENT SHALL GOVERN OVER AND SUPERSEDE ANY METRIC UNITS SHOWN IN THIS CONTRACT. WHERE INCLUDED, METRIC UNITS ARE FOR INFORMATION ONLY.

### G,N, - 201SP

TREES TO BE REMOVED ARE TO NOT BE WITHIN THE RAILROAD RIGHT-OF-WAY. TREES THAT ARE CUT WITHIN THE IDOT RIGHT-OF-WAY SHOULD NOT BE ALLOWED TO FALL WITHIN THE RAILROAD RIGHT-OF WAY. THE CONTRACTOR IS NOT ALLOWED TO PERFORM WORK WITHIN THE RAILROAD RIGHT-OF-WAY WITHOUT AUTHORIZATION FROM THE RAILROAD. THE ENGINEER WILL MAKE FINAL DETERMINATION OF WHICH TREES ARE TO BE REMOVED.

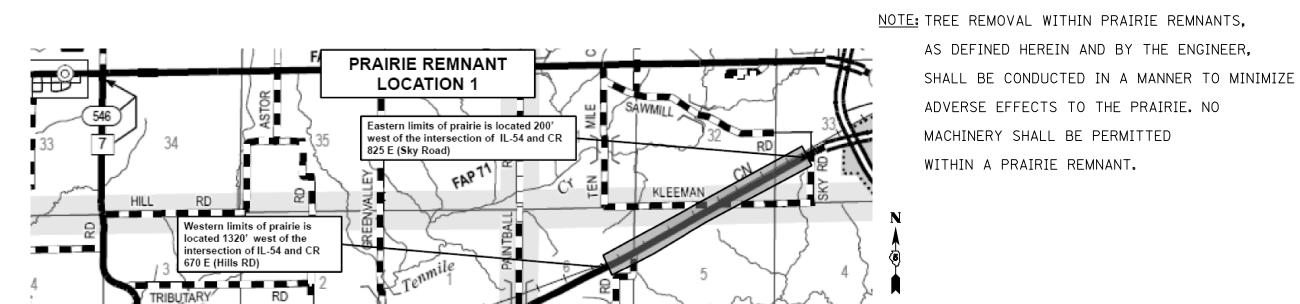
FILE NAME =	USER NAME = pertrob	DESIGNED -	REVISED ~	STATE OF ILLINOIS DEPARTMENT OF TRANSPORTATION  SCALE: SHEET 2	INDEX	, GENER	AL NOTES		F.A.P. RTE.	SECTION	COUNTY	TOTAL SHEET SHEETS NO.		
c:\p==eork\p=idos\c=strob\d0402165\D572	182-shtrindexendgerier slino tex.dgn	DRAWN -	REVISED -				AND HE	CHIMAY	STANDARDS		71	05 EAB CONTROL 2015-1	DEWITT	5 2
	PLOT SCALE = 48.0020 '/ in.	CHECKED -	REVISED -	DEPARTMENT OF TRANSPORTATION			Wish His		_,				1 2 2 1 2 1 2 1 2	T NO. 70A82
#MODELNAME#	PLOT DATE * 6/24/2814	DATE -	REVISED -		SCALE:	SHEET 2	0F 5	SHEET	5) STA.	TO STA.		RUNDIS FED. A	NID PROJECT	

# **SUMMARY OF QUANTITIES**

			FAP 71 (IL 54)
			DEWITT COUNTY
			RURAL (100% STATE)
			0031
CODE NO.	ITEM	UNIT	TOTAL QUANTITY
140.		A.A.A.A.A.A.A.A.A.A.A.A.A.A.A.A.A.A.A.	
20100210	TREE REMOVAL (OVER 15 UNITS DIAMETER)	UNIT	2500
		. 01144	1.0
67100100	MOBILIZATION	LSUM	1.0
70100450	TRAFFIC CONTROL AND PROTECTION, STANDARD 701201	L SUM	1.0

3

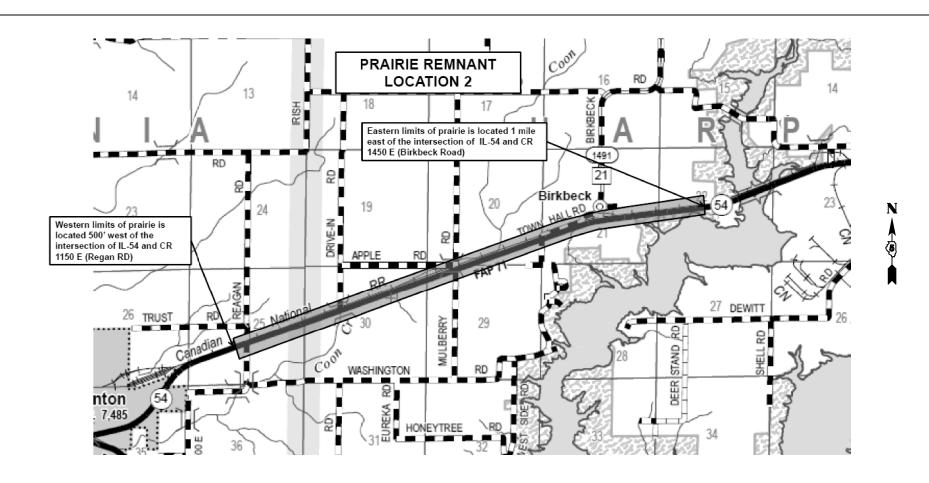
					SUMMARY OF QUANTITIES	RTE. SECTION COUNTY TOTAL SMEET NO.
FRE NAME =	USER NAME = onevob	DESIGNED -	REVISED -	STATE OF ILLINOIS		71   05 EAB CONTROL 2015-1   DEWITT   5   3
et\p=_wark\puldot\&&atrob\d\$482165\D576	PLOT SCALE * 48.8888 '/ Im.	CHECKED -		DEPARTMENT OF TRANSPORTATION	SCALE: SHEET 3 OF 5 SHEETS STA,	TO STA.
*MODELNAME*	PLOT DATE = \$/24/2014	DATE -	REVISED -			



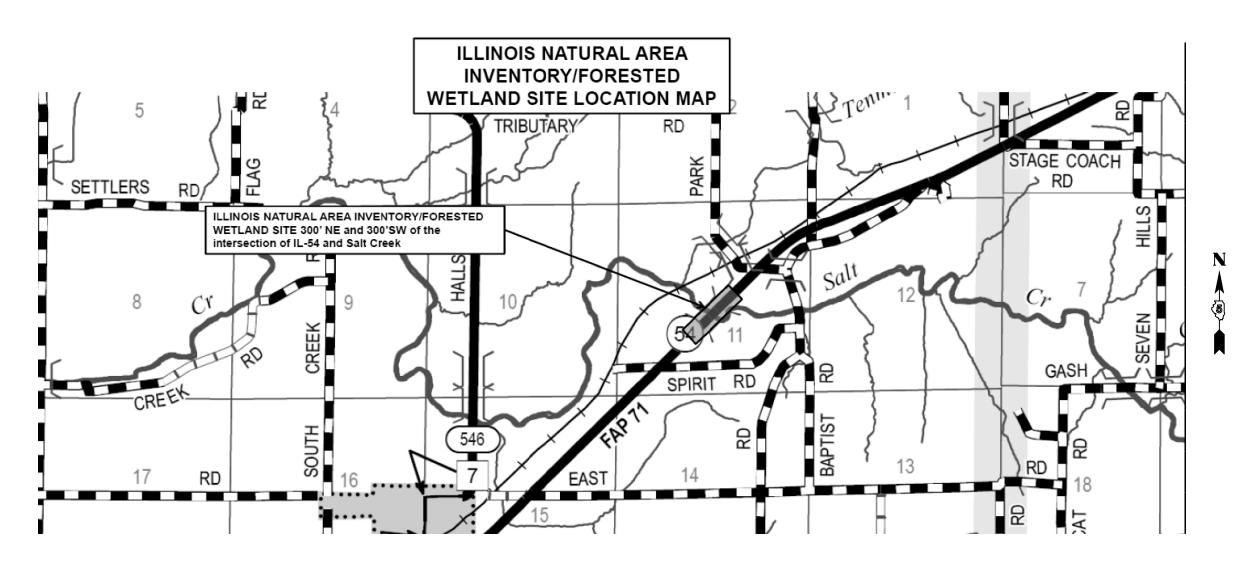
BURNS \

STAGE COACH

> RD



FILE N	NAME =	USER NAME = castrob	DESIGNED -	REVISED -			PRAIRIE REMNANT LOCATION	F.A.P.	SECTION	COUNTY	TOTAL SHEET
c:\pw_	work\pwidot\castrob\d0402165\D570	82-sht-environmental.dgn	DRAWN -	REVISED -	STATE OF ILLINOIS		THAINE HEMMANT EGGATION	71	D5 EAB CONTROL 2015-1	DEWITT	5 4
		PLOT SCALE = 80.0000 '/ in.	CHECKED -	REVISED -	DEPARTMENT OF TRANSPORTATION					CONTRAC	T NO. 70A82
\$MODE	LNAME\$	PLOT DATE = 6/24/2014	DATE -	REVISED -		SCALE:	SHEET 4 OF 5 SHEETS STA.			PROJECT	



NOTE: TREE REMOVAL SHALL NOT TAKE PLACE WITHIN THE WETLANDS AREA OUTLINED IN THE MAP ABOVE.

FILE NAME =	USER NAME = castrob	DESIGNED -	REVISED -			WETLAND LOCATION					F	F.A.P.	SECTION	COUNTY	TOTAL	HEET
c:\pw_work\pwidot\castrob\d0402165\D570	82-sht-environmental.dgn	DRAWN -	REVISED -	STATE OF ILLINOIS							l l	71	D5 EAB CONTROL 2015-1	DEWITT	5	5
	PLOT SCALE = 80.0000 '/ in.	CHECKED -	REVISED -	DEPARTMENT OF TRANSPORTATION										CONTRAC	T NO. 7	)A82
\$MODELNAME\$	PLOT DATE = 6/24/2014	DATE -	REVISED -		SCALE:	SHEET 5	OF	5 SHEE	ETS ST	A. TO STA.				ID PROJECT		