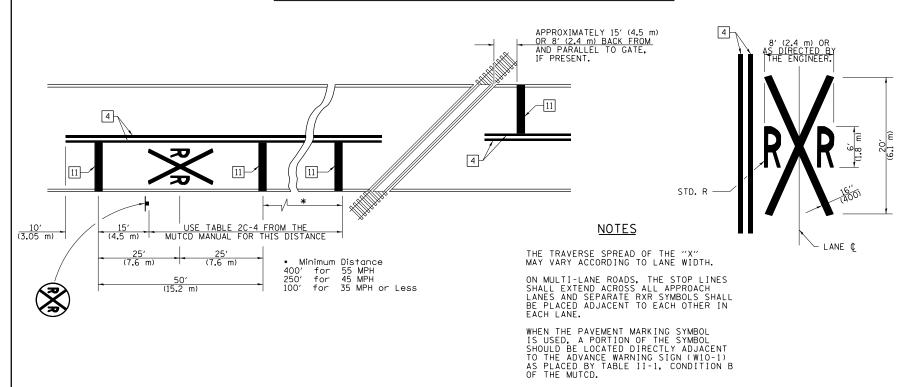
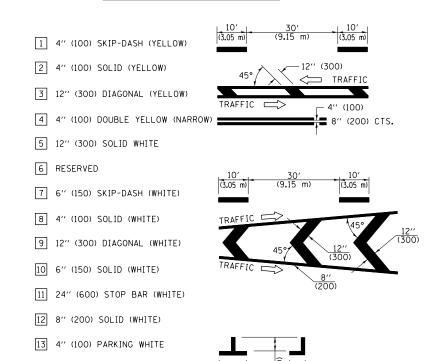
PAVEMENT MARKINGS AT RAILROAD-HIGHWAY GRADE CROSSING

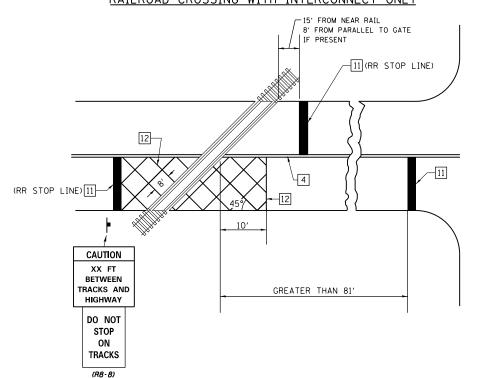


SUPPLEMENTAL PAVEMENT MARKING TREATMENT FOR RAILROAD-HIGHWAY GRADE CROSSING

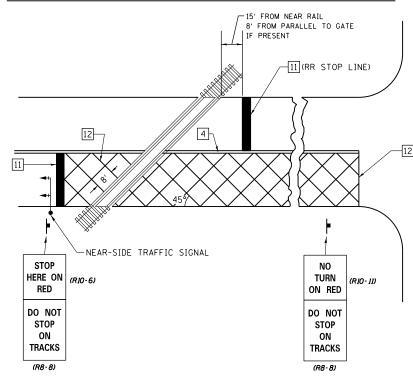
PAVEMENT MARKING LEGEND



RAILROAD CROSSING WITH INTERCONNECT ONLY



RAILROAD CROSSING WITH INTERCONNECT AND PRE-SIGNALS



GENERAL NOTES

- SUPPLEMENTAL PAVEMENT MARKINGS TO BE INSTALLED ONLY ON APPROACHES TO INTERSECTIONS CONTROLLED BY TRAFFIC SIGNALS WHICH ARE INTERCONNECTED WITH THE RAILROAD WARNING SIGNALS.
- 2. EXTEND PAVEMENT MARKINGS TO THE INTERSECTION ONLY WHERE NEAR-SIDE TRAFFIC SIGNALS ARE USED.

NOT TO SCALE

Note: All dimensions are in INCHES (millimeters) unless otherwise shown.

							DI	ISTRICT 7 DETA	IL NO. 78	8000	001
FILE NAME =	USER NAME = steffenmk	DESIGNED -	REVISED -		PAVEMENT N	MARKING AND RAISED REFLECTIVE PAVEMENT MARKERS	F.A.U. RTF.	SECTION	COUNTY	TOTAL	L SHEET
c:\pw_work\pwidot\steffenmk\d0157803\D7	4282-sht-details.dgn	DRAWN -	REVISED -	STATE OF ILLINOIS (RURAL & URBAN APPLICATIONS)		8379	(12R)N	Effinaham	36	18	
	PLOT SCALE = 100.0000 ' / in.	CHECKED -	REVISED -	DEPARTMENT OF TRANSPORTATION		(KUKAL & UKBAN APPLICATIONS)			CONTRACT	T NO.	74282
	PLOT DATE = 5/8/2014	DATE -	REVISED -		SCALE:	SHEET NO. 4 OF 4 SHEETS STA. TO STA.		ILLINOIS FED.	AID PROJECT		