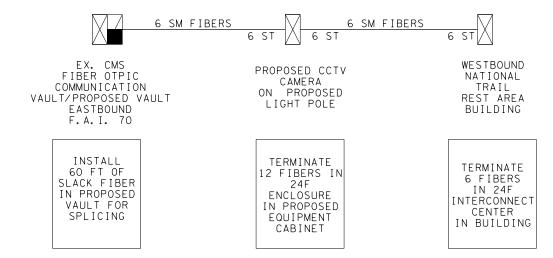
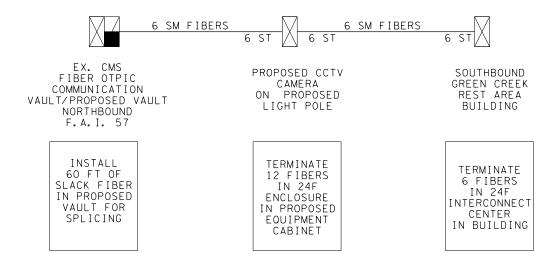
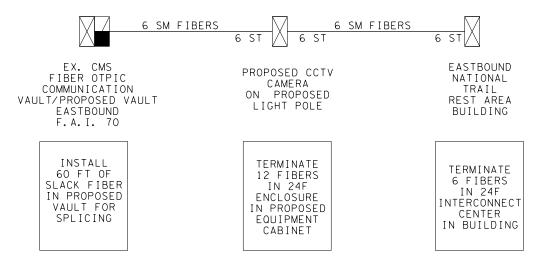
PROPOSED FIBER OPTIC TERMINATION (6 SINGLE MODE) EFFINGHAM COUNTY WESTBOUND NATIONAL TRAIL REST AREA



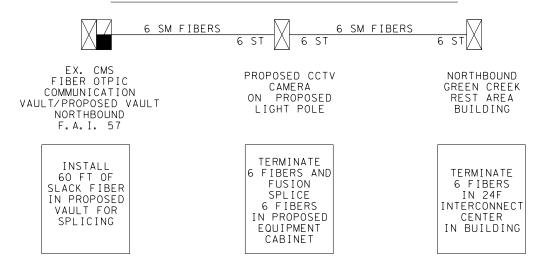
PROPOSED FIBER OPTIC TERMINATION (6 SINGLE MODE) EFFINGHAM COUNTY SOUTHBOUND GREEN CREEK REST AREA



PROPOSED FIBER OPTIC TERMINATION (6 SINGLE MODE) EFFINGHAM COUNTY EASTBOUND NATIONAL TRAIL REST AREA



PROPOSED FIBER OPTIC TERMINATION (6 SINGLE MODE) EFFINGHAM COUNTY NORTHBOUND GREEN CREEK REST AREA



FILE NAME =	USER NAME = steffenmk	DESIGNED -	REVISED -				F.A.I. RTE.	SECTION	COUNTY	TOTAL S	EET
c. tpw_work tpwtdocttsterrermik tdesdes /5 tb		DRAWN -	REVISED -	STATE OF ILLINOIS	PROPOSED FIBER OPTIC TERMINATION DIAGRAM		VAR	D7 ITS 2014	•	72	24
	PLOT SCALE = 5000.0000 '/ in.	CHECKED -	REVISED -	DEPARTMENT OF TRANSPORTATION				CUMBERLAND	CONTRAC	T NO. 7	<u>43</u>
	PLOT DATE = 6/26/2014	DATE -	REVISED -		SCALE:	SHEET NO. 1 OF 1 SHEETS STA. TO STA.	CLARK & LAV	VRENCE ILLINOIS			