# STATE OF ILLINOIS DEPARTMENT OF TRANSPORTATION

### 

#### D-98-105-17



### **INDEX OF SHEETS**

 $\circ$ 

 $\circ$ 

 $\circ$ 

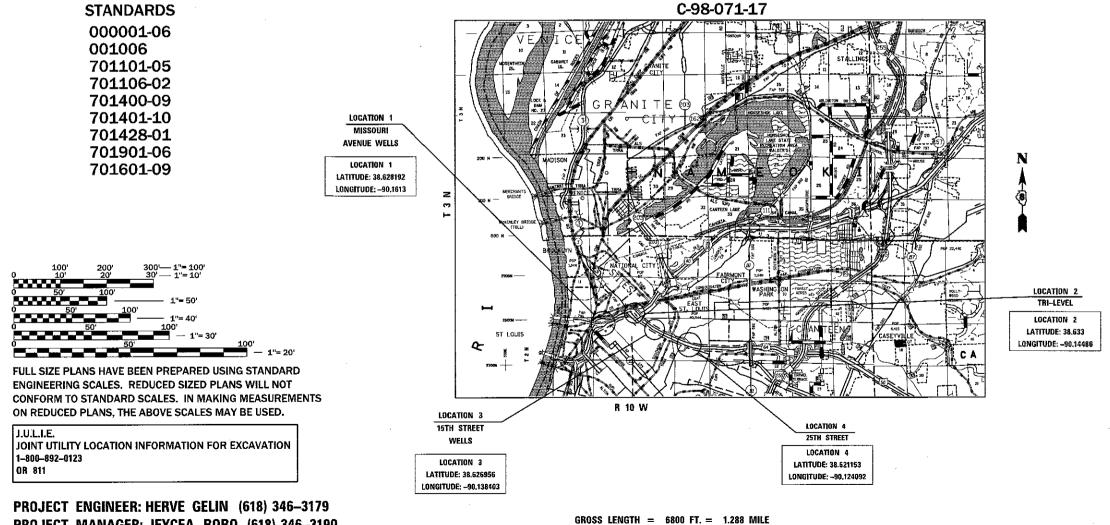
- 1 COVER SHEET AND STANDARDS
- 2 GENERAL NOTES, COMMITMENTS AND ADT
- 3 SUMMARY OF QUANTITIES
- 4 LOCATION NO. 1: SITE PLAN MISSOURI AVENUE WELLS
- 5 LOCATION NO. 2: SITE PLAN TRI-LEVEL WELLS
- 6 LOCATION NO. 3: SITE PLAN 15TH ST. WELLS
- 7 LOCATION NO. 4: SITE PLAN 25TH ST. WELLS
- 8 TYPICAL WELL DETAILS LOCATION 2, 3, 4
- 9 TYPICAL WELL DETAILS LOCATION 1

### PROPOSED HIGHWAY PLANS

VARIOUS ROUTES
SECTION DIST 8 DEEP WELLS 2018-1

## WELL TREATMENT VARIOUS COUNTIES

**NET LENGTH = 6800 FT. = 1.288 MILE** 



STATE OF ILLINOIS
DEPARTMENT OF TRANSPORTATION

SUBMITTED

REGIONAL ENGINEER

20

ENGINEER OF DESIGN AND ENVIRONMENT

20

DISCORD OF PROCESSAL PERFENT

PRINTED BY THE AUTHORITY OF THE STATE OF ILLINOIS

PROJECT MANAGER: JEYCEA BOBO (618) 346-3190

CONTRACT NO. 76K87

#### GENERAL NOTES

- THE STANDARDS AND REVISION NUMBERS LISTED SHALL APPLY TO THIS PROJECT.
- WHERE SECTION OR SUB-SECTION MONUMENTS ARE ENCOUNTERED, THE ENGINEER SHALL BE NOTIFIED BEFORE SUCH MONUMENTS ARE REMOVED. THE CONTRACTOR SHALL PROTECT AND CAREFULLY PRESERVE ALL PROPERTY MARKERS AND MONUMENTS UNTIL THE OWNER, AN AUTHORIZED SURVEYOR OR AGENT HAS WITNESSED OR OTHERWISE REFERENCED THE LOCATION.
- ILLINOIS STATE LAW REQUIRES A 48-HOUR NOTICE TO BE GIVEN TO UTILITIES BEFORE DIGGING. FIELD MARKING OF FACILITIES MAY BE OBTAINED BY CONTACTING J.U.L.I.E. (1-800-892-0123 OR 811) OR FOR NON-MEMBERS THE UTILITY COMPANY DIRECTLY.
- ALL WELLS REQUIRE SEALING OF MISCELLANEOUS OPENINGS IN THE WELL HEAD TO PREVENT LEAKAGE DURING TREATMENT OPERATIONS. THIS WORK WILL NOT BE PAID FOR SEPARATELY, BUT WILL BE INCLUDED IN COST OF THE SPECIFIED TREATMENT METHODS.
- THE DEPARTMENT RESERVES THE RIGHT TO NOTIFY THE CONTRACTOR TO CHANGE THE SEQUENCE OF WELL CLEANING IF NEEDED TO ENSURE PROPER DEWATERING NEEDS FOR THE DEPARTMENT. THE CONTRACTOR SHALL ALLOW 24 HOURS BETWEEN WELL TREATMENTS. THE CONTRACTOR SHALL INSTALL THE TEMPORARY DISCHARGE PIPES BACK INTO THE WELL DISCHARGE PIPES. ALL DISCHARGE WATER SHALL BE DISCHARGED INTO THE WELL FORCE MAINS.
- THE DEPARTMENT STRONGLY ENCOURAGES THE PRIME CONTRACTOR AND THEIR APPROVED SUB-CONTRACTORS TO HIRE MINORITY, WOMEN AND DISADVANTAGED INDIVIDUALS FROM ITS FEDERALLY FUNDED HIGHWAY CONSTRUCTION CAREERS TRAINING PROGRAM (HCCTP) TO HELP MEET WORKFORCE AND TRAINEE GOALS. THIS PROGRAM IS TRAINING MINORITIES, WOMEN AND DISADVANTAGED INDIVIDUALS IN HIGHWAY CONSTRUCTION-RELATED SKILLS, E.G., MATH FOR THE TRADES, JOB READINESS, TECHNICAL SKILLS COURSEWORK (CARPENTRY, CONCRETE FLATWORK, BLUEPRINT READING, SITE PLANS, SITE WORK, TOOLS USE, ETC.) AND OSHA 10 HOUR CERTIFICATION. TO PREPARE THEM FOR A CAREER IN THE HIGHWAY CONSTRUCTION TRADES. GRADUATES ARE WELL-TRAINED AND READY TO BECOME PRODUCTIVE ENTRY-LEVEL CONSTRUCTION WORKERS, CONTACT THE DISTRICT 8 EEO OFFICE AT 618-346-3360 AND/OR THE HCCTP COORDINATOR AT 618-874-6528 TO LEARN MORE ABOUT THE PROGRAM AND FOR ASSISTANCE IN MEETING WORKFORCE AND TRAINEE GOALS.

COMMITMENTS NONE

### FUNCTIONAL CLASSIFICATION RURAL MINOR ARTERIAL

LOCATION 1 WB: 2018 ADT = 41600 S.U.=2.0% M.U.=8.7%

LOCATION 2 NB: 2018 ADT = 36500 S.U.=3.2% M.U.=9.6%

EB: 2018 ADT = 49200 S.U.=2.4% M.U.=7.7%

LOCATION 3 EB RAMP: 2018 ADT = 2800 WB: 2018 ADT = 7200 S.U.=4.5% M.U.=4.5%

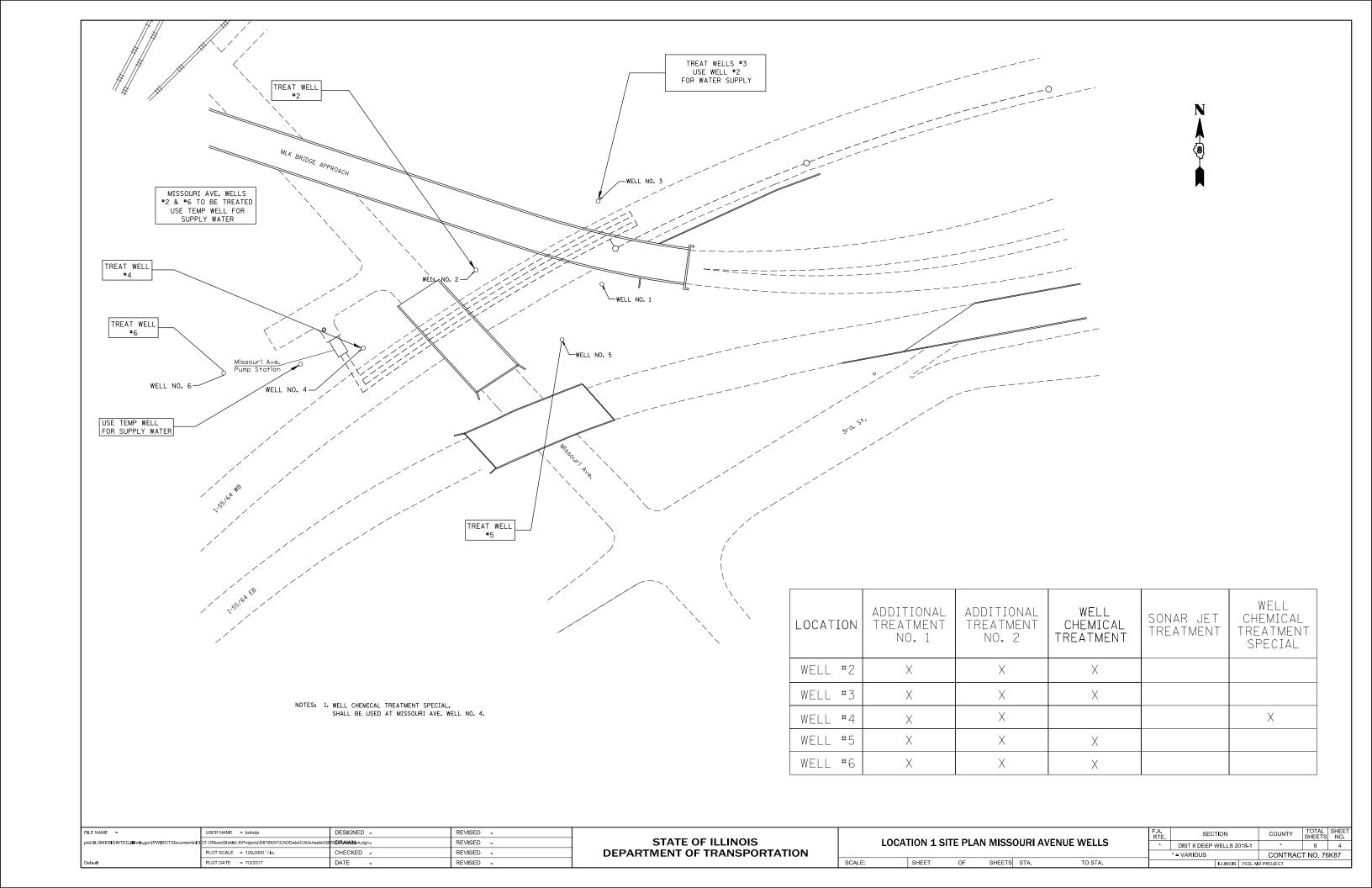
LOCATION 4 S.U.=2.7% M.U.=1.1%

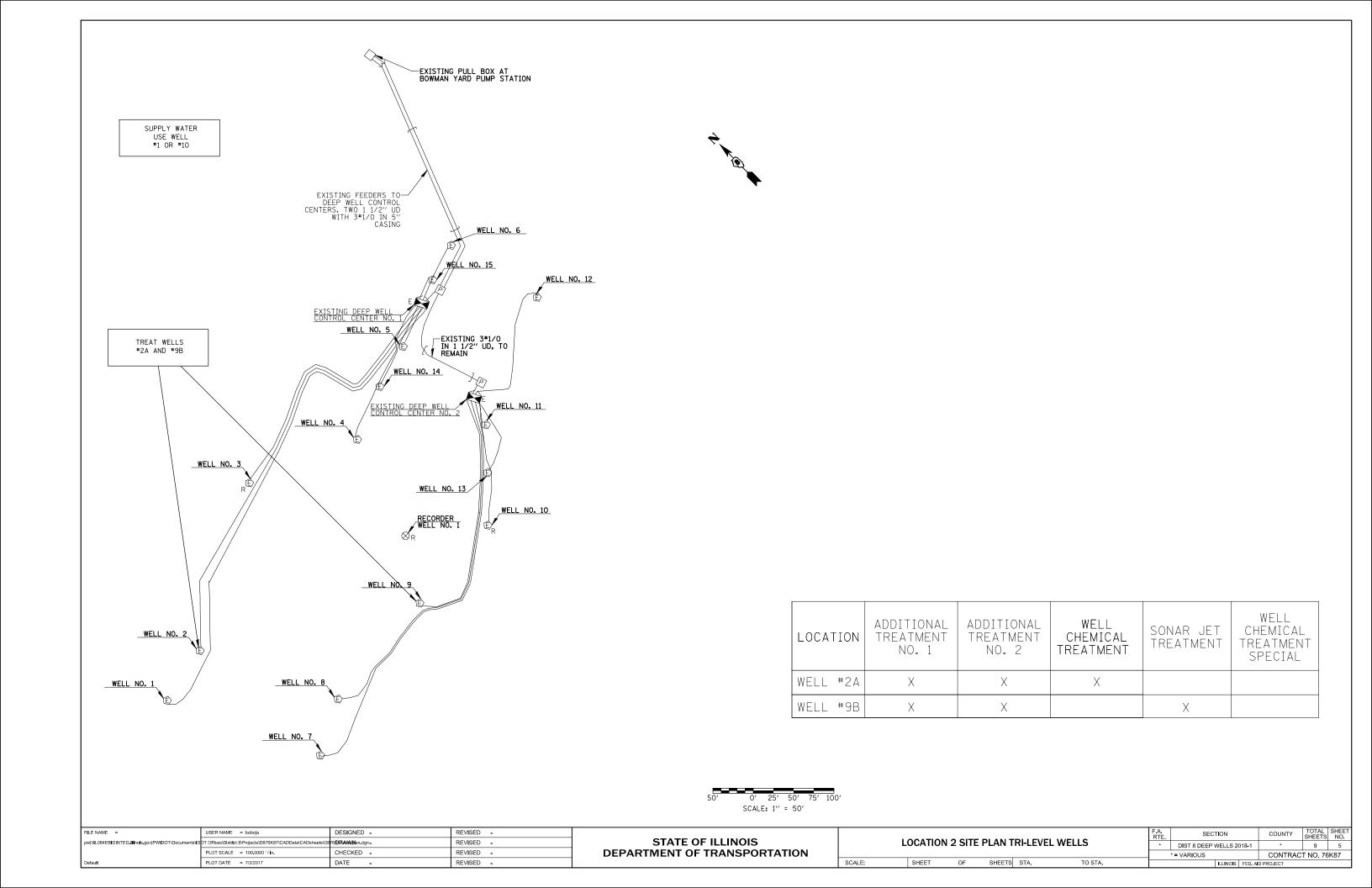
FILE NAME =	USER NAME = boboja	DESIGNED -	REVISED -		ON  GENERAL NOTES, COMMITMENTS  AND ADT  SCALE: SHEET OF SHEETS STA. TO STA.		MENTS	F.A. RTF	SECTIO	N	COUNTY	TOTAL SHEET		
pw:\\IL084EBIDINTEG.IIIinois.gov:PWIDOT\Documents\ID	DT Offices\District 8\Projects\D876K87\CADData\CADsheets\D8	376 <b>BRANN N</b> andgn	REVISED -	STATE OF ILLINOIS		GLITE		,	III EII I	*	DIST 8 DEEP WE	LLS 2018-1	*	9 2
	PLOT SCALE = 100.0000'/in.	CHECKED -	REVISED -	DEPARTMENT OF TRANSPORTATION			А	AND ADI			* = VARIOUS		CONTRAC	T NO. 76K87
Default	PLOT DATE = 7/3/2017	DATE -	REVISED -		SCALE:	SHEET	OF	SHEETS STA.	TO STA.		ILI	INOIS FED. AII	PROJECT	

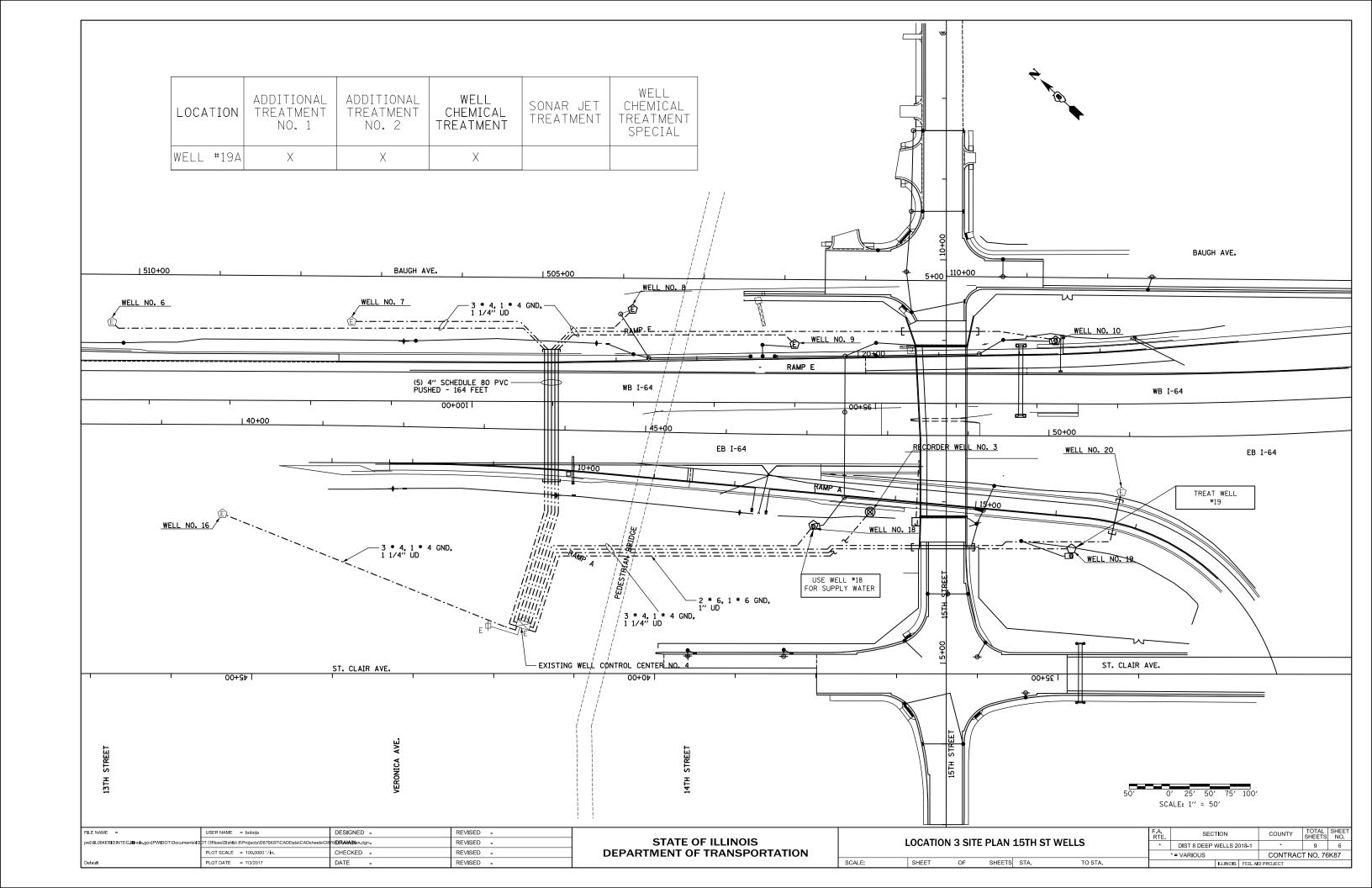
STATE   COATION   COATION   ST. CLAIR				••	CONSTRUCTION CODE								
COOK   PROPERTY NO.					LOCATION 1	LOCATION 2				Τ -			
INTEL   CONTROL NO   PROTECTION, STANDARD TOTAL   CONTROL NO   PROTECT			1							<del> </del>			
1001000 VBSL127ATON		ITEM .	UNIT										
DICCESS TRAFFIC CONTROL AND PROTECTION, STANDARD TOLAGY  DICCESS TRAFFIC CONTROL AND PROTECTION, STANDARD TOLAGY  LSUM 1  DICCESS TRAFFIC CONTROL AND PROTECTION, STANDARD TOLAGY  LSUM 1  LSU	NO.			QUANTITY	URBAN 🗸	URBAN 🛩	URBAN ~	URBAN ←					
1500   1500	67100100	MOBILIZATION	LSUM	. 1	0. 25	0.25	0. 25	0.25					
D1026280 TRIFFIC CONTROL AND PROTECTION, STANDARD TOIS01						,				-			
102635 TRAFFIC CONTROL AND PROTECTION, STANDARD TO SOIL 2020358 ADDITIONAL TREATMENT NO. 1  24CH 10 5 2 1 2  2020359 ADDITIONAL TREATMENT NO. 2  EACH 10 5 2 1 2  2020359 ADDITIONAL TREATMENT NO. 2  EACH 10 5 2 1 2  2020359 SONAR-UET TREATMENT  24CH 2 1 1 1 1 1 2  20203700 WELL CHEMICAL TREATMENT  25CH 2 1 1 1 1 1 1 2  20203700 WELL CHEMICAL TREATMENT, SPECIAL  25CH 2 1 1 1 1 1 1 1 2  20203700 WELL CHEMICAL TREATMENT, SPECIAL  25CH 2 1 1 1 1 1 1 1 1 1 1 1 1 1 1 1 1 1 1	70100800	TRAFFIC CONTROL AND PROTECTION, STANDARD 701401	LSUM	1	0.34	0.33	0.33						
2300353 AD0ITIONAL TREATMENT NO. 1 EACH 10 5 2 1 2 2 3 3 3 3 3 3 3 3 3 3 3 3 3 3 3 3													
2000 2000 2000 2000 2000 2000 2000 200	70102630	TRAFFIC CONTROL AND PROTECTION, STANDARD 701601	LSUM	1	,			1 .					
2000 2000 2000 2000 2000 2000 2000 200	X0300358	ADDITIONAL TREATMENT NO. 1	EACH	10	5	2	1	2					
SOUTH   SOUT								_					
0943700 WELL CHEMICAL TREATMENT EACH 7 4 1 1 :	X0300359	ADDITIONAL TREATMENT NO. 2	EACH	10	5	2	1	2					
0943705 WELL CHEMICAL TREATMENT, SPECIAL EACH I I  5076604 TRAINES TRAINING PROGRAM GRADUATE  HOUR: 500 500	X0325850	SONAR-JET TREATMENT	EACH	2		1		. 1					
0943705 WELL CHEMICAL TREATMENT, SPECIAL EACH I I  5076604 TRAINES TRAINING PROGRAM GRADUATE  HOUR: 500 500						•							
DOTGGOM TRAINES TRAINING PROGRAM GRADUATE  HOUR 500 500  HOUR 500 500	X0943700	WELL CHEMICAL TREATMENT	EACH	7	4	1	1	1					
DOTGGOM TRAINES TRAINING PROGRAM GRADUATE  HOUR 500 500  HOUR 500 500													
TRAINEES TRAINING PROGRAM GRADUATE  HOUR 500 500  TRAINEES TRAINEES TRAINING PROGRAM GRADUATE  HOUR 500 500  TRAINEES TRAINEE	X0943705 	WELL CHEMICAL TREATMENT, SPECIAL	EACH	1,	1								
	10076604	TRAINEES TRAINING PROGRAM GRADUATE	HOUR	500	500								
						·							
						· · · · · · · · · · · · · · · · · · ·							
						<del>.</del>	-						
						· · ·							

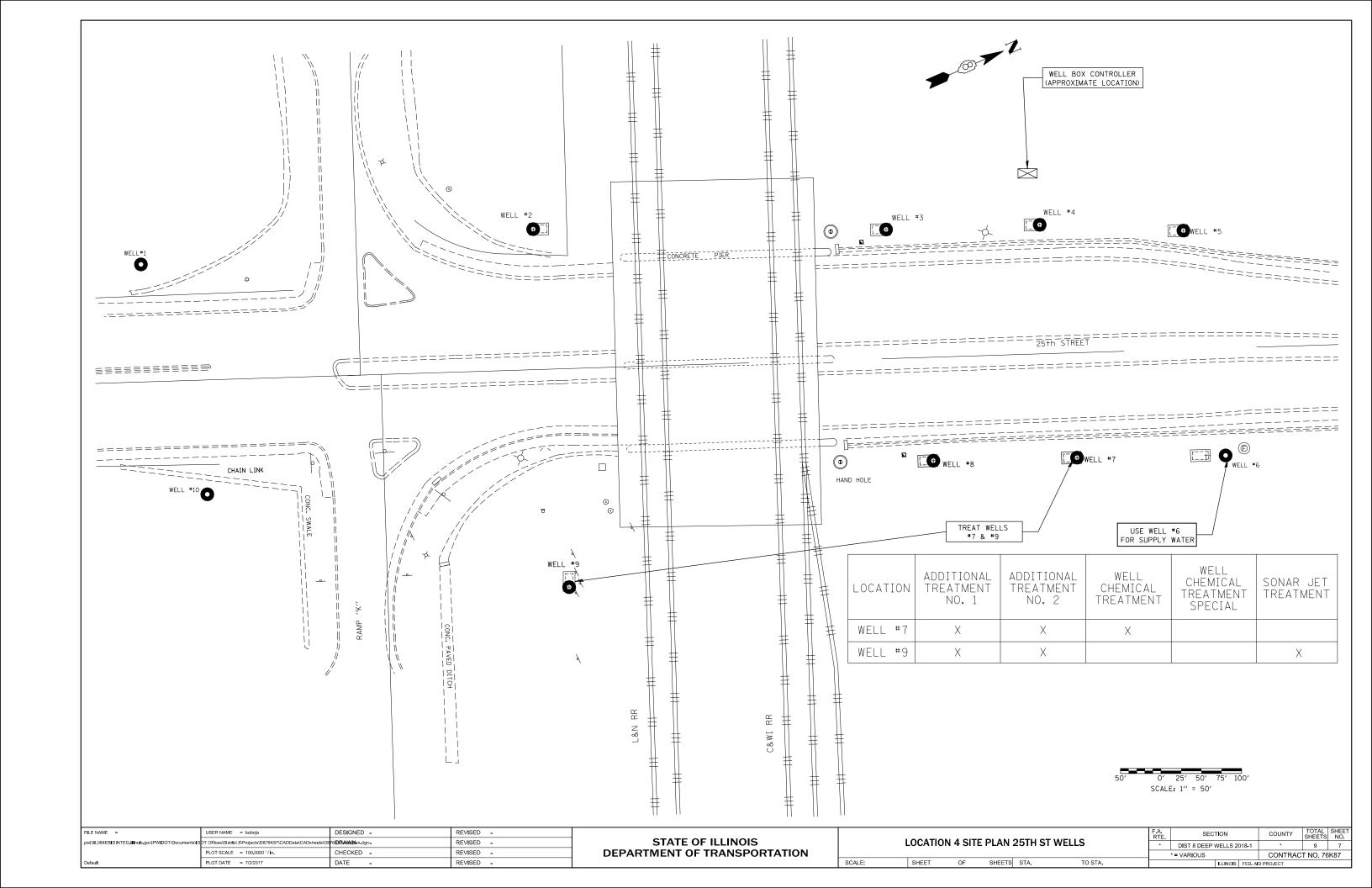
Ø 0042

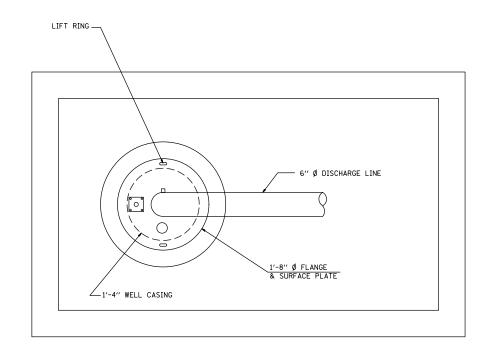
FILE NAME =	USER NAME = boboja	DESIGNED -	REVISED -								F.A.	SECTION	COUNTY	TOTAL	SHEET
pw:\\fL084EBIDINTEG,##nols.gov;PW(DOT\Documents	EDT Offices\District 8\Projects\D876K87\CADData\CADsheels\D8	876 <b>&amp;1R.44N}M</b> an.dgn=	REVISED -	STATE OF ILLINOIS	SUMMARY OF QUANTITIES					SUMMARY OF QUANTITIES				SHEETS	3
	PLOT SCALE = 100.0000 1/lm.	CHECKED -	REVISED .	DEPARTMENT OF TRANSPORTATION									CONTRAC	CT NO 76	K87
Default	PLOT DATE = 7/3/2017	DATE -	REVISED -		SCALE:	SHEET	OF	SHEETS	STA,	TO STA.	<del> </del>	*= VARIOUS   ILLINOIS   FED. AIC	D. AID PROJECT		



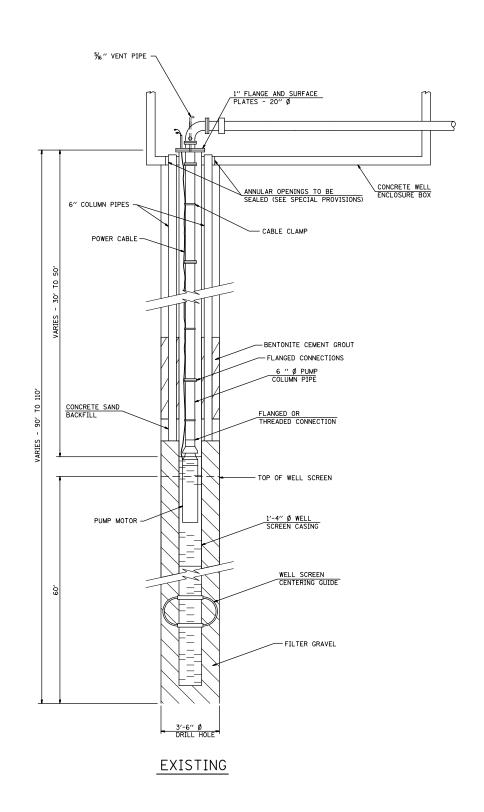






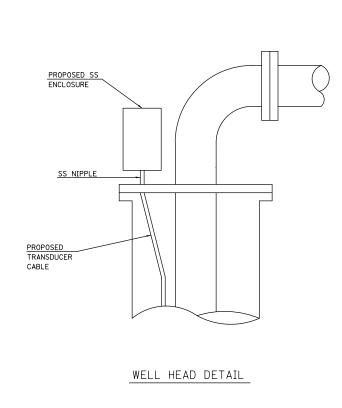


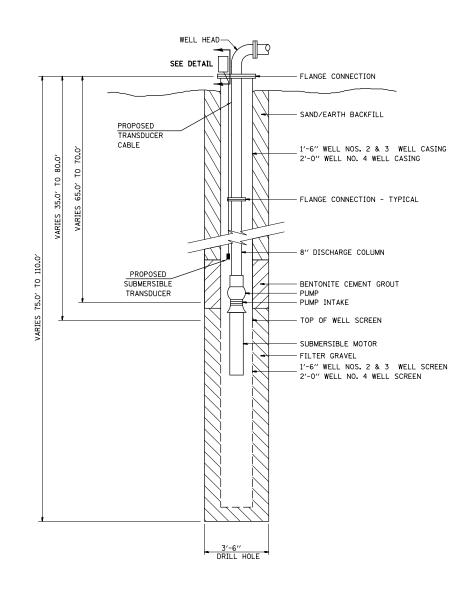
WELL HEAD DETAIL



NOT TO SCALE

Γ	FILE NAME =	USER NAME = boboja	DESIGNED -	REVISED -								F.A.	SECTION	COUNTY	TOTAL	SHEET
	pw://IL084EBIDINTEG.IIInols.gov:PWIDOT\Documents\IDDT Offices\District 8\Projects\D876K87\CADData\CADsheets\D876K87\CADData\CADSheets\D876K87\CADData\CADSheets\D876K87\CADData\CADSheets\D876K87\CADData\CADSheets\D876K87\CADData\CADSheets\D876K87\CADData\CADSheets\D876K87\CADData\CADSheets\D876K87\CADData\CADSheets\D876K87\CADData\CADSheets\D876K87\CADData\CADSheets\D876K87\CADData\CADSheets\D876K87\CADData\CADSheets\D876K87\CADData\CADSheets\D876K87\CADData\CADData\CADData\CADSheets\D876K87\CADData\CADData\CADSheets\D876K87\CADData\CADData\CADSheets\D876K87\CADData\CADData\CADData\CADSheets\D876K87\CADData\CA		REVISED -	- STATE OF ILLINOIS			WELL DE	ETAILS	*	DIST 8 DEEP WELLS 2018-1		9	8			
		PLOT SCALE = 100.0000'/in.	CHECKED -	REVISED -	DEPARTMENT OF TRANSPORTATION								* = VARIOUS	CONTRAC	CT NO. 76	K87
	Default	PLOT DATE = 7/3/2017	DATE -	REVISED -		SCALE:	SHEET	OF	SHEETS	STA.	TO STA.		ILLINOIS FED. A	AID PROJECT		





EXISTING

NOT TO SCALE

FILE NAME =	USER NAME = boboja	DESIGNED -	REVISED -									SECTION	COUNTY	TOTAL SHEET SHEETS NO.
pw:\\IL084EBIDINTEG.IIInols.gov:PWIDOT\Documents\IE	DT Offices\District 8\Projects\D876K87\CADData\CADsheets\D8	76 DER,AM/Man.dgn_	REVISED -	STATE OF ILLINOIS	TYPICAL WELL DETAILS LOCATION 1					*	DIST 8 DEEP WELLS 2018-1	*	9 9	
	PLOT SCALE = 100.0000 '/in.	CHECKED -	REVISED -	DEPARTMENT OF TRANSPORTATION								* = VARIOUS	CONTRAC	CT NO. 76K87
Default	PLOT DATE = 7/3/2017	DATE -	REVISED -		SCALE:	SHEET	OF	SHEE	TS STA.	TO STA.	ILLINOIS FEE		O PROJECT	