

TYPICAL SECTION

PR I-74 STA 97+75.83 TO STA 117+35.00

						MOT-197
FILE NAME =	USER NAME = jtardy	DESIGNED - SJP	REVISED -		STAGING PLAN	F.A.I SECTION COUNTY TOTAL SHEET
\D2CONCD-ABC-sht-Staging132.dgn		DRAWN - SJP	REVISED -	STATE OF ILLINOIS	STAGING TYPICAL SECTIONS – 1–74 MAINLINE	74 (81-1)R-1 & 81-1(HBR, HBR-1, HBR-2) ROCK ISLAND 2042 401
	PLOT SCALE = 1" = 50'	CHECKED - JJT	REVISED -	DEPARTMENT OF TRANSPORTATION	STAGE 3	CONTRACT NO. 64E26
\$MODELNAME\$	PLOT DATE = 3/23/2017	DATE - 3/23/2017	REVISED -		SCALE: 1" = 50' SHEET NO. OF SHEETS STA. TO STA.	ILLINOIS FED. AID PROJECT

400

LEGEND:



WORK ZONE

襌

۵ 8 COMPLETED CONSTRUCTION (PREVIOUS STAGE WORK ZONE)

TEMPORARY PAVEMENT (SEE NOTE 1)

DIRECTION OF TRAFFIC

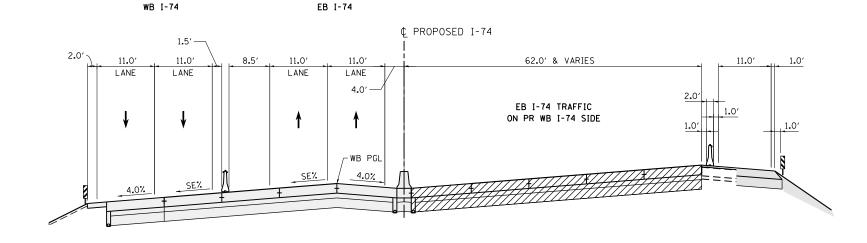
DRUM OR BARRICADE W/ STEADY BURN LIGHT

CONCRETE BARRIER

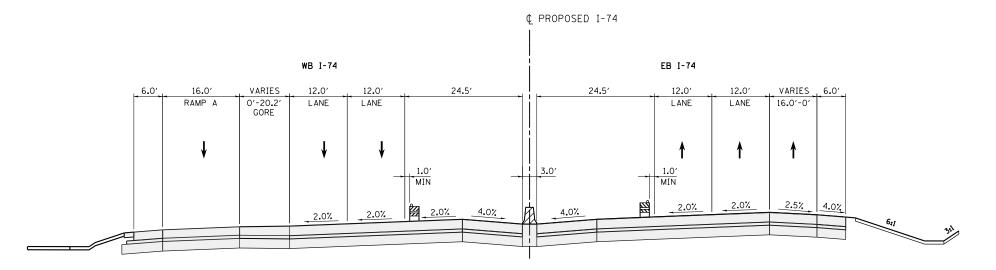
VERTICAL PANEL

NOTES

- 1. SEE CONTRACT SPECIAL PROVISIONS FOR TEMPORARY PAVEMENT DESIGN DETAILS.
- 2. SEE MOT STAGING SHEETS FOR TEMPORARY CONCRETE BARRIER PINNING AND PLACEMENT LOCATIONS. (SEE IDOT STANDARD 704001 FOR ANCHORING DETAILS)



STAGE 3-1 I-74 MAINLINE TYPICAL SECTION PR I-74 STA 117+35.00 TO STA 122+00.00



STAGE 3-4 I-74 MAINLINE TYPICAL SECTION PR I-74 STA 122+00.00T0 STA 129+75.00

						MOT-198
FILE NAME =	USER NAME = jtardy	DESIGNED - SJP	REVISED -		STAGING PLAN	F.A.I SECTION COUNTY SHEET NO
\D2CONCD-ABC-sht-Staging132-01.dgn		DRAWN - SJP	REVISED -	STATE OF ILLINOIS	STAGING TYPICAL SECTIONS – 1–74 MAINLINE	74 (81-1)R-1 & 81-1(HBR, HBR-1, HBR-2) ROCK ISLAND 2042 402
	PLOT SCALE = 1" = 50'	CHECKED - JJT	REVISED -	DEPARTMENT OF TRANSPORTATION	STAGE 3-1 & STAGE 3-4	CONTRACT NO. 64E26
\$MODELNAME\$	PLOT DATE = 3/23/2017	DATE - 3/23/2017	REVISED -		SCALE: 1" = 50' SHEET NO. OF SHEETS STA. TO STA.	ILLINOIS FED. AID PROJECT

LEGEND:



WORK ZONE



Ê

- 0

77

COMPLETED CONSTRUCTION (PREVIOUS STAGE WORK ZONE)

TEMPORARY PAVEMENT (SEE NOTE 1)

DIRECTION OF TRAFFIC

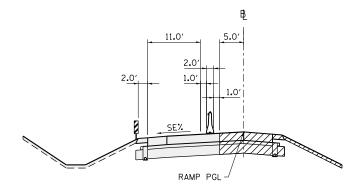
DRUM OR BARRICADE W/ STEADY BURN LIGHT


CONCRETE BARRIER

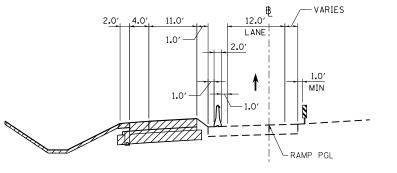
VERTICAL PANEL

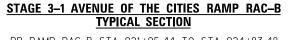
NOTES

- 1. SEE CONTRACT SPECIAL PROVISIONS FOR TEMPORARY PAVEMENT DESIGN DETAILS.
- 2. SEE MOT STAGING SHEETS FOR TEMPORARY CONCRETE BARRIER PINNING AND PLACEMENT LOCATIONS. (SEE IDOT STANDARD 704001 FOR ANCHORING DETAILS)

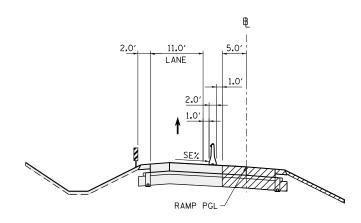




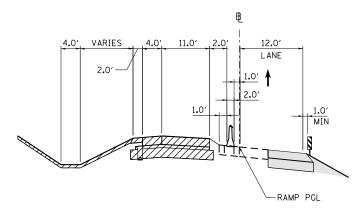




PR RAMP RAC-B STA 921+95.44 TO STA 924+83.48



STAGE 3-2 AVENUE OF THE CITIES RAMP RAC-B TYPICAL SECTION PR RAMP RAC-B STA 924+83.48 TO STA 928+51.77



STAGE 3-1 AVENUE OF THE CITIES RAMP RAC-B TYPICAL SECTION PR RAMP RAC-B STA 924+83.48 TO STA 928+51.77

						MOT-199
FILE NAME =	USER NAME = jtardy	DESIGNED - SJP	REVISED -		STAGING PLAN	F.A.I SECTION COUNTY TOTAL SHEET
\D2CONCD-ABC-sht-Staging133.dgn		DRAWN - SJP	REVISED -	STATE OF ILLINOIS	STAGING TYPICAL SECTIONS - I-74 RAMPS	74 (81-1)R-1 & 81-1(HBR, HBR-1, HBR-2) ROCK ISLAND 2042 403
	PLOT SCALE = 1" = 50'	CHECKED - JJT	REVISED -	DEPARTMENT OF TRANSPORTATION	STAGE 3–1 & STAGE 3–2	CONTRACT NO. 64E26
\$MODELNAME\$	PLOT DATE = 3/23/2017	DATE - 3/23/2017	REVISED -		SCALE: 1" = 50' SHEET NO. OF SHEETS STA. TO STA.	ILLINOIS FED. AID PROJECT

LEGEND:



WORK ZONE

鱓

77

COMPLETED CONSTRUCTION (PREVIOUS STAGE WORK ZONE)

TEMPORARY PAVEMENT (SEE NOTE 1)

DIRECTION OF TRAFFIC

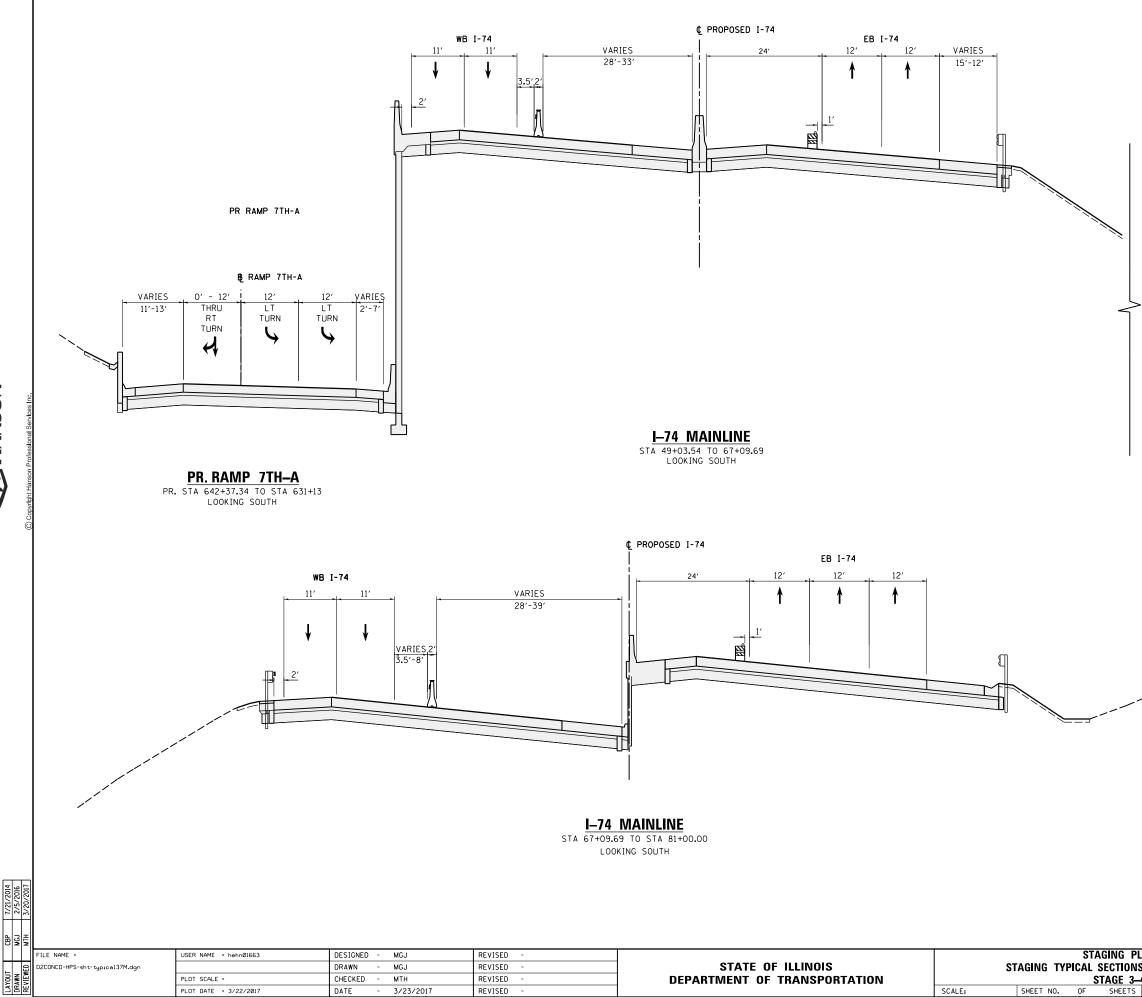
DRUM OR BARRICADE W/ STEADY BURN LIGHT

CONCRETE BARRIER

VERTICAL PANEL

NOTES

- 1. SEE CONTRACT SPECIAL PROVISIONS FOR TEMPORARY PAVEMENT DESIGN DETAILS.
- 2. SEE MOT STAGING SHEETS FOR TEMPORARY CONCRETE BARRIER PINNING AND PLACEMENT LOCATIONS. (SEE IDOT STANDARD 704001 FOR ANCHORING DETAILS)

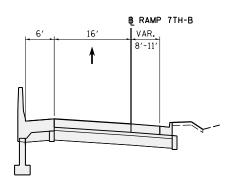


PLOT DATE = 3/22/2017

DATE

3/23/2017

REVISED



PR. RAMP 7TH-B

STA 521+59.60 TO STA 538+00 LOOKING SOUTH



WORK ZONE

COMPLETED CONSTRUCTION (PREVIOUS STAGE WORK ZONE)



圉

SCALE:

TEMPORARY PAVEMENT (SEE NOTES 1)

DIRECTION OF TRAFFIC

DRUM OR BARRICADE W/ STEADY BURN LIGHT (STD. 701901)

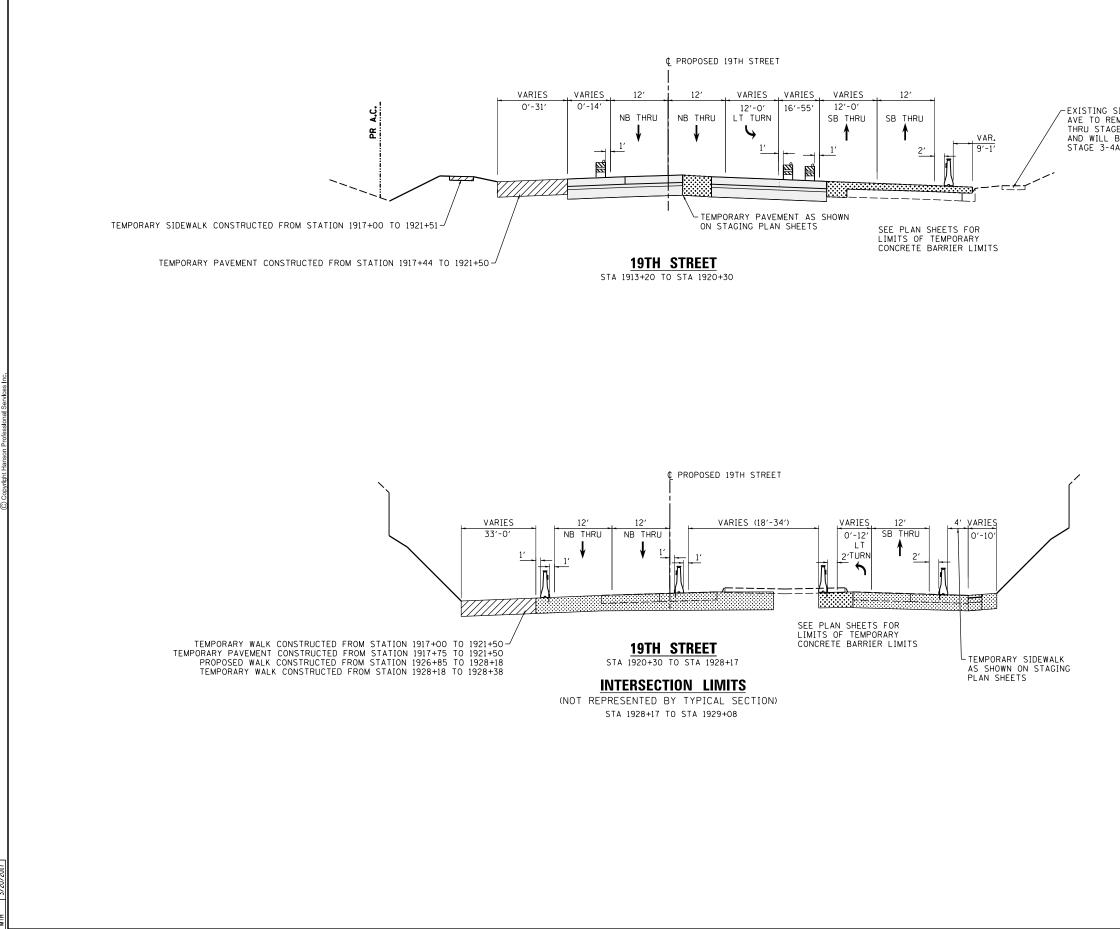
TEMPORARY CONCRETE BARRIER (STD. 704001)

NOTES:

1. SEE CONTRACT SPECIAL PROVISIONS FOR TEMPORARY PAVEMENT DESIGN DETAILS.

2. SEE MOT STAGING SHEETS FOR TEMPORARY CONCRETE BARRIER PINNING PLACEMENT AND LOCATIONS. (SEE IDOT STANDARD 7040001 FOR PINNING AND ANCHORING DETAILS.)

			MOT	-200	
F.A.I RTE.	SECTION	COUNTY	TOTAL SHEETS	SHEET NO.	
74	(81-1)R-1 & 81-1(HBR, HBR-1, HBR-2)	ROCK ISLAND	2042	404	
_		CONTRACT	NO. 6	4E26	
	ILLINOIS FED. AID PROJECT				
	RTE.	RTE. SLETTON 74 (81-1)R-1 & 81-1(HBR, HBR-1, HBR-2)	RTE. SECTION COUNTIN 74 (81-1)R-1 & 81-1(HBR, HBR-1, HBR-2) ROCK ISLAND CONTRACT	RTÉ. SEUTION COUNTY SHEETS 74 (81-1)R-1 & 81-1(HBR, HBR-1, HBR-2) ROCK ISLAND 2042 CONTRACT NO. 6	




 LAYOUT
 CBP
 7/21/2014

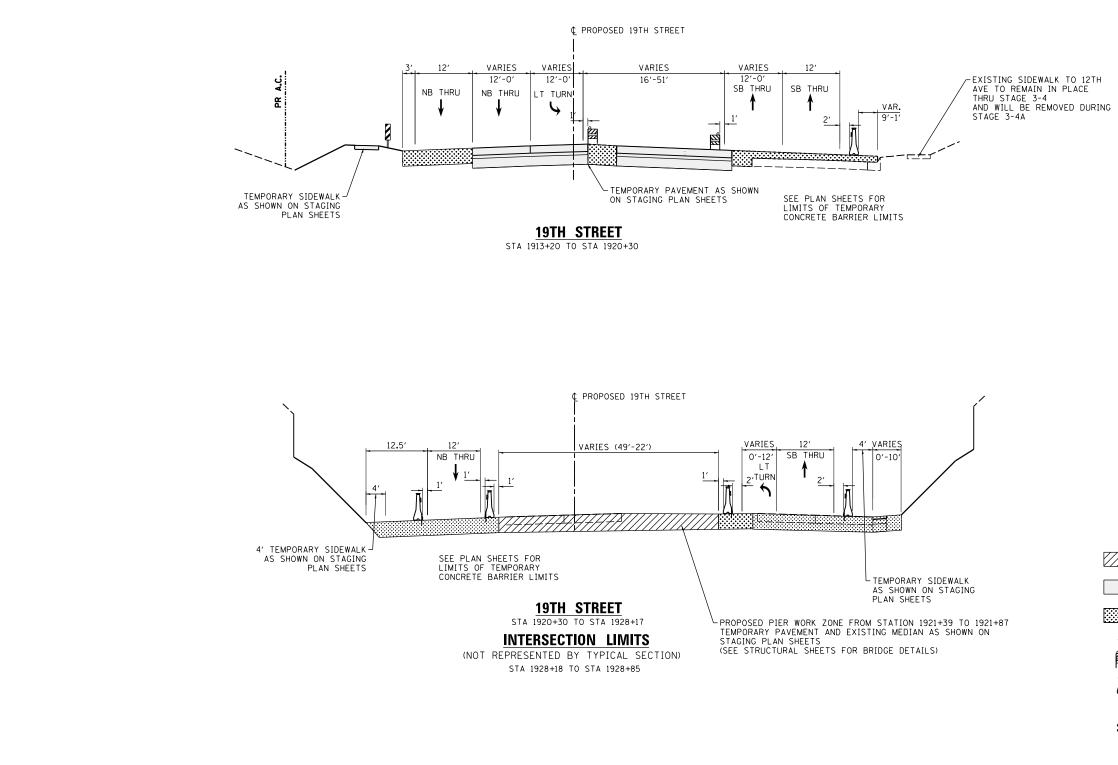
 DRAWN
 MG.J
 2/5/2016

 REVIEWED
 MTH
 3/20/2017

비율	Σ							M0T-201
	FILE NAME =	USER NAME = hehnØ1663	DESIGNED - MGJ	REVISED -			STAGING PLAN	F.A.I SECTION COUNTY TOTAL SHEET
	D2CONCD-HPS-sht-typical51L.dgn		DRAWN - MGJ	REVISED -	STATE OF ILLINOIS	9	TAGING TYPICAL SECTIONS – LOCAL ROADS	74 (81-1)R-1 & 81-1(HBR, HBR-1, HBR-2) ROCK ISLAND 2042 405
YOU		PLOT SCALE =	CHECKED - MTH	REVISED -	DEPARTMENT OF TRANSPORTATION		STAGE 3-0	CONTRACT NO. 64E26
7 K k		PLOT DATE = 3/22/2017	DATE - 3/23/2017	REVISED -		SCALE:	SHEET NO. OF SHEETS STA. TO STA.	ILLINOIS FED. AID PROJECT

←EXISTING SIDEWALK TO 12TH AVE TO REMAIN IN PLACE THRU STAGE 3-4 AND WILL BE REMOVED DURING STAGE 3-4A

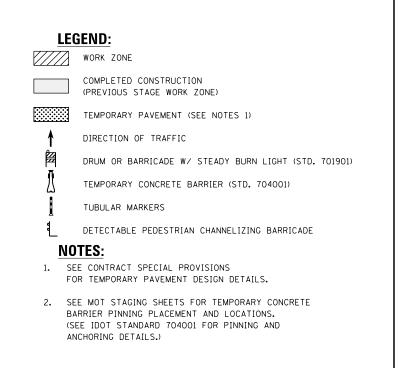


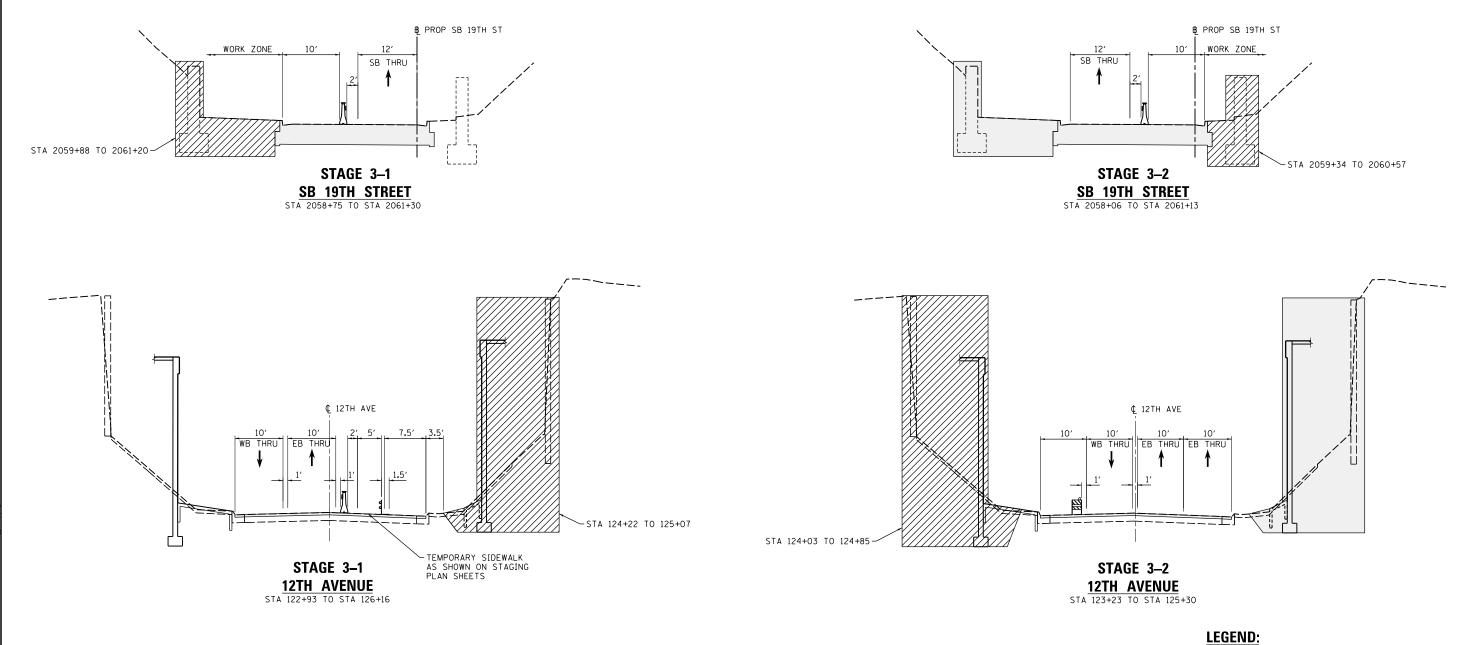


CBP 7/21/2014 MGJ 2/5/2016 MTH 3/20/2017 LAYOUT DRAWN

HANSON

N N								MOT-202
	FILE NAME =	USER NAME = hehnØ1663	DESIGNED - MGJ	REVISED -			STAGING PLAN	F.A.I SECTION COUNTY TOTAL SHEET
	D2CONCD-HPS-sht-typical38L.dgn		DRAWN - MGJ	REVISED -	STATE OF ILLINOIS		STAGING TYPICAL SECTIONS – LOCAL ROADS	74 (81-1)R-1 & 81-1(HBR, HBR-1, HBR-2) ROCK ISLAND 2042 406
VIEW		PLOT SCALE =	CHECKED - MTH	REVISED -	DEPARTMENT OF TRANSPORTATION		STAGE 3–1	CONTRACT NO. 64E26
비원		PLOT DATE = 3/22/2017	DATE - 3/23/2017	REVISED -		SCALE:	SHEET NO. OF SHEETS STA. TO STA.	ILLINOIS FED. AID PROJECT






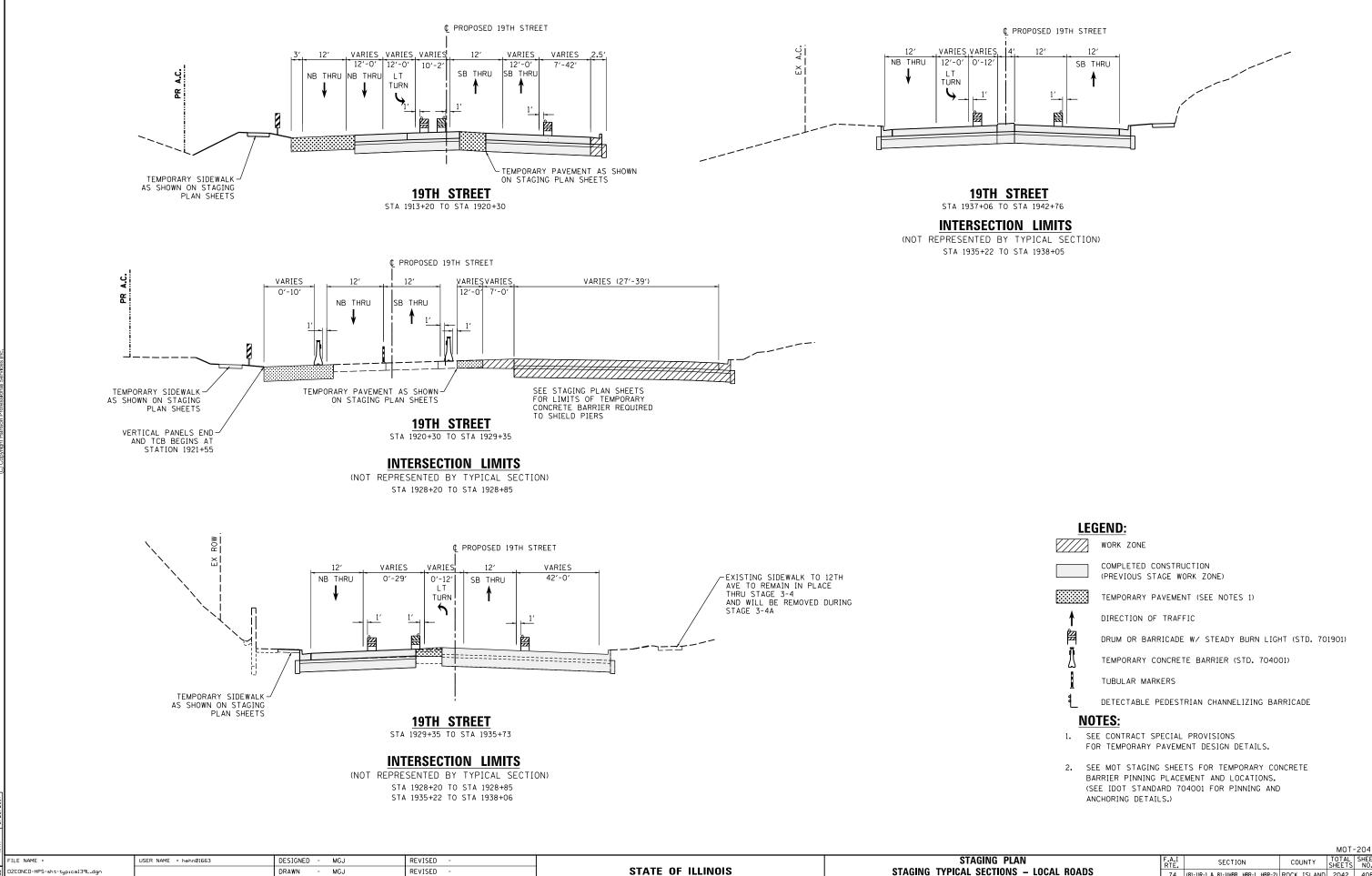
 LAYOUT
 CBP
 7/21/2014

 DRAWN
 MGJ
 2/5/2016

 REVIEWED
 MTH
 3/20/2017

이죄죄											MUT-203
	FILE NAME =	USER NAME = hehnØ1663	DESIGNED -	MGJ	REVISED -			STAGING PLAN	F.A.I	SECTION	COUNTY TOTAL SHEET
ED T	D2CONCD-HPS-sht-typical63L.dgn		DRAWN -	MGJ	REVISED -	STATE OF ILLINOIS	S	TAGING TYPICAL SECTIONS – LOCAL ROADS	74 (81-1)R-1 & 81-1(HBR, HBR-1, HE	BR-2) ROCK ISLAND 2042 407
YOU VIEW		PLOT SCALE =	CHECKED -	мтн	REVISED -	DEPARTMENT OF TRANSPORTATION		STAGE 3			CONTRACT NO. 64E26
A R R		PLOT DATE = 3/22/2017	DATE -	3/23/2017	REVISED -		SCALE:	SHEET NO. OF SHEETS STA. TO STA.		ILLINOIS FE	ED. AID PROJECT





DEPARTMENT OF TRANSPORTATION

SCALE:

2014 2017

D2CONCD-HPS-sht-typical39L.dgn

PLOT SCALE =

PLOT DATE = 3/22/2017

DRAWN

DATE

CHECKED

MGJ

MTH

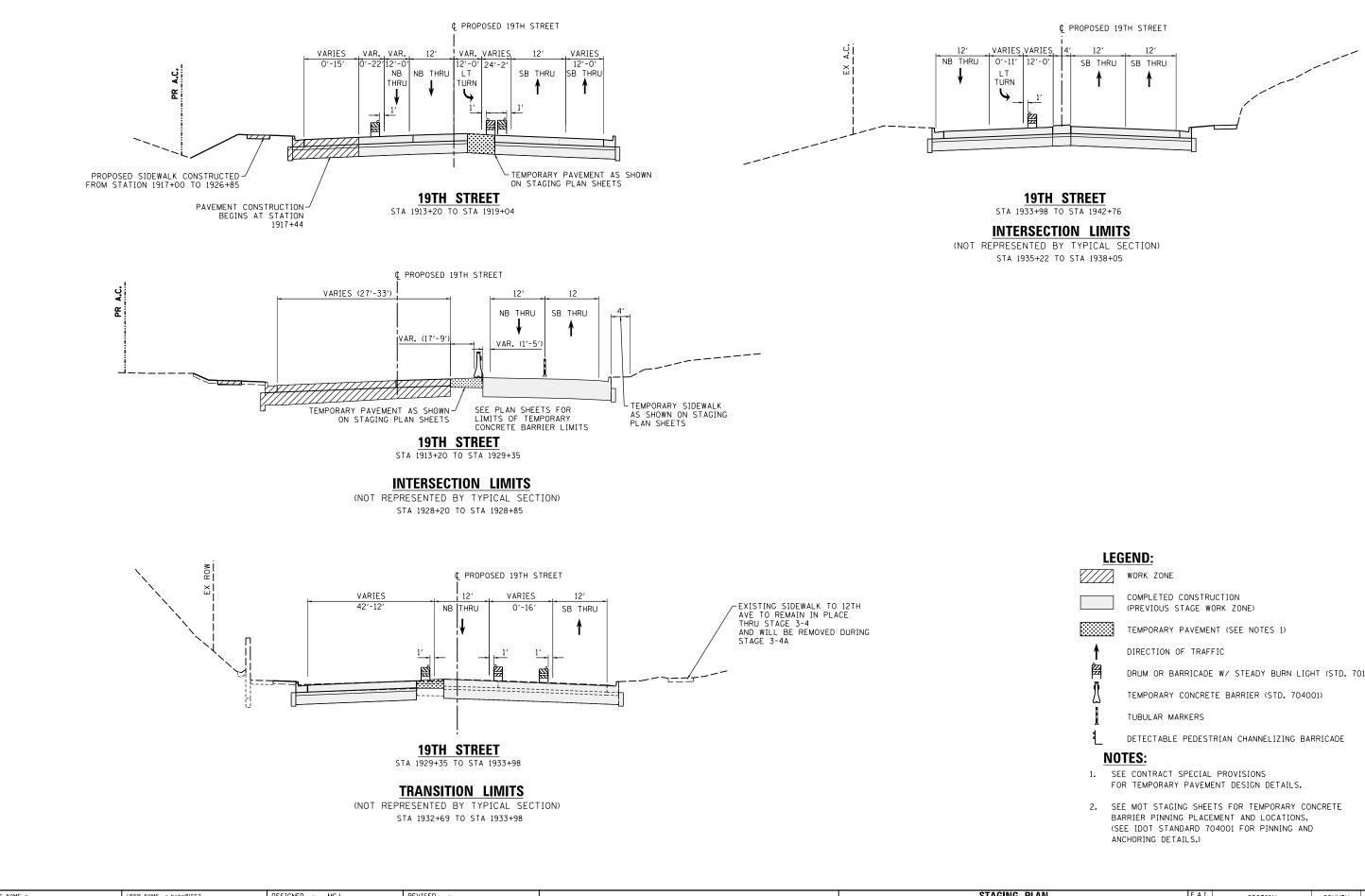
3/23/2017

REVISED

REVISED

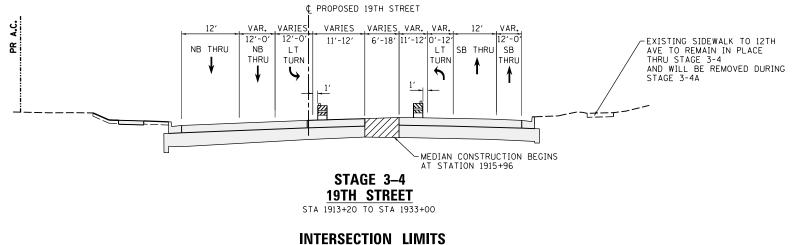
REVISED

				MOT	-204	
STAGING PLAN	F.A.I RTE.	SECTION	COUNTY	TOTAL SHEETS	SHEET NO.	
STAGING TYPICAL SECTIONS – LOCAL ROADS	74	(81-1)R-1 & 81-1(HBR, HBR-1, HBR-2)	ROCK ISLAND	2042	408	
STAGE 3–2			CONTRACT	NO. 6	4E26	
SHEET NO. OF SHEETS STA. TO STA.		ILLINOIS FED. AID PROJECT				



7 //21/2014 1 2/5/2016 1 3/20/2011			218 1935+69 10 218 1933+98				ND PLALEMENT AND LOCATIONS. NDARD 704001 FOR PINNING AND AILS.)
B S S F FILE NAME =	USER NAME = hehn@1663	DESIGNED - MGJ	REVISED -	1	1	STAGING PLAN	MOT-205
D2CONCD-HPS-sht-typical53L.dgn	USER NHME - Nenne1865						RTE. SECTION COUNTY SHEETS NO.
			REVISED -	STATE OF ILLINOIS		STAGING TYPICAL SECTIONS – LOCAL ROADS	74 (81-1)R-1 & 81-1(HBR, HBR-1, HBR-2) ROCK ISLAND 2042 409
AYOU	PLOT SCALE = CHECKED - MTH REVISED -	DEPARTMENT OF TRANSPORTATION		STAGE 3-3	CONTRACT NO. 64E26		
<u>1888</u>	PLOT DATE = 3/22/2017	DATE - 3/23/2017	REVISED -		SCALE:	SHEET NO. OF SHEETS STA. TO STA.	ILLINOIS FED. AID PROJECT

LE	GEND:
	WORK ZONE
	COMPLETED CONSTRUCTION (PREVIOUS STAGE WORK ZONE)
	TEMPORARY PAVEMENT (SEE NOTES 1)
↑	DIRECTION OF TRAFFIC
鱓	DRUM OR BARRICADE W/ STEADY BURN LIGHT (STD. 701901)
1	TEMPORARY CONCRETE BARRIER (STD. 704001)
	TUBULAR MARKERS
٤_	DETECTABLE PEDESTRIAN CHANNELIZING BARRICADE
N	OTES:
	SEE CONTRACT SPECIAL PROVISIONS FOR TEMPORARY PAVEMENT DESIGN DETAILS.
E	SEE MOT STAGING SHEETS FOR TEMPORARY CONCRETE BARRIER PINNING PLACEMENT AND LOCATIONS. SEE IDOT STANDARD 704001 FOR PINNING AND ANCHORING DETAILS.)



(NOT REPRESENTED BY TYPICAL SECTION) STA 1928+20 TO STA 1928+85

CBP 7/21/2014 MGJ 2/5/2016 MTH 3/20/2017 LAYOUT DRAWN DEVIEWED

影키								MOT-206
	FILE NAME =	USER NAME = hehnØ1663	DESIGNED - MGJ	REVISED -			STAGING PLAN	F.A.I SECTION COUNTY TOTAL SHEET
Ð	D2CONCD-HPS-sht-typical54L.dgn		DRAWN - MGJ	REVISED -	STATE OF ILLINOIS		STAGING TYPICAL SECTIONS – LOCAL ROADS	74 (81-1)R-1 & 81-1(HBR, HBR-1, HBR-2) ROCK ISLAND 2042 410
VIEN		PLOT SCALE =	CHECKED - MTH	REVISED -	DEPARTMENT OF TRANSPORTATION		STAGE 3-4	CONTRACT NO. 64E26
키뀌		PLOT DATE = 3/22/2017	DATE - 3/23/2017	REVISED -		SCALE:	SHEET NO. OF SHEETS STA. TO STA.	ILLINOIS FED. AID PROJECT



LEGEND:

7777	
* / / / / /	

WORK ZONE

COMPLETED CONSTRUCTION (PREVIOUS STAGE WORK ZONE)

TEMPORARY PAVEMENT (SEE NOTES 1)

DIRECTION OF TRAFFIC



DRUM OR BARRICADE W/ STEADY BURN LIGHT (STD. 701901)

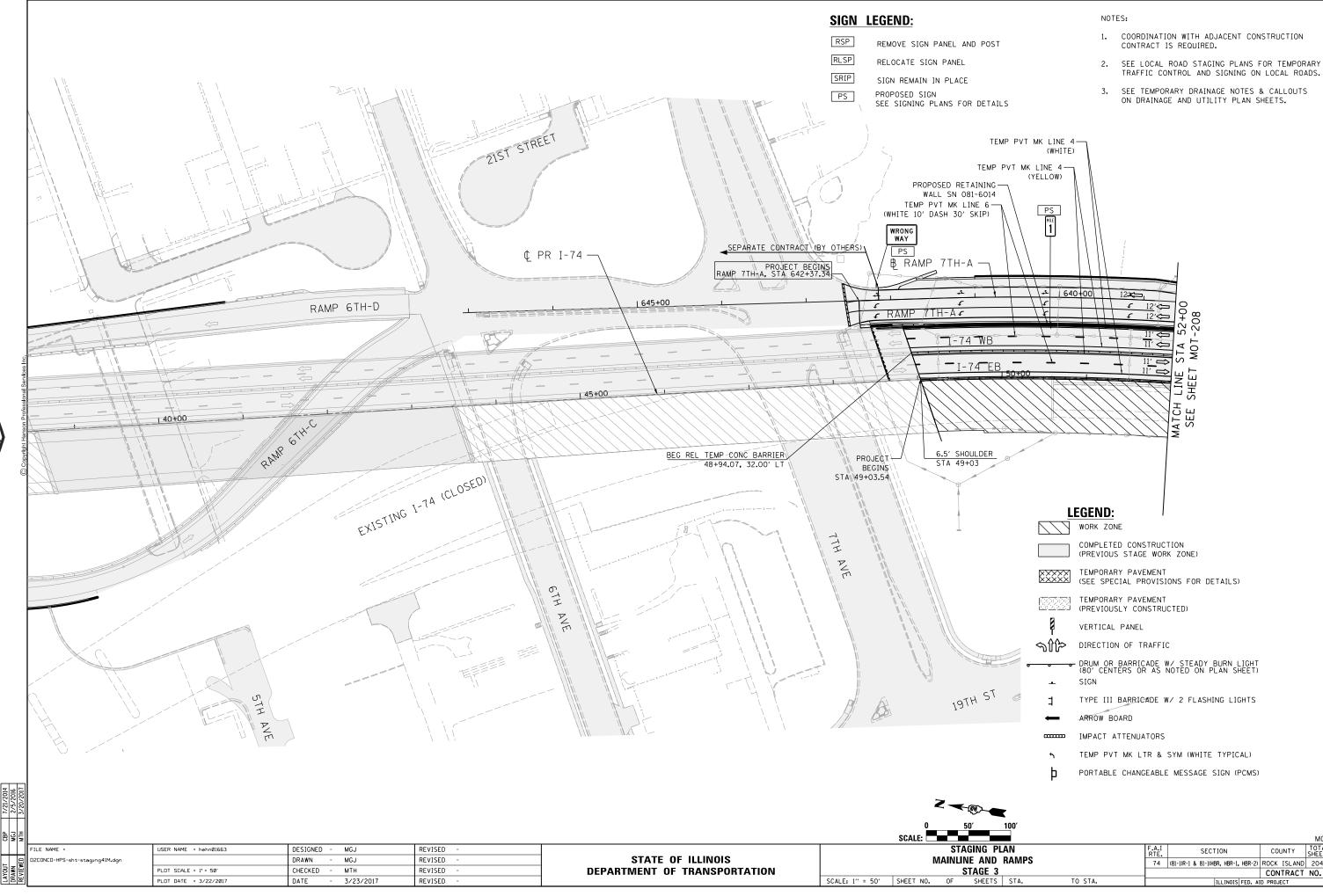
TEMPORARY CONCRETE BARRIER (STD. 704001)

TUBULAR MARKERS

4 DETECTABLE PEDESTRIAN CHANNELIZING BARRICADE

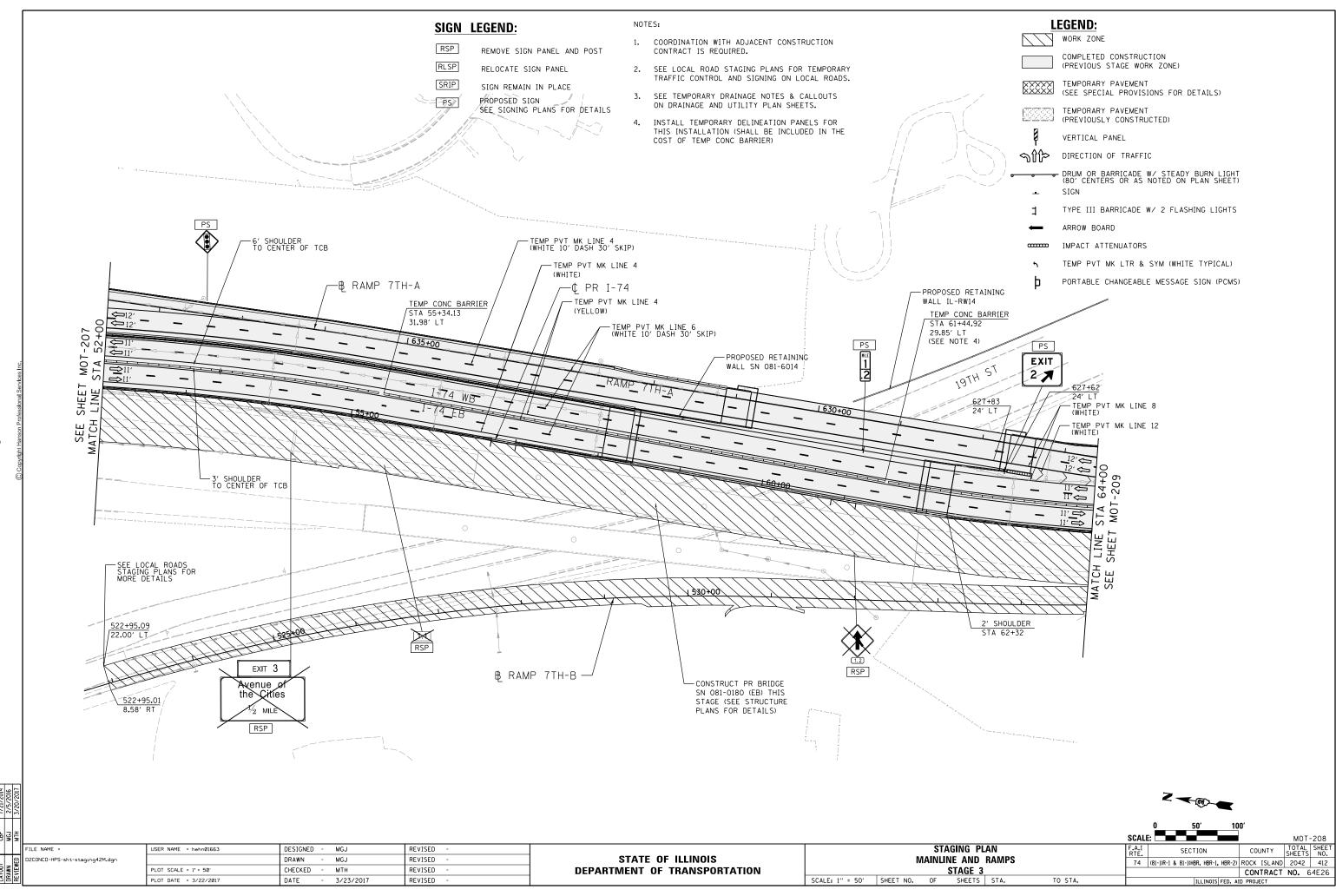
NOTES:

- 1. SEE CONTRACT SPECIAL PROVISIONS FOR TEMPORARY PAVEMENT DESIGN DETAILS.
- 2. SEE MOT STAGING SHEETS FOR TEMPORARY CONCRETE BARRIER PINNING PLACEMENT AND LOCATIONS. (SEE IDOT STANDARD 704001 FOR PINNING AND ANCHORING DETAILS.)

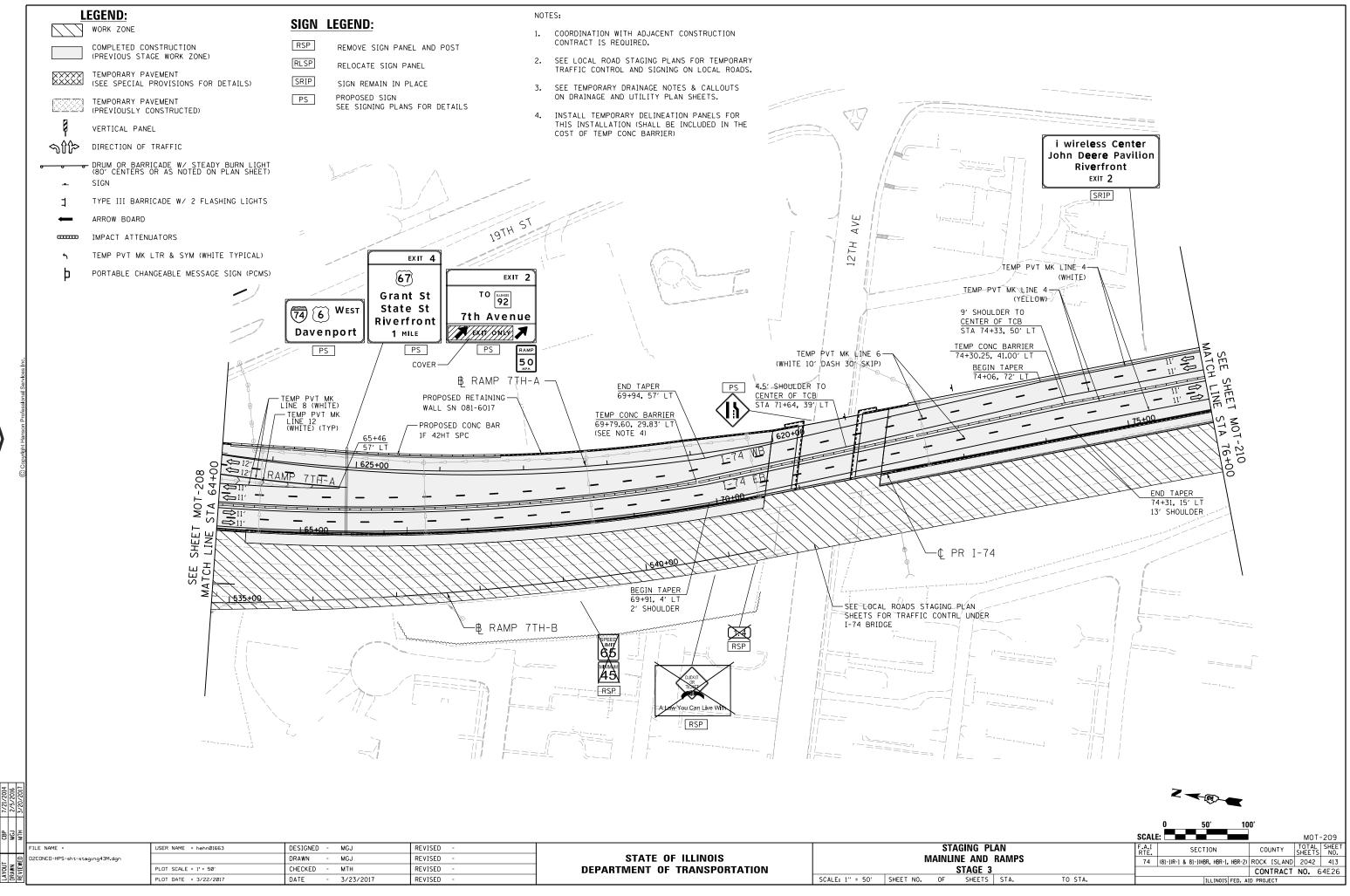


비양팀

	<u> </u>						
						MOT	-207
	.AN		F.A.I RTE.	SECTION	COUNTY	TOTAL SHEETS	SHEET NO.
	RAMPS		74	(81-1)R-1 & 81-1(HBR, HBR-1, HBR-2)	ROCK ISLAND	2042	411
3					CONTRACT	NO. 6	4E26
'S	STA.	TO STA.		ILLINOIS FED. A	ID PROJECT		



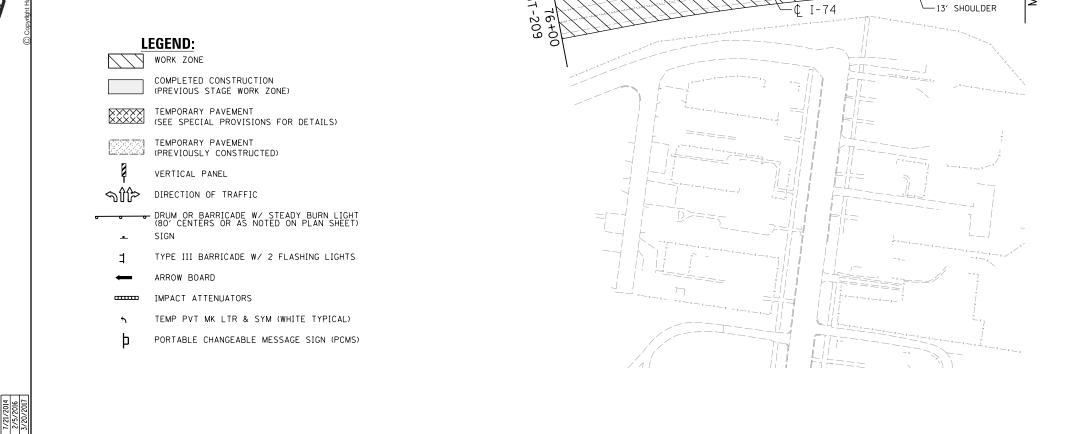
망망



32										
	FILE NAME =	USER NAME = hehnØ1663	DESIGNED - MGJ	REVISED -		í		STA	GING P	LAN
	D2CONCD-HPS-sht-staging43M.dgn		DRAWN - MGJ	REVISED -	STATE OF ILLINOIS	1	N	IAINLIN	IE AND	RAM
VIEW		PLOT SCALE = 1" = 50'	CHECKED - MTH	REVISED -	DEPARTMENT OF TRANSPORTATION	1			STAGE 3	3
Яw		PLOT DATE = 3/22/2017	DATE - 3/23/2017	REVISED -		SCALE: 1" = 50'	SHEET NO.	OF	SHEETS	STA.

LAYOUT DRAWN

<u> </u>										
		FILE NAME =	USER NAME = hehnØ1663	DESIGNED - MGJ	REVISED -				STA	AGING PLA
_		D2CONCD-HPS-sht-staging44M.dgn		DRAWN - MGJ	REVISED -	STATE OF ILLINOIS		Ν	IAINLII	NE AND R
LOU VAN	REVIEW		PLOT SCALE = 1" = 50'	CHECKED - MTH	REVISED -	DEPARTMENT OF TRANSPORTATION				STAGE 3
A	麗		PLOT DATE = 3/22/2017	DATE - 3/23/2017	REVISED -		SCALE: 1" = 50'	SHEET NO.	OF	SHEETS



1010

SEE

SHEET

MOT

TEMP CONC BARRIER 76+63.77, 41.00' LT

(SEE NOTE 4)



GE

LAYOUT





TEMP CONC BARRIER 81+00.00, 41.00' LT (SEE NOTE 4)

7th Ave

LAST IL EXIT

EXIT

PS

1 80+00

-13' SHOULDER

COVER-

WEST 74

PS

_

9' SHOULDER TO CENTER OF TCB-

TEMP PVT MK LINE 4-

1-74 WB

7-74 EB

TEMP PVT MK LINE 6-

(WHITE 10' DASH 30' SKIP)

TEMP PVT MK LINE 4-

(WHITE)

(YELLOW)

EXIT **2**

11'

11' Û

MAT

SIGN LEGEND:

- RSP REMOVE SIGN PANEL AND POST
 - RELOCATE SIGN PANEL
 - SIGN REMAIN IN PLACE
 - PROPOSED SIGN SEE SIGNING PLANS FOR DETAILS

NOTES:

4.

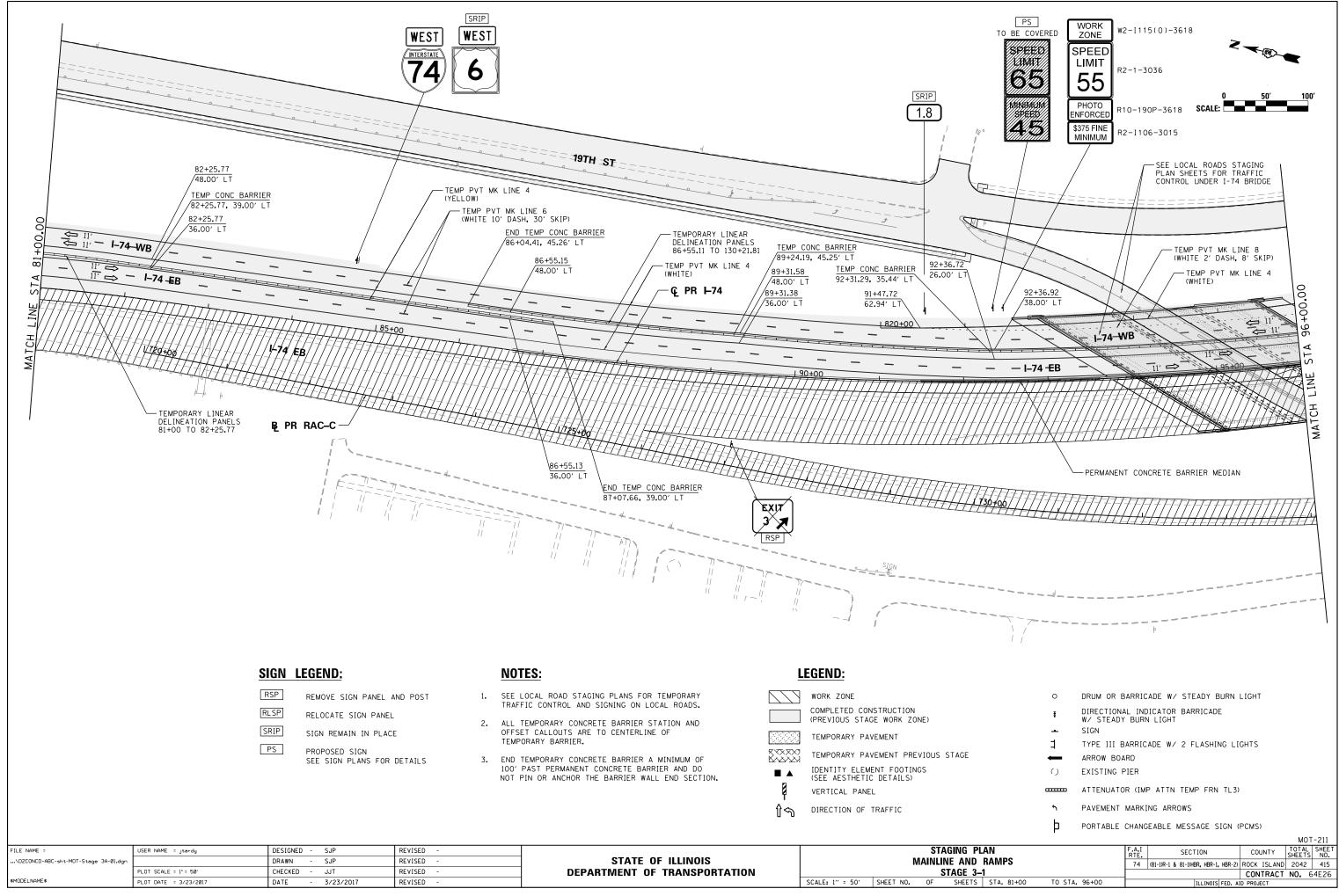
1. COORDINATION WITH ADJACENT CONSTRUCTION CONTRACT IS REQUIRED.

2. SEE LOCAL ROAD STAGING PLANS FOR TEMPORARY TRAFFIC CONTROL AND SIGNING ON LOCAL ROADS.

3. SEE TEMPORARY DRAINAGE NOTES & CALLOUTS ON DRAINAGE AND UTILITY PLAN SHEETS.

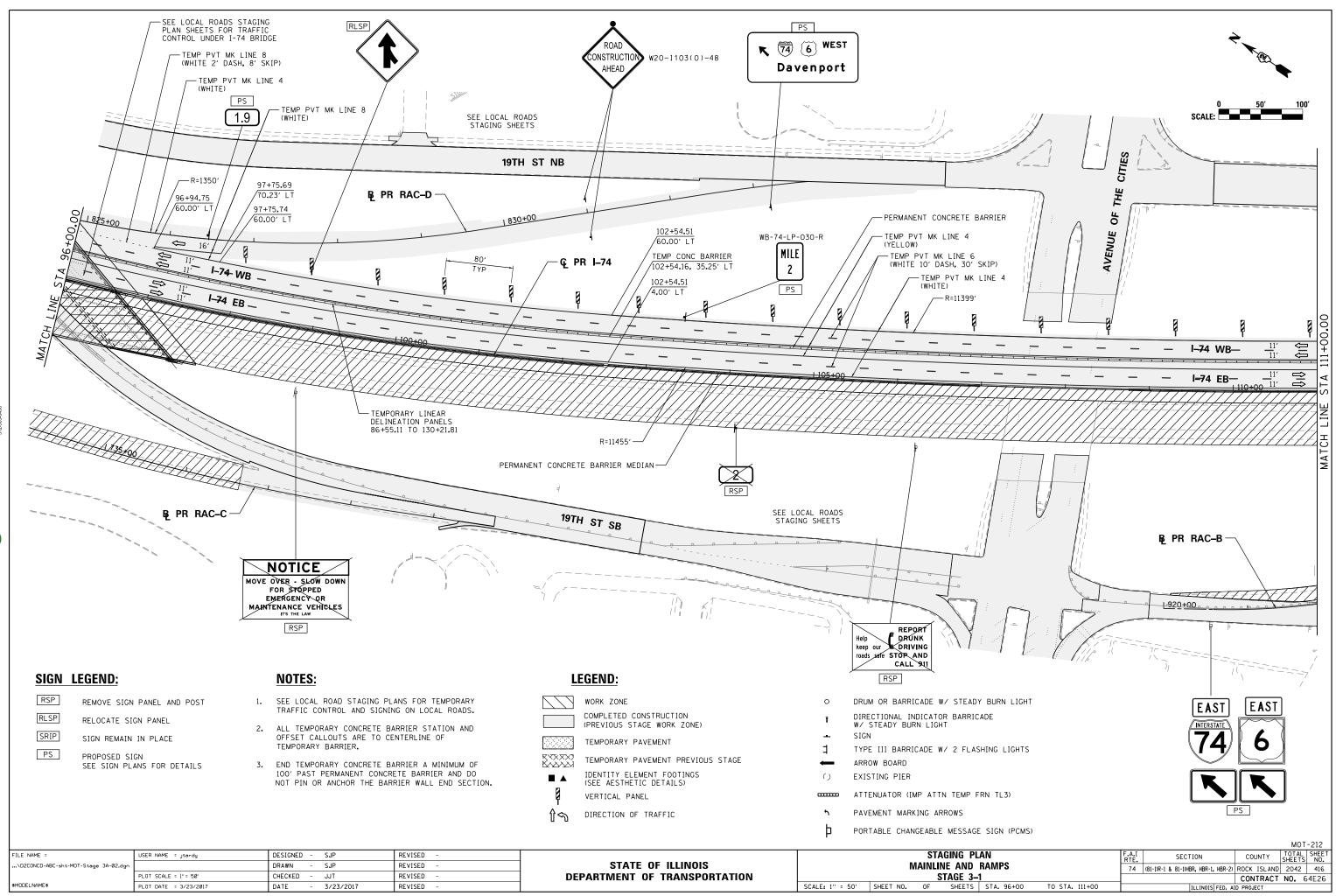
INSTALL TEMPORARY DELINEATION PANELS FOR THIS INSTALLATION (SHALL BE INCLUDED IN THE COST OF TEMP CONC BARRIER)

		Z	-	R N					
	SCAL	0 F. 1	;	i0'	10	0'		MO	T-210
LAN	F.A.I RTE.		SECT	ION		со	JNTY	TOTAL	SHEET
RAMPS	74	(81-1)R-1	& 81-1(HE	3R, HBR-1,	HBR-2)		ISLAND TRACT		414 64E26
STA. TO STA.				ILLINOIS	FED. AI				01220

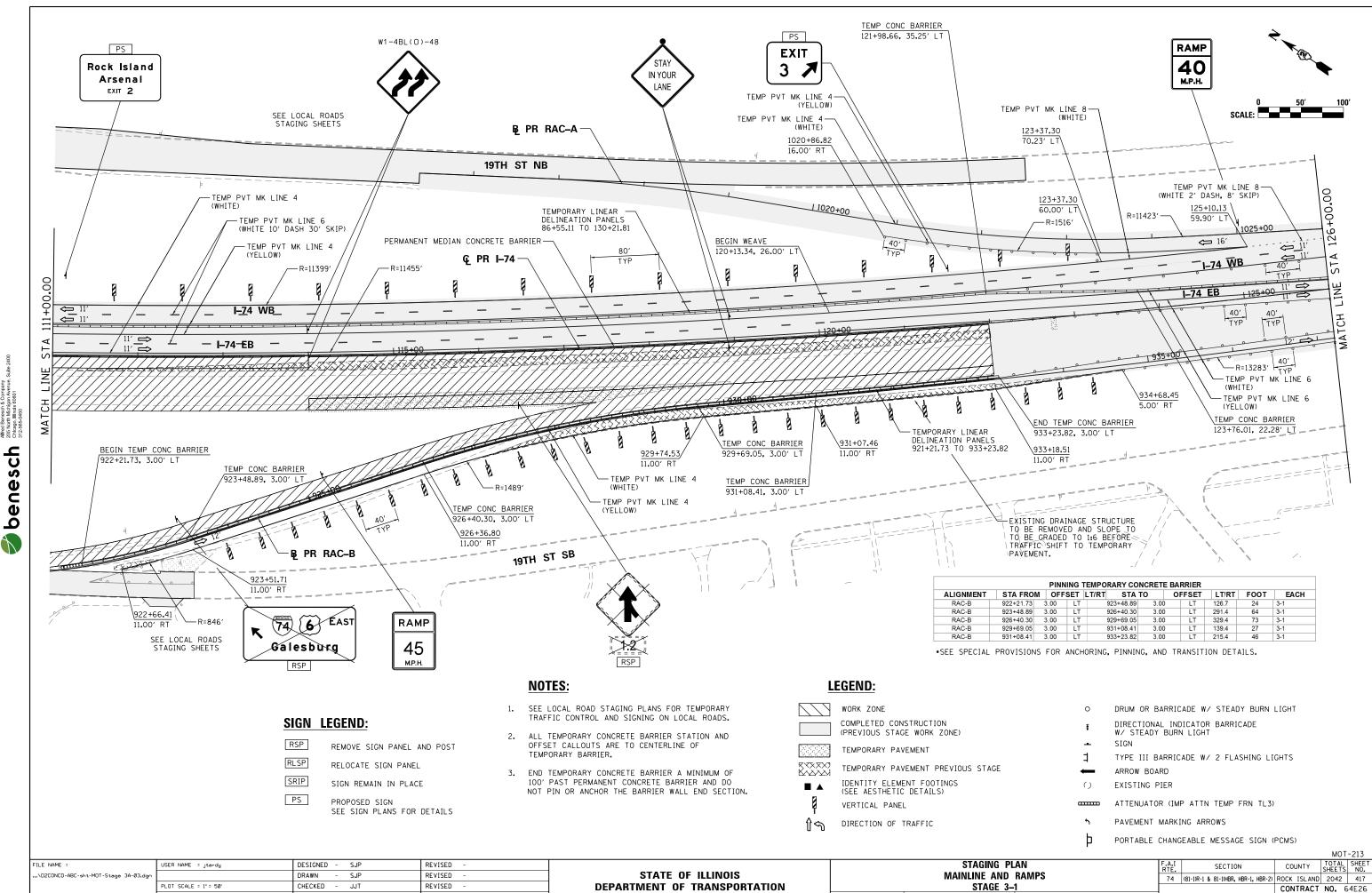


FILE NAME =	USER NAME = jtardy	DESIGNED - SJP	REVISED -				STAGING	PL/
\D2CONCD-ABC-sht-MOT-Stage 3A-01.dgn		DRAWN - SJP	REVISED -	STATE OF ILLINOIS		MA	AINLINE ANI	ID
	PLOT SCALE = 1" = 50'	CHECKED - JJT	REVISED -	DEPARTMENT OF TRANSPORTATION			STAGE	3–1
\$MODELNAME\$	PLOT DATE = 3/23/2017	DATE - 3/23/2017	REVISED -		SCALE: 1" = 50'	SHEET NO.	OF SHEET	TS

Alfred Benesch & Company 205 North Michigan Avenue, S Chicago, Illinois 60601 312-565-0450 benesch



benesch armany Alfred Benesch & Company 205 North Medigian Averue, 205 North Armany 111005 60501 312-665-0450 312-665-0450



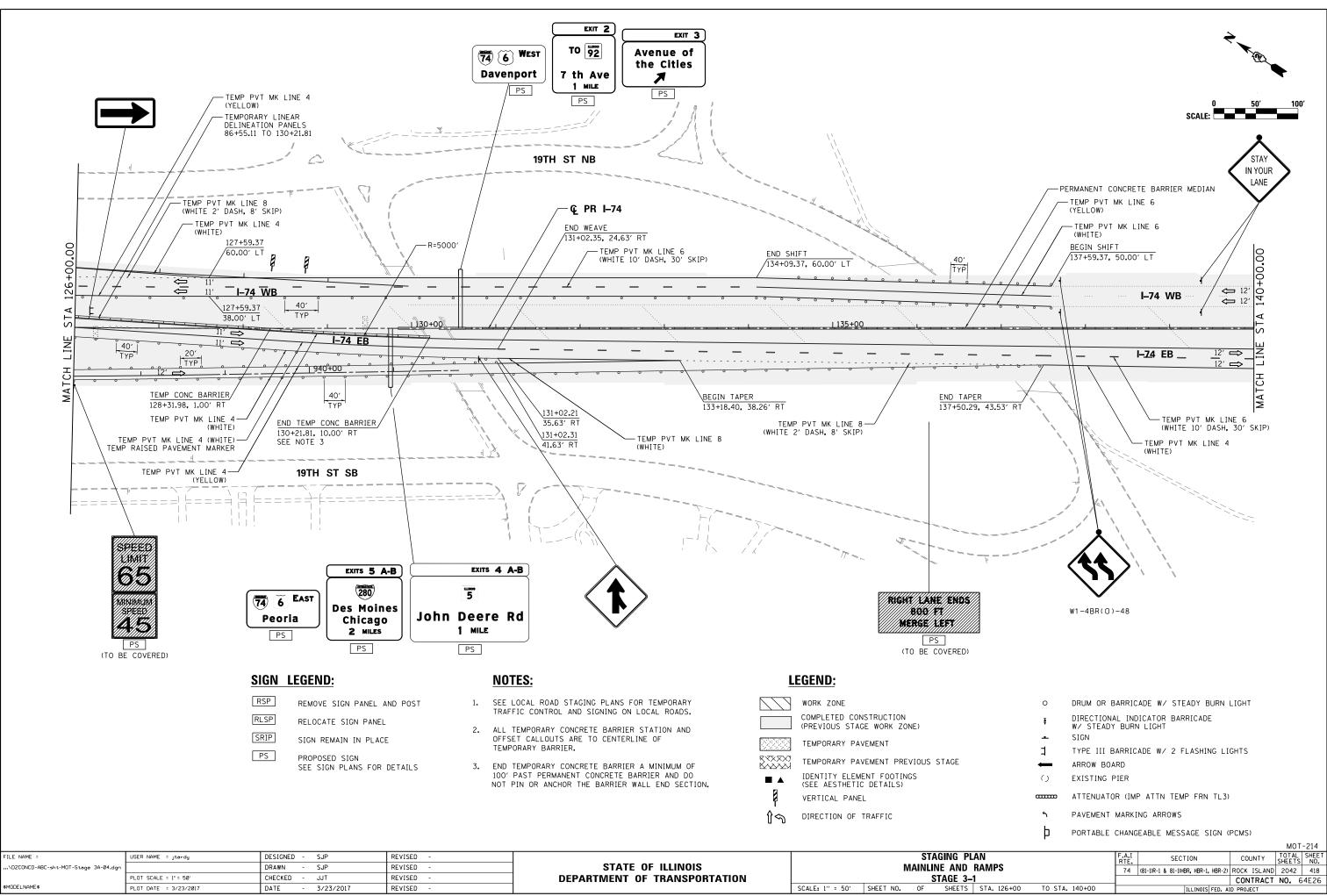
TO STA. 126+00

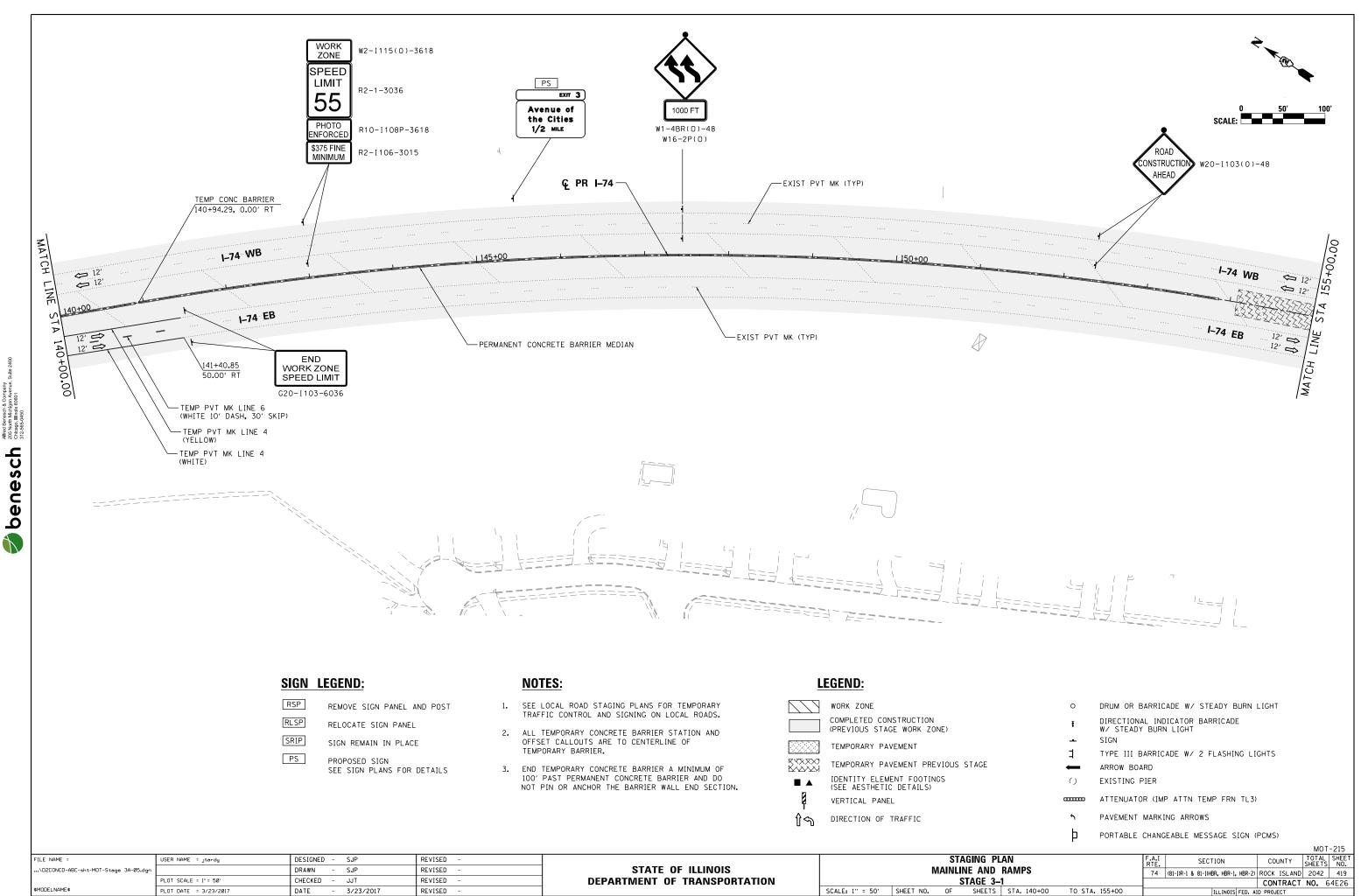
ILLINOIS FED. AID PROJECT

STA. 111+00

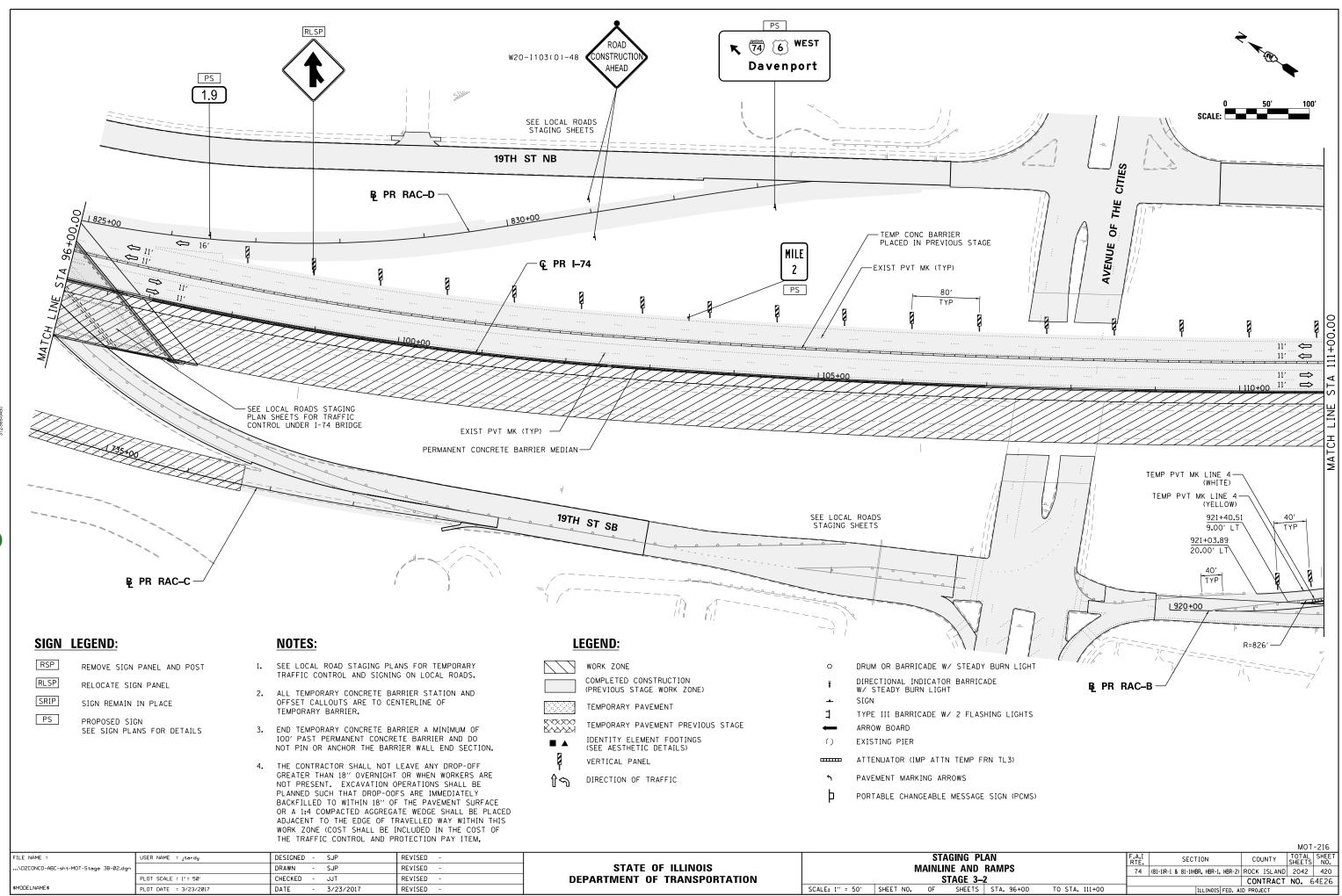
- [FILE NAME =	USER NAME = jtardy	DESIGNED - SJP	REVISED -		ĺ		STAG	GING PLA
	\D2CONCD-ABC-sht-MOT-Stage 3A-03.dgn		DRAWN - SJP	REVISED -	STATE OF ILLINOIS	1	M	AINLINF	IE AND F
		PLOT SCALE = 1" = 50'	CHECKED - JJT	REVISED -	DEPARTMENT OF TRANSPORTATION	1		ST	TAGE 3–1
	\$MODELNAME\$	PLOT DATE = 3/23/2017	DATE - 3/23/2017	REVISED -		SCALE: 1" = 50'	SHEET NO.	OF	SHEETS

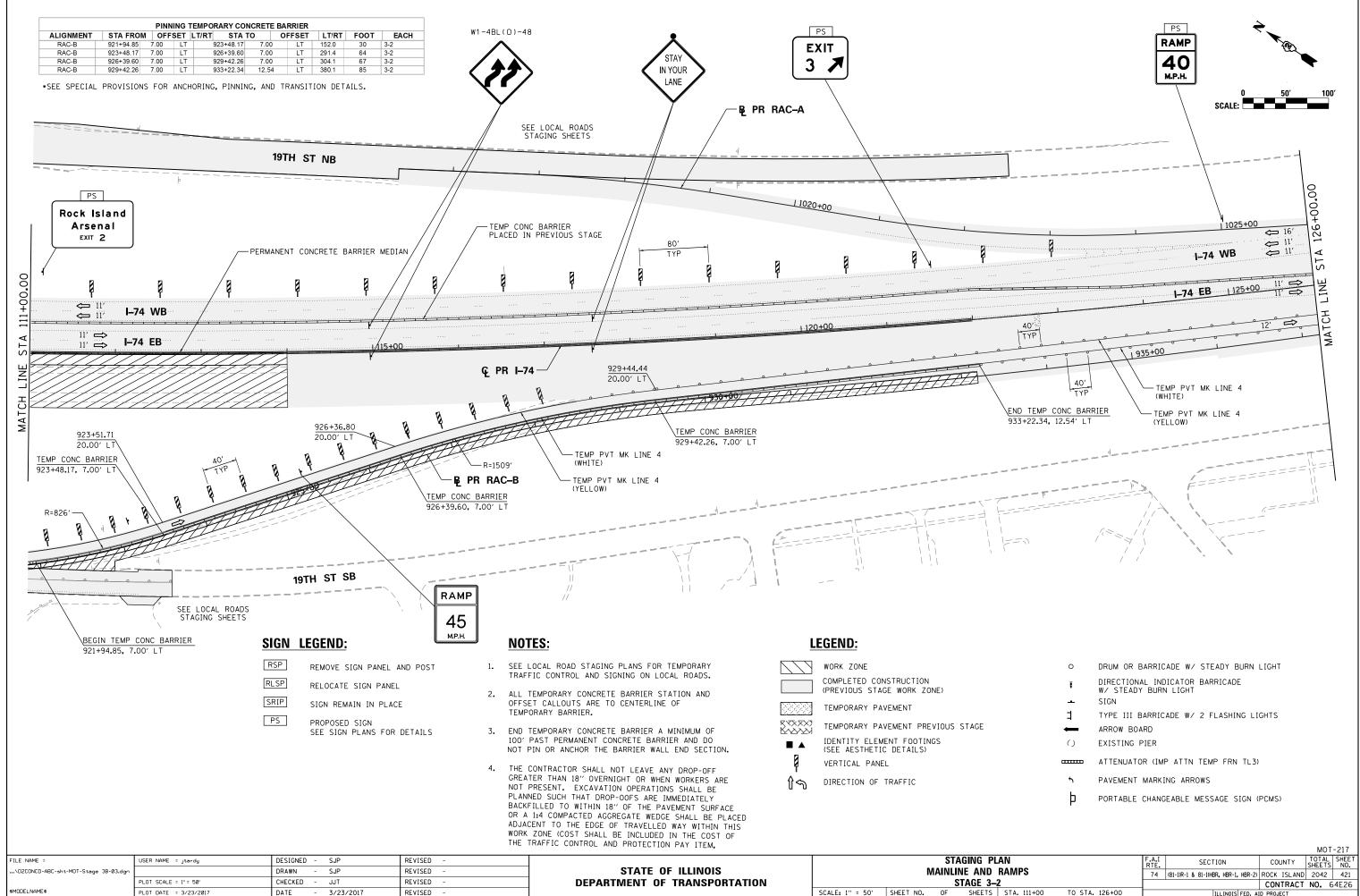
Alfred Benesch & Company 205 North Michigan Avenue, S Chicago, Illinois 60601 312-565-0450 сЪ benes





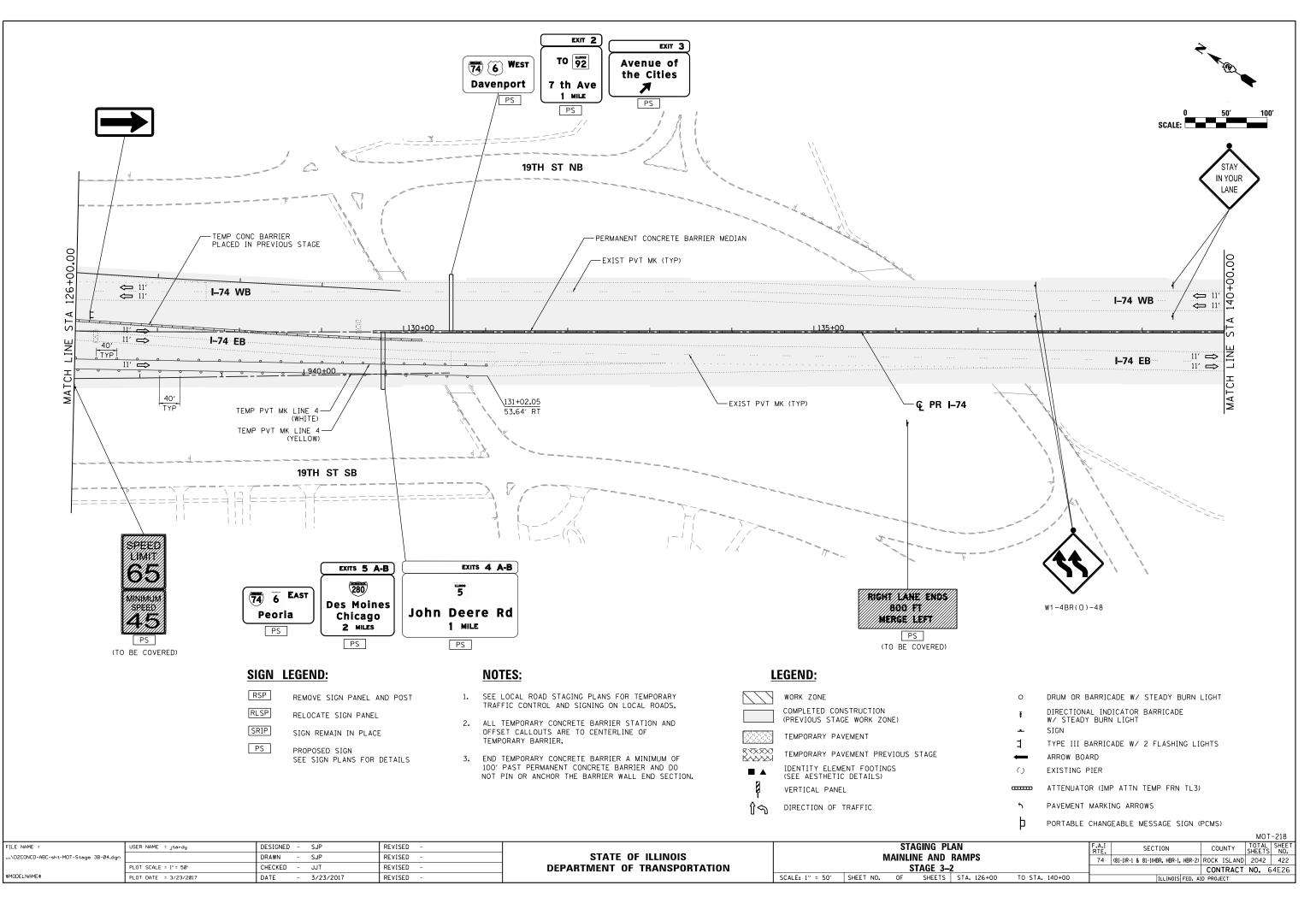
FILE NAME =	USER NAME = jtardy	DESIGNED - SJP	REVISED -		ĺ		STA	GING PL/
\D2CONCD-ABC-sht-MOT-Stage 3A-05.dgn		DRAWN - SJP	REVISED -	STATE OF ILLINOIS	1	M	IAINLIN	ie and i
	PLOT SCALE = 1" = 50'	CHECKED - JJT	REVISED -	DEPARTMENT OF TRANSPORTATION	1		SI	TAGE 3–1
\$MODELNAME\$	PLOT DATE = 3/23/2017	DATE - 3/23/2017	REVISED -		SCALE: 1" = 50'	SHEET NO.	OF	SHEETS

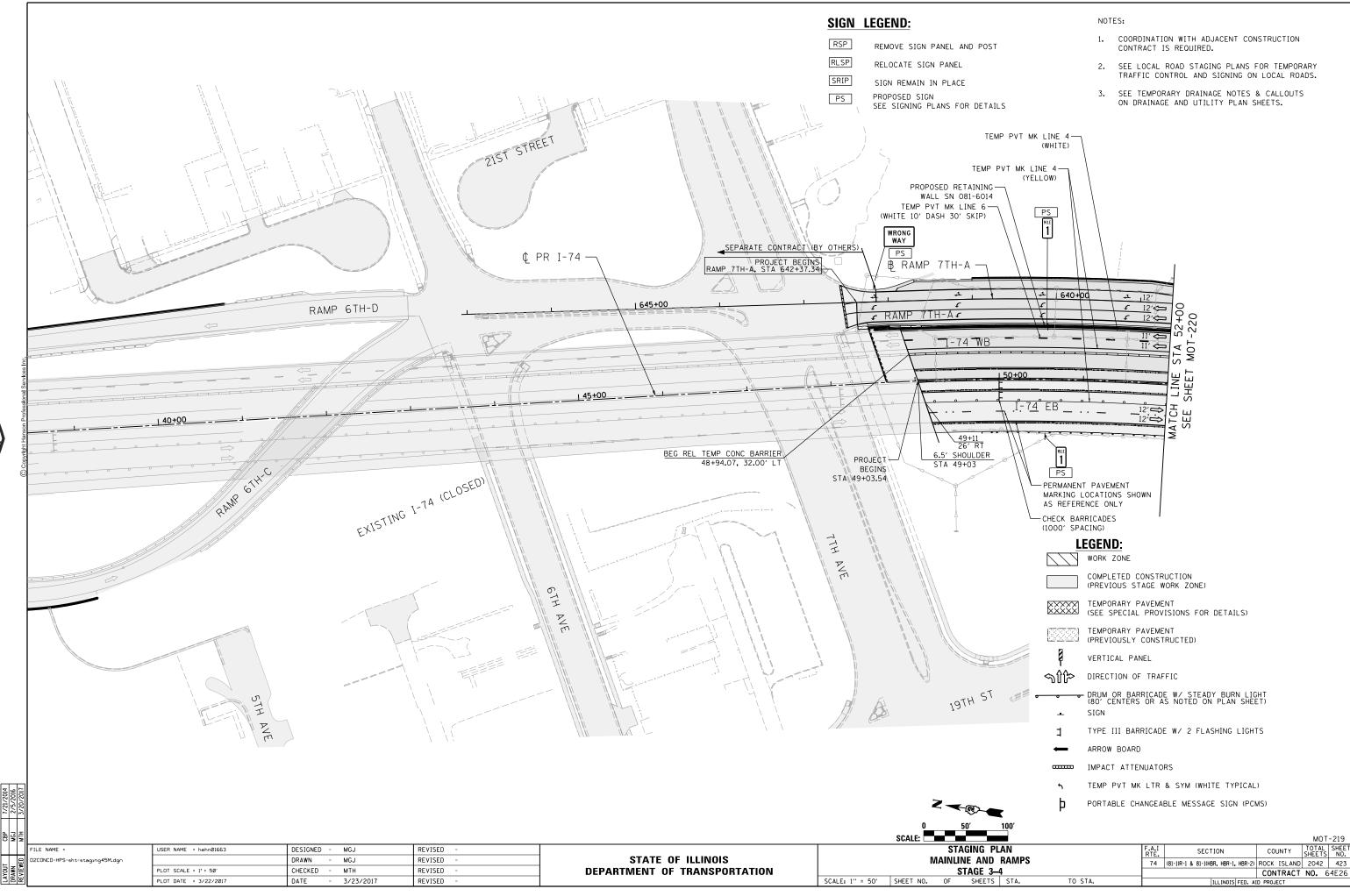




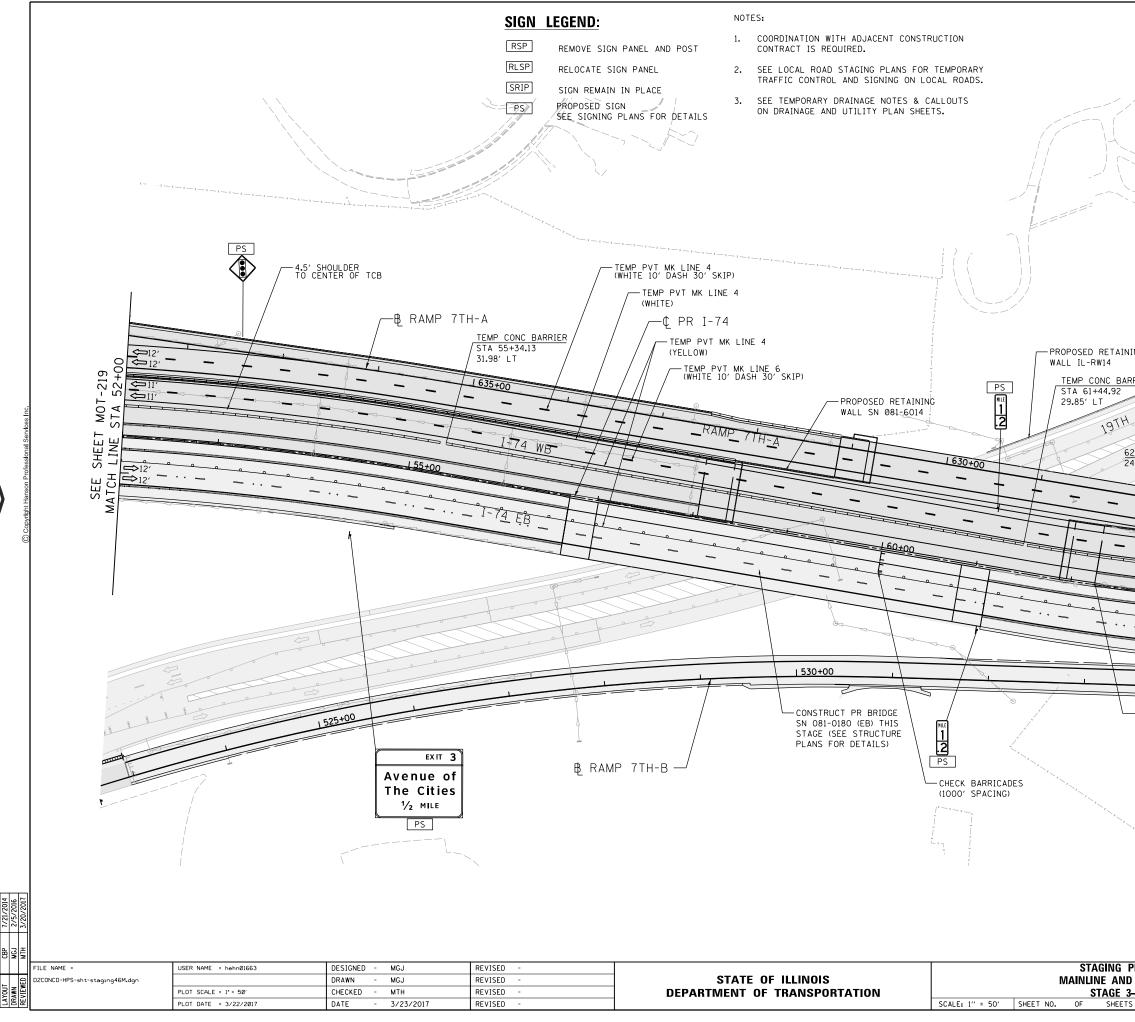
Alfred Benesch & 205 North Michiga Chicago, Illinols 60 312-565-0450 сЪ benes

		F.A.I RTE.	SEC	TION		со	UNTY	TOTAL SHEETS	SHEET NO.	
	RAMPS		74	(81-1)R-1 & 81-1(H	BR, HBR-1,	HBR-2)	ROCK	ISLAND	2042	421
_	2						CON	ITRACT	NO. 6	54E26
	STA. 111+00	TO STA. 126+00			ILLINOIS	FED. A	ID PROJ	ECT		

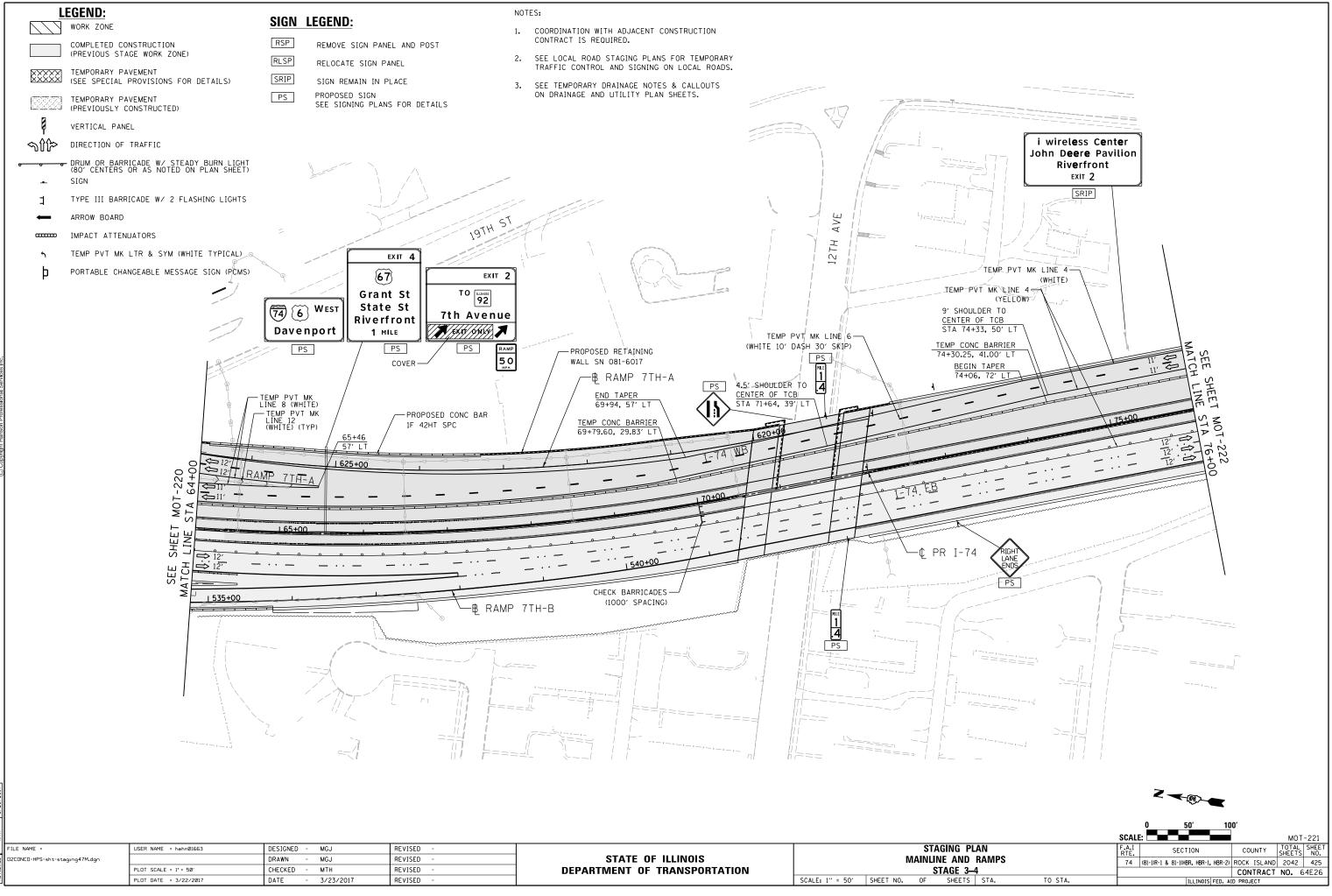




비양팀



LEGEND: WORK ZONE	
COMPLETED CON (PREVIOUS STAG	
XXXXX TEMPORARY PAV	
TEMPORARY PAVI (PREVIOUSLY CO	EMENT
VERTICAL PANEL	
A I P DIRECTION OF T	RAFFIC
DRUM OR BARRIC (80' CENTERS OF SIGN	CADE W/ STEADY BURN LIGHT R AS NOTED ON PLAN SHEET)
	CADE W/ 2 FLASHING LIGHTS
ARROW BOARD	
CONTRACT ATTENUA	ATORS
	TR & SYM (WHITE TYPICAL)
PORTABLE CHANG	GEABLE MESSAGE SIGN (PCMS)
IING	
RRIER	
627+62 24' LT	
4' LT (WHITE)	
TEMP PVT MK (WHITE)	LINE IZ
NO STA	
REET CLINE SHEET	
2' SHOULDER	
STA 62+32	
PS	
	_
	Z – ®
PLAN	SCALE: MOT-220 F.A.I SECTION COUNTY TOTAL SHEETS SHEET NO.
D RAMPS 3-4	74 (81-1)R-1 & 81-1(HBR, HBR-1, HBR-2) ROCK ISLAND 2042 424 CONTRACT NO. 64E26
S STA. TO STA.	ILLINOIS FED. AID PROJECT




NO	
ANS	
T A	
V	

7/21/2014	2/5/2016	3/20/2017	
СВР	MGJ	MTH	
LAYOUT	DRAWN	REVIEWED	

	FILE NAME =	USER NAME = hehnØ1663	DESIGNED - MGJ	REVISED -		STAGING PLA
L L	D2CONCD-HPS-sht-staging47M.dgn		DRAWN - MGJ	REVISED -	STATE OF ILLINOIS	MAINLINE AND R
VIFW	- 11	PLOT SCALE = 1" = 50'	CHECKED - MTH	REVISED -	DEPARTMENT OF TRANSPORTATION	STAGE 3-4
Яř		PLOT DATE = 3/22/2017	DATE - 3/23/2017	REVISED -		SCALE: 1" = 50' SHEET NO. OF SHEETS





TEMPORARY PAVEMENT

VERTICAL PANEL

ARROW BOARD

IMPACT ATTENUATORS

SIGN

0

_

1

......

5

h

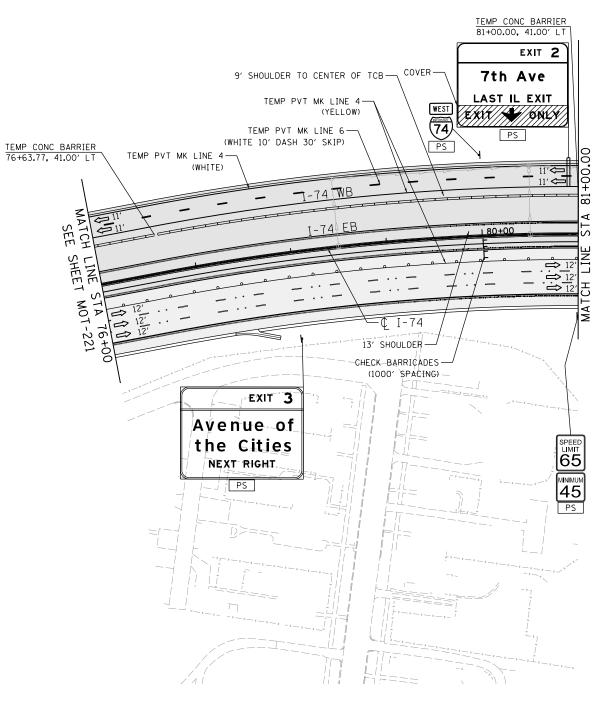
(PREVIOUSLY CONSTRUCTED)


- DRUM OR BARRICADE W/ STEADY BURN LIGHT (80' CENTERS OR AS NOTED ON PLAN SHEET)

TYPE III BARRICADE W/ 2 FLASHING LIGHTS

TEMP PVT MK LTR & SYM (WHITE TYPICAL)

PORTABLE CHANGEABLE MESSAGE SIGN (PCMS)





LAYOUT DRAWN DEVIEWEN	D2CONCD-HPS-sht-staging48M.dgn	PLOT SCALE = 1' = 50' PLOT DATE = 3/22/2017	DRAWN - MGJ CHECKED - MTH DATE - 3/23/2017	REVISED - REVISED - REVISED -	STATE OF ILLINOIS DEPARTMENT OF TRANSPORTATION
	FILE NAME =	USER NAME = hehnØ1663	DESIGNED - MGJ	REVISED -	
CBP					
7/21/2014 2/5/2016 3/20/2017					

			ST	'AGING PL
			MAINL	INE AND
				STAGE 3-4
= 50'	SHEET	N0.	OF	SHEETS

SCALE: 1"

SIGN LEGEND:

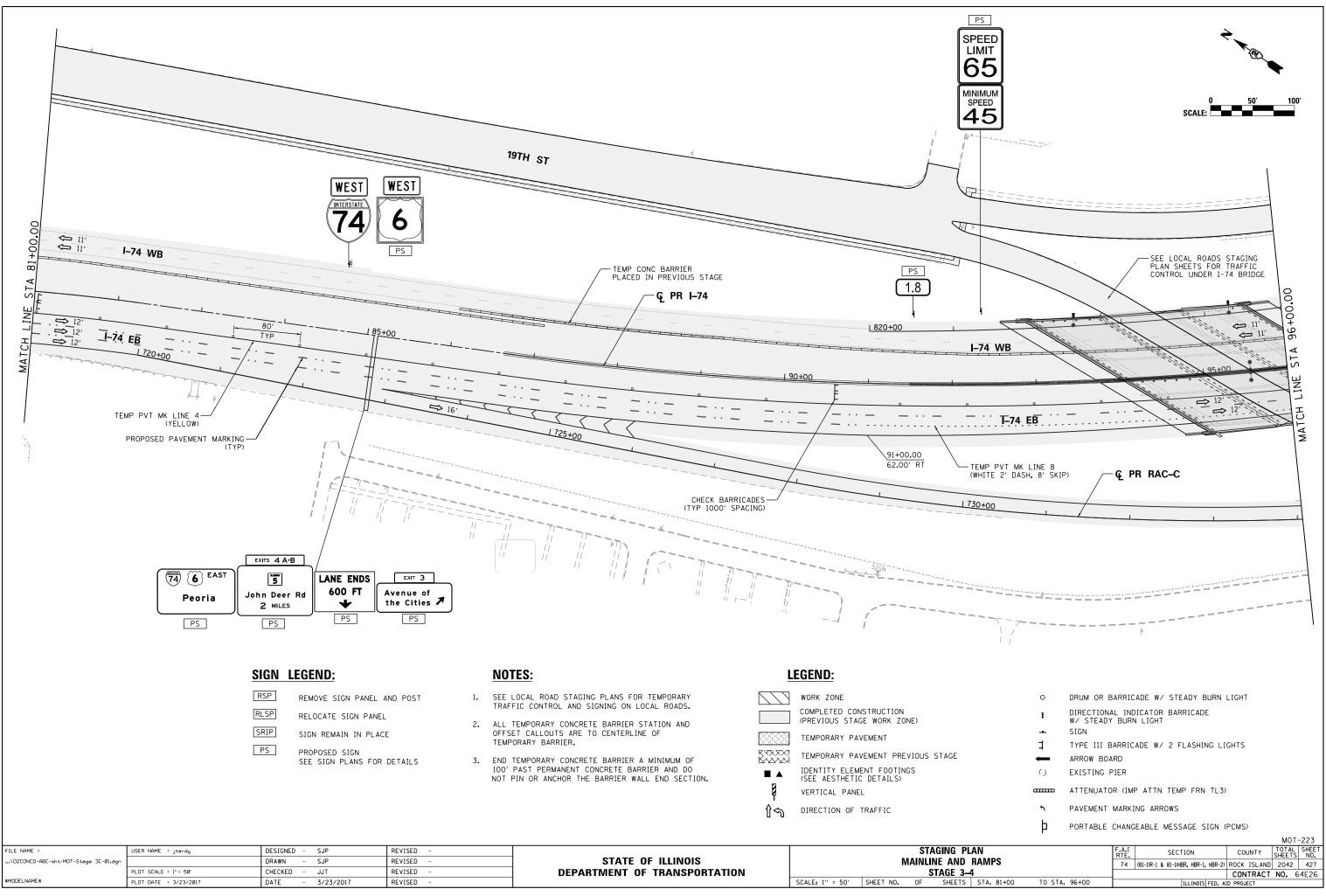
- REMOVE SIGN PANEL AND POST
- RELOCATE SIGN PANEL
- SRIP SIGN REMAIN IN PLACE
 - PROPOSED SIGN SEE SIGNING PLANS FOR DETAILS

1. COORDINATION WITH ADJACENT CONSTRUCTION CONTRACT IS REQUIRED.

2. SEE LOCAL ROAD STAGING PLANS FOR TEMPORARY TRAFFIC CONTROL AND SIGNING ON LOCAL ROADS.

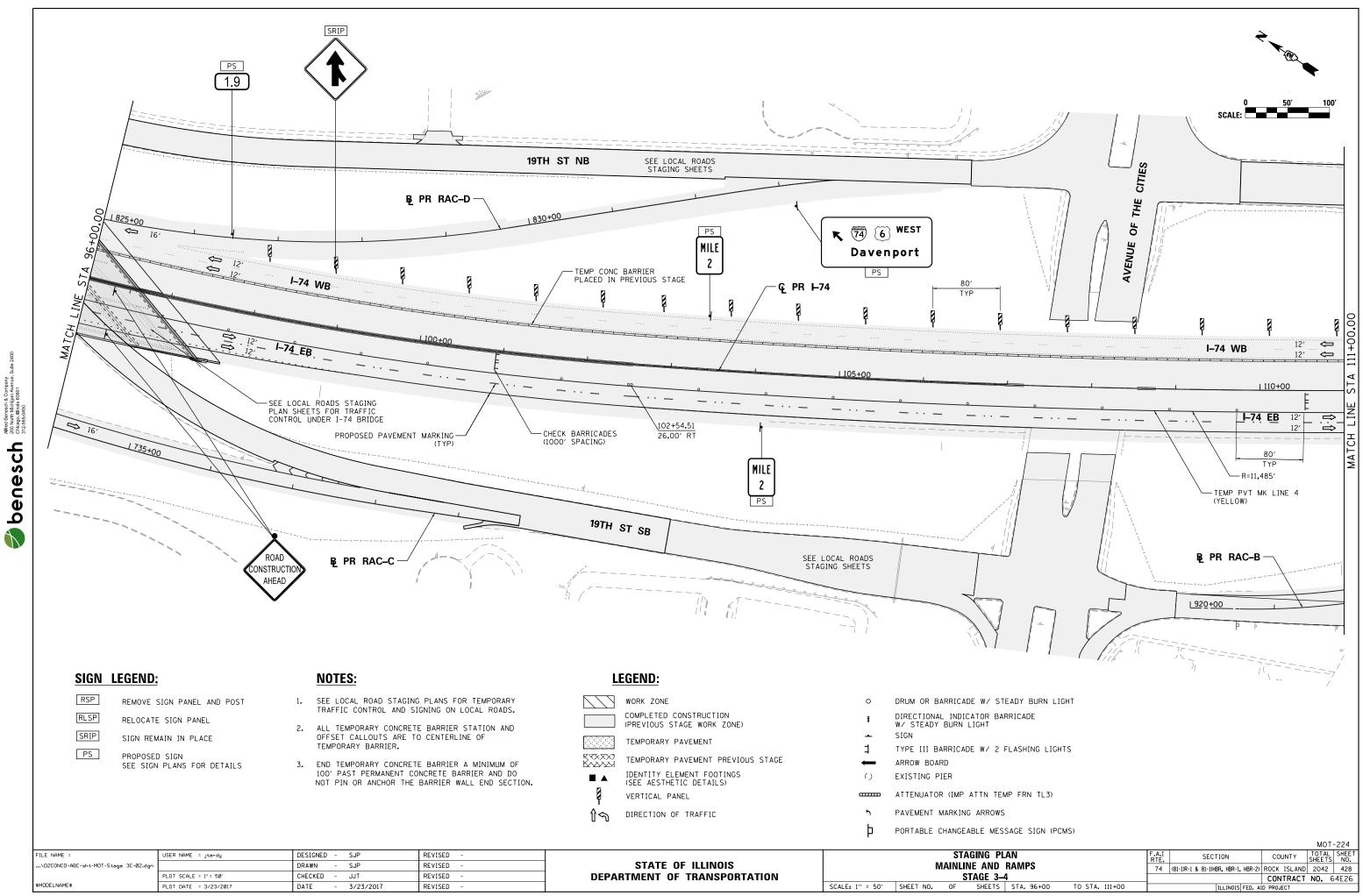
3. SEE TEMPORARY DRAINAGE NOTES & CALLOUTS ON DRAINAGE AND UTILITY PLAN SHEETS.

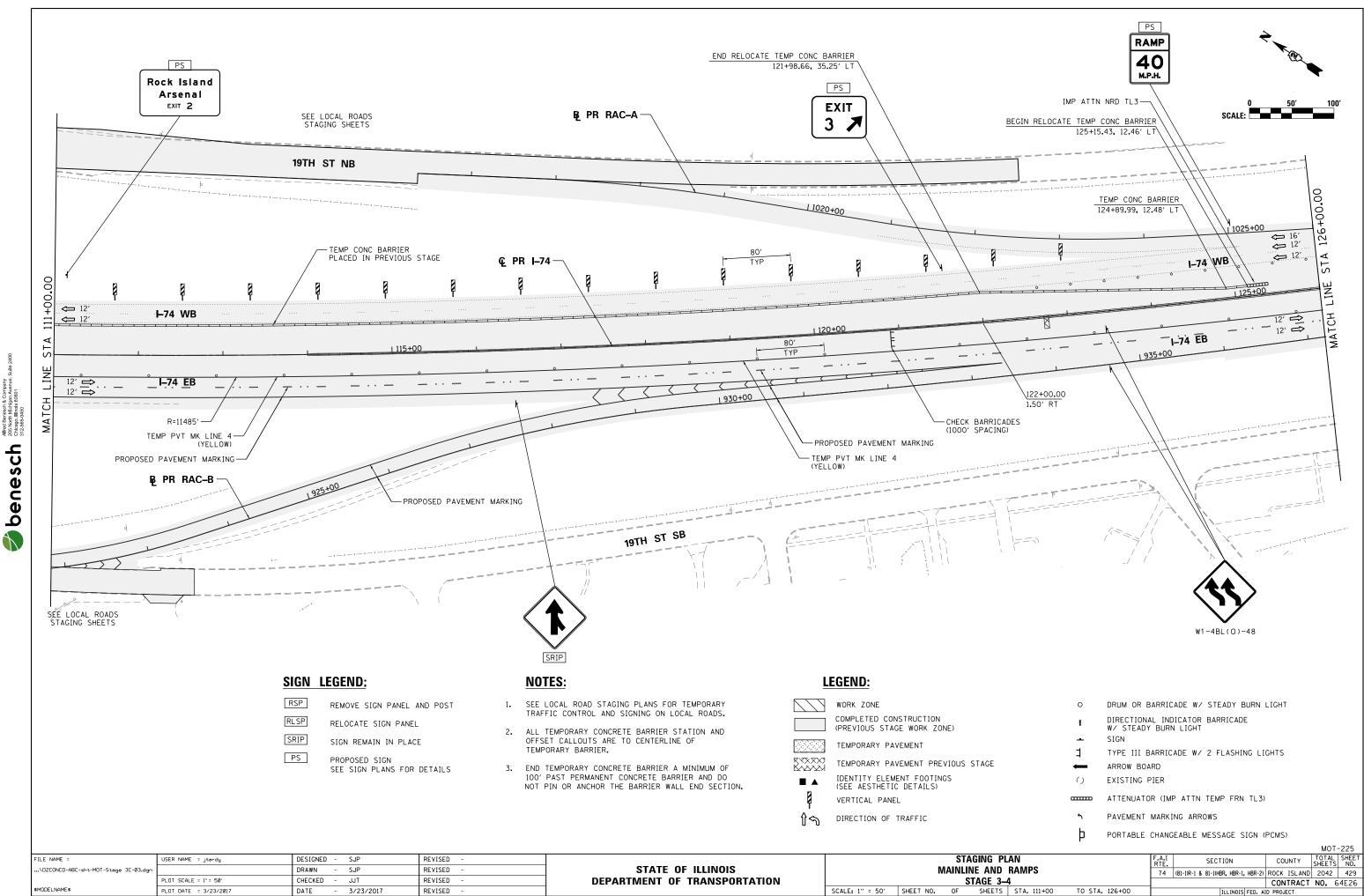
			Z - m - Z						
		SCALI	0	50	′ 1(0'		мот	-222
LAN		F.A.I RTE.		SECTIO	N	CO	UNTY	TOTAL SHEETS	SHEET NO.
RAMPS		74	(81-1)R-1	& 81-1(HBR,	HBR-1, HBR-2)	ROCK	ISLAND	2042	426
-4						CON	ITRACT	NO.	64E26
STA.	TO STA.			IL	LINOIS FED. A	ID PROJ	ECT		

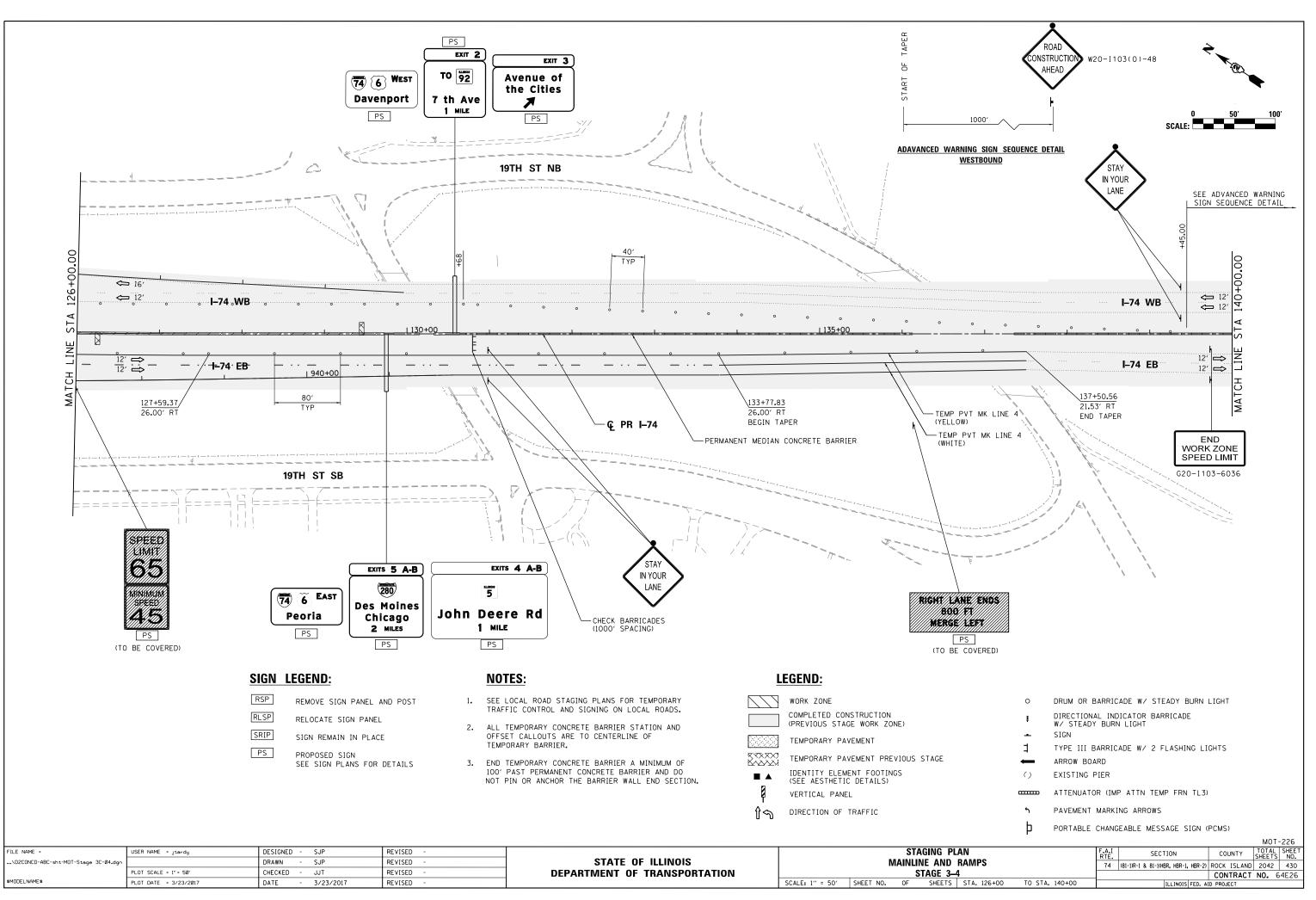


FILE NAME =	USER NAME = jtardy	DESIGNED - SJP	REVISED -				STA	GING P
\D2CONCD-ABC-sht-MOT-Stage 3C-01.dgn		DRAWN - SJP	REVISED -	STATE OF ILLINOIS		N	IAINLI	VE AND
	PLOT SCALE = 1" = 50'	CHECKED - JJT	REVISED -	DEPARTMENT OF TRANSPORTATION			S	TAGE 3-
\$MODELNAME\$	PLOT DATE = 3/23/2017	DATE - 3/23/2017	REVISED -		SCALE: 1" = 50'	SHEET NO.	OF	SHEETS

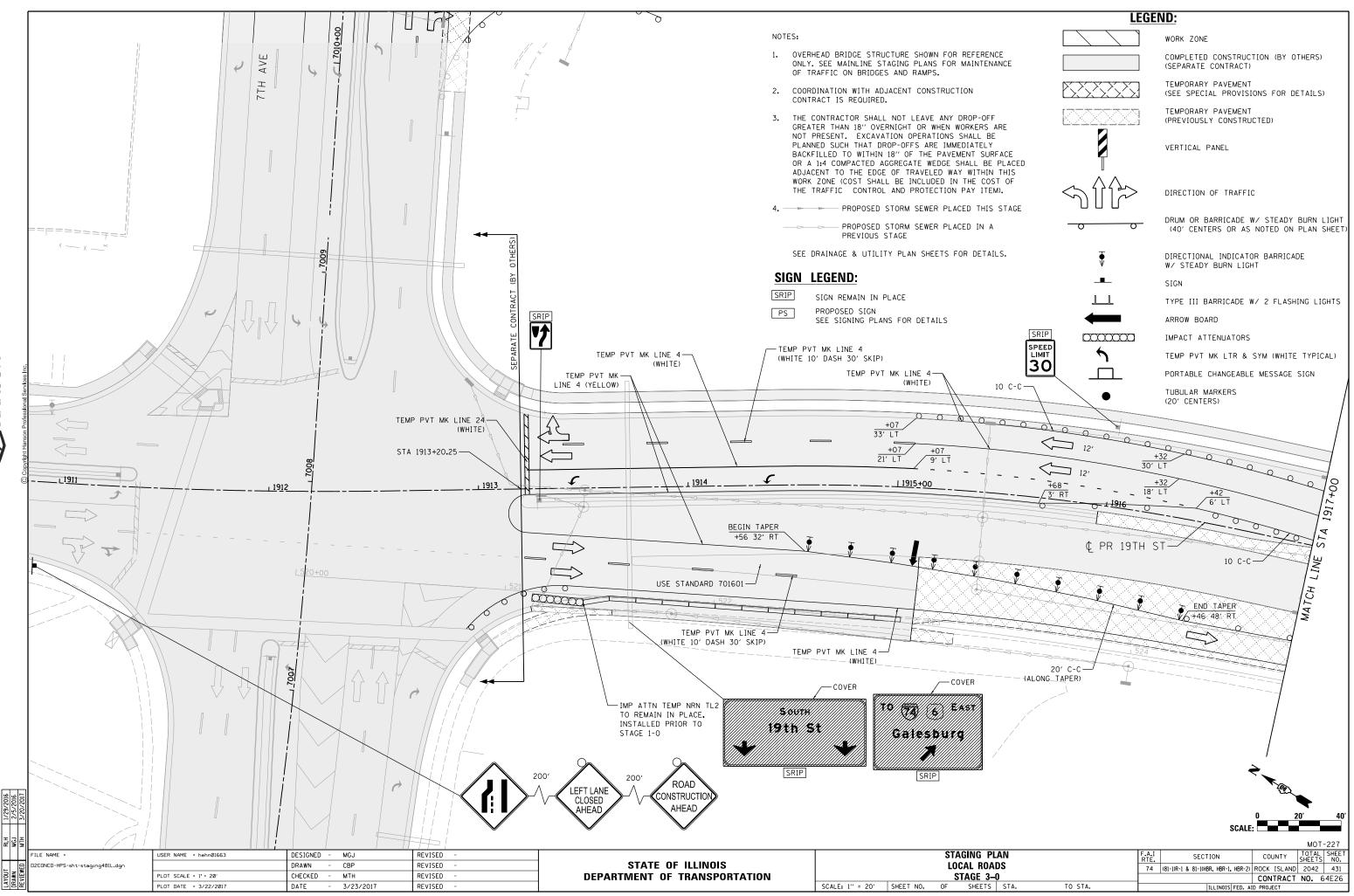
Alfred Benesch & Company 205 North Michigan Avenue, S Chicago, Illinois 60601 312-565-0450 benesch



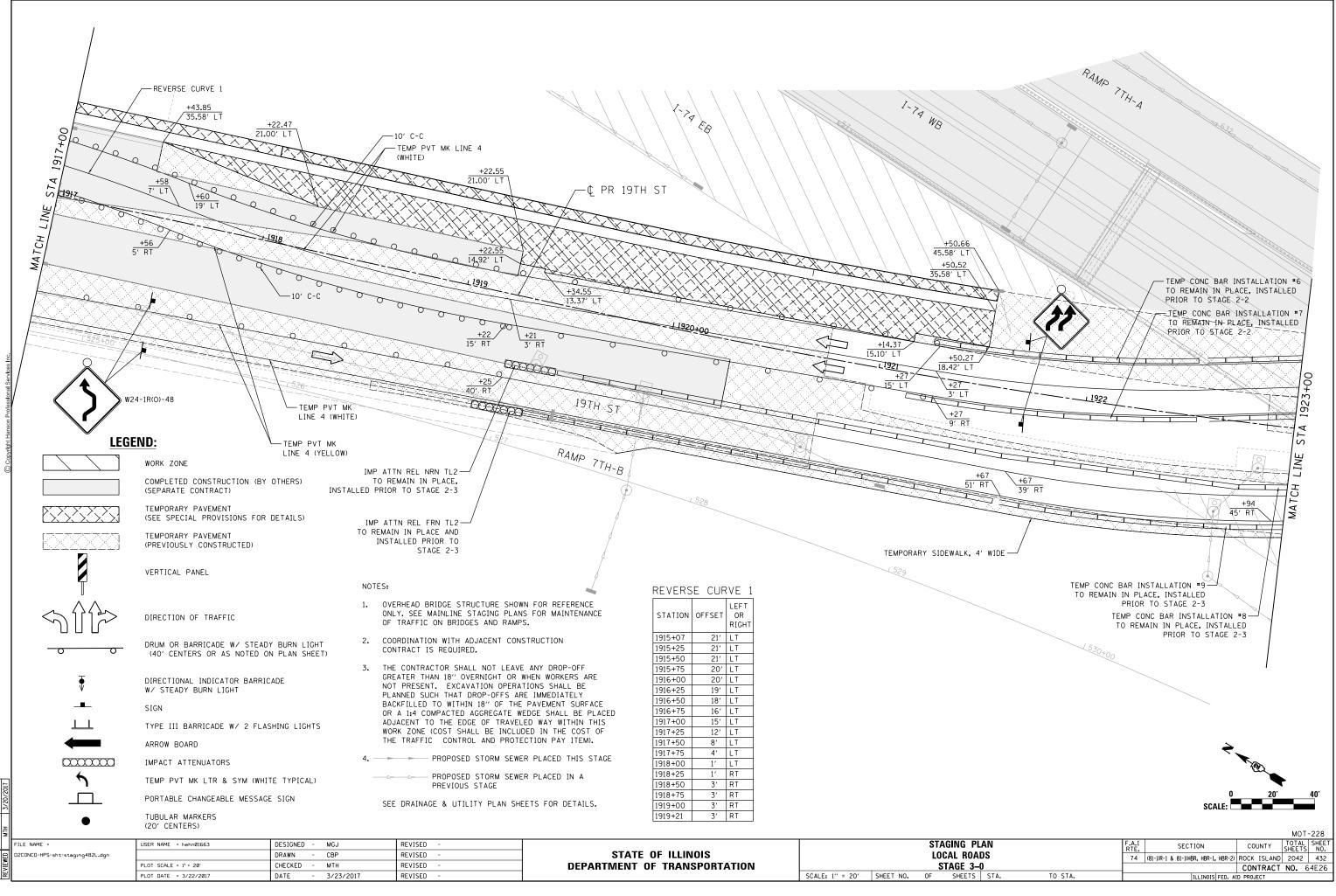




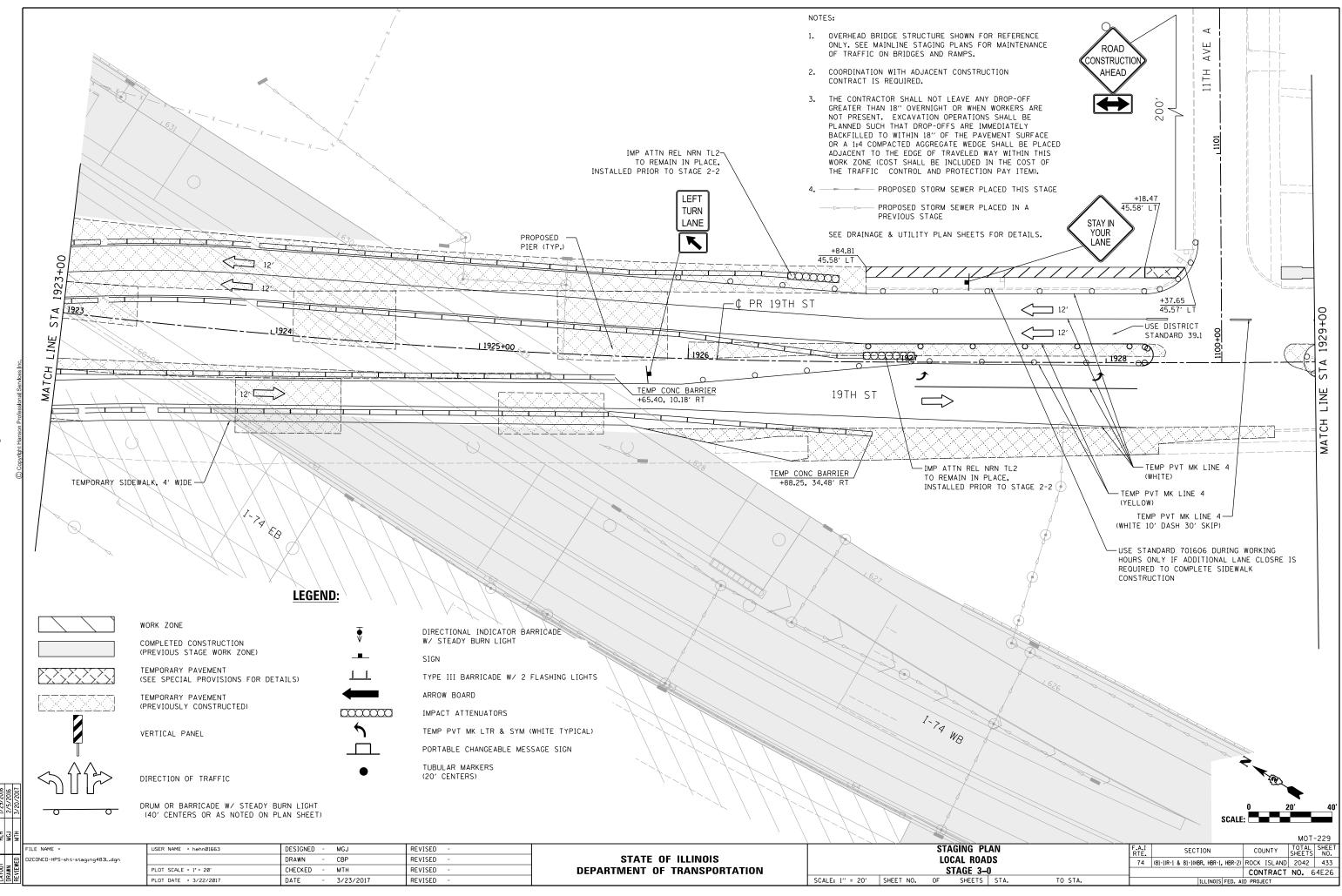
benesch afted Beresh & Comany Denesch Cheap Inde 6001 372-66-349

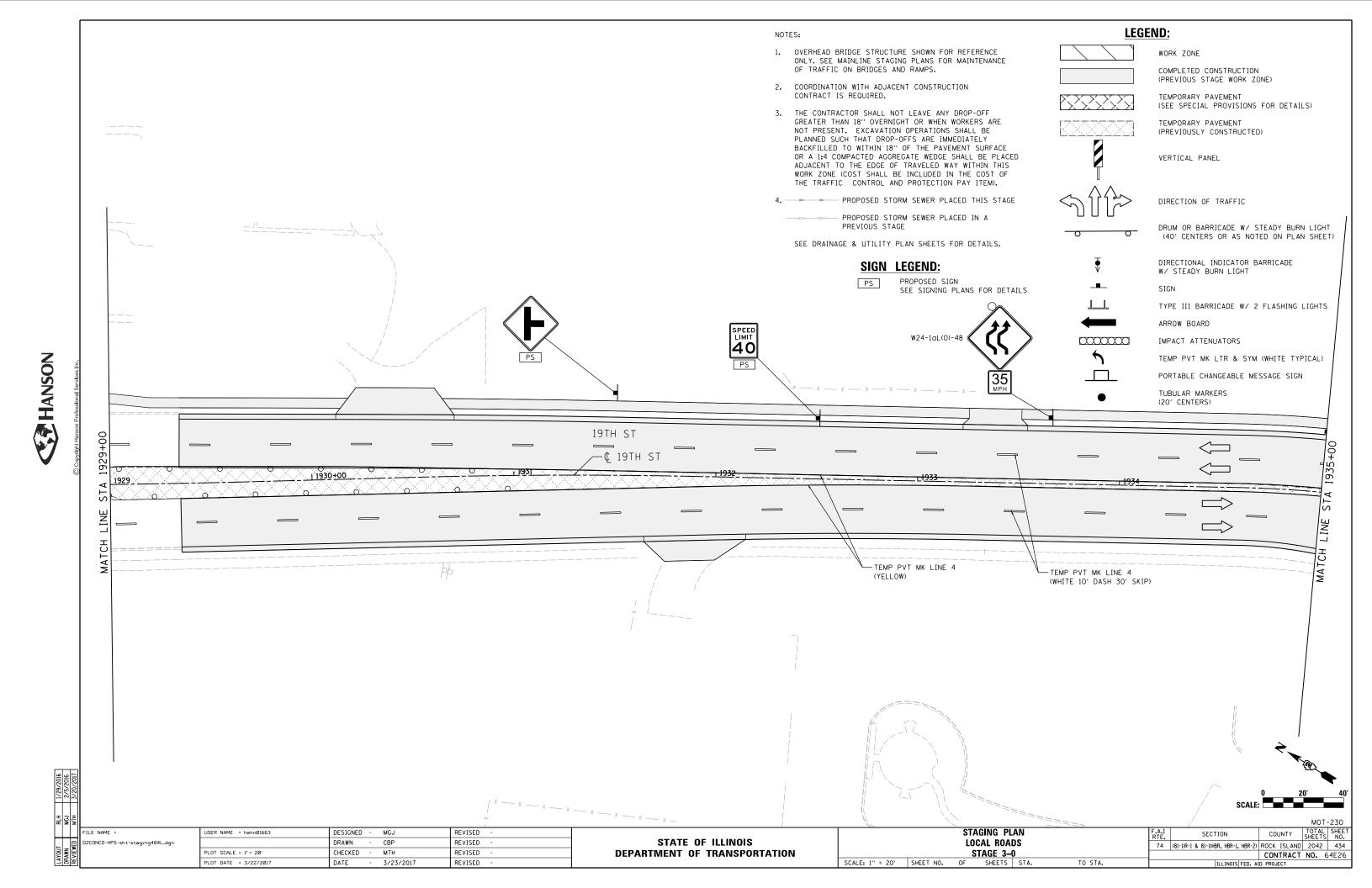


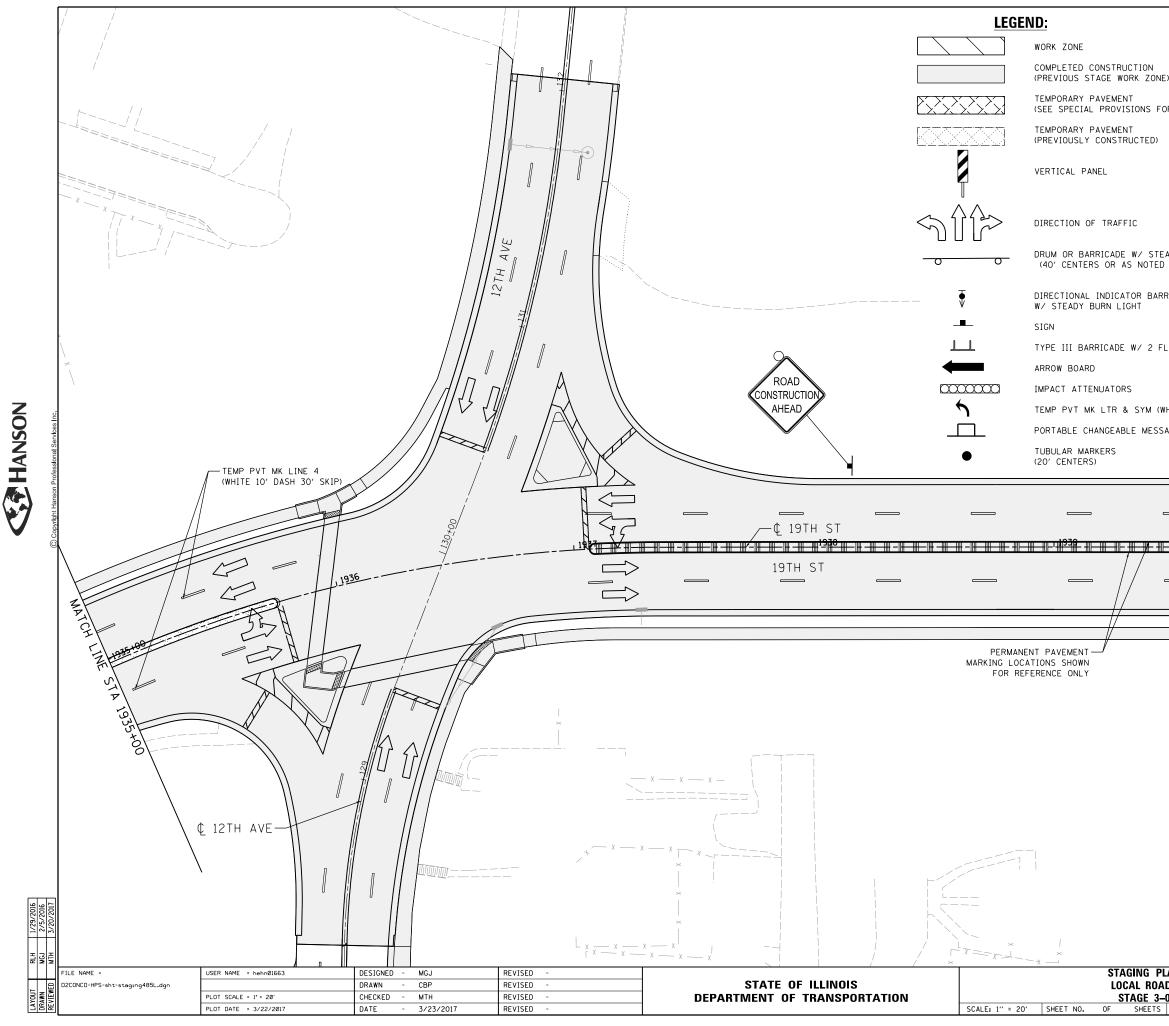
/29/2016



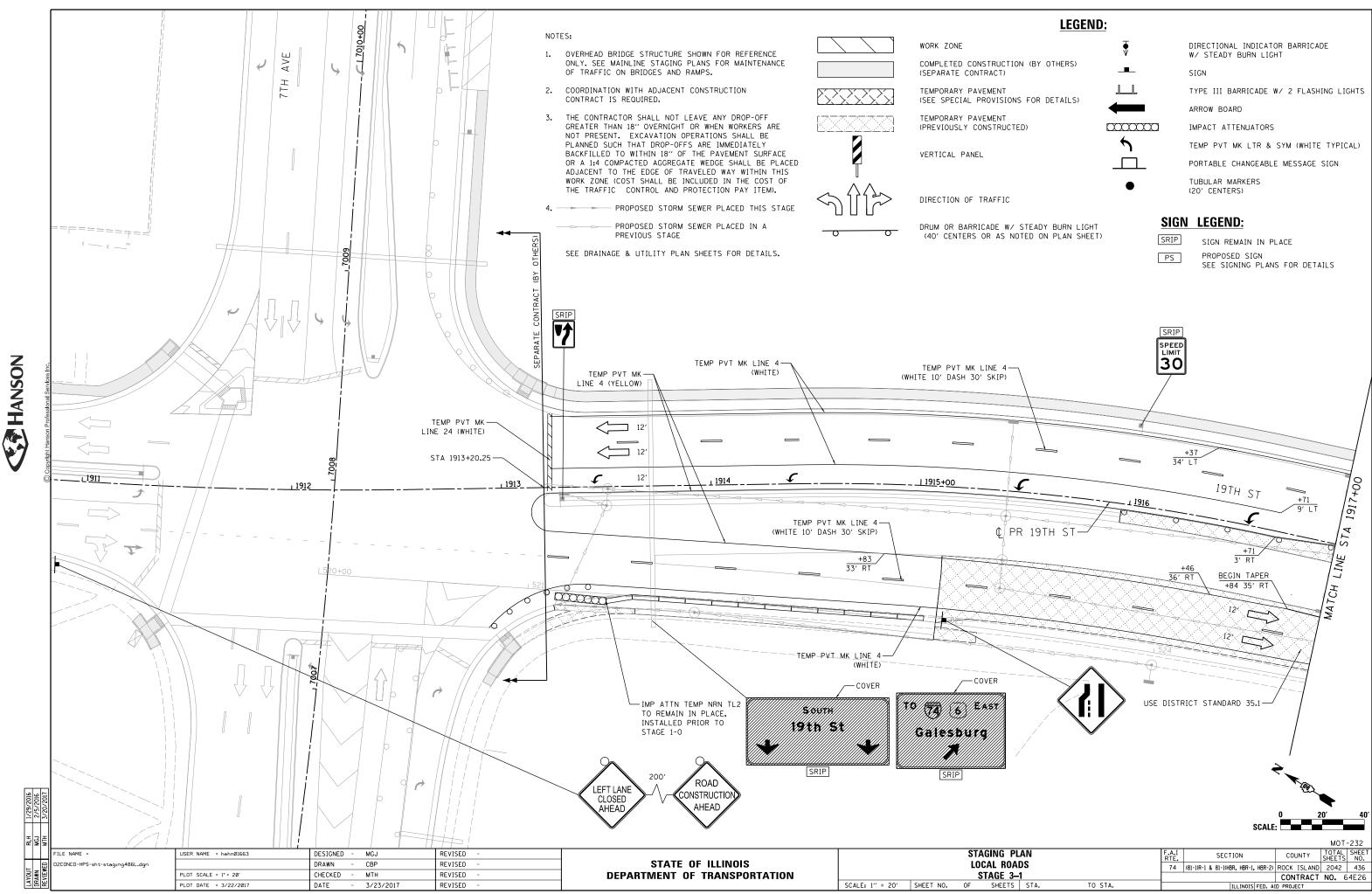
RLH MGJ



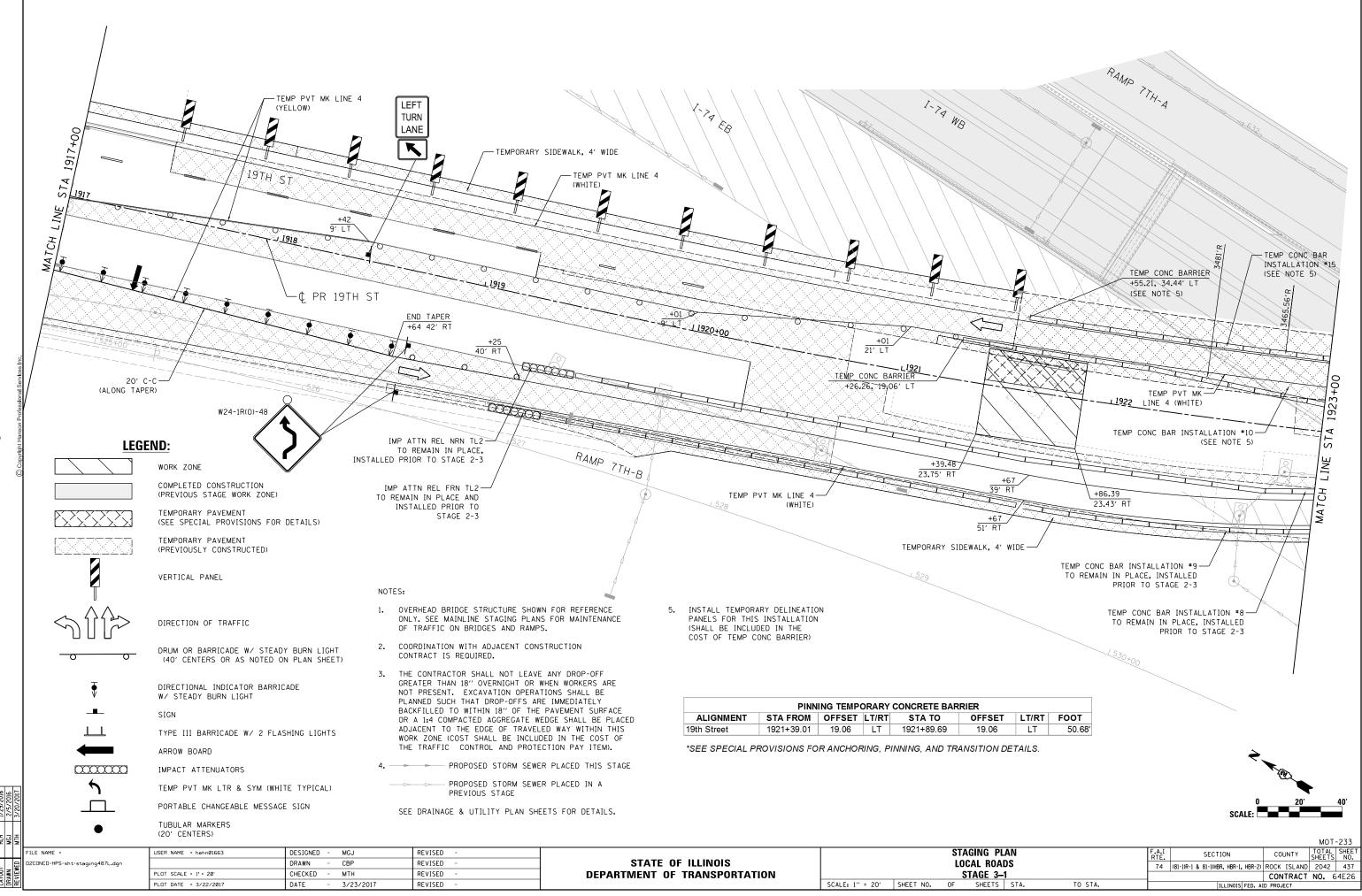




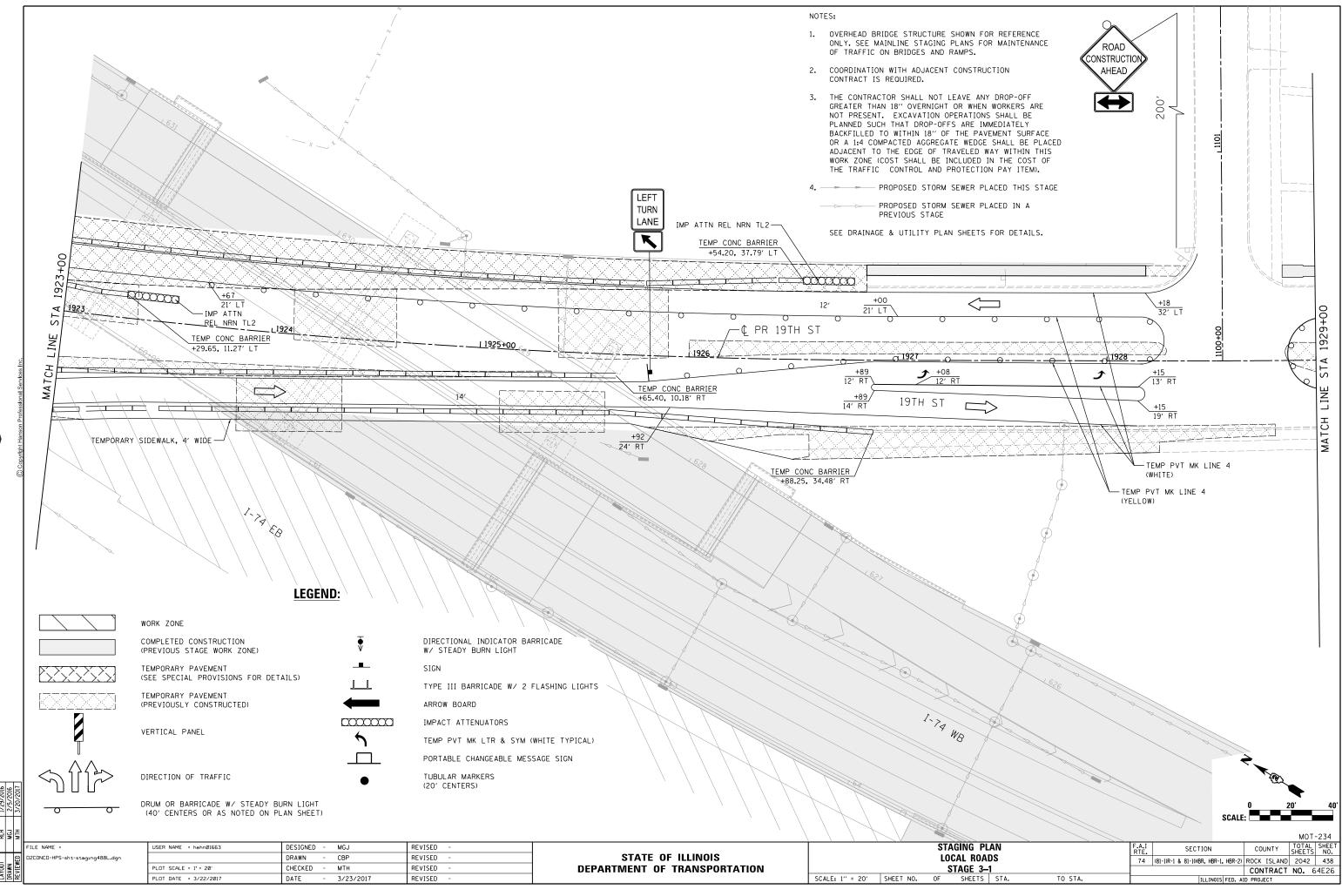
		NOTES:					
		ONLY. S	ΕΕ ΜΑ	DGE STRUCTURE INLINE STAGINO N BRIDGES AND	G PLANS	FOR MAINT	
IE:		2. COORDIN	ATION	WITH ADJACEN REQUIRED.			
0	R DETAILS)	GREATEF NOT PRE PLANNED BACKFIL OR A 1:4 ADJACEN WORK ZC	THAN SENT. SUCH LED T COM T TO NE (C	TOR SHALL NOT N 18" OVERNIGH EXCAVATION H THAT DROP-OI O WITHIN 18" (C PACTED AGGREG THE EDGE OF OST SHALL BE CONTROL AND	T OR WH OPERATI FFS ARE OF THE I GATE WEI TRAVELE INCLUDE	HEN WORKER IONS SHALL IMMEDIATE PAVEMENT S DGE SHALL D WAY WITH ED IN THE C	S ARE BE LY SURFACE BE PLACED HIN THIS COST OF
		4	— P	ROPOSED STORM	M SEWER	PLACED TH	IS STAGE
	ADY BURN LIGHT ON PLAN SHEET)		Ρ	ROPOSED STORM REVIOUS STAGE & UTILITY PL			
٦F	RICADE	JEL DRA	INAGE	a Utiliti fl	AN SHEE	IS FOR DE	TAILS.
Ē	ASHING LIGHTS						
	HITE TYPICAL) AGE SIGN						
-		¹ 12 ¹⁴ 9 ¹⁴ 9		 # # # # # # /			
	TEMP PVT (WHITE 10' DAS	T MK LINE 4- SH 30′ SKIP)					
						Z 🔫	
					SCALE:		0' 40' MOT-231
	AN DS		F.A.I RTE.	SECTION		COUNTY	TOTAL SHEET SHEETS NO.
-(D	T 4	74	(81-1)R-1 & 81-1(HBR, H		CONTRACT	2042 435 NO. 64E26
	STA. TO ST	1 A.	1	ILLI	NOIS FED. A	ID PROJECT	

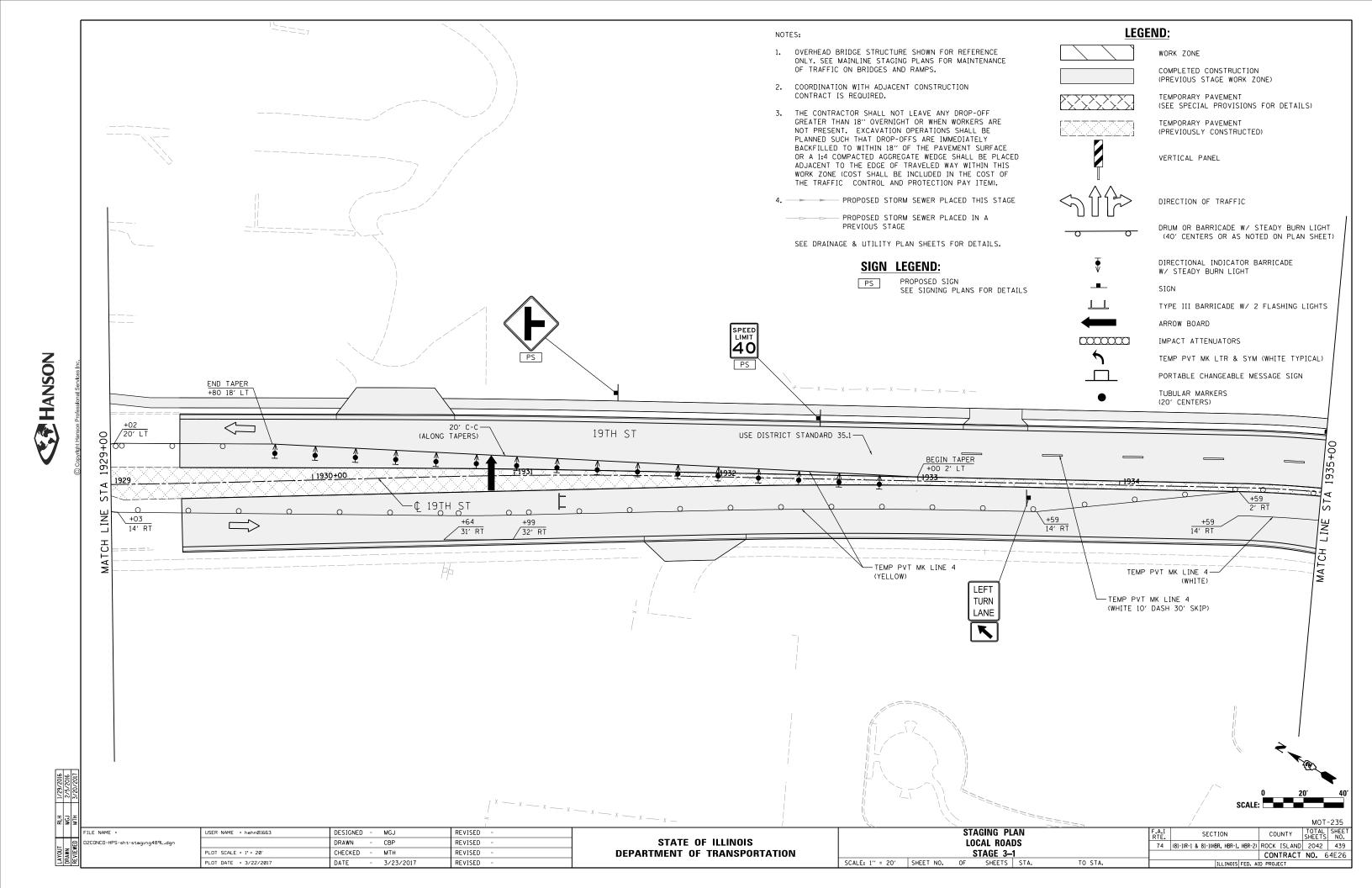


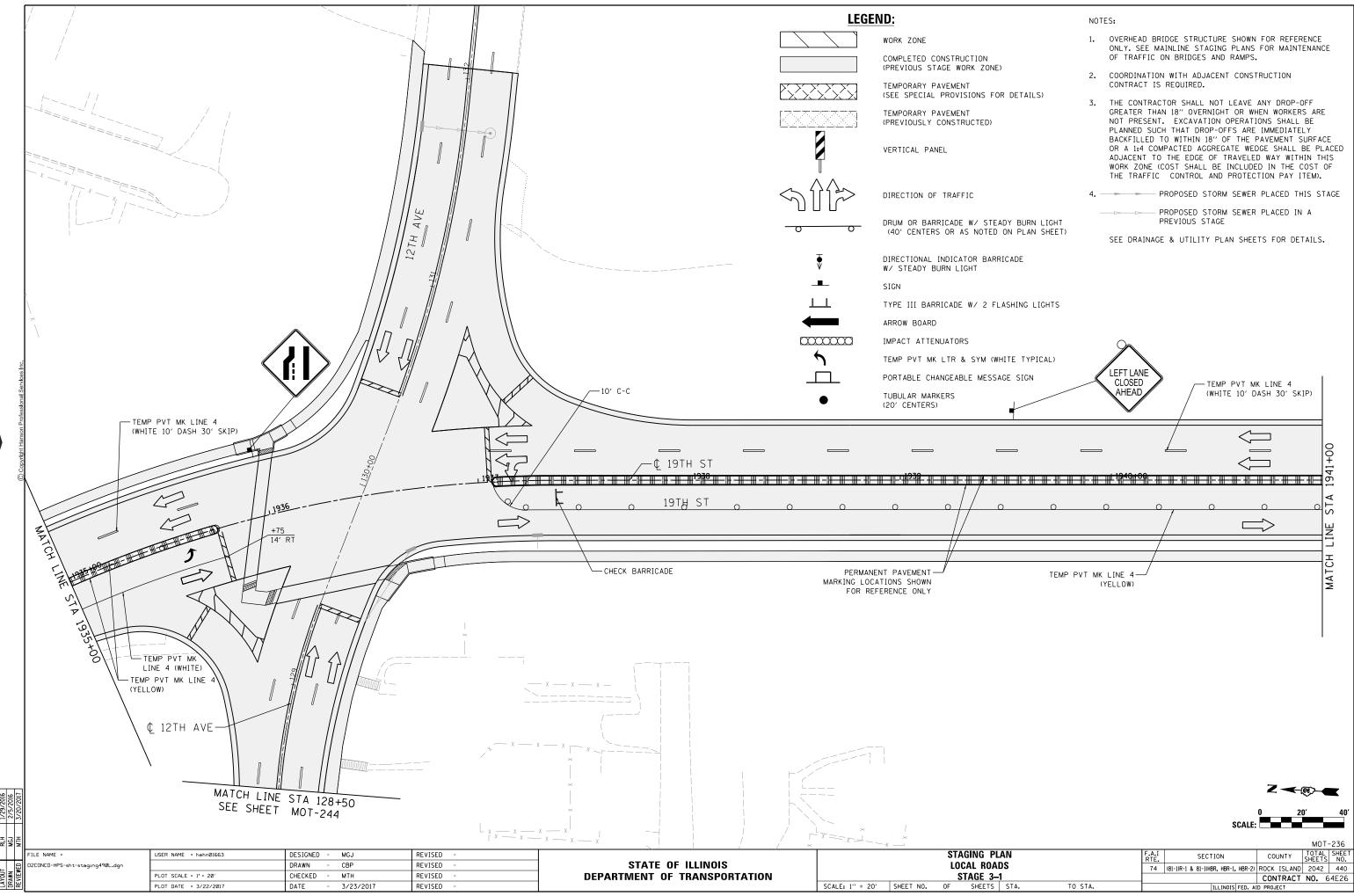
SRIP	SIGN REMAIN IN PLACE	
PS	PROPOSED SIGN	



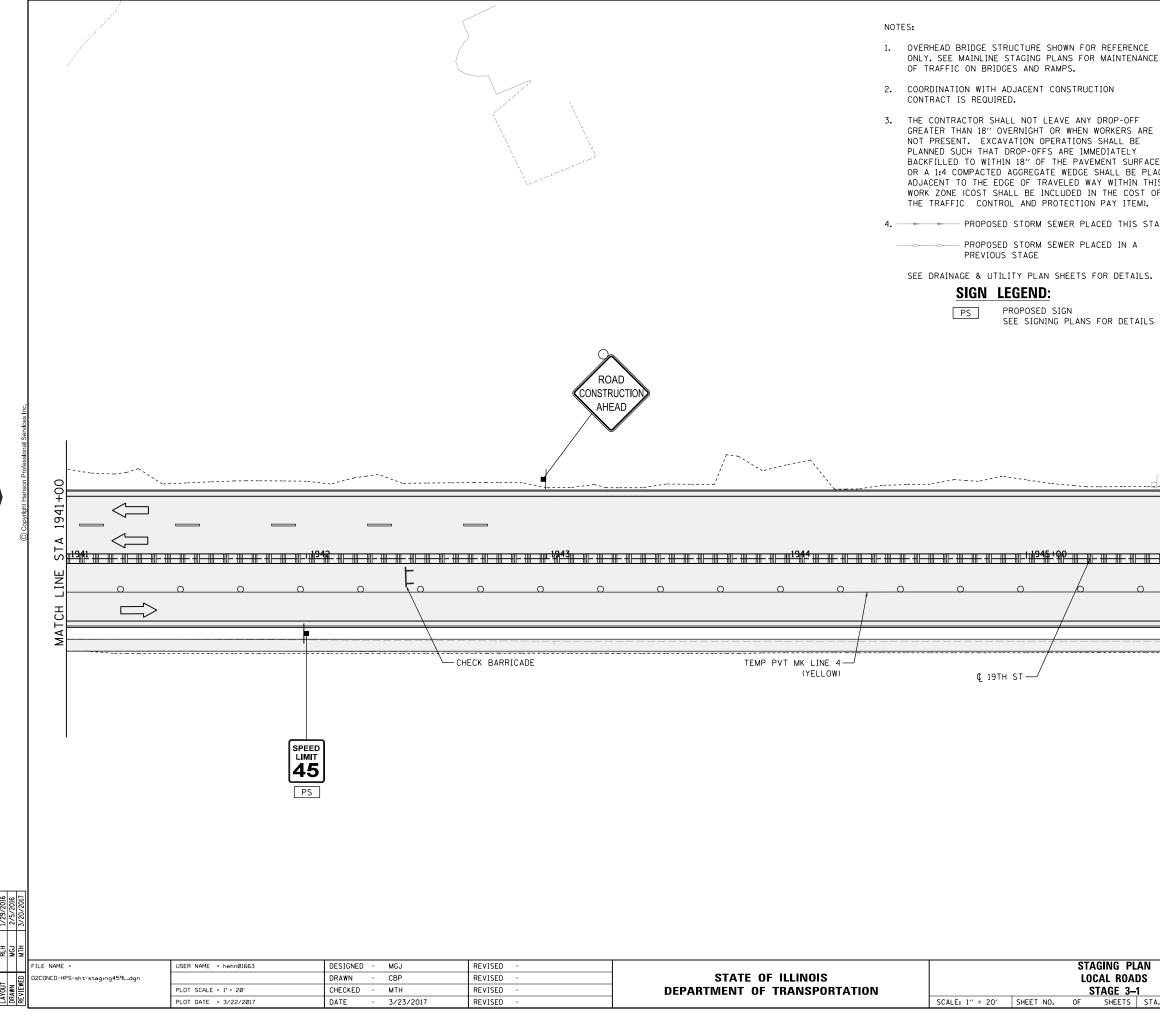
SCALE: 1" = 20'	SHEET NO.	OF



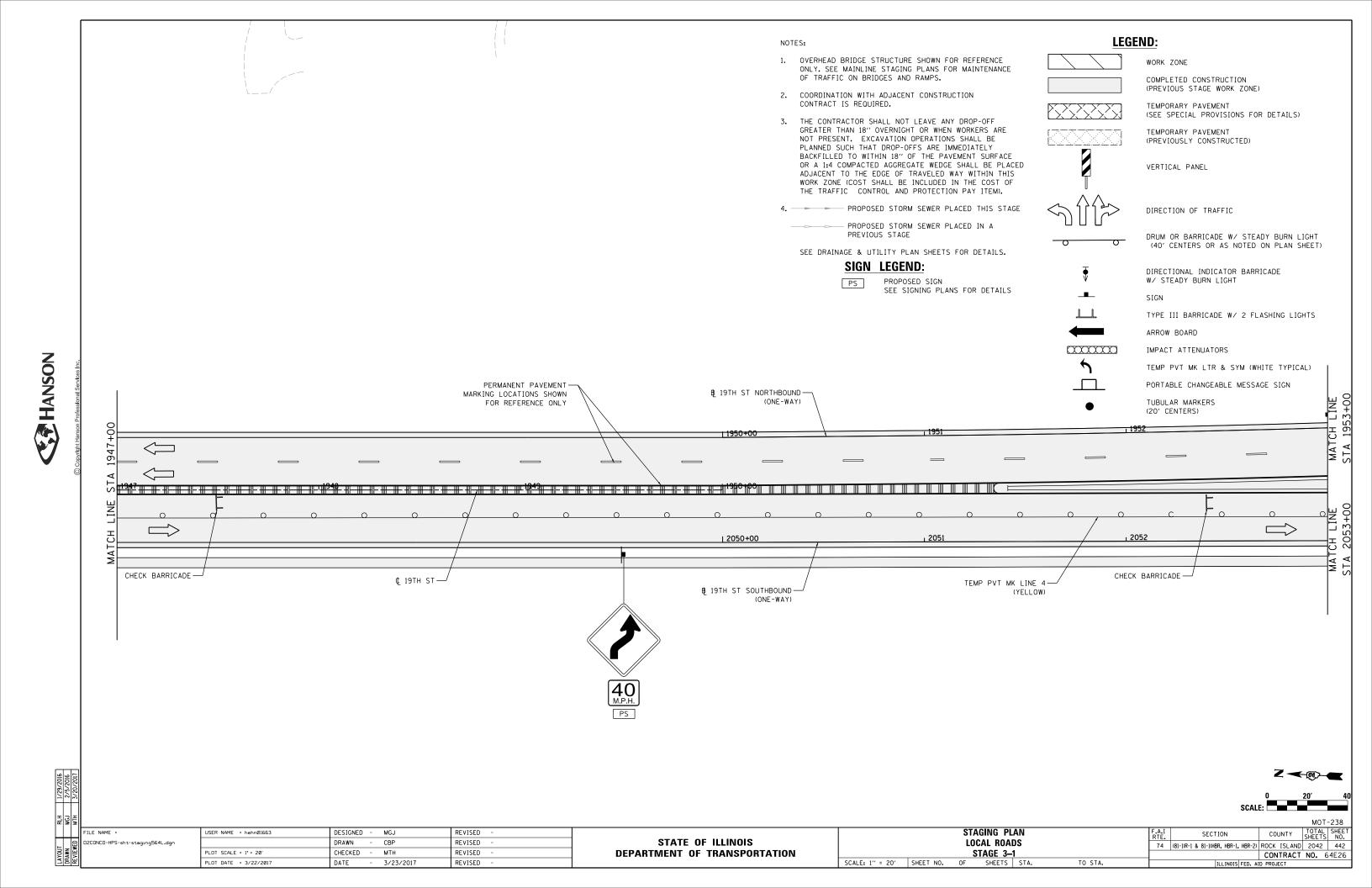


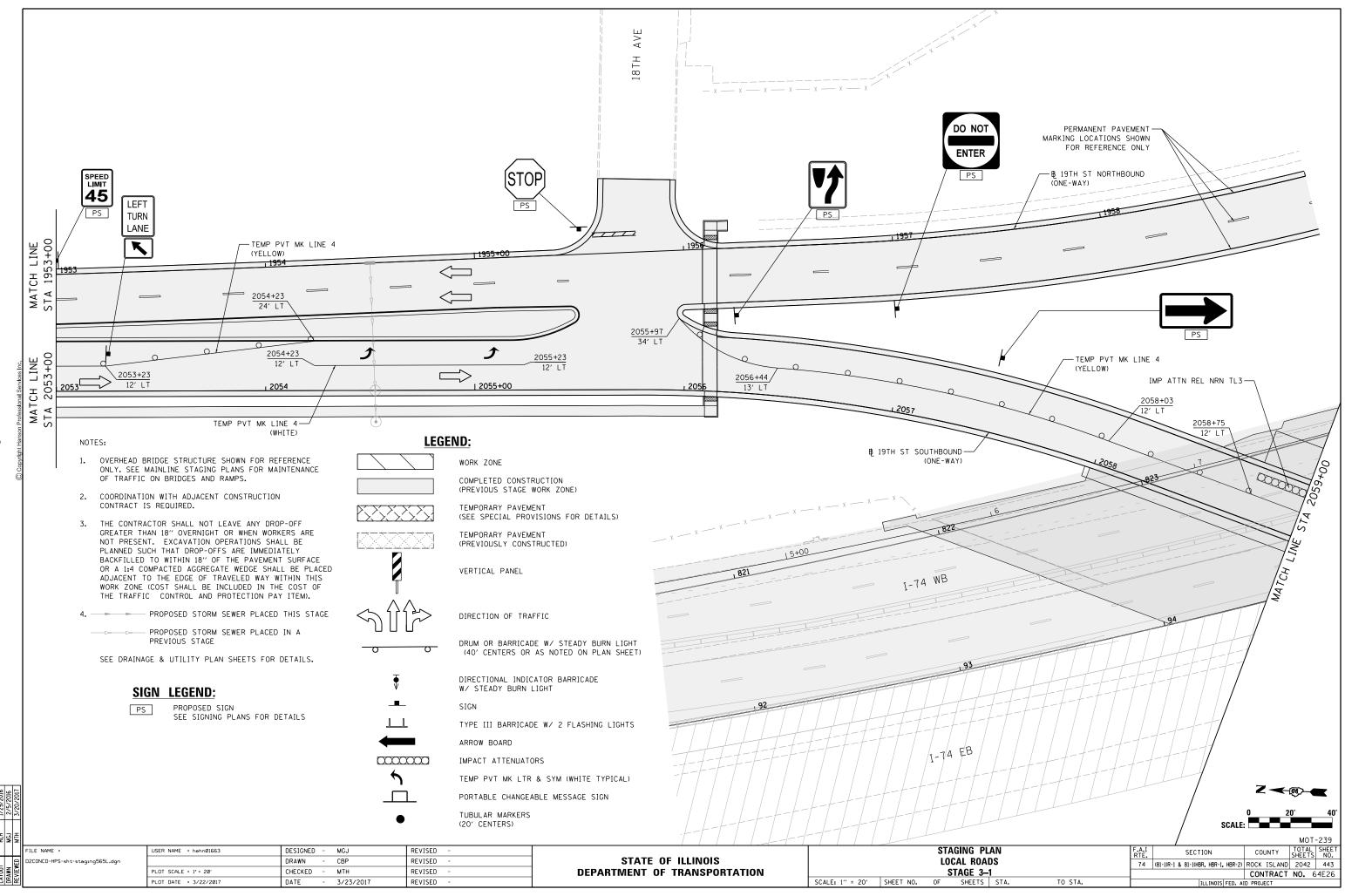


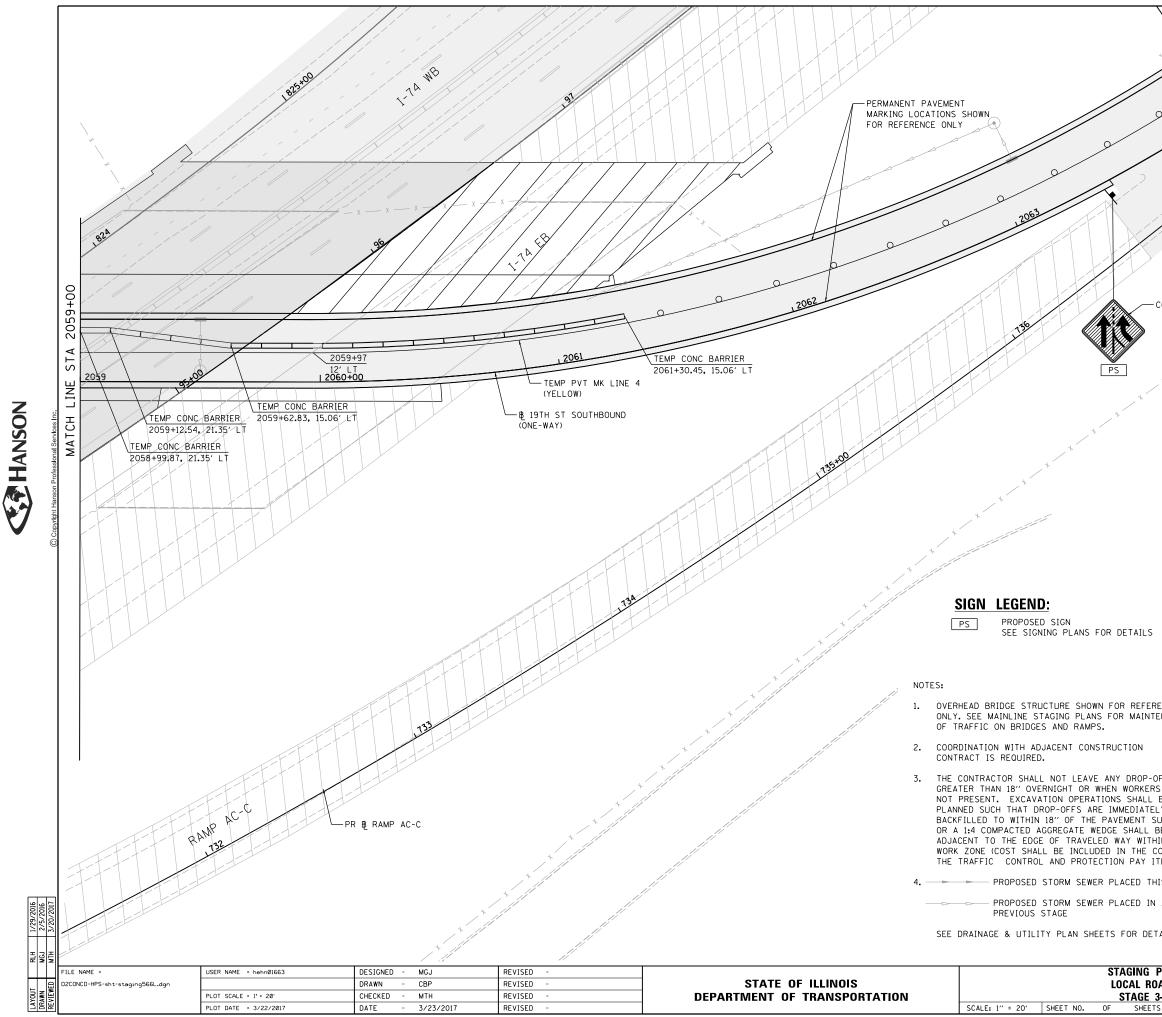
		CONTRACT
TO STA.	ILLINOIS FED. AI	D PROJECT



	LE	<u>GEND:</u>
RENCE ENANCE		WORK ZONE
ENANCE		COMPLETED CONSTRUCTION (PREVIOUS STAGE WORK ZONE)
		TEMPORARY PAVEMENT (SEE SPECIAL PROVISIONS FOR DETAILS)
DFF 'S ARE BE LY		TEMPORARY PAVEMENT (PREVIOUSLY CONSTRUCTED)
GURFACE BE PLACED HIN THIS COST OF TEM).		VERTICAL PANEL
HIS STAGE		DIRECTION OF TRAFFIC
TAILS.	-0 0	DRUM OR BARRICADE W/ STEADY BURN LIGHT (40' CENTERS OR AS NOTED ON PLAN SHEET)
	$\overline{\mathbf{v}}$	DIRECTIONAL INDICATOR BARRICADE W/ STEADY BURN LIGHT
ETAILS		SIGN
		TYPE III BARRICADE W/ 2 FLASHING LIGHTS
		ARROW BOARD
	6	IMPACT ATTENUATORS
		TEMP PVT MK LTR & SYM (WHITE TYPICAL) PORTABLE CHANGEABLE MESSAGE SIGN
		TUBULAR MARKERS
I	•	(20' CENTERS)
		O
		₩ ₩ ₩ ₩ ₩ ₩ ₩ ₩ ₩ ₩ ₩ ₩ ₩ ₩
	₩ ₩ ₩ ₩ ₩ ₩	
0	0 0	
		MATCH
		¥
		0 20' 40'
		SCALE: MOT-237
PLAN ADS		F.A.I RTE. SECTION COUNTY TOTAL SHEET NO.
<u>3–1 </u>	TO 511	74 (81-1)R-1 & 81-1(HBR, HBR-1, HBR-2) ROCK ISLAND 2042 441 CONTRACT NO. 64E26
S STA.	TO STA.	ILLINOIS FED. AID PROJECT

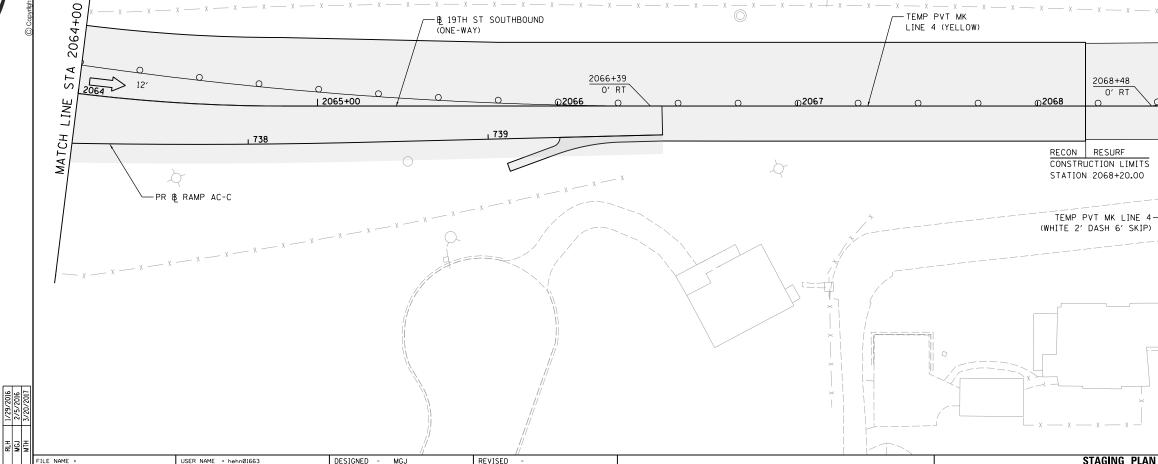






PLAN DADS 3–1 ^{TS STA.}	TO STA.	F.A.I RTE. SECTION COUNTY TOTAL SHEETS SHEET NO. 74 181-1)R-1 8.81-1(HBR, HBR-1, HBR-2) ROCK ISLAND 2042 444 CONTRACT NO. 64E26 ILLINOIS FED. AID PROJECT
I A TAILS.		0 20' 40' SCALE: MOT-240
BE PLACED HIN THIS COST OF TEM). HIS STAGE		
S ARE BE LY SURFACE	•	PORTABLE CHANGEABLE MESSAGE SIGN TUBULAR MARKERS (20' CENTERS)
DFF	^	TEMP PVT MK LTR & SYM (WHITE TYPICAL)
RENCE ENANCE		TYPE III BARRICADE W/ 2 FLASHING LIGHTS ARROW BOARD IMPACT ATTENUATORS
	▼ _ ■	W∕ STEADY BURN LIGHT SIGN
	-0 0-	(40' CENTERS OR AS NOTED ON PLAN SHEET) DIRECTIONAL INDICATOR BARRICADE
		DIRECTION OF TRAFFIC DRUM OR BARRICADE W/ STEADY BURN LIGHT
		VERTICAL PANEL
		TEMPORARY PAVEMENT (PREVIOUSLY CONSTRUCTED)
		TEMPORARY PAVEMENT (SEE SPECIAL PROVISIONS FOR DETAILS)
		COMPLETED CONSTRUCTION (PREVIOUS STAGE WORK ZONE)
*		END: work zone
+	× *	
COVER	* * *	
j 13	L Pro	
~	LINE STA 2064-000	
i Cr		
14		

RLH 1/29/20 MGJ 2/5/201 MTH 3/20/20				 			x x	× x	t
	FILE NAME =	USER NAME = hehnØ1663	DESIGNED - MGJ	REVISED -			ST	AGING PL	AN.
_ 0	D2CONCD-HPS-sht-staging570L.dgn		DRAWN - CBP	REVISED -	STATE OF ILLINOIS		L	DCAL ROAD	DS
VOU		PLOT SCALE = 1" = 20'	CHECKED - MTH	REVISED -	DEPARTMENT OF TRANSPORTATION			STAGE 3-1	1
REAL		PLOT DATE = 3/22/2017	DATE - 3/23/2017	REVISED -		SCALE: 1" = 20'	SHEET NO. OF	SHEETS	S
		•	•						



4. ----- PROPOSED STORM SEWER PLACED THIS STAGE

- PROPOSED STORM SEWER PLACED IN A PREVIOUS STAGE

SEE DRAINAGE & UTILITY PLAN SHEETS FOR DETAILS.

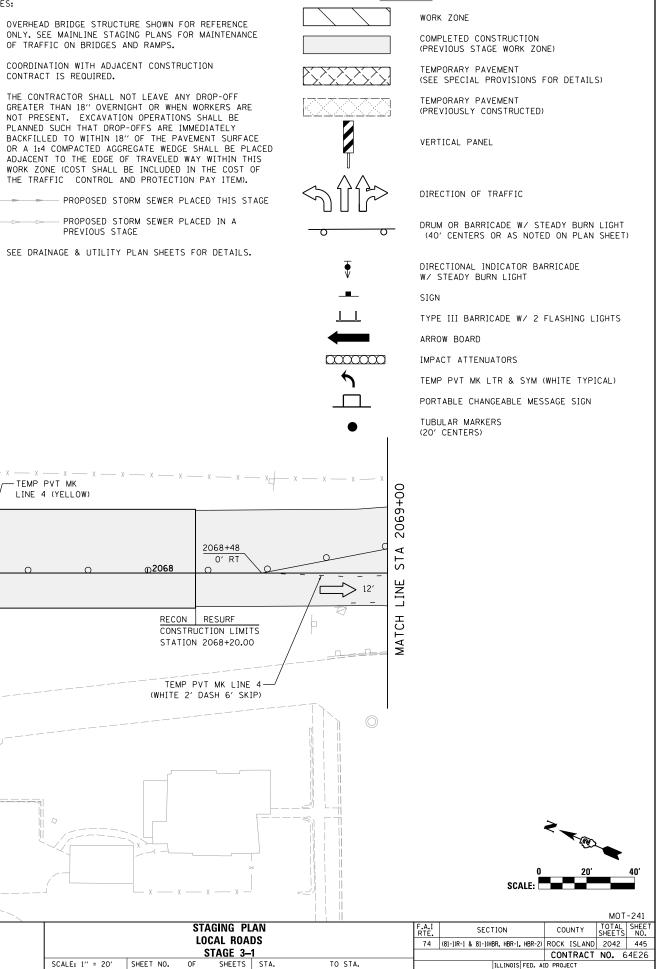
- NOTES:
- 1. OVERHEAD BRIDGE STRUCTURE SHOWN FOR REFERENCE ONLY. SEE MAINLINE STAGING PLANS FOR MAINTENANCE
- OF TRAFFIC ON BRIDGES AND RAMPS.

3. THE CONTRACTOR SHALL NOT LEAVE ANY DROP-OFF

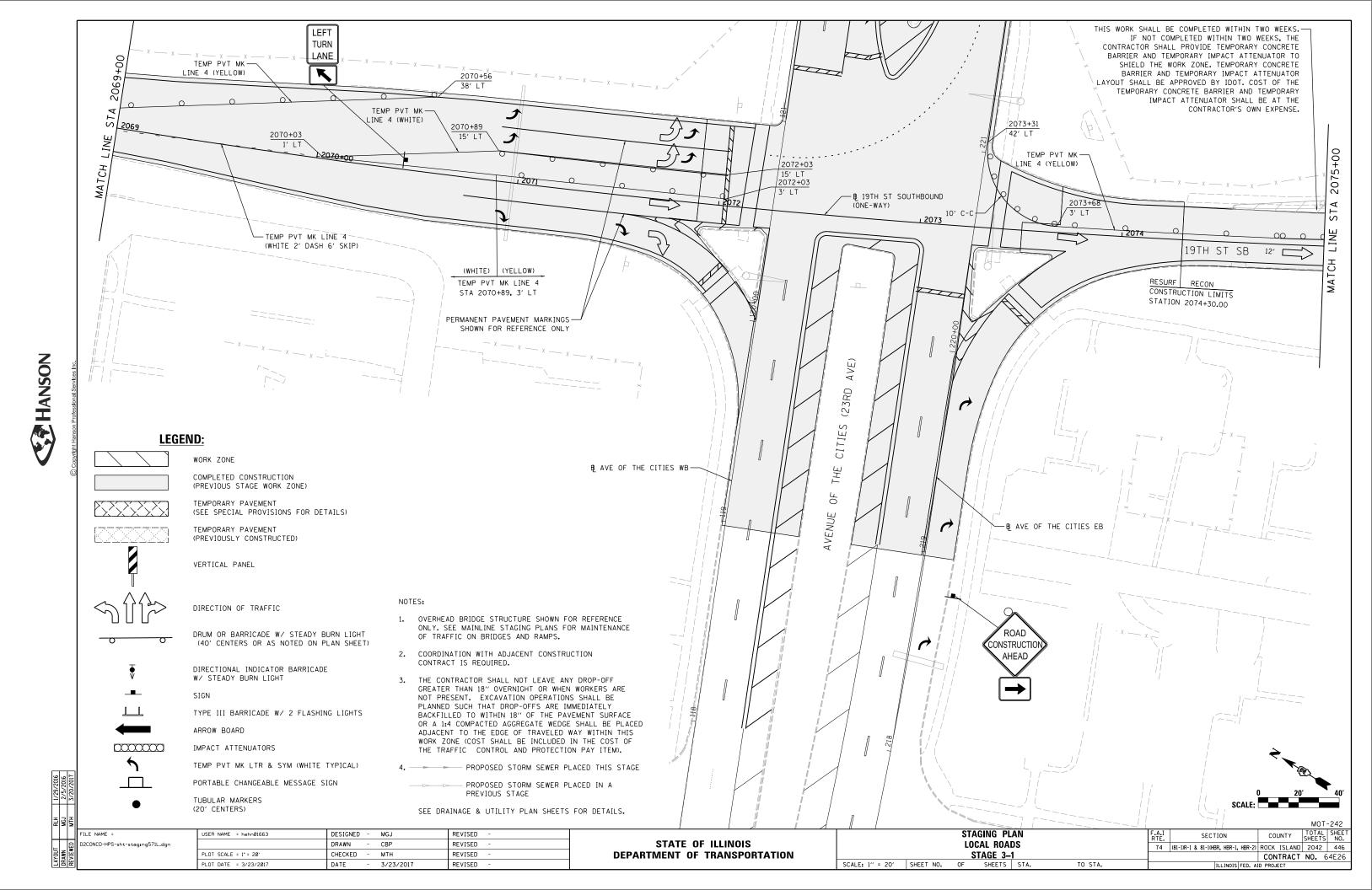
PLANNED SUCH THAT DROP-OFFS ARE IMMEDIATELY

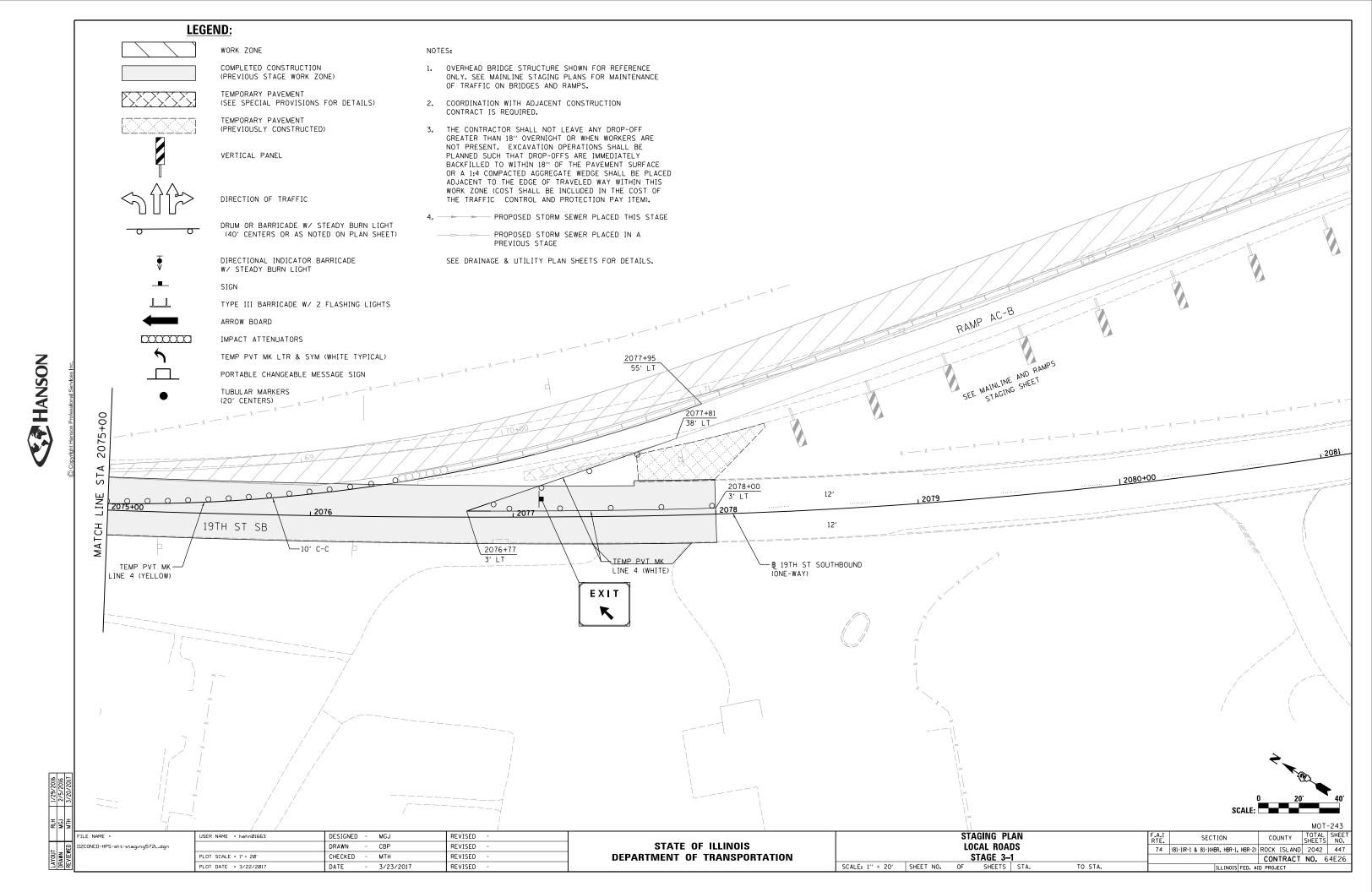
2. COORDINATION WITH ADJACENT CONSTRUCTION

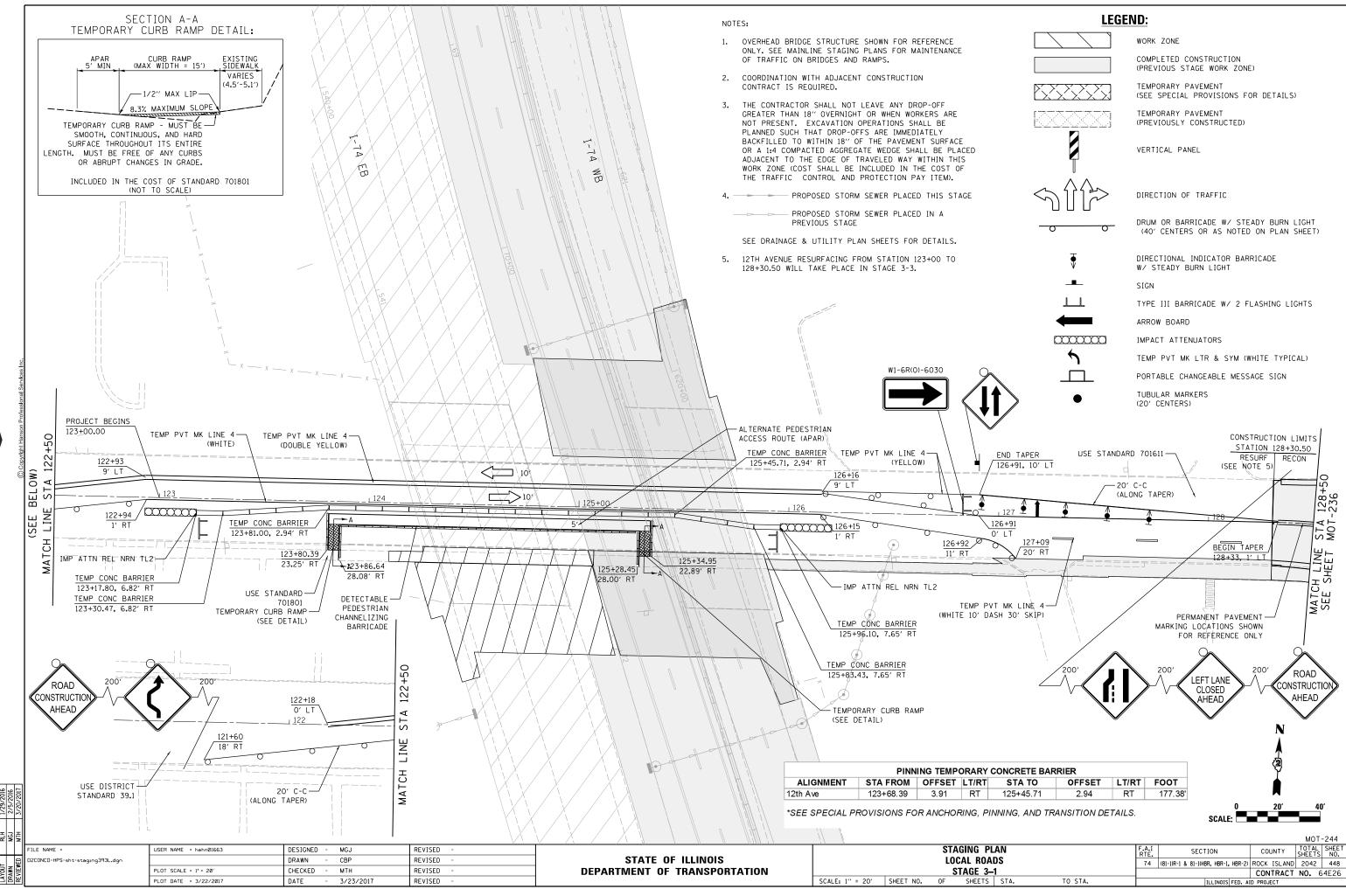
CONTRACT IS REQUIRED.

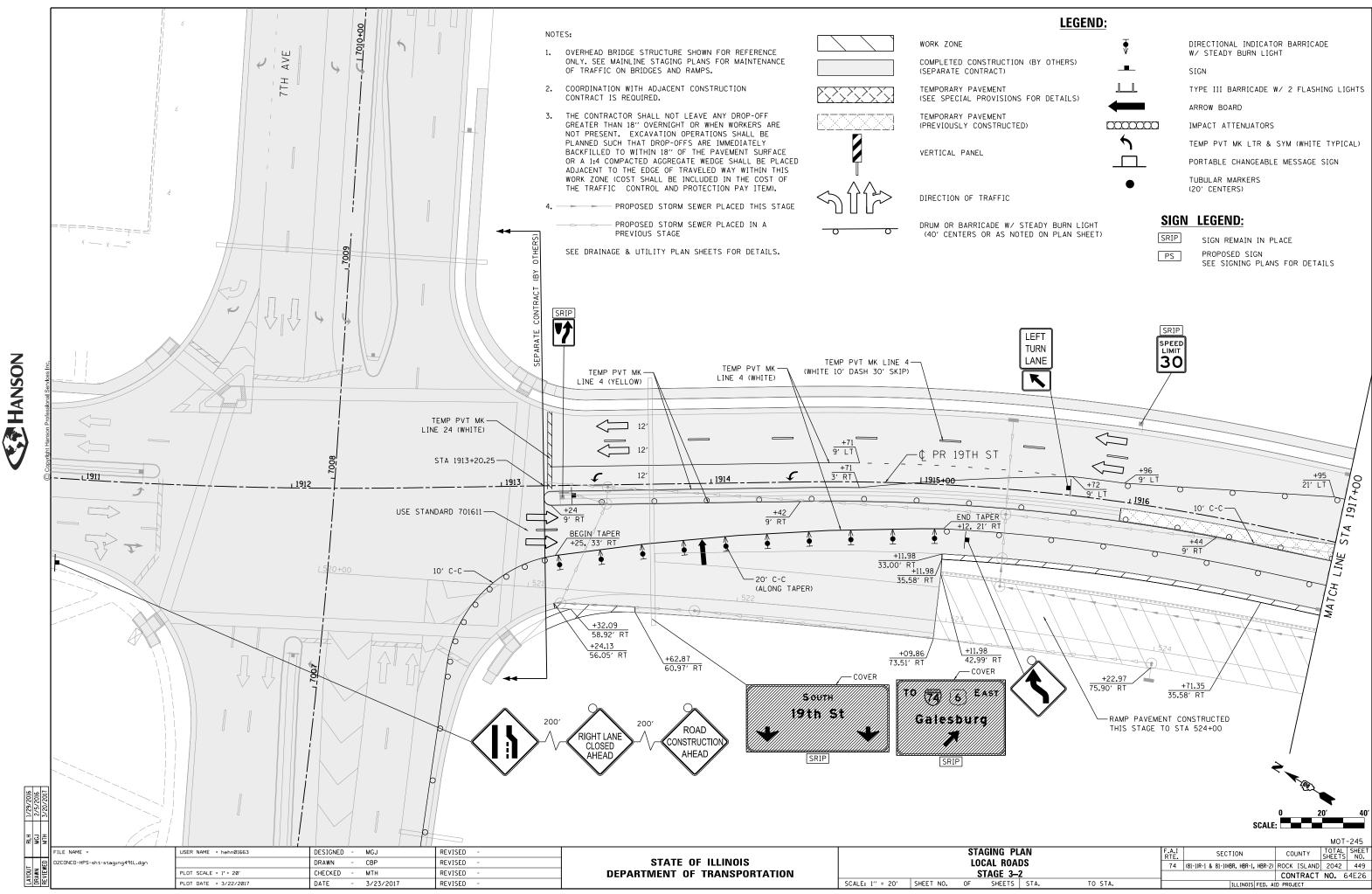


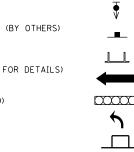
LEGEND:



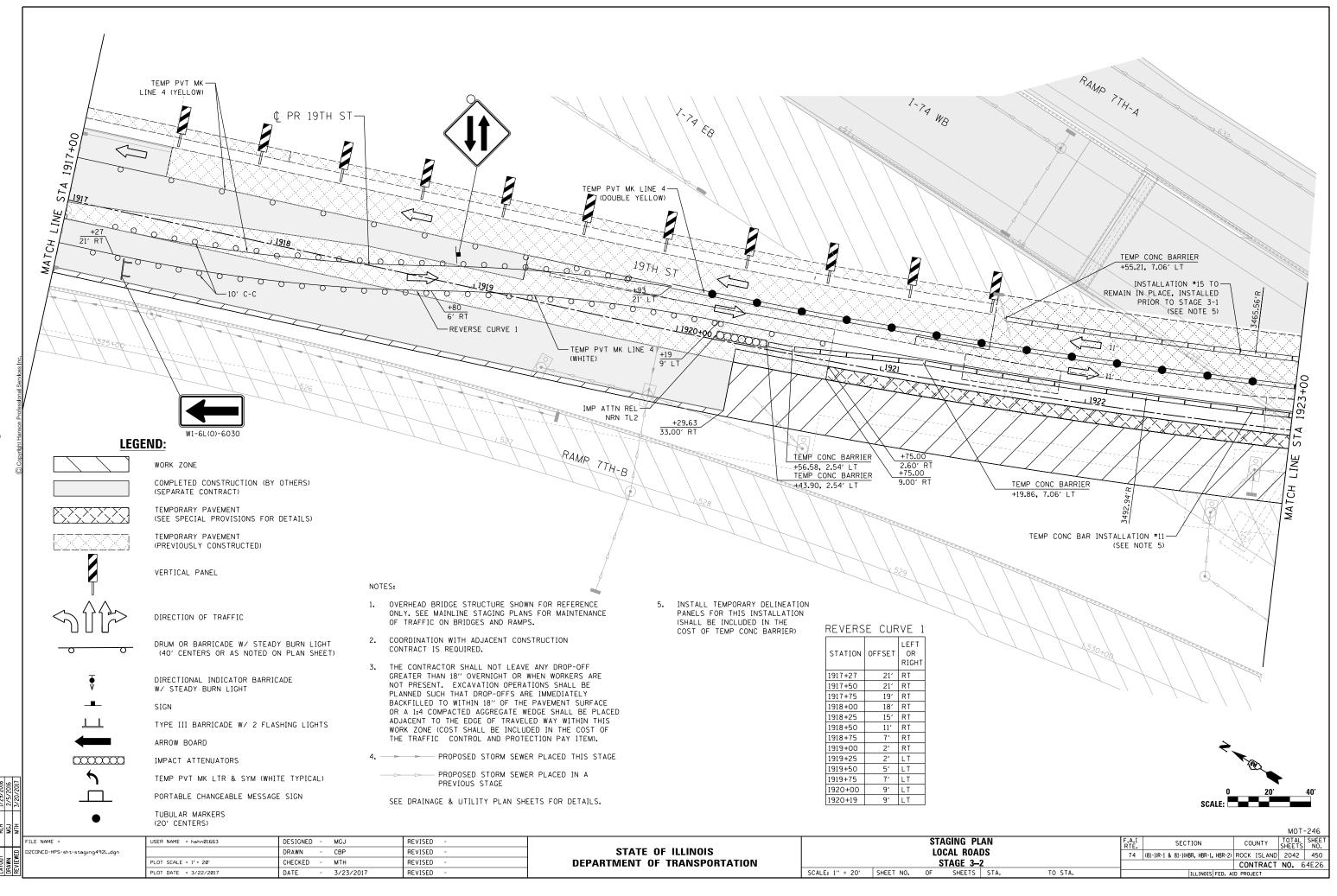


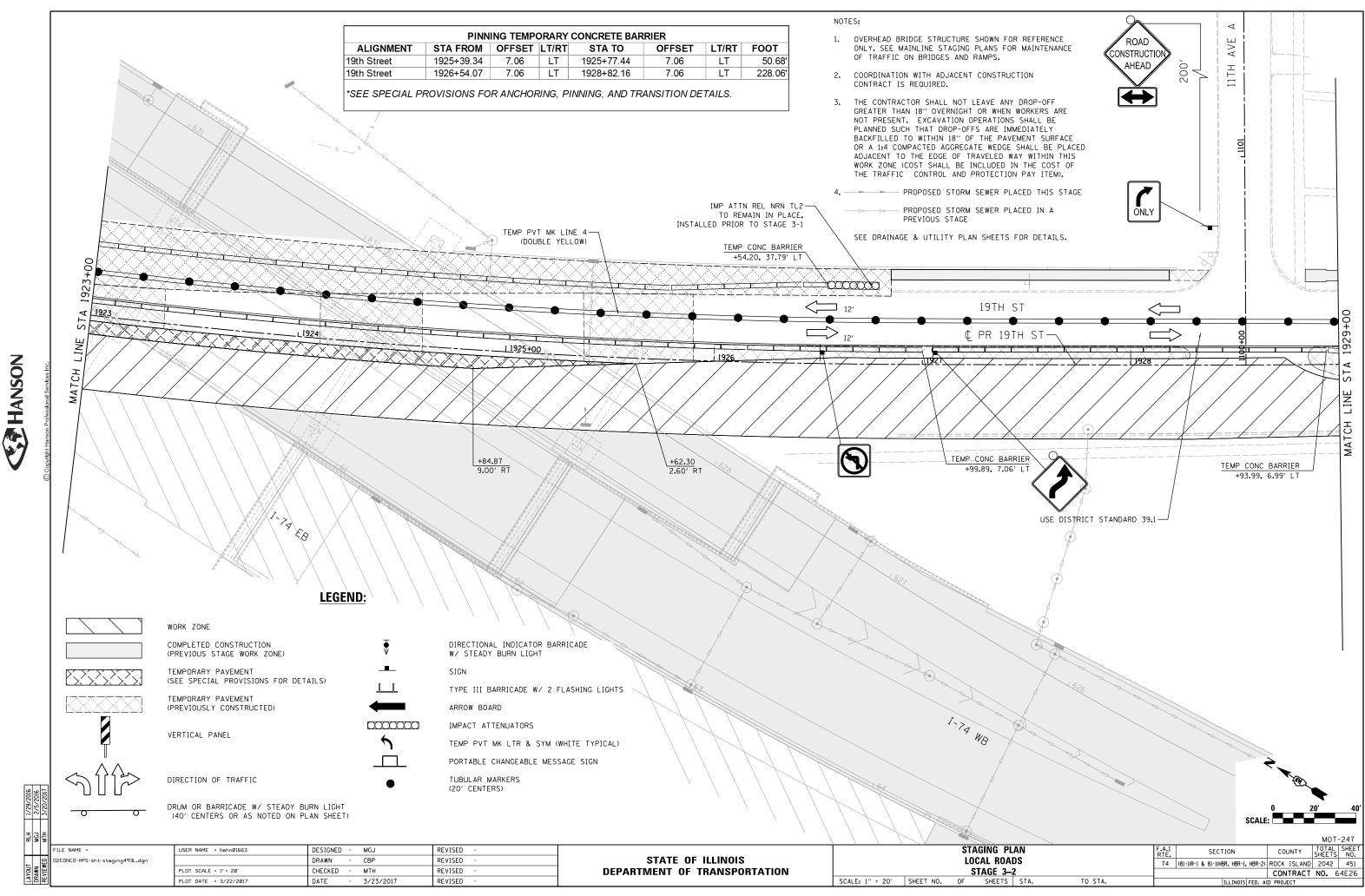


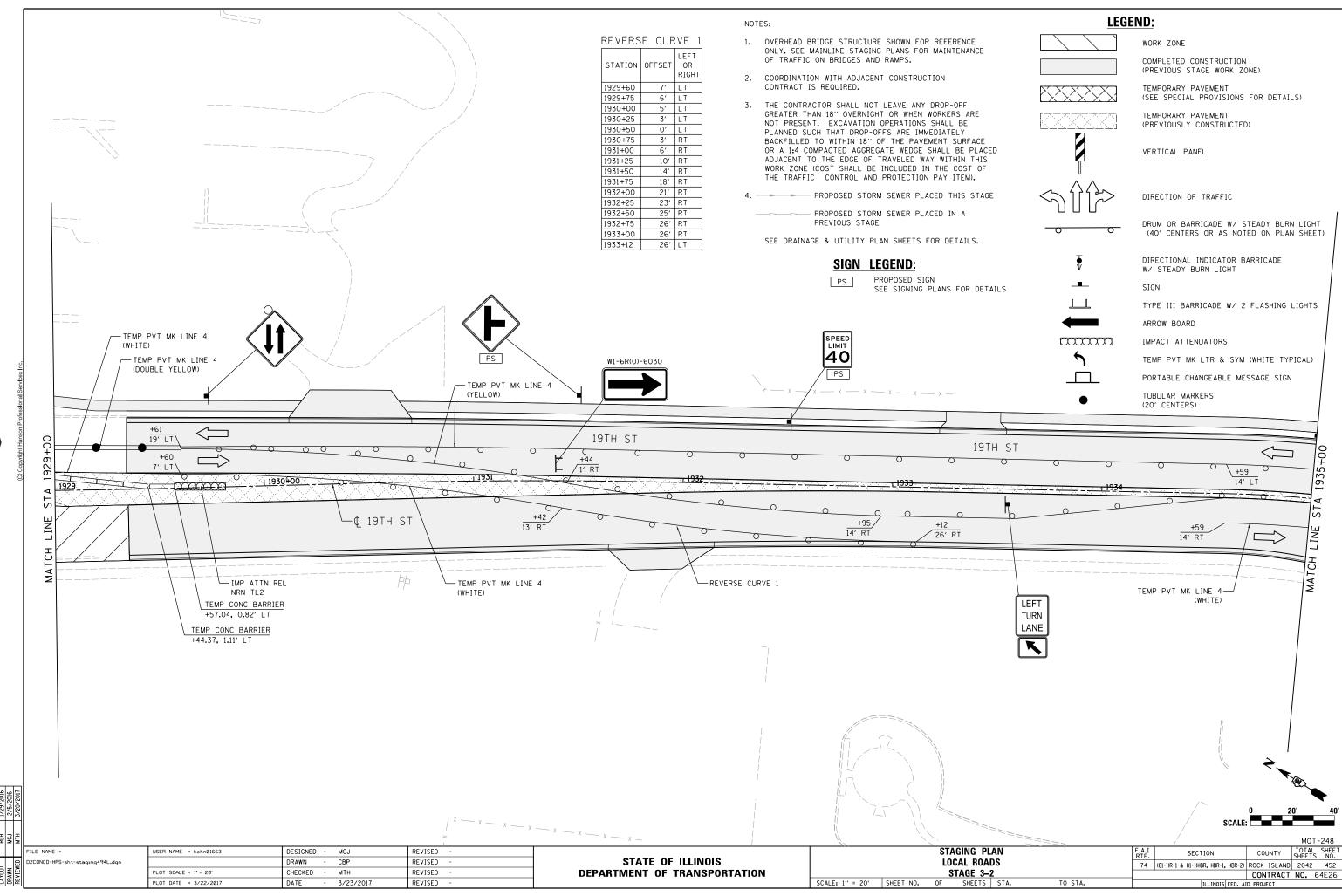


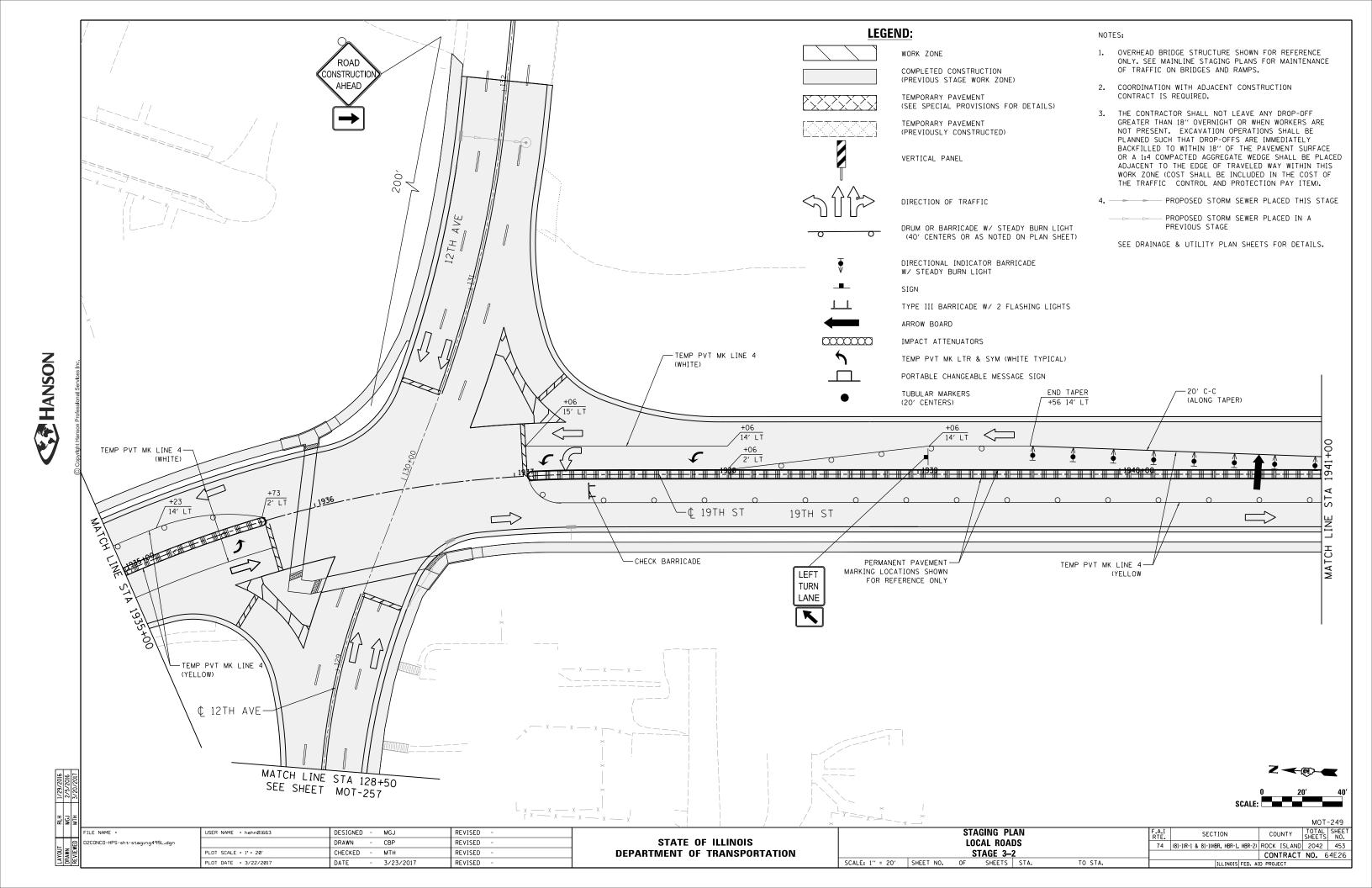


SRIP	SIGN REMAIN IN PLACE
PS	PROPOSED SIGN



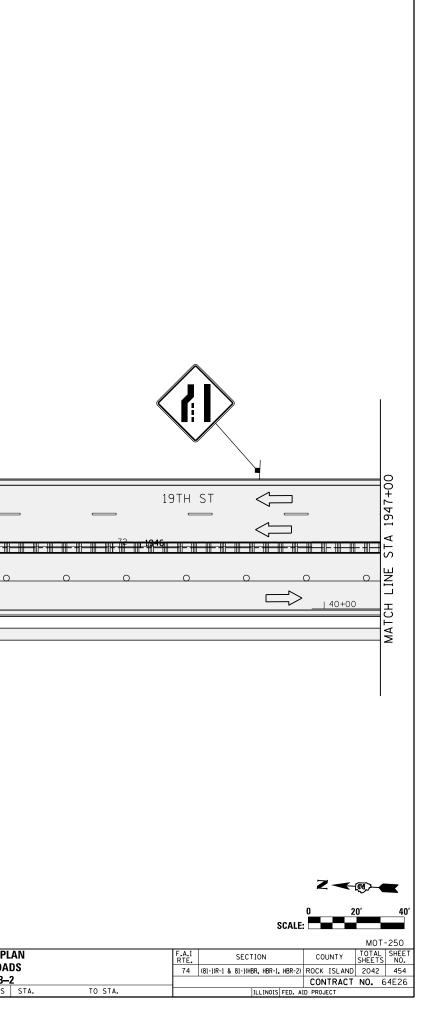


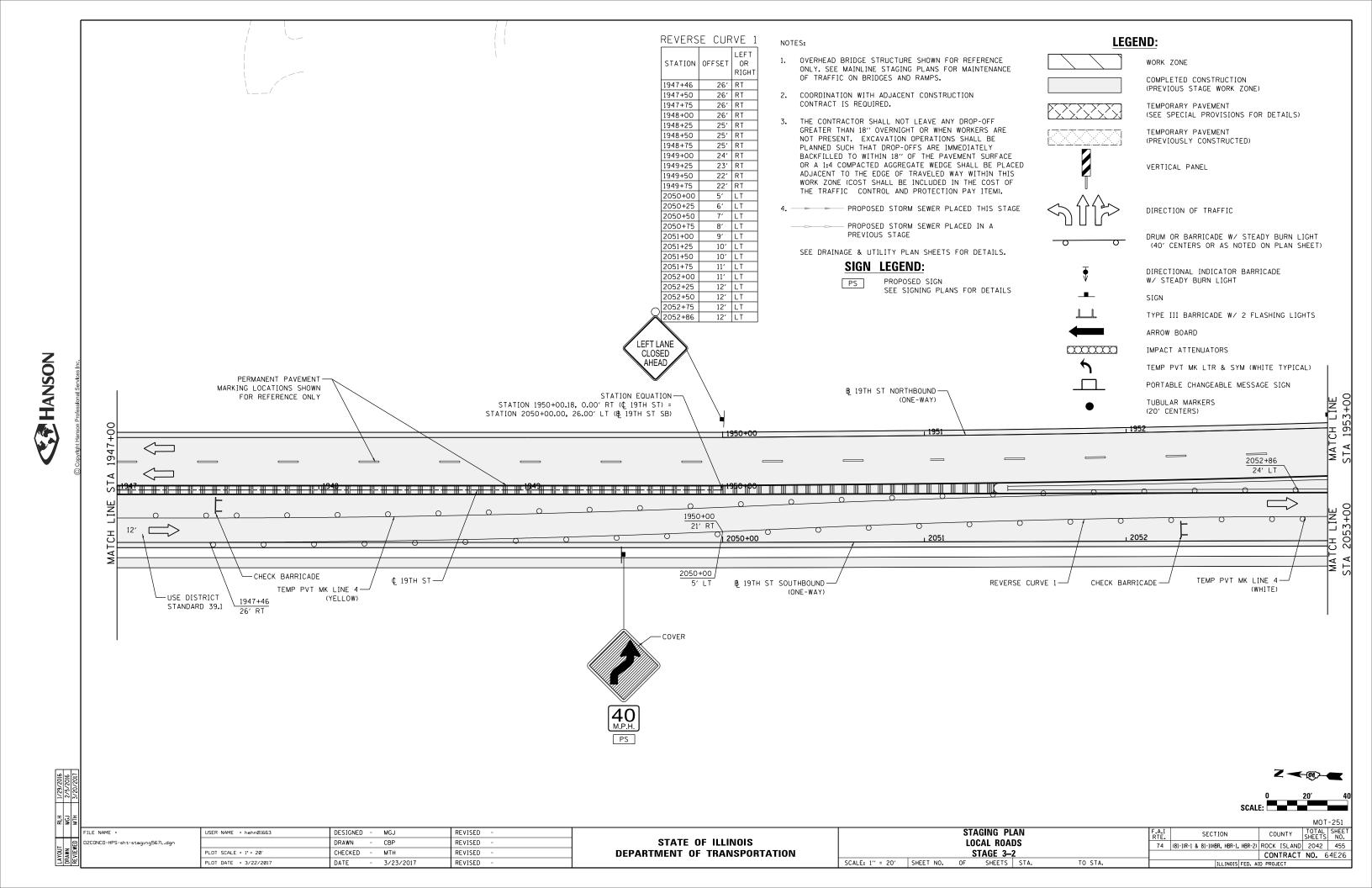


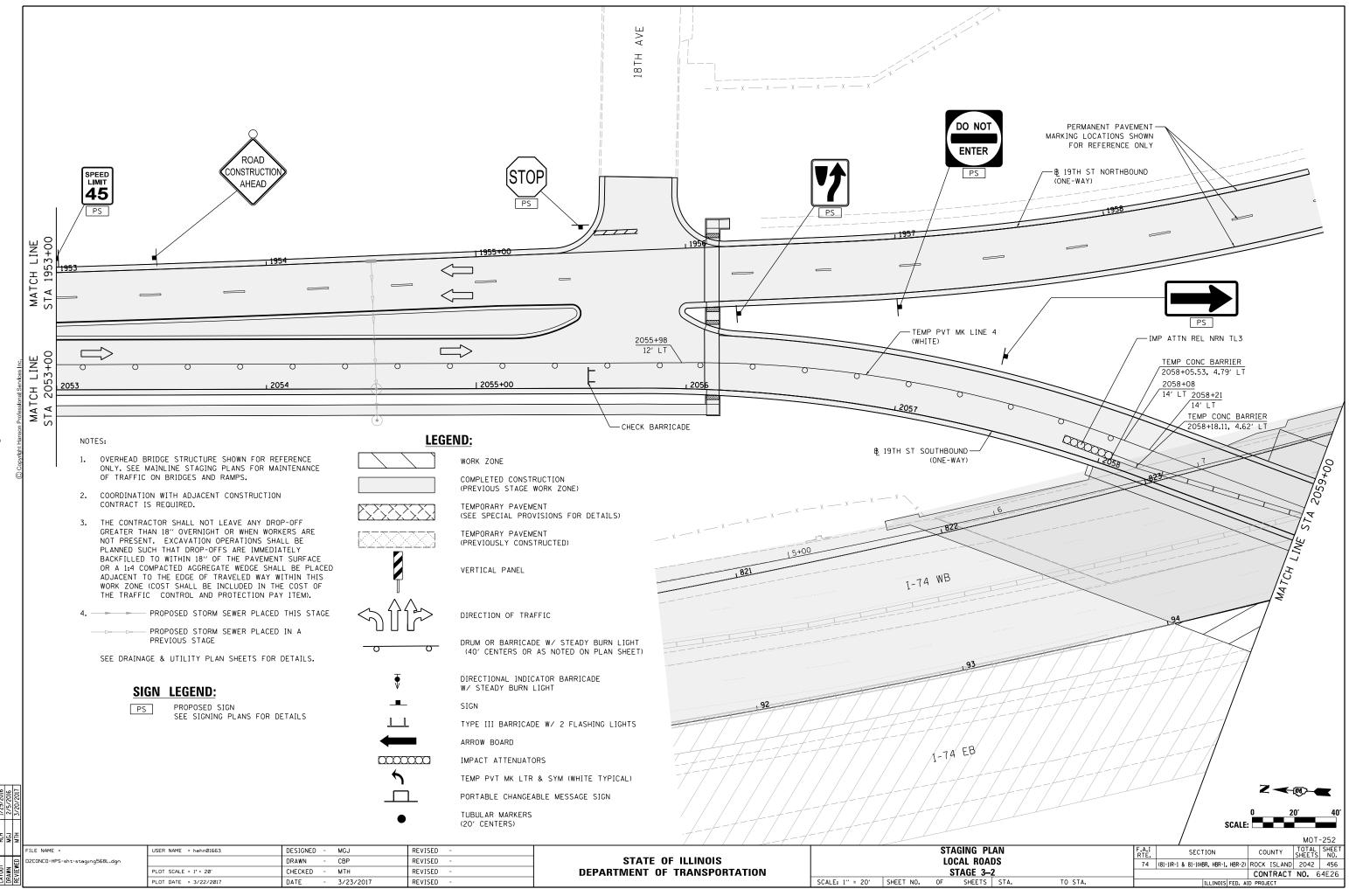


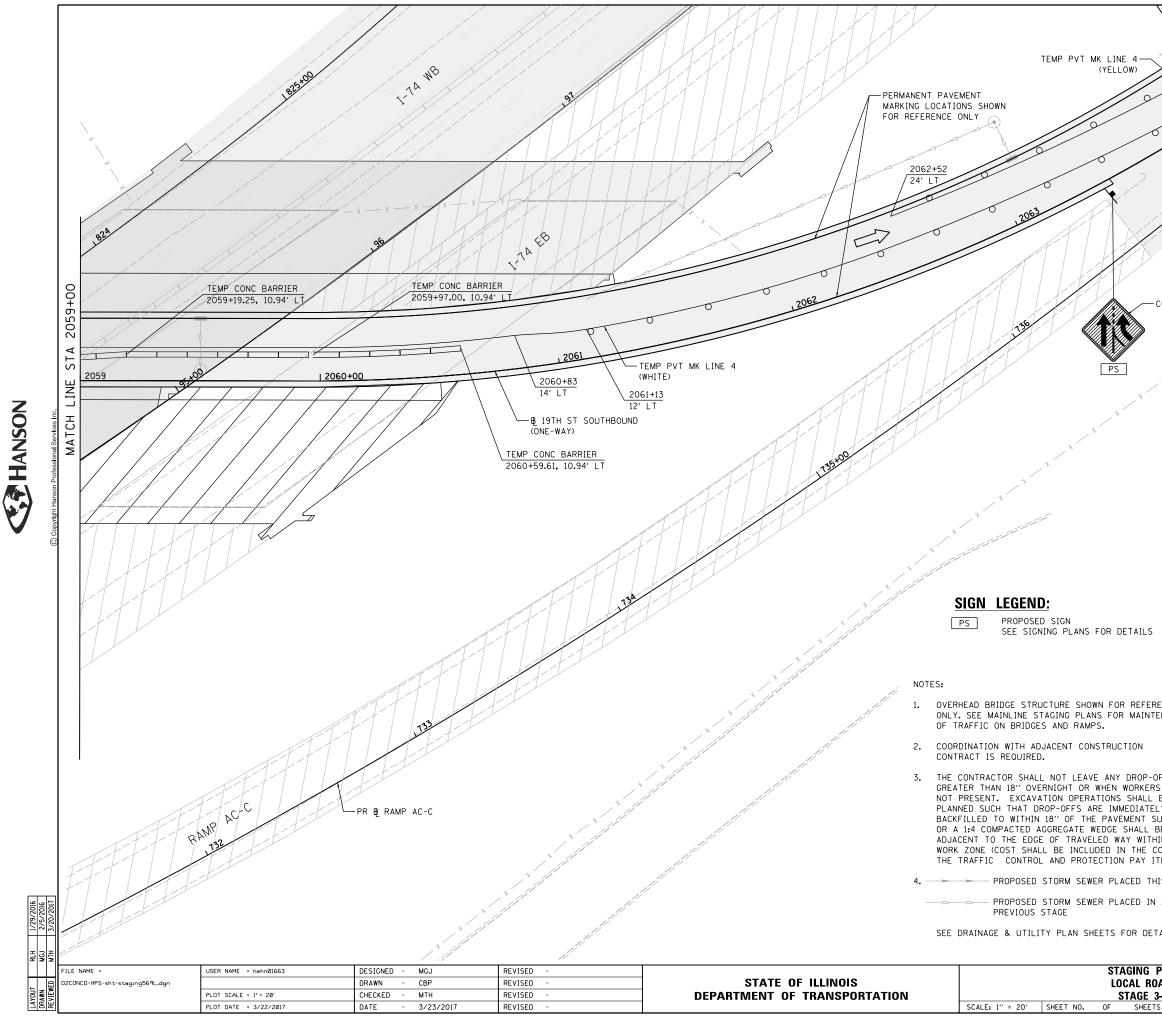
		WORK ZONE	NOTES: 1. OVERHEAD BRIDGE STRUCTURE SHOWN F ONLY. SEE MAINLINE STAGING PLANS F		
		COMPLETED CONSTRUCTION (PREVIOUS STAGE WORK ZONE) TEMPORARY PAVEMENT (SEE SPECIAL PROVISIONS FOR DETAILS) TEMPORARY PAVEMENT (PREVIOUSLY CONSTRUCTED) VERTICAL PANEL DIRECTION OF TRAFFIC DRUM OR BARRICADE W/ STEADY BURN LIGH (40' CENTERS OR AS NOTED ON PLAN SHEE DIRECTIONAL INDICATOR BARRICADE W/ STEADY BURN LIGHT SIGN TYPE III BARRICADE W/ 2 FLASHING LIGHTS ARROW BOARD IMPACT ATTENUATORS TEMP PVT MK LTR & SYM (WHITE TYPICAL) PORTABLE CHANGEABLE MESSAGE SIGN TUBULAR MARKERS (20' CENTERS)	ONLY. SEE MAINLINE STAGING PLANS F OF TRAFFIC ON BRIDGES AND RAMPS. 2. COORDINATION WITH ADJACENT CONSTR CONTRACT IS REQUIRED. 3. THE CONTRACTOR SHALL NOT LEAVE AN GREATER THAN 18" OVERNIGHT OR WHE NOT PRESENT. EXCAVATION OPERATION PLANNED SUCH THAT DROP-OFFS ARE I BACKFILLED TO WITHIN 18" OF THE PA OR A 1:4 COMPACTED AGGREGATE WEDG ADJACENT TO THE EDGE OF TRAVELED WORK ZONE (COST SHALL BE INCLUDED THE TRAFFIC CONTROL AND PROTECTI 4. PROPOSED STORM SEWER F PROPOSED STORM SEWER F PREVIOUS STAGE SIGN LEGEND: S BEGIN TAPER +76 2' LT	OR MAINTENANCE JCTION IY DROP-OFF N WORKERS ARE IS SHALL BE MMEDIATELY VEMENT SURFACE E SHALL BE PLACED WAY WITHIN THIS IN THE COST OF ON PAY ITEM. LACED THIS STAGE LACED IN A 5 FOR DETAILS. FOR DETAILS 	ΩWN
				, 	
Here USER NAME = hehn@1663 DESIGNED - MGJ REVISED -		45	CHECK BARRICADE		€ 19TH ST
DI SCALE = 1° = 28' CHECKED - MTH REVISED - DEPARTMENT OF TRANSPORTATION	HIN FILE NAME =	DRAWN	- MGJ REVISED -		STAGING PLA Local Road Stage 3–2

SCALE: 1" = 20' SHEET NO. OF SHEETS STA.



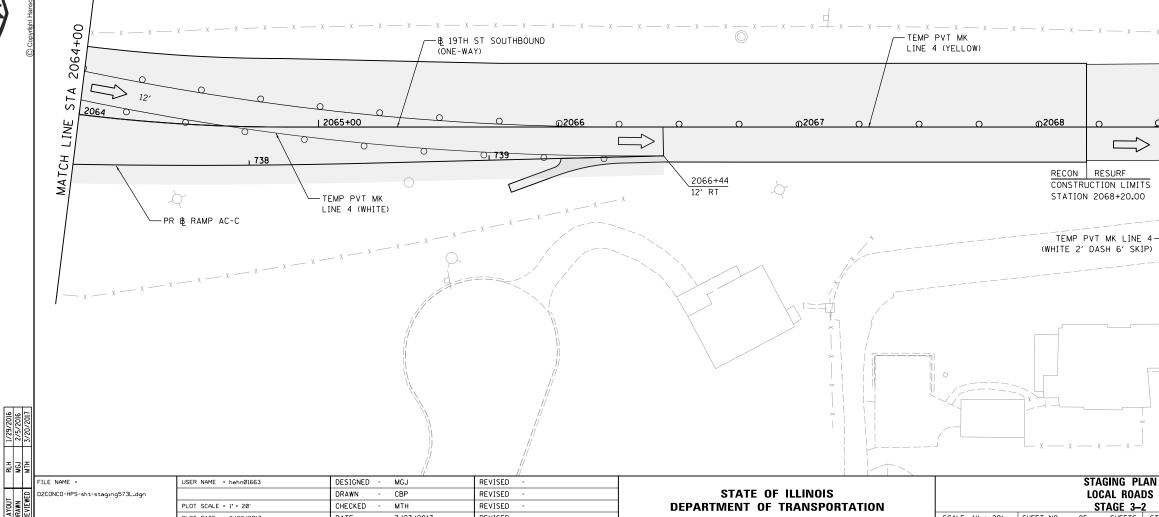






\times \wedge		
	111/1 ST 2 2060 4000	
6	Xr.	
//		
) /	12	
	A CF	
17	1×0	
	$\langle \rangle$	
	\backslash	
	\backslash	
	<u>\</u>	
		N
	T	
COVER	× *	
	/*	
,	×	
*		
× 1	LEC	END:
*		
		WORK ZONE
		COMPLETED CONSTRUCTION
		(PREVIOUS STAGE WORK ZONE)
	∇ Σ	TEMPORARY PAVEMENT
	$(\times \times $	(SEE SPECIAL PROVISIONS FOR DETAILS)
		TEMPORARY PAVEMENT
	<u>baaa</u> a	(PREVIOUSLY CONSTRUCTED)
		VERTICAL PANEL
	$ \Delta \Delta \mathbf{N} $	
	\sim	DIRECTION OF TRAFFIC
	<u> </u>	DRUM OR BARRICADE W/ STEADY BURN LIGHT (40' CENTERS OR AS NOTED ON PLAN SHEET)
	Ŧ	DIRECTIONAL INDICATOR BARRICADE
	V	W/ STEADY BURN LIGHT
		SIGN
	1 1	TYPE III BARRICADE ₩/ 2 FLASHING LIGHTS
RENCE		
LINANCE		ARROW BOARD
		IMPACT ATTENUATORS
	5	TEMP PVT MK LTR & SYM (WHITE TYPICAL)
OFF		PORTABLE CHANGEABLE MESSAGE SIGN
S ARE BE		
LY	•	TUBULAR MARKERS (20' CENTERS)
SURFACE BE PLACED		
IN THIS		
COST OF TEM).		
HIS STAGE		2 - @
А		2-
		040'
TAILS.		SCALE:
		MOT-253
PLAN		F.A.I SECTION COUNTY TOTAL SHEET RTE. SECTION COUNTY SHEETS NO.
DADS	-	74 (81-1)R-1 & 81-1(HBR, HBR-1, HBR-2) ROCK ISLAND 2042 457
32 's sta.	TO STA.	ILLINOIS FED. AID PROJECT
	I	· · ·

RLH 1/29/2 MGJ 2/5/2 MTH 3/20/2	1						x x		A
	FILE NAME =	USER NAME = hehnØ1663	DESIGNED - MGJ	REVISED -				STAG	ING PLAN
_ 9	D2CONCD-HPS-sht-staging573L.dgn		DRAWN - CBP	REVISED -	STATE OF ILLINOIS			LOCA	AL ROADS
VIEW		PLOT SCALE = 1 = 20'	CHECKED - MTH	REVISED -	DEPARTMENT OF TRANSPORTATION			ST/	AGE 3–2
A IR R	D2CONCD-HPS-sht-staging573L.dgn	PLOT DATE = 3/22/2017	DATE - 3/23/2017	REVISED -		SCALE: 1" = 20'	SHEET NO.	OF	SHEETS S



4. ----- PROPOSED STORM SEWER PLACED THIS STAGE

- PROPOSED STORM SEWER PLACED IN A PREVIOUS STAGE

SEE DRAINAGE & UTILITY PLAN SHEETS FOR DETAILS.

OF TRAFFIC ON BRIDGES AND RAMPS. 2. COORDINATION WITH ADJACENT CONSTRUCTION CONTRACT IS REQUIRED.

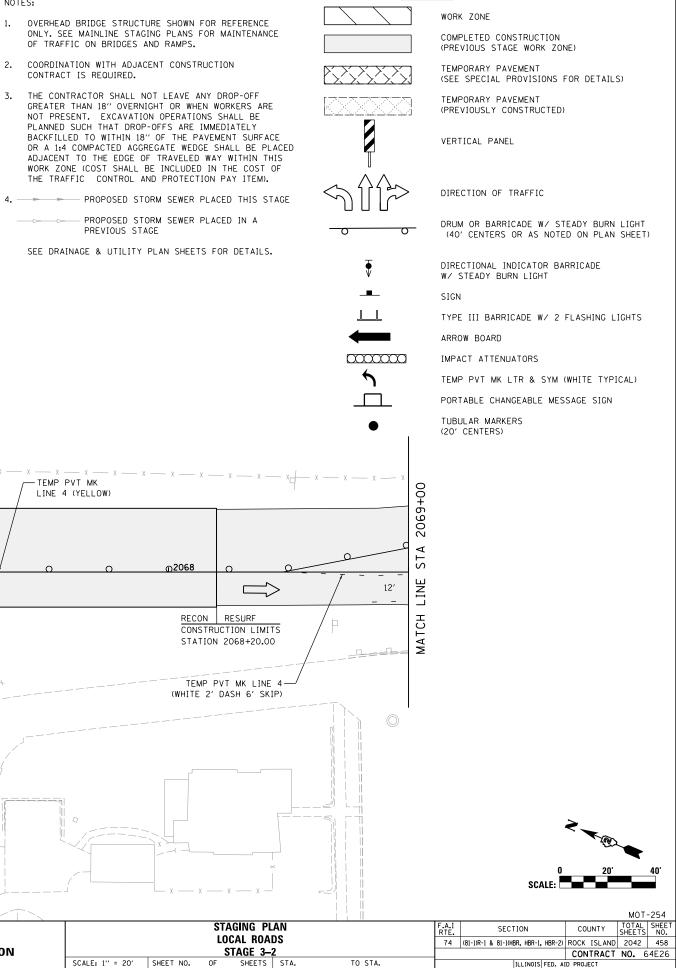
3. THE CONTRACTOR SHALL NOT LEAVE ANY DROP-OFF

NOT PRESENT. EXCAVATION OPERATIONS SHALL BE

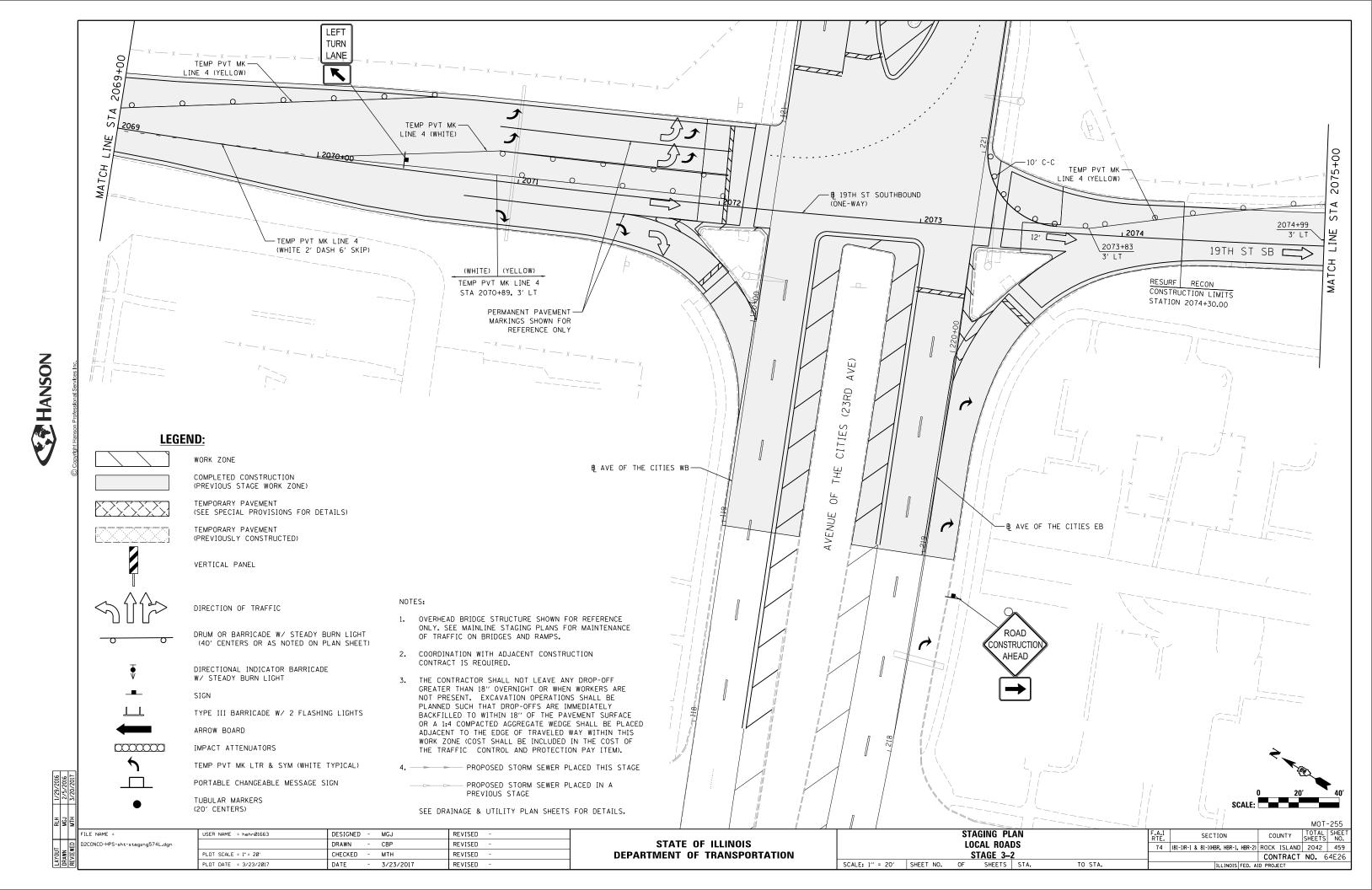
PLANNED SUCH THAT DROP-OFFS ARE IMMEDIATELY

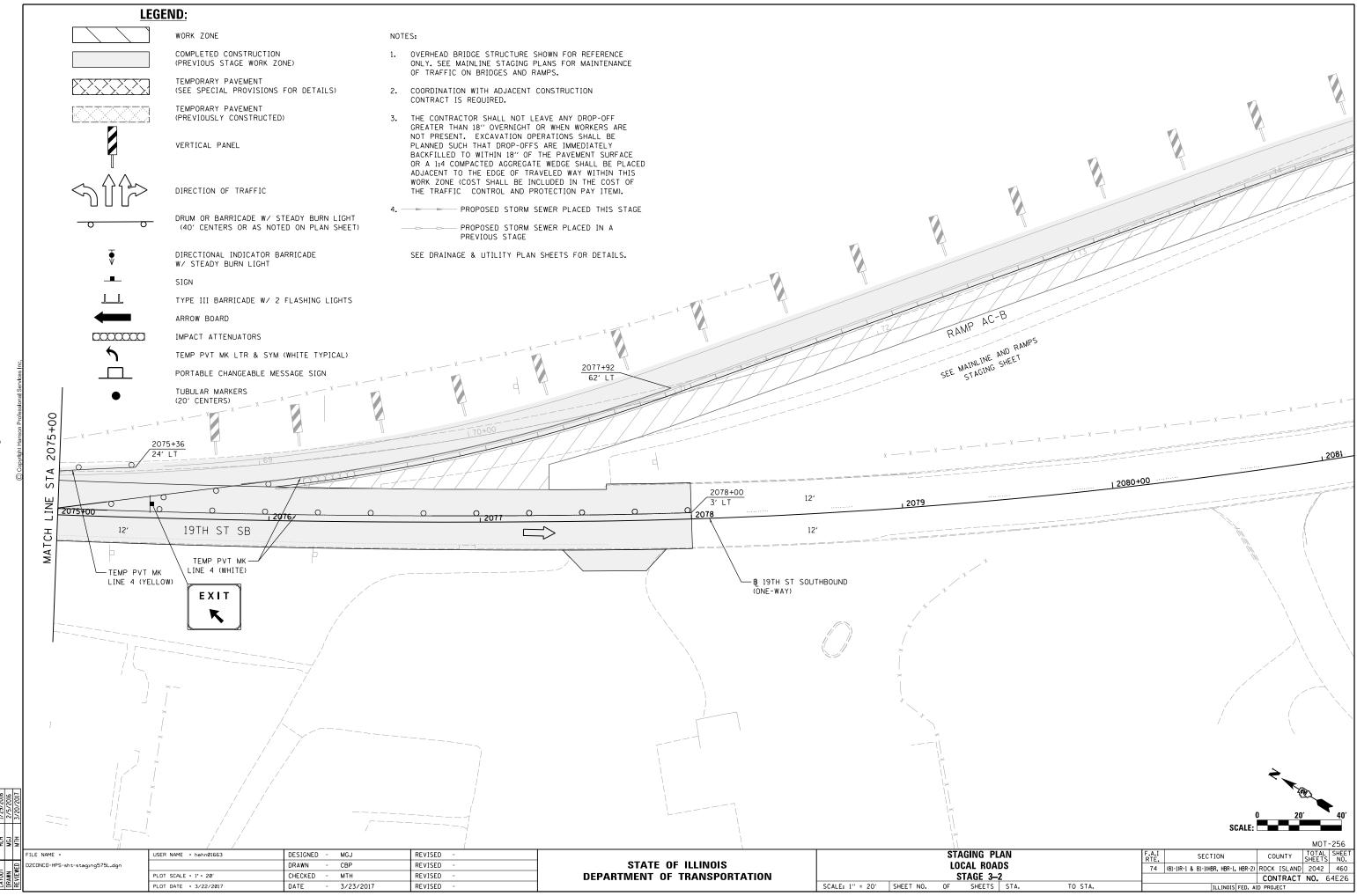
ONLY. SEE MAINLINE STAGING PLANS FOR MAINTENANCE

NOTES:

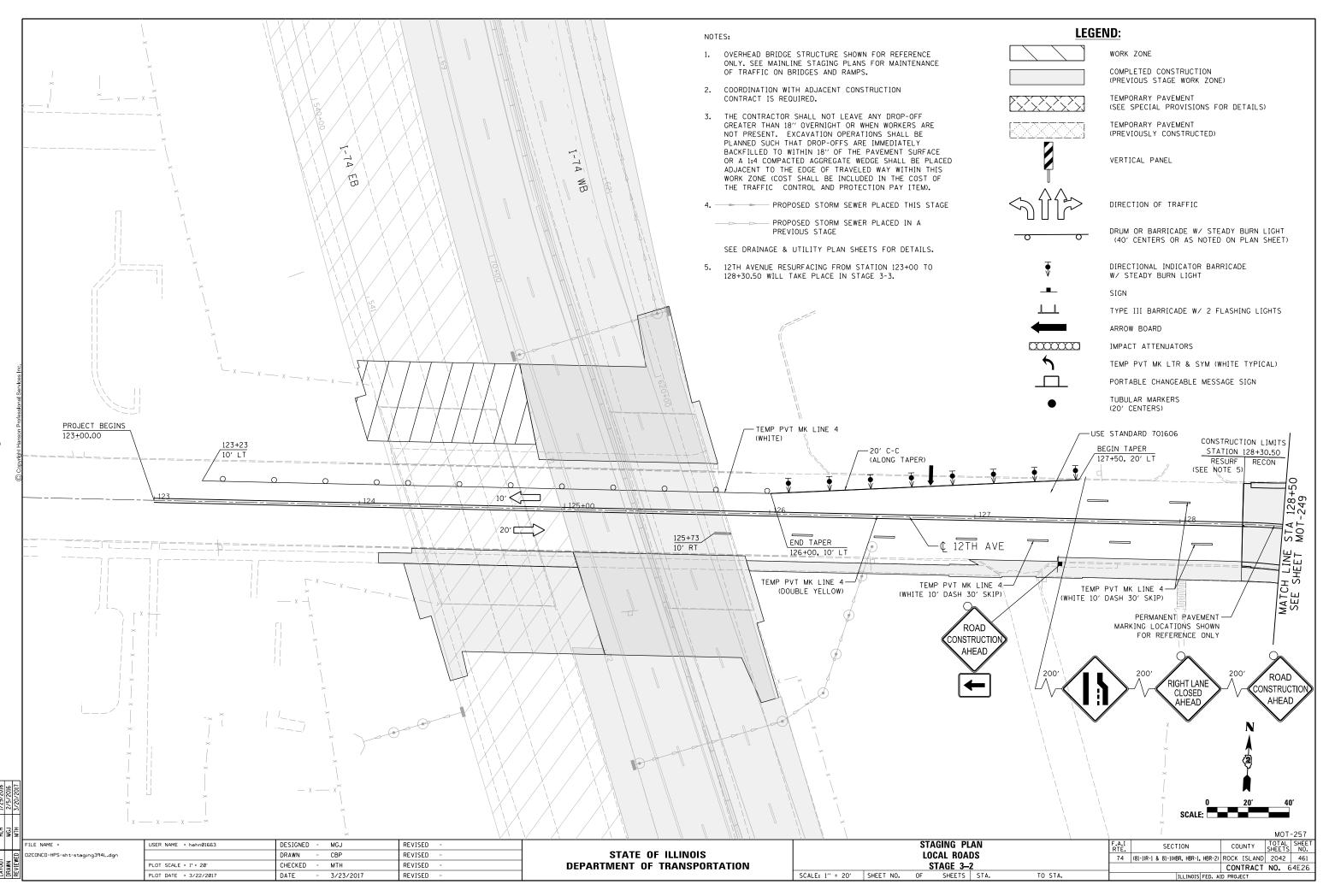


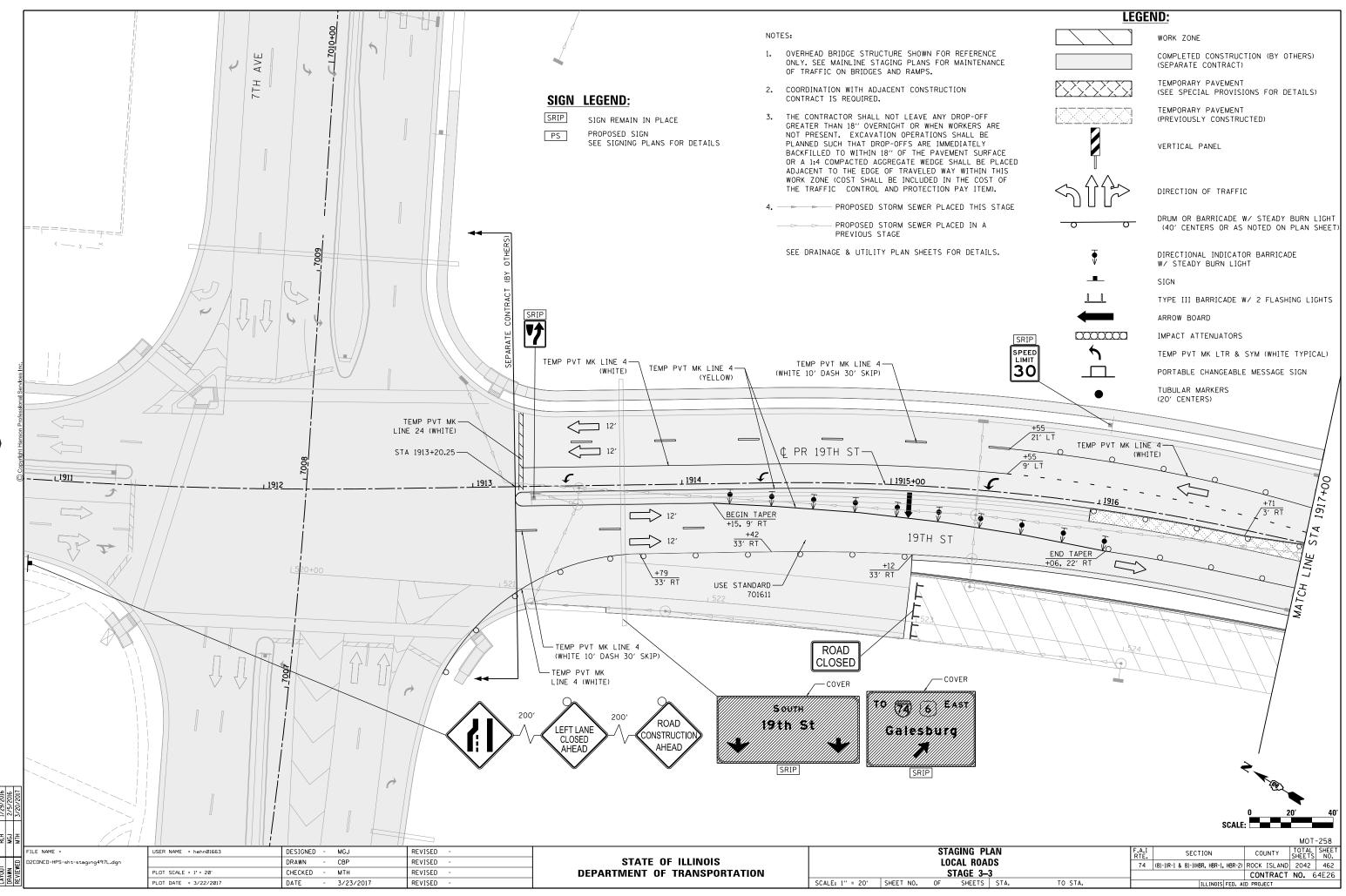
LEGEND:

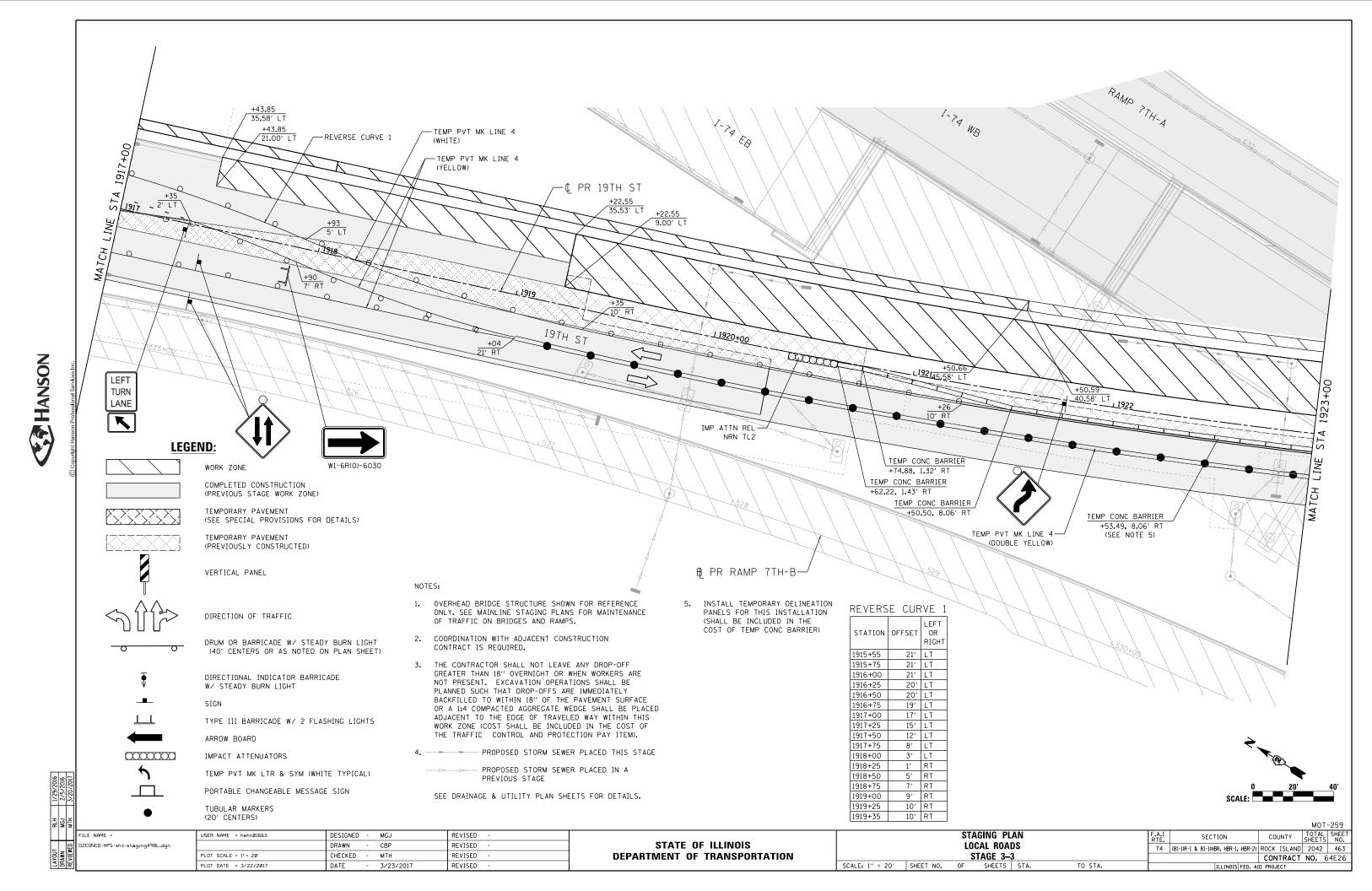


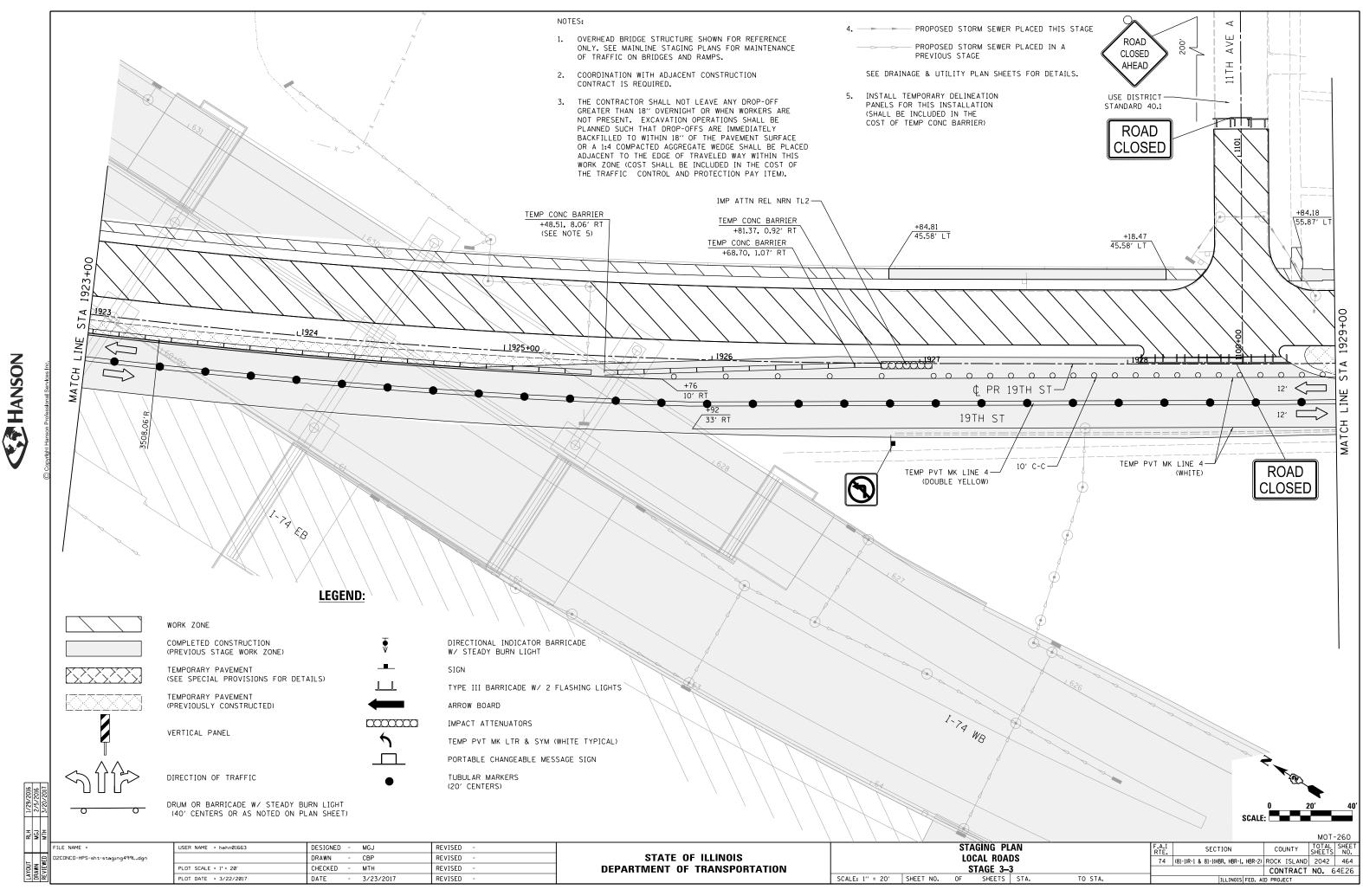


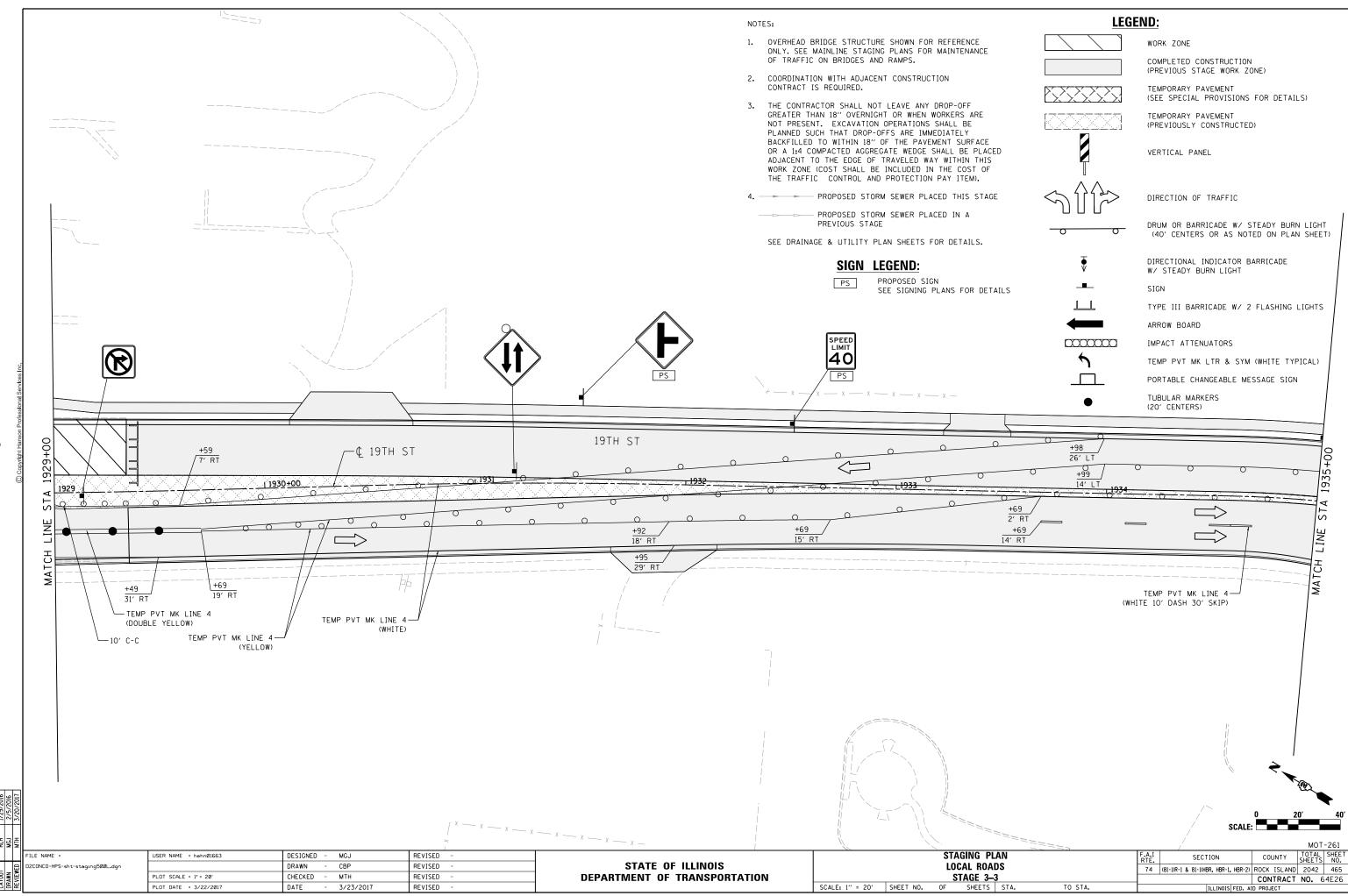


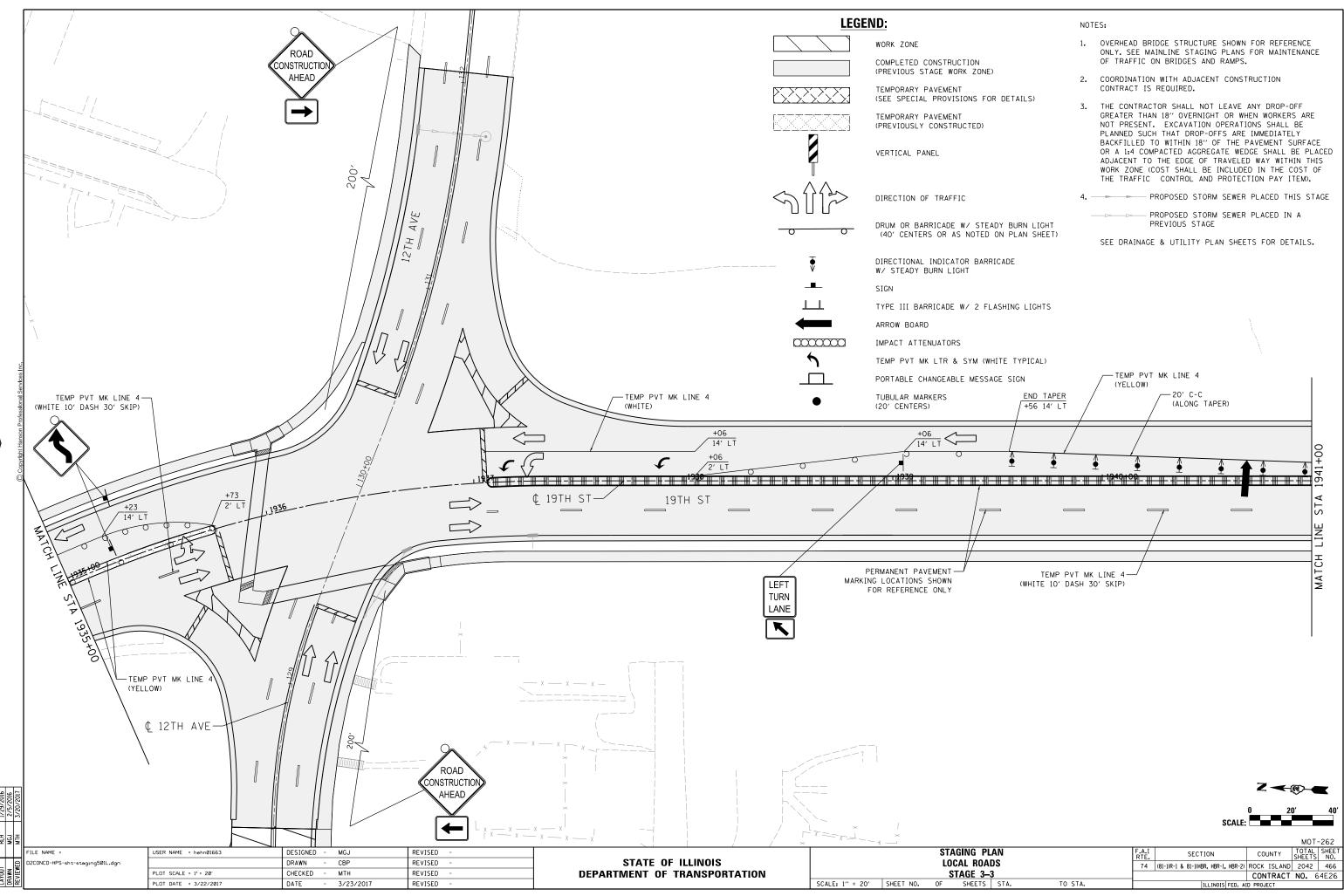






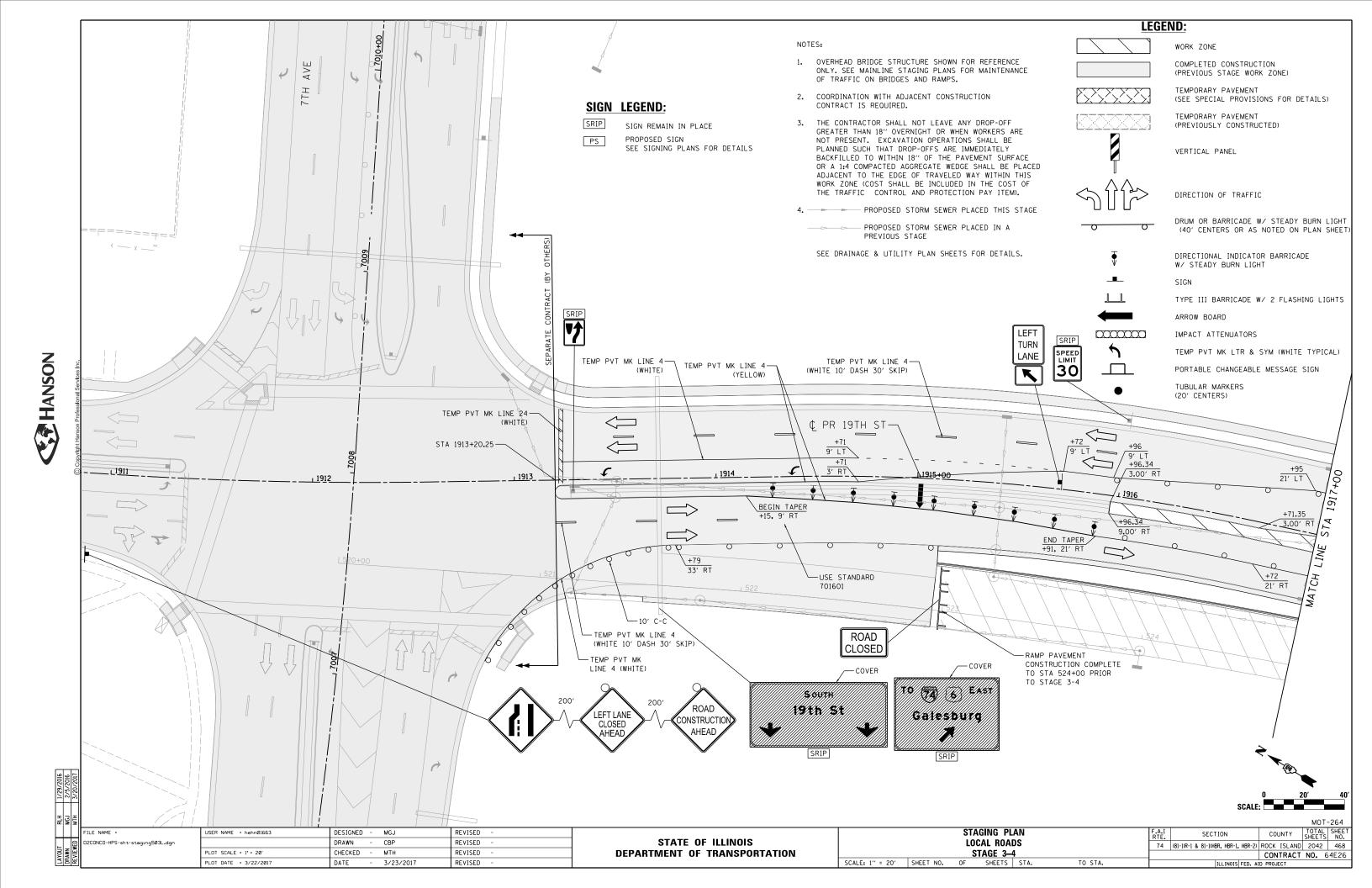


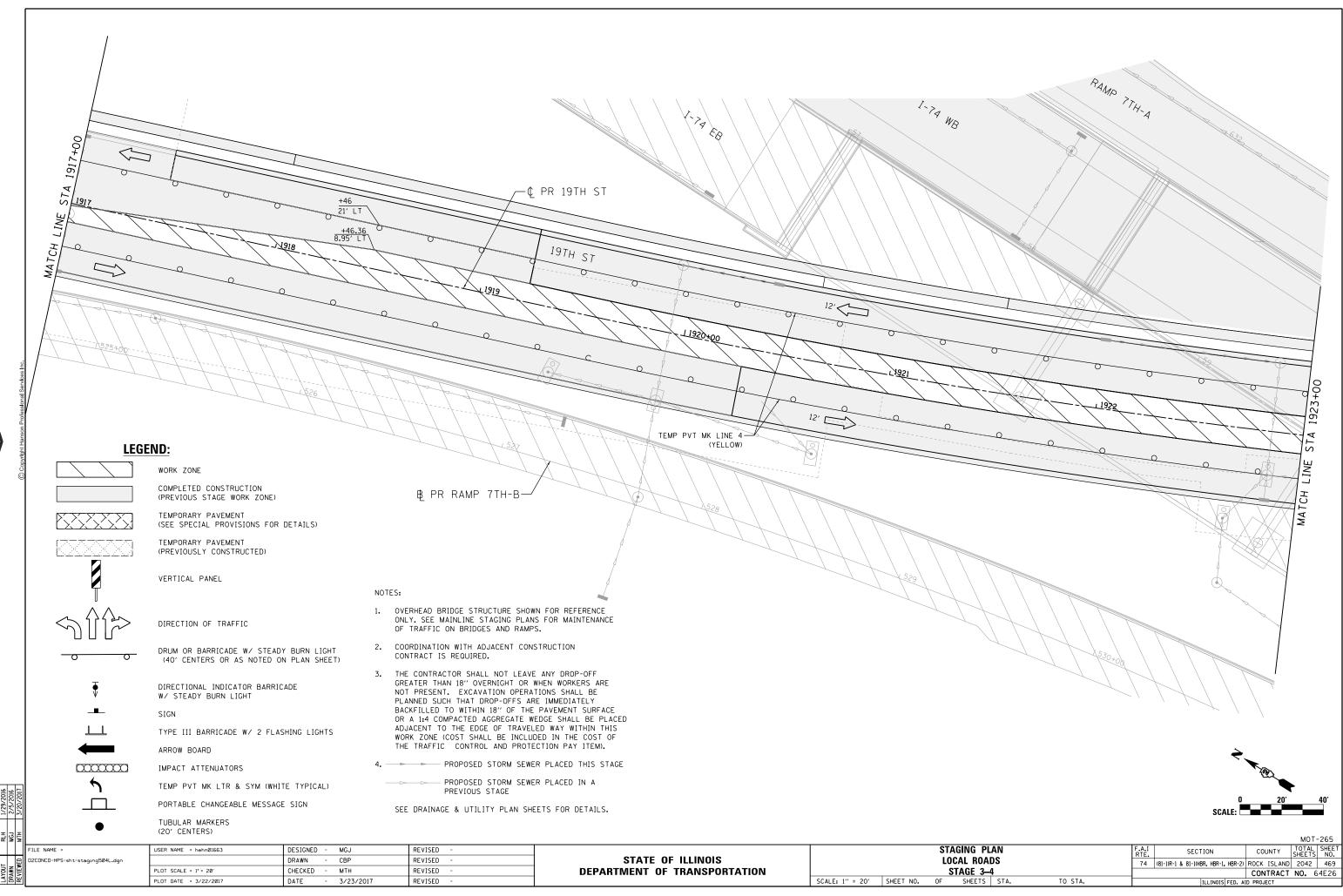


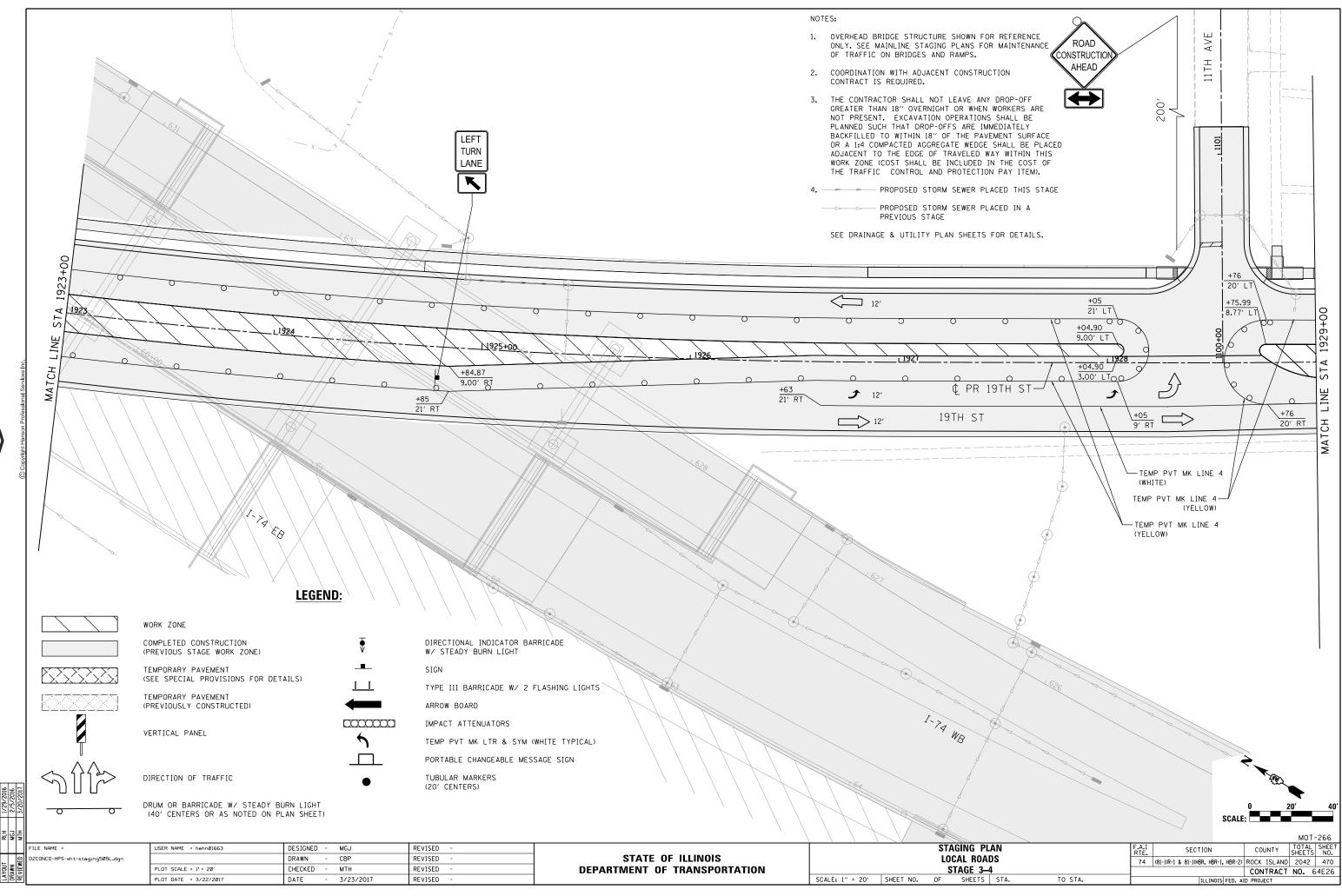


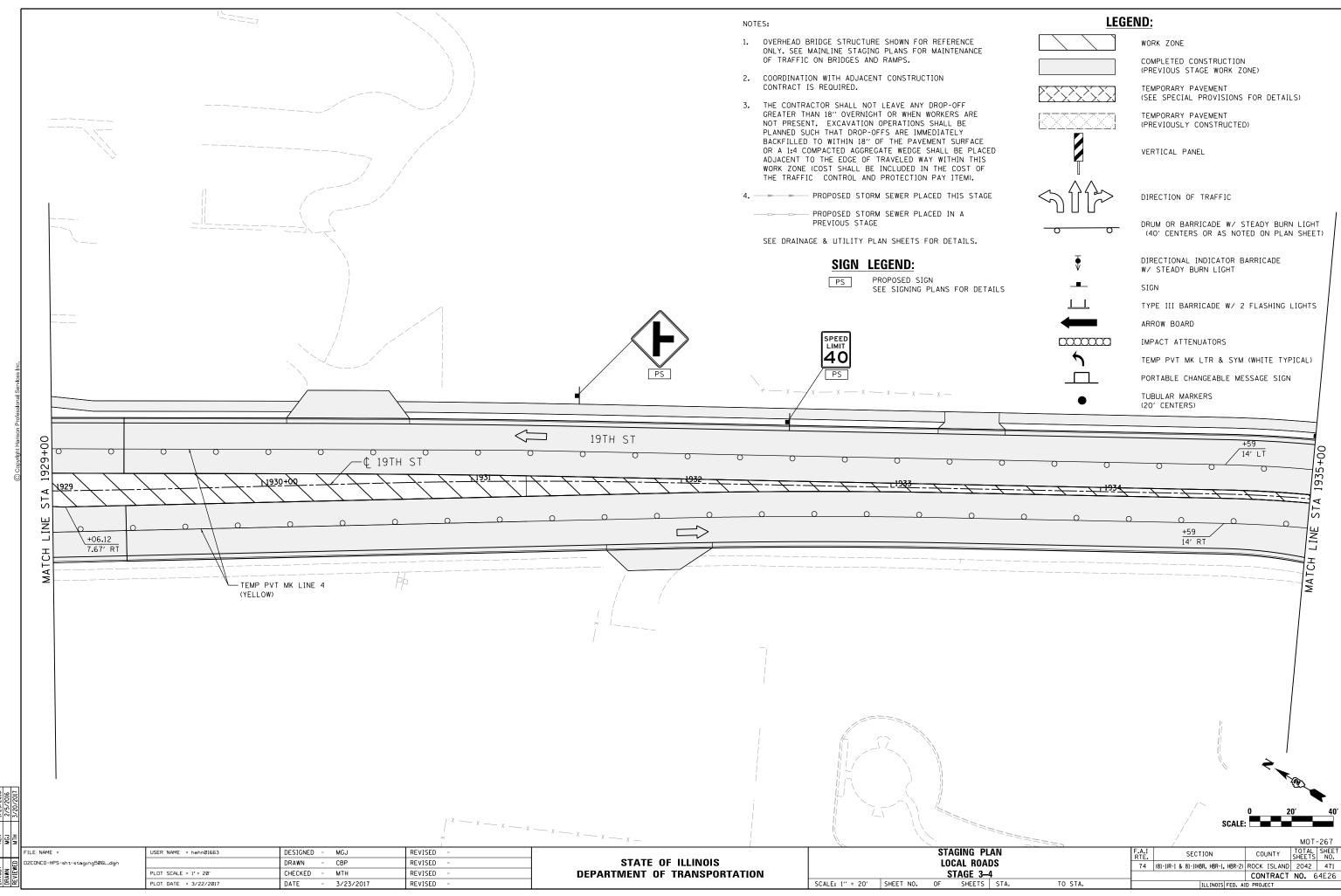
Copyright Hanson Professional Services Inc.	LEGE	WORK ZONE COMPLETED CONSTRUCTION (PREVIOUS STAGE WORK ZONE) TEMPORARY PAVEMENT (SEE SPECIAL PROVISIONS FOR DETA TEMPORARY PAVEMENT (PREVIOUSLY CONSTRUCTED) VERTICAL PANEL DIRECTION OF TRAFFIC DRUM OR BARRICADE W/ STEADY BUR (40' CENTERS OR AS NOTED ON PL/ DIRECTIONAL INDICATOR BARRICADE W/ STEADY BURN LIGHT SIGN TYPE III BARRICADE W/ 2 FLASHING ARROW BOARD IMPACT ATTENUATORS TEMP PVT MK LTR & SYM (WHITE TY PORTABLE CHANGEABLE MESSAGE SIG TUBULAR MARKERS (20' CENTERS)	ONLY. OF TH 2. COORT CONTI 2. COORT CONTI 2. COORT CONTI PLAN BACKF OR A ADJAC WORK THE - 4	HEAD BRIDGE STRUCTURE SHOWN SEE MAINLINE STAGING PLANS RAFFIC ON BRIDGES AND RAMPS. DINATION WITH ADJACENT CONSTR RACT IS REQUIRED. CONTRACTOR SHALL NOT LEAVE A TER THAN 18" OVERNIGHT OR WHO PRESENT. EXCAVATION OPERATIO VED SUCH THAT DROP-OFFS ARE FILED TO WITHIN 18" OF THE P 1:4 COMPACTED AGGREGATE WEDD 20NE (COST SHALL BE INCLUDED 20NE (COST SHALL BE INCLUDED	UCTION NY DROP-OFF N WORKERS ARE NS SHALL BE IMMEDIATELY VEMENT SURFACE is SHALL BE PLACED WAY WITHIN THIS IN THE COST OF ION PAY ITEM). PLACED THIS STAGE PLACED IN A S FOR DETAILS.	PERMANENT PAVEMENT MARKING LOCATIONS SHOW FOR REFERENCE ONLY	N
LAYOUT RLH 1/29/2016 DRAWN MGJ 2/5/2016 REVIEWED MTH 3/20/2017	FILE NAME = D2CONCD-HPS-sht-staging502L.dgn	USER NAME = hehn@1663	PESIGNED - MGJ JRAWN - MGJ JHECKED - MTH	REVISED - REVISED - REVISED - REVISED -	STATE OF DEPARTMENT OF		STAGING PL LOCAL ROAD STAGE 3-3
<u>– 16 8</u>		PLOT DATE = 3/22/2017 [ATE - 3/23/2017	REVISED -			SCALE: 1" = 20' SHEET NO. OF SHEETS

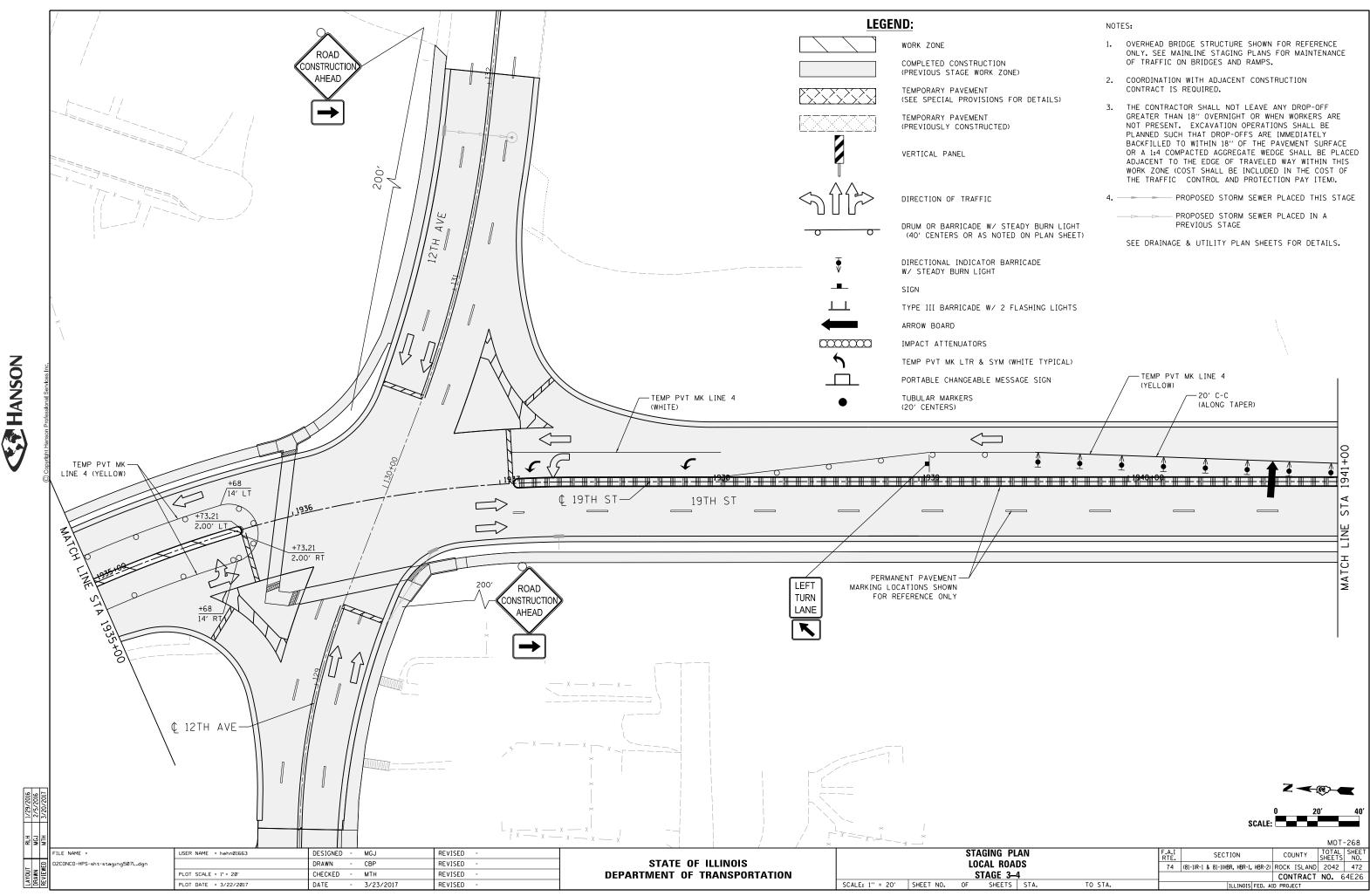
				\cap			\sim)	
		350'		\nearrow		350′			
			_	LEFT LA CLOSE AHEA		\wedge		JCTION	
				AHEA		v	AHE	AD	
		\checkmark	<u> </u>	\checkmark			V		
						19T	h st		
	-		_						
- #II			┉	╋				- + + - +	<u>1947</u>
	_								
							Z	~ R)	
						SCA	0 I F. 1	20′	40′
			<u> </u>					N	MOT-263
PLA DAD			F.A.I RTE. 74		SECTIO & 81-1(HBR,		-2) ROCK	ISLAND 20	TAL SHEET ETS NO. 042 467
3–3 rs	STA.	TO STA.		-			CON AID PROJE	TRACT NO	• 64E26







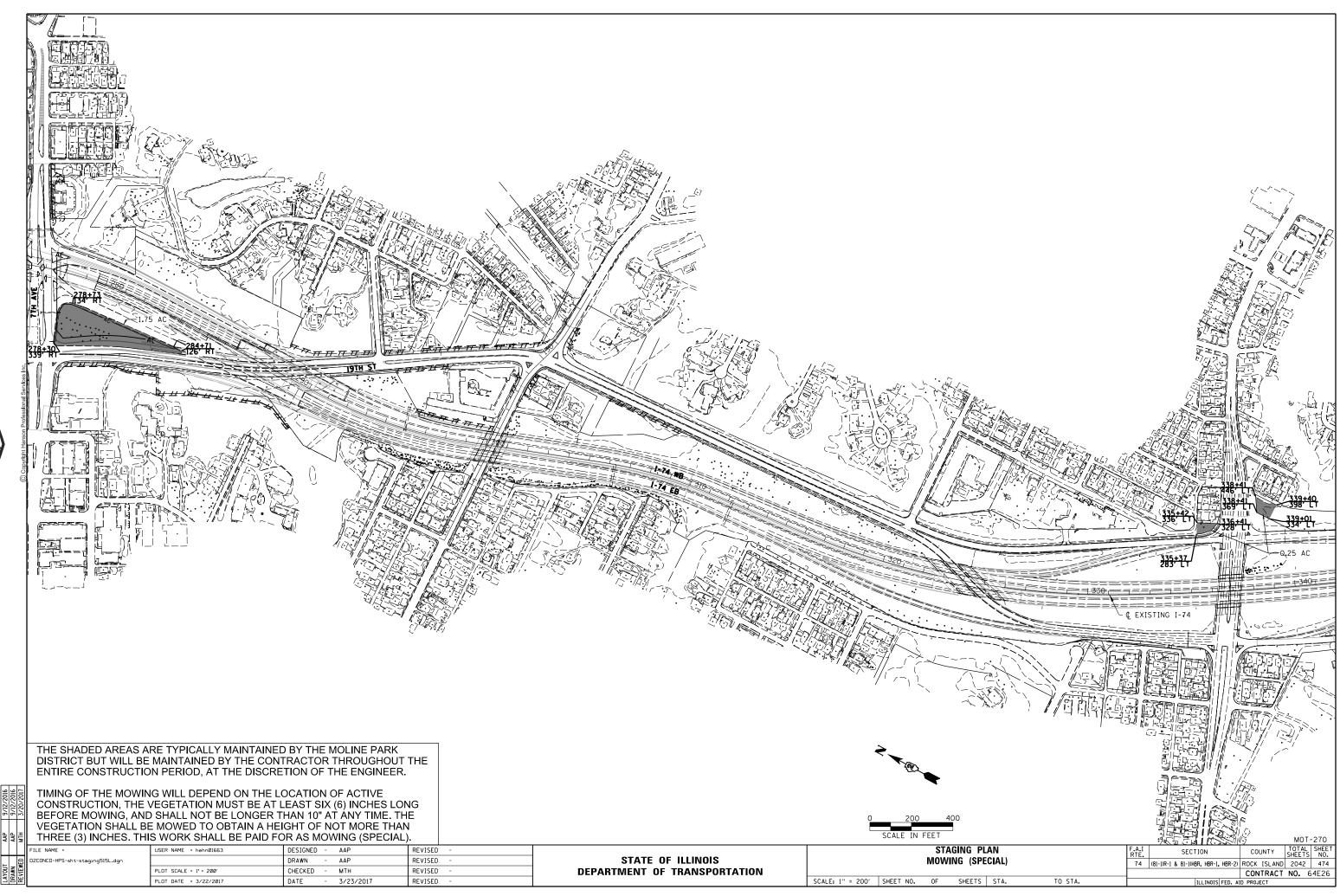




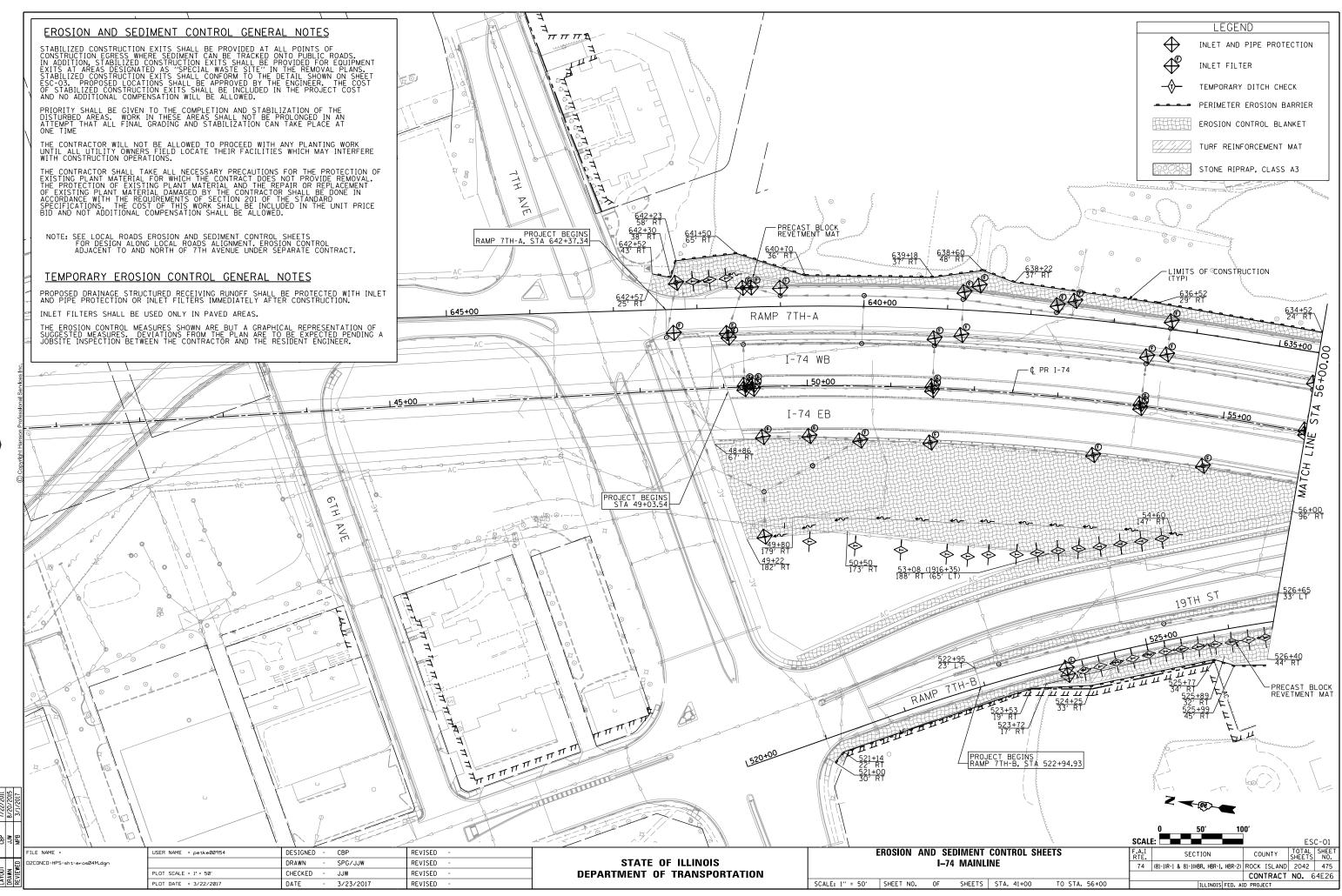
-		14	101-1/0-1	α	01-1(HDI)	, HDN-1,	HDI(-27	NOCK	IJLAND	2042
								CON	ITRACT	NO.
STA.	TO STA.				IL	LINOIS	FED. A	D PROJ	ECT	

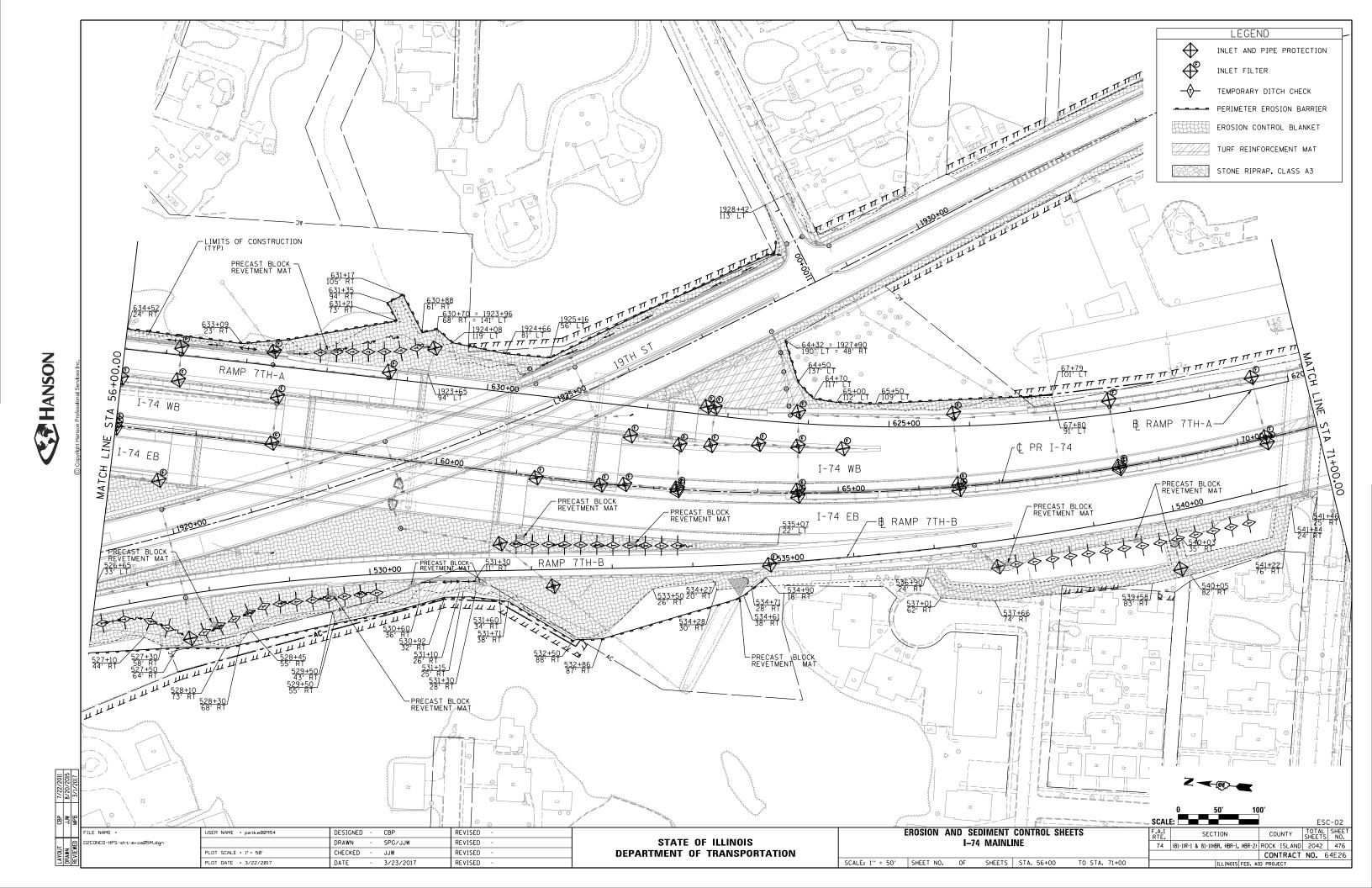
 Copyright Harson Professional Services Inc. 	WATCH LINE STATE	WORK ZONE COMPLETED CONSTRUCTION (PREVIOUS STAGE WORK ZONE) TEMPORARY PAVEMENT (SEE SPECIAL PROVISIONS FOR DETA TEMPORARY PAVEMENT (PREVIOUSLY CONSTRUCTED) VERTICAL PANEL DIRECTION OF TRAFFIC DRUM OR BARRICADE W/ STEADY BUI (40' CENTERS OR AS NOTED ON PL DIRECTIONAL INDICATOR BARRICADE W/ STEADY BURN LIGHT SIGN TYPE III BARRICADE W/ 2 FLASHING ARROW BOARD IMPACT ATTENUATORS TEMP PVT MK LTR & SYM (WHITE TY PORTABLE CHANGEABLE MESSAGE SIG TUBULAR MARKERS (20' CENTERS)	ONLY. OF TR 2. COORD CONTR 3. THE C GREAT NOT P PLANN BACKF OR A ADJAC WORK THE T 4. 	EAD BRIDGE STRUCTURE SHOWN SEE MAINLINE STAGING PLANS AFFIC ON BRIDGES AND RAMPS. DINATION WITH ADJACENT CONST ACT IS REQUIRED. ONTRACTOR SHALL NOT LEAVE A ER THAN 18" OVERNIGHT OR WH RESENT. EXCAVATION OPERATION ED SUCH THAT DROP-OFFS ARE ILLED TO WITHIN 18" OF THE P 1:4 COMPACTED AGGREGATE WED ENT TO THE EDGE OF TRAVELED ZONE (COST SHALL BE INCLUDEN RAFFIC CONTROL AND PROTECT PROPOSED STORM SEWER PREVIOUS STAGE RAINAGE & UTILITY PLAN SHEET SIGN LEGEND: PS PROPOSED SIGN SEE SIGNING PLAN BEGIN TAPER +76 2' LT	FOR MAINTENANCE RUCTION NY DROP-OFF EN WORKERS ARE DNS SHALL BE IMMEDIATELY AVEMENT SURFACE GE SHALL BE PLACED WAY WITHIN THIS D IN THE COST OF ION PAY ITEM). PLACED THIS STAGE PLACED IN A TS FOR DETAILS.	PERMANENT PAVEMENT MARKING LOCATIONS SHO FOR REFERENCE ONLY	٨٧
LAYOUT RLH 1/29/2016 DRAWN MGJ 2/5/2016 REVIEWED MTH 3/20/2017	FILE NAME = D2CONCD-HPS-sht-staging508L.dgn	USER NAME = hehn01663 PLOT SCALE = 1' = 28'	DESIGNED - MGJ JRAWN - MGJ CHECKED - MTH DATE - 3/23/2017	REVISED - REVISED - REVISED - REVISED - REVISED -		TE OF ILLINOIS T OF TRANSPORTATION	STAGING PL LOCAL ROAT STAGE 3-4 SCALE: 1" = 20' SHEET NO. OF SHEETS

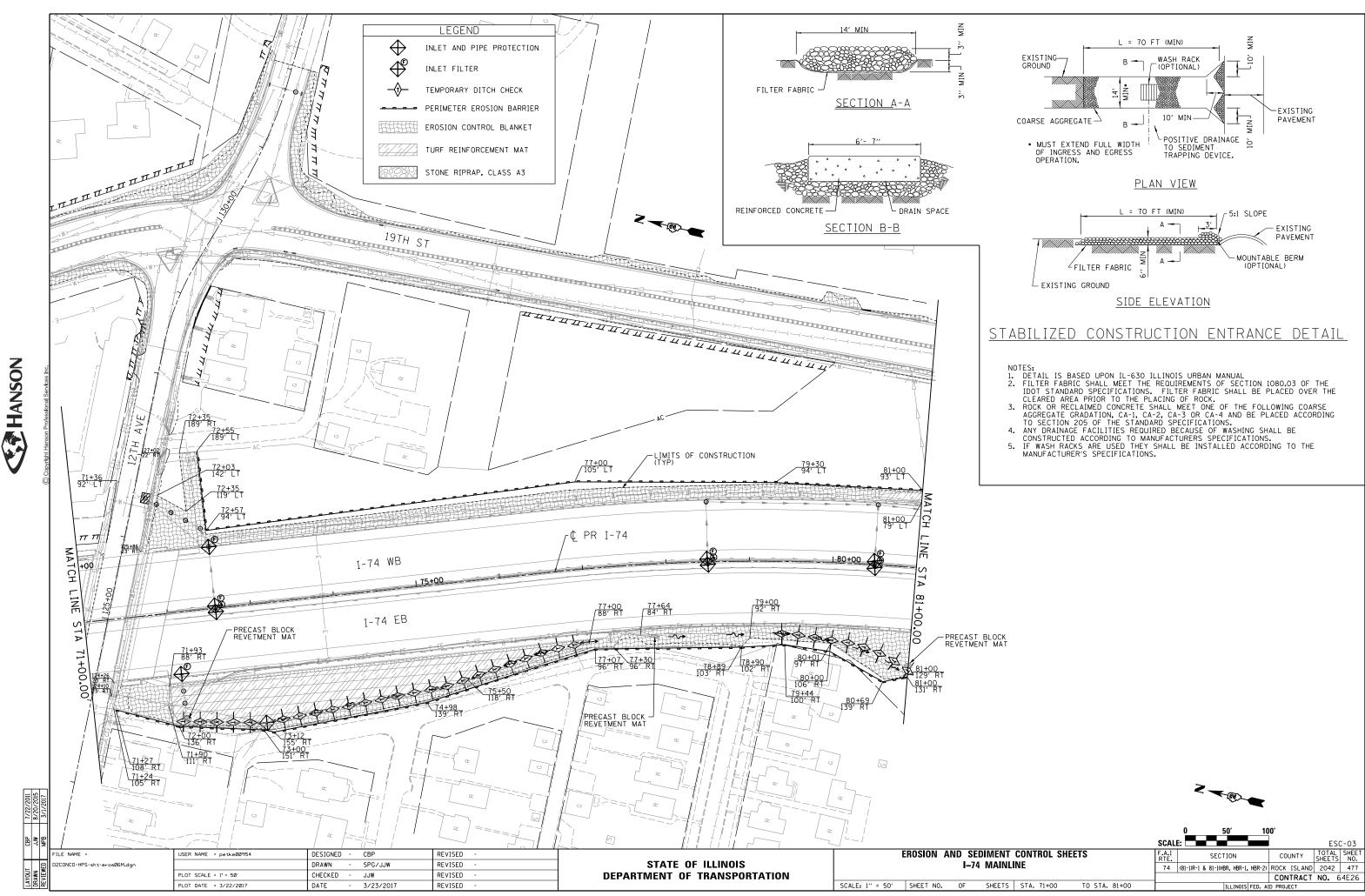
			\cap			\bigcirc	
	350'	,	\wedge	3	50′	\wedge	
		l	LEFT LAN CLOSED AHEAD		$ \sqrt{-c} $	ROAD NSTRUCTION	>
			AHEAD			AHEAD	
	\checkmark		\checkmark			\checkmark	
					19TH	ST	
· #	╫┝╶╫╢╴╫╢╴╢┠╴╫╢╴╢╟╴╢╟╴╹╢┙ [╡] ┫╢╴	-# #			╫─╫┠╸╫┠╸		⊢ ╫ <u>⊢╫¹⁹17</u> ╫
						Z◄	
					0041-		<u>0' 40'</u>
					SCALE		MOT-269
PLAN DADS		F.A.I RTE. 74	(81-1)R-1 8	SECTION 81-1(HBR, H		COUNTY ROCK ISLAND	TOTAL SHEET SHEETS NO. 2042 473
34 's sta	. TO STA.				NOIS FED. A	CONTRACT	NO. 64E26



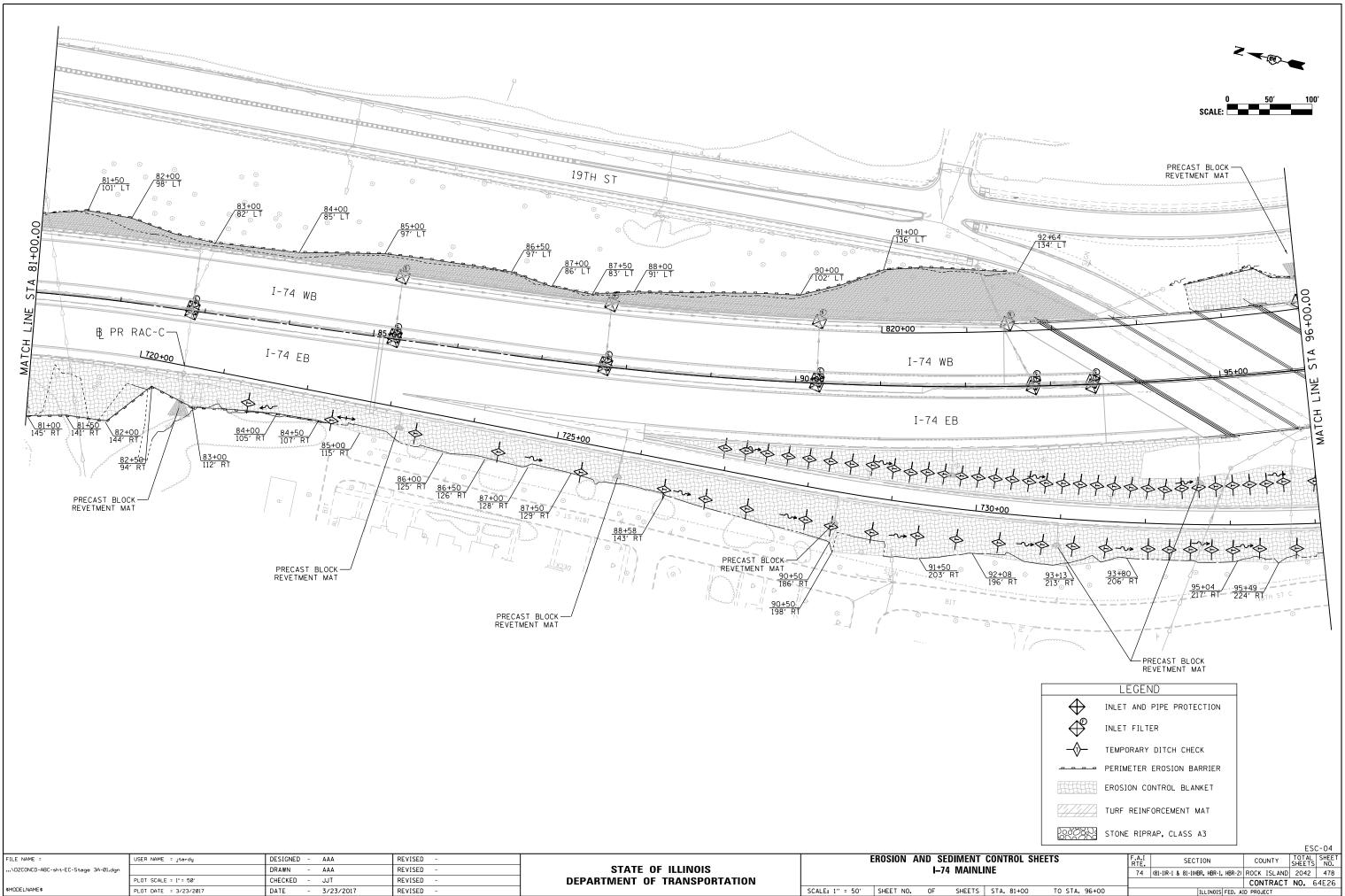
V





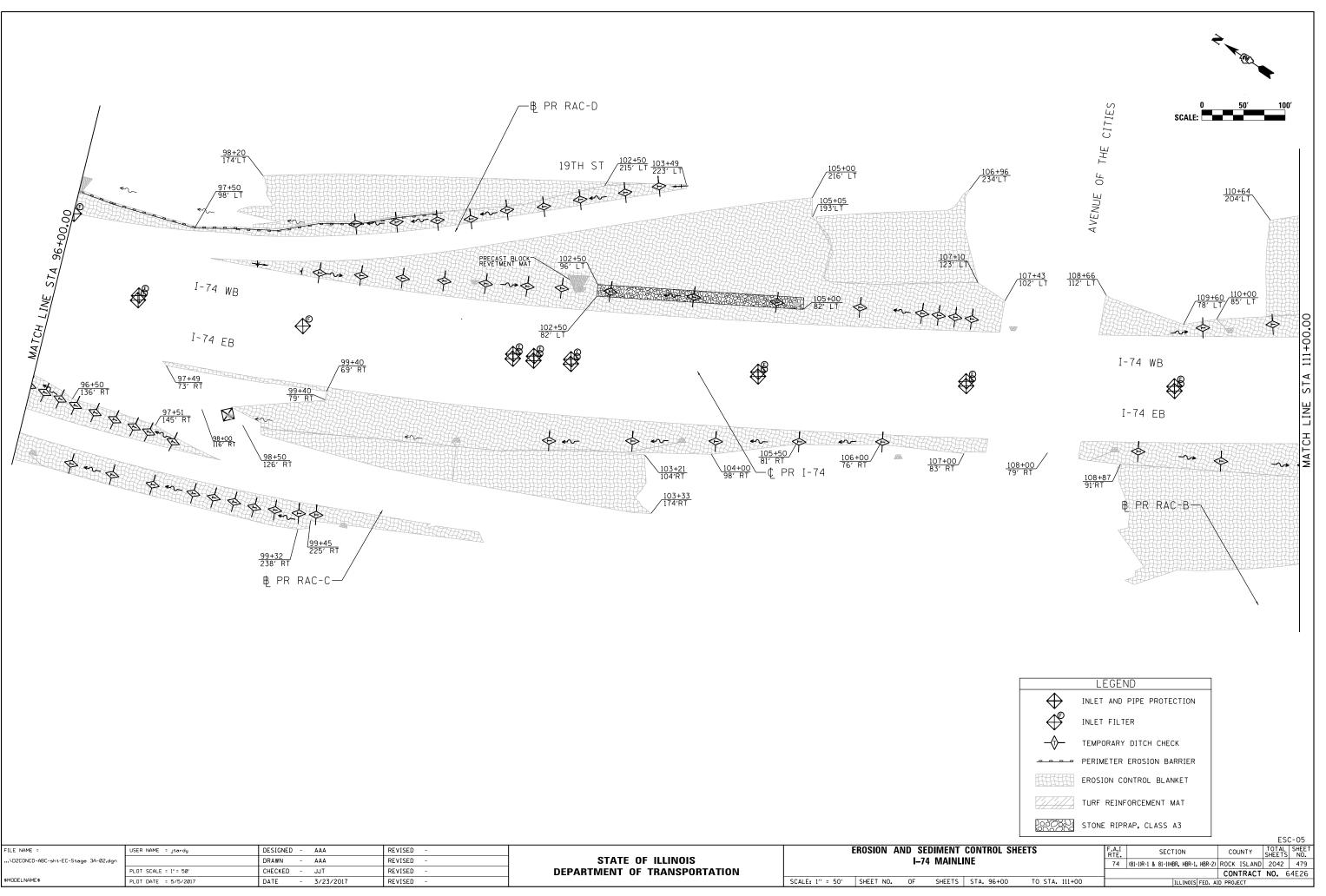


				SCALI		50'	10	0'		ES	C-03
	CONTROL SHEETS				SEC	TION		CO	JNTY	TOTAL SHEETS	SHEET
ILI	NE			74	(81-1)R-1 & 81-1(H	HBR, HBR-1,	HBR-2)	ROCK	ISLAND	2042	477
								CON	TRACT	NO. 6	64E26
S	STA. 71+00	TO STA.	81+00			ILLINOIS	FED. AI	D PROJ	ECT		



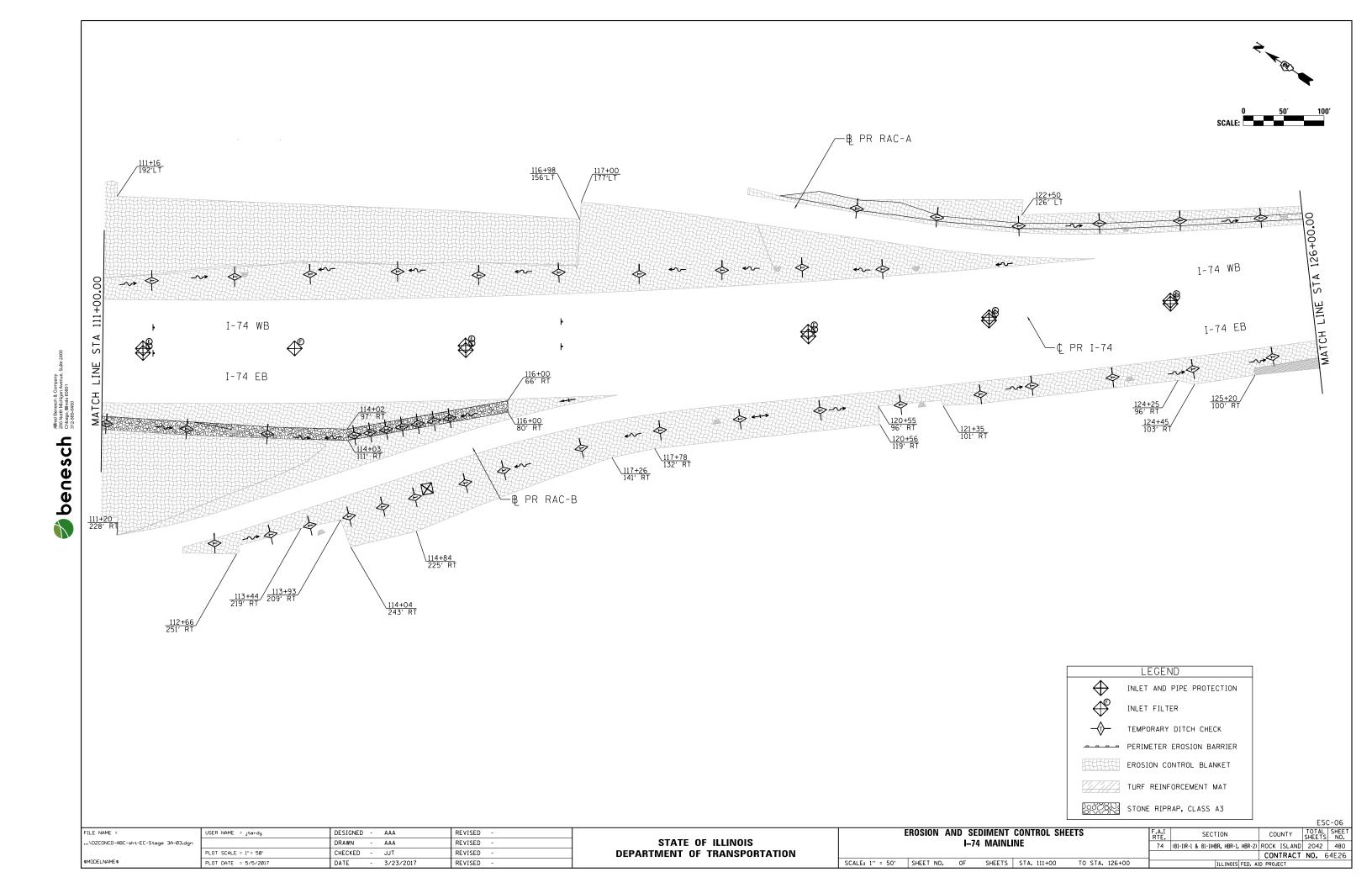
FILE NAME =	USER NAME = jtardy	DESIGNED - AAA	REVISED -			EROSION A	ND SE	DIMENT (
\D2CONCD-ABC-sht-EC-Stage 3A-01.dgn		DRAWN - AAA	REVISED -	STATE OF ILLINOIS			I-7 4	4 MAINLII
	PLOT SCALE = 1" = 50'	CHECKED - JJT	REVISED -	DEPARTMENT OF TRANSPORTATION				
\$MODELNAME\$	PLOT DATE = 3/23/2017	DATE - 3/23/2017	REVISED -		SCALE: 1" = 50'	SHEET NO.	OF	SHEETS

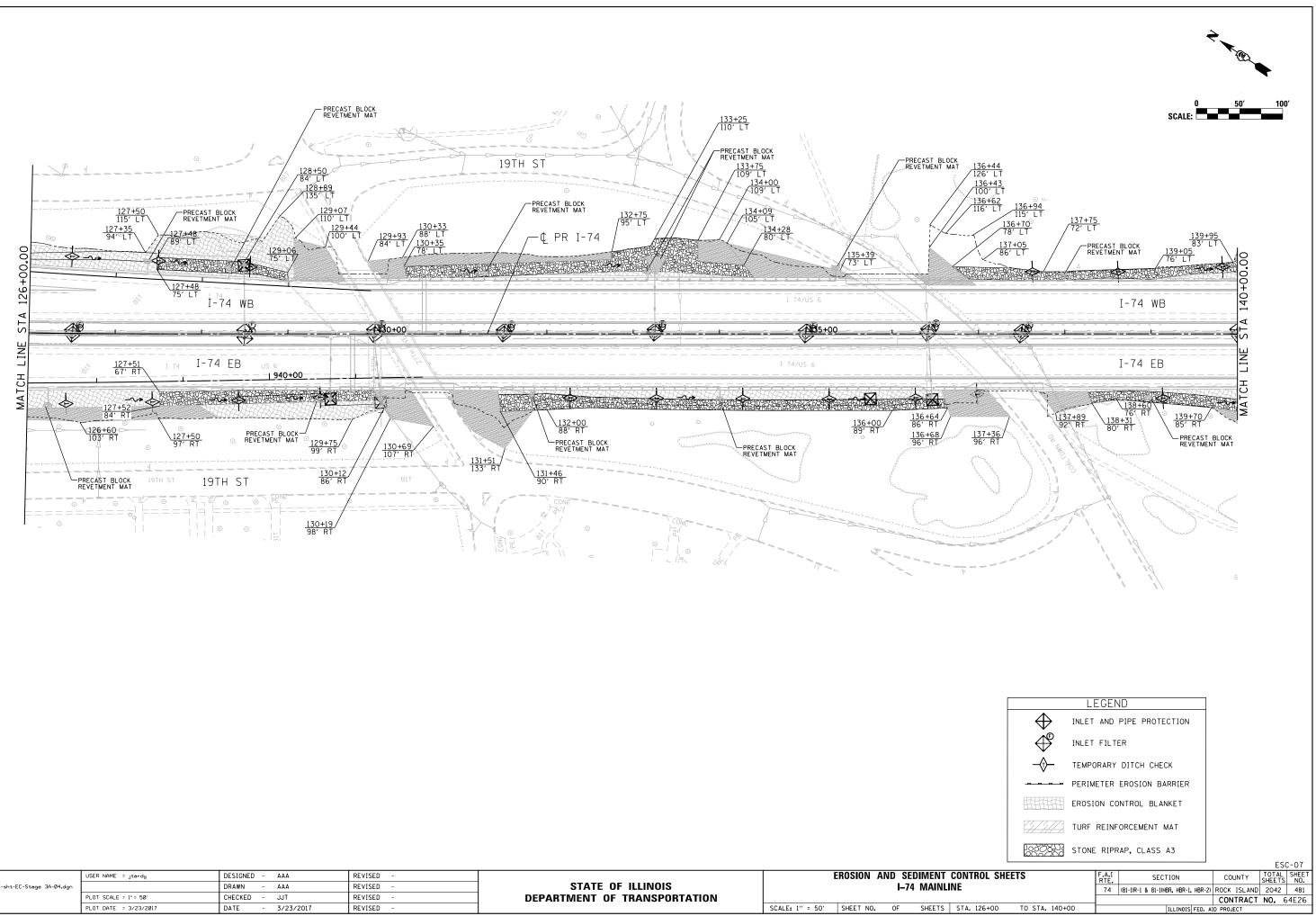
benesch and Alfed Bensert & Company 2015 Ministra Avenue, 2012-265-040



FILE NAME =	USER NAME = jtardy	DESIGNED -	AAA	REVISED -		(P	EROSION AI	ND SE	EDIMENT
\D2CONCD-ABC-sht-EC-Stage 3A-02.dgn		DRAWN -	AAA	REVISED -	STATE OF ILLINOIS			I-74	4 MAINL
	PLOT SCALE = 1" = 50'	CHECKED -	JJT	REVISED -	DEPARTMENT OF TRANSPORTATION				
\$MODELNAME\$	PLOT DATE = 5/5/2017	DATE -	3/23/2017	REVISED -		SCALE: 1" = 50'	SHEET NO.	OF	SHEETS

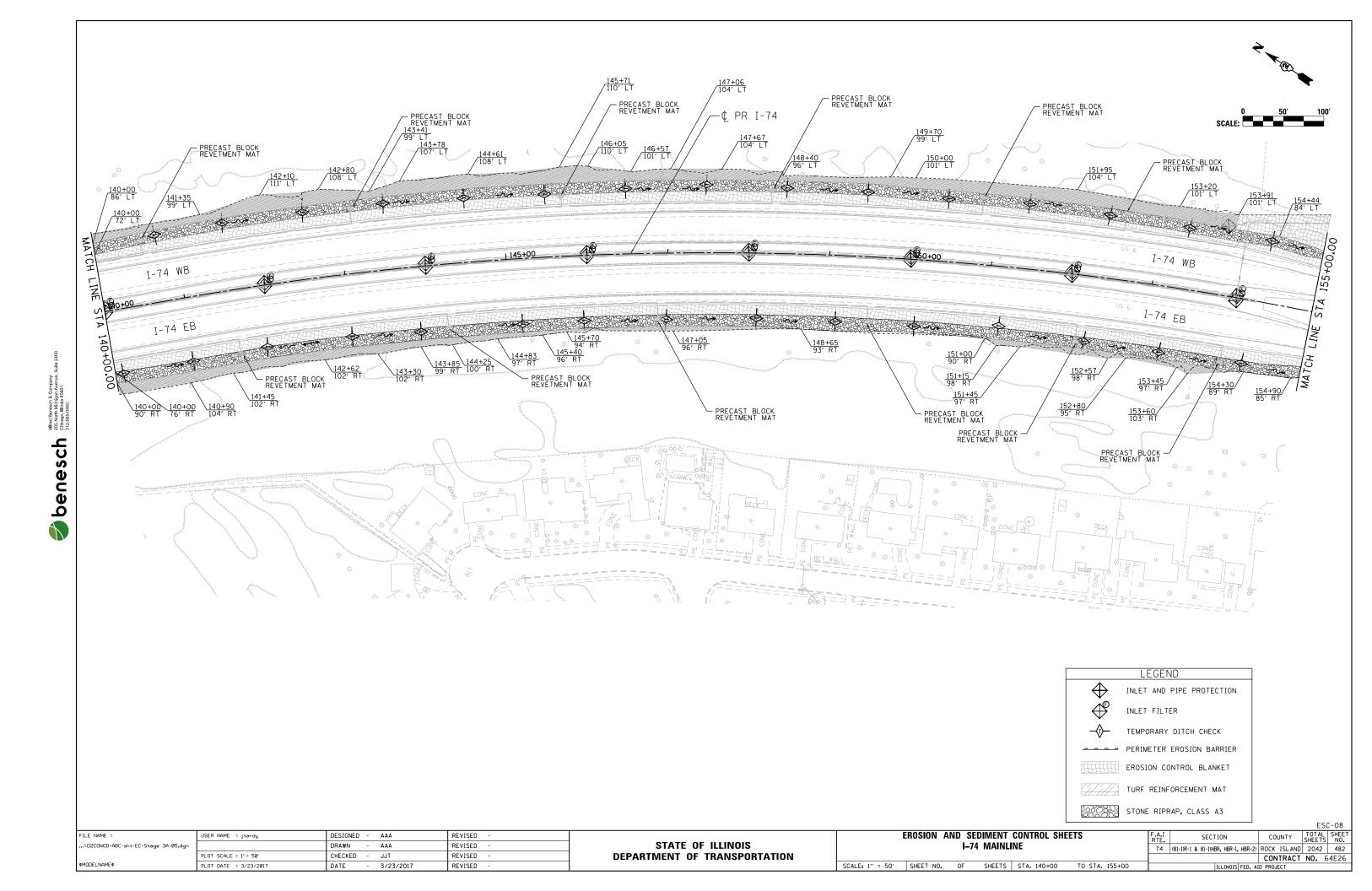
benesch alled Beneti & Company 205 North Michigan Avenue, Sule 2400 212-555-0450 312-555-0450

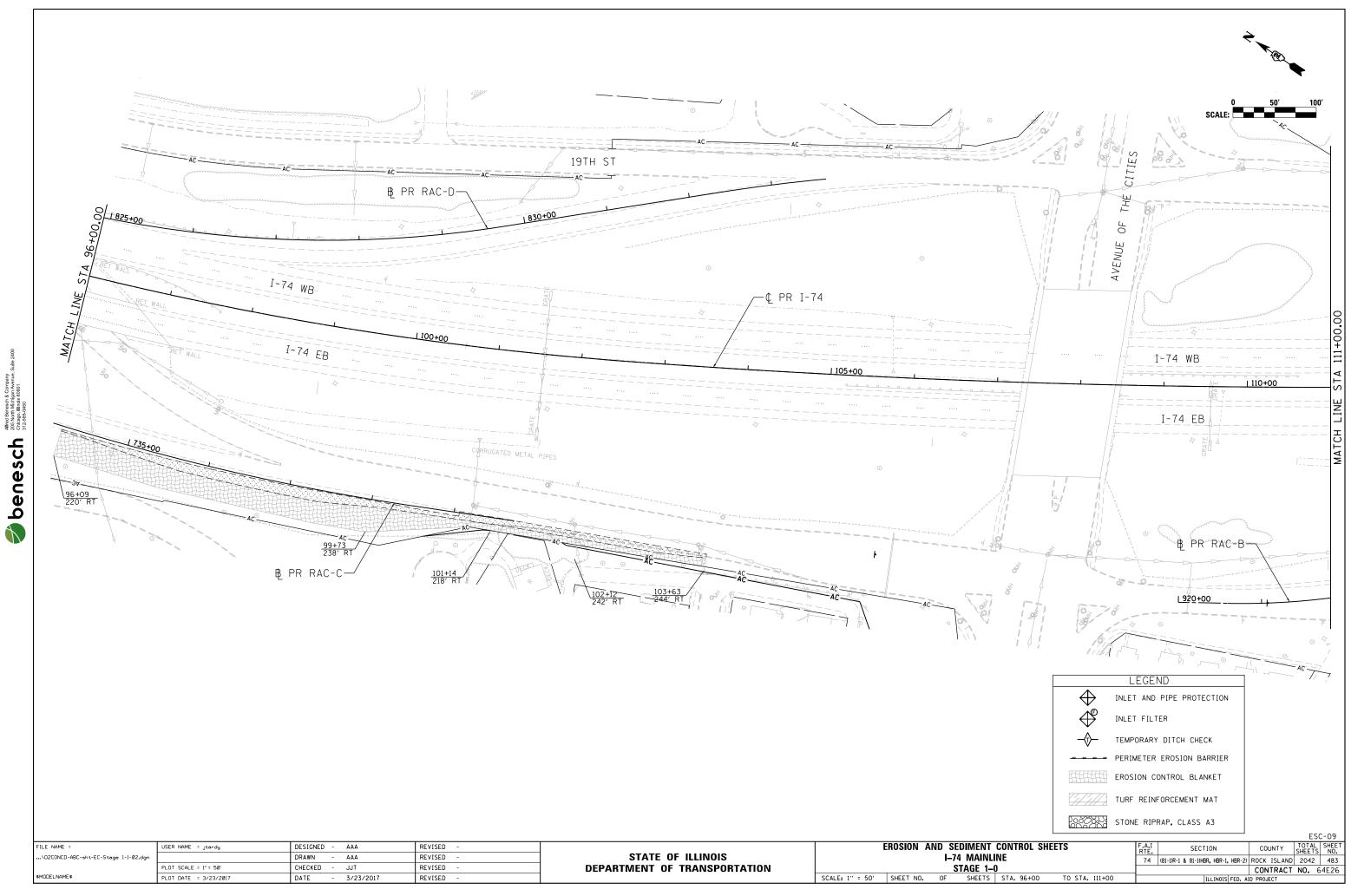




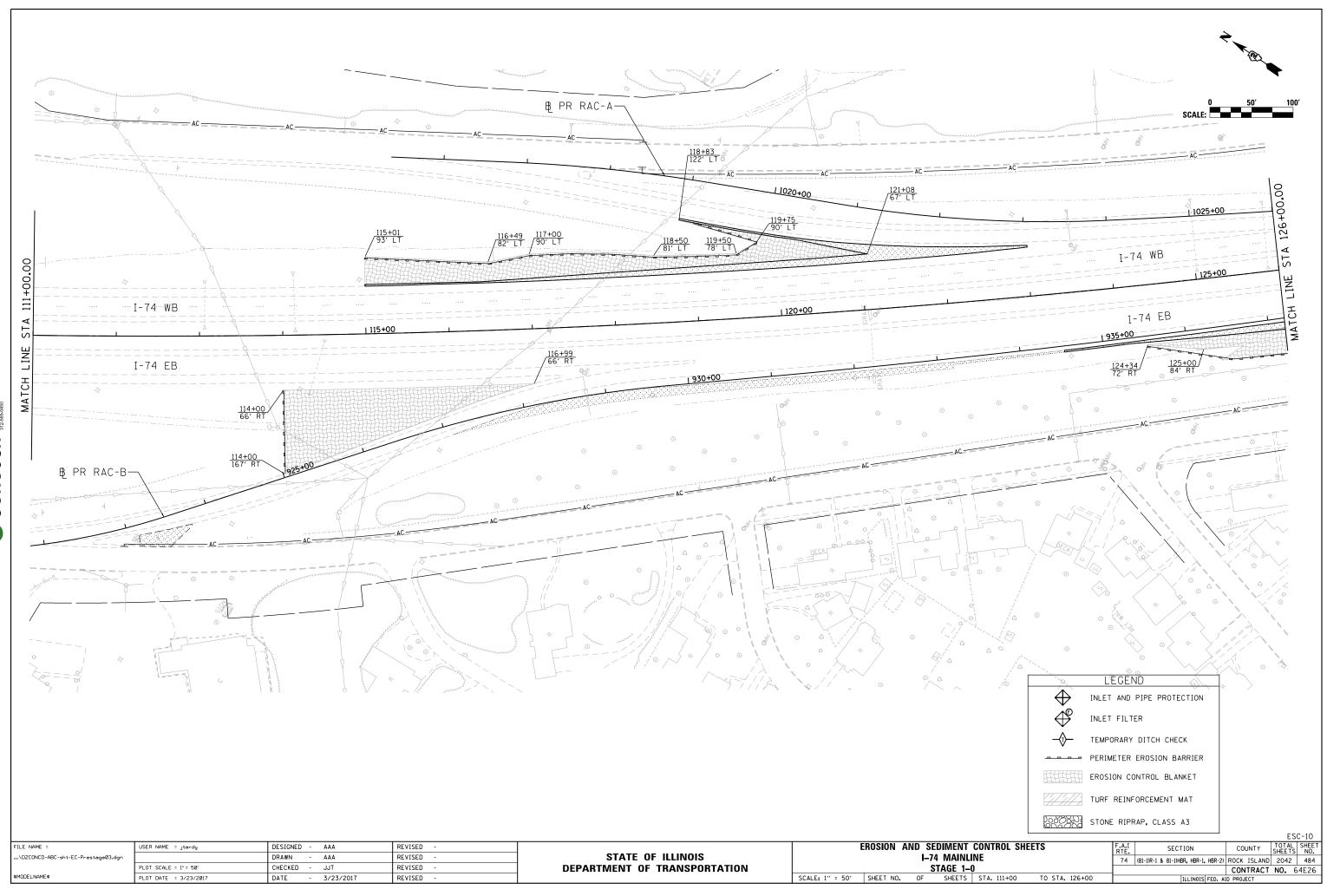
FILE NAME =	USER NAME = jtardy	DESIGNED -	AAA	REVISED -		F	EROSION AN	ND SE	DIMENT
\D2CONCD-ABC-sht-EC-Stage 3A-04.dgn		DRAWN -	AAA	REVISED -	STATE OF ILLINOIS			I 74	4 MAINLI
	PLOT SCALE = 1" = 50'	CHECKED -	JJT	REVISED -	DEPARTMENT OF TRANSPORTATION				
\$MODELNAME\$	PLOT DATE = 3/23/2017	DATE -	3/23/2017	REVISED -		SCALE: 1" = 50'	SHEET NO.	OF	SHEETS

benesch and Alted Benesch & Company 205 North Althigan Avenue, 202 North Al



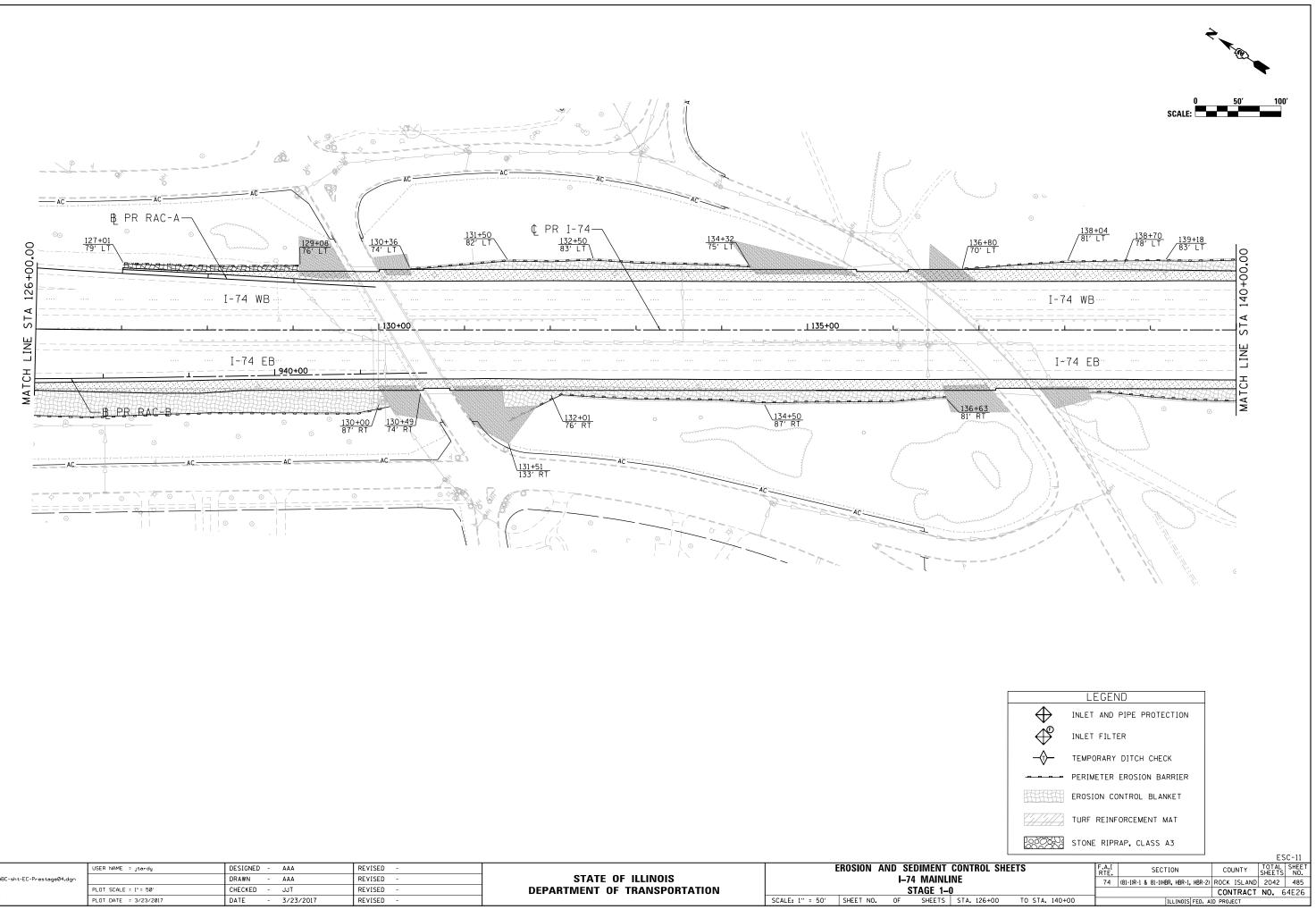


FILE NAME =	USER NAME = jtardy	DESIGNED - AAA	REVISED -		F	EROSION AN	D SED	DIMENT (
\D2CONCD-ABC-sht-EC-Stage 1-1-02.dgn		DRAWN - AAA	REVISED -	STATE OF ILLINOIS			I -74	1 Mainlin
	PLOT SCALE = 1" = 50'	CHECKED - JJT	REVISED -	DEPARTMENT OF TRANSPORTATION			ST	TAGE 1-0
\$MODELNAME\$	PLOT DATE = 3/23/2017	DATE - 3/23/2017	REVISED -		SCALE: 1" = 50'	SHEET NO.	OF	SHEETS



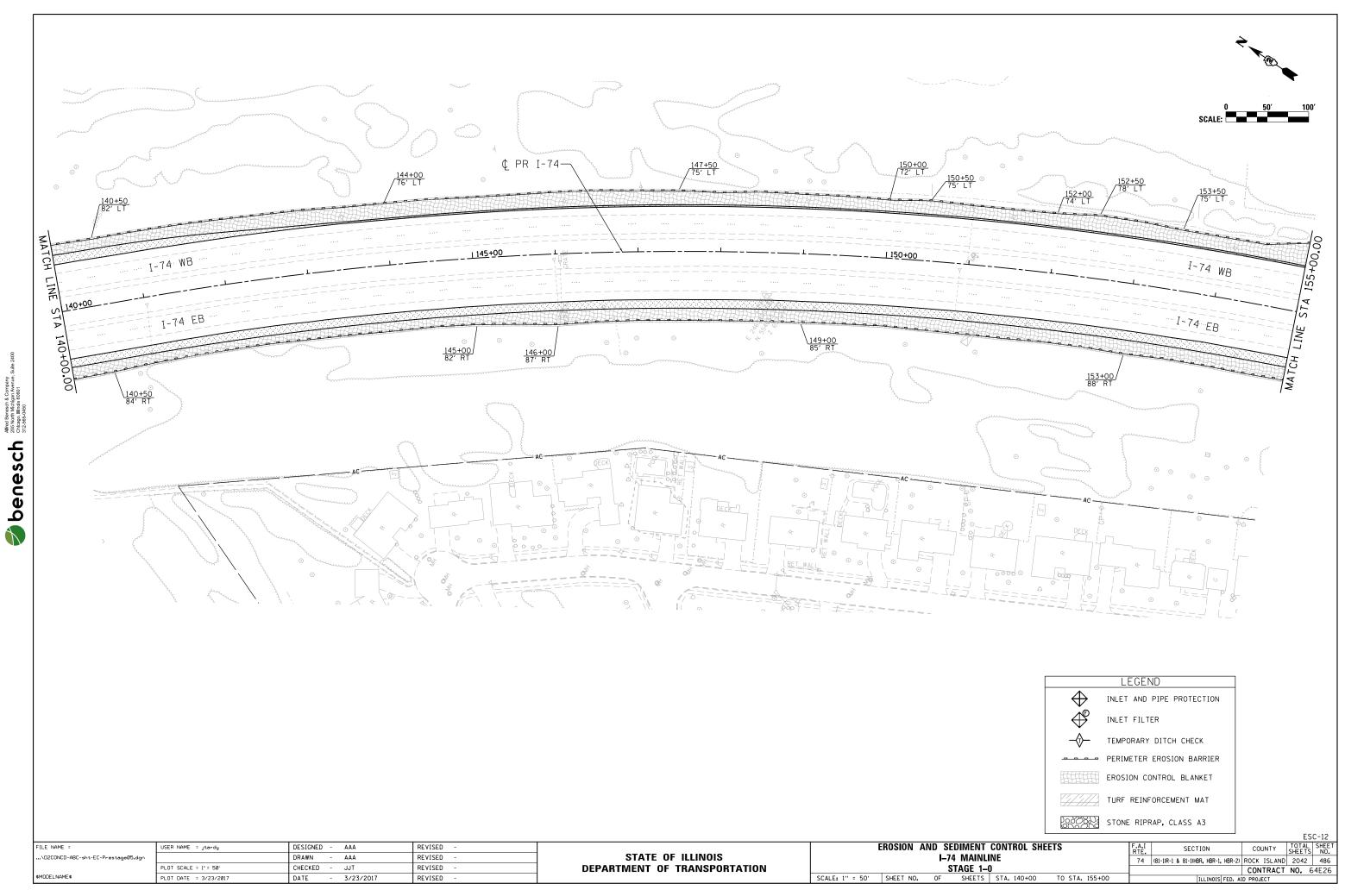
FILE NAME =	USER NAME = jtardy	DESIGNED - AAA	REVISED -		í F	EROSION A	ND SE	EDIMENT
\D2CONCD-ABC-sht-EC-Prestage03.dgn		DRAWN - AAA	REVISED -	STATE OF ILLINOIS	1		I-7	4 MAINL
	PLOT SCALE = 1" = 50'	CHECKED - JJT	REVISED -	DEPARTMENT OF TRANSPORTATION	1		S	STAGE 1-
\$MODELNAME\$	PLOT DATE = 3/23/2017	DATE - 3/23/2017	REVISED -		SCALE: 1" = 50'	SHEET NO.	OF	SHEETS

benesch and Alfred Bensert & Company 205 Michigan Alfredor Inde 6001 212-85-0450

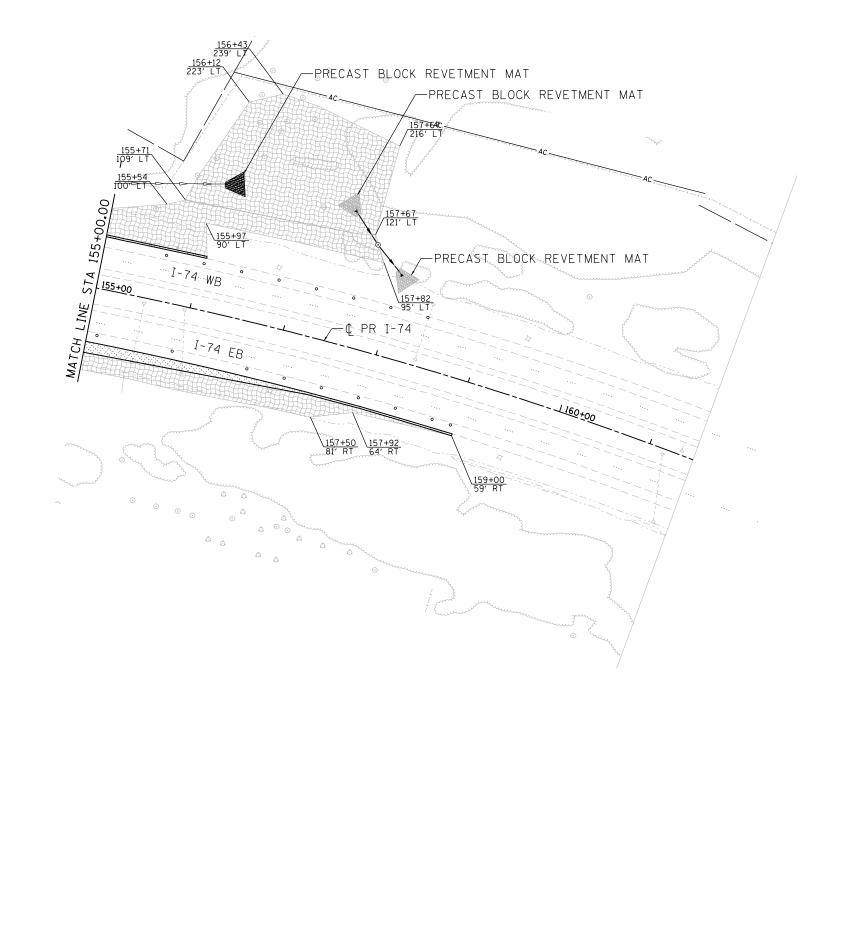


FILE NAME =	USER NAME = jtardy	DESIGNED - AAA	REVISED -		í E	EROSION ANI	D SEI	DIMENT	Ċ
\D2CONCD-ABC-sht-EC-Prestage04.dgn		DRAWN - AAA	REVISED -	STATE OF ILLINOIS	1		I-74	4 MAINL	LIN
	PLOT SCALE = 1" = 50'	CHECKED - JJT	REVISED -	DEPARTMENT OF TRANSPORTATION	1		S1	TAGE 1-	-0
\$MODELNAME\$	PLOT DATE = 3/23/2017	DATE - 3/23/2017	REVISED -		SCALE: 1" = 50'	SHEET NO.	OF	SHEETS	

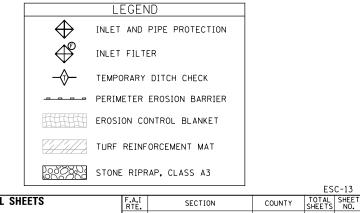
benesch Company Sta North Michigan Avenue, Suite Chage, Minch 6801 312-56-0460



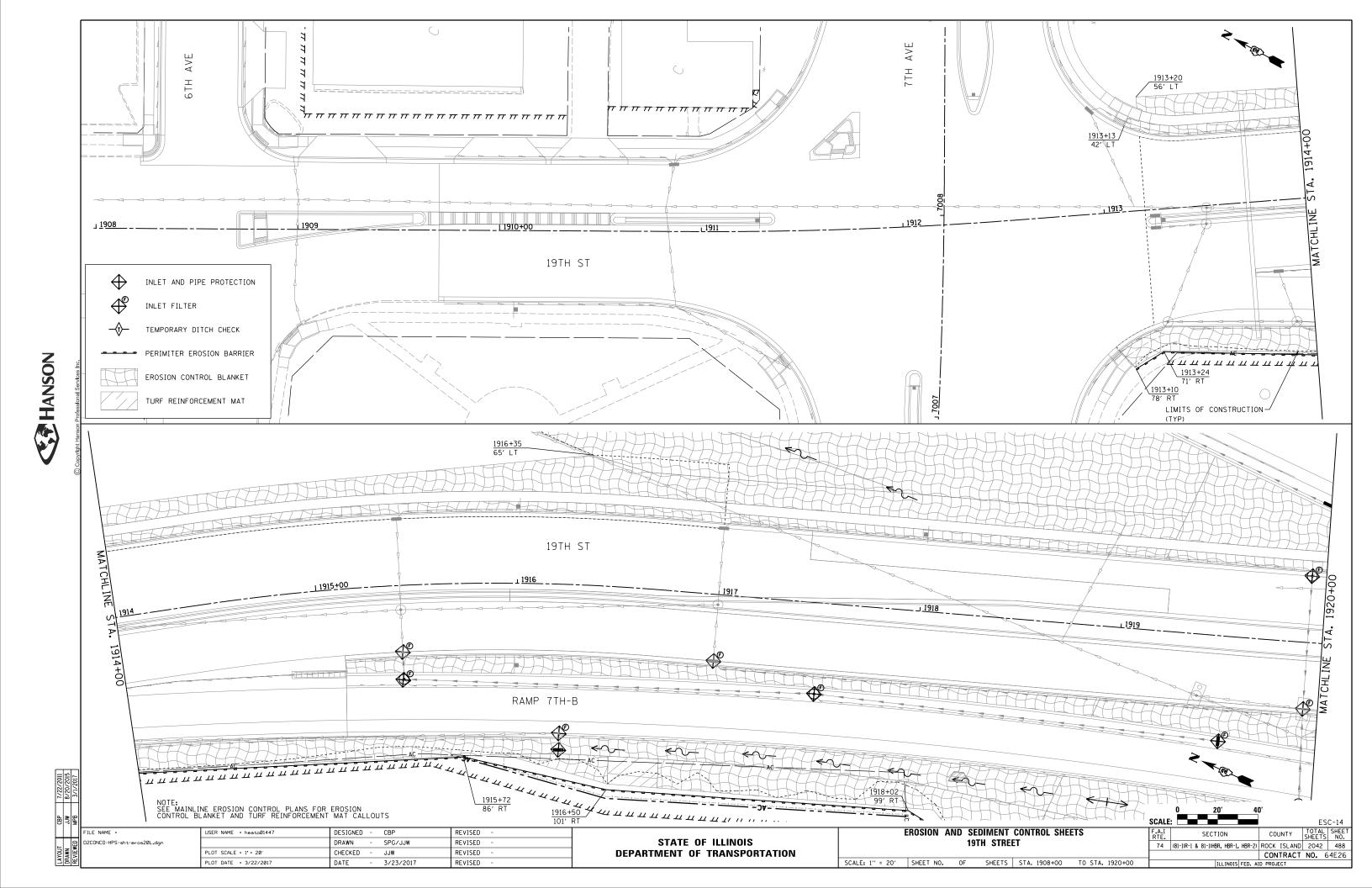
FILE NAME =	USER NAME = jtardy	DESIGNED - AAA	REVISED -		F	EROSION AND	D SEDIN	iment o
\D2CONCD-ABC-sht-EC-Prestage05.dgn		DRAWN - AAA	REVISED -	STATE OF ILLINOIS	1		I-74 N	MAINLIN
	PLOT SCALE = 1" = 50'	CHECKED - JJT	REVISED -	DEPARTMENT OF TRANSPORTATION	1		STA	AGE 1–0
\$MODELNAME\$	PLOT DATE = 3/23/2017	DATE - 3/23/2017	REVISED -		SCALE: 1" = 50'	SHEET NO. (OF S	SHEETS

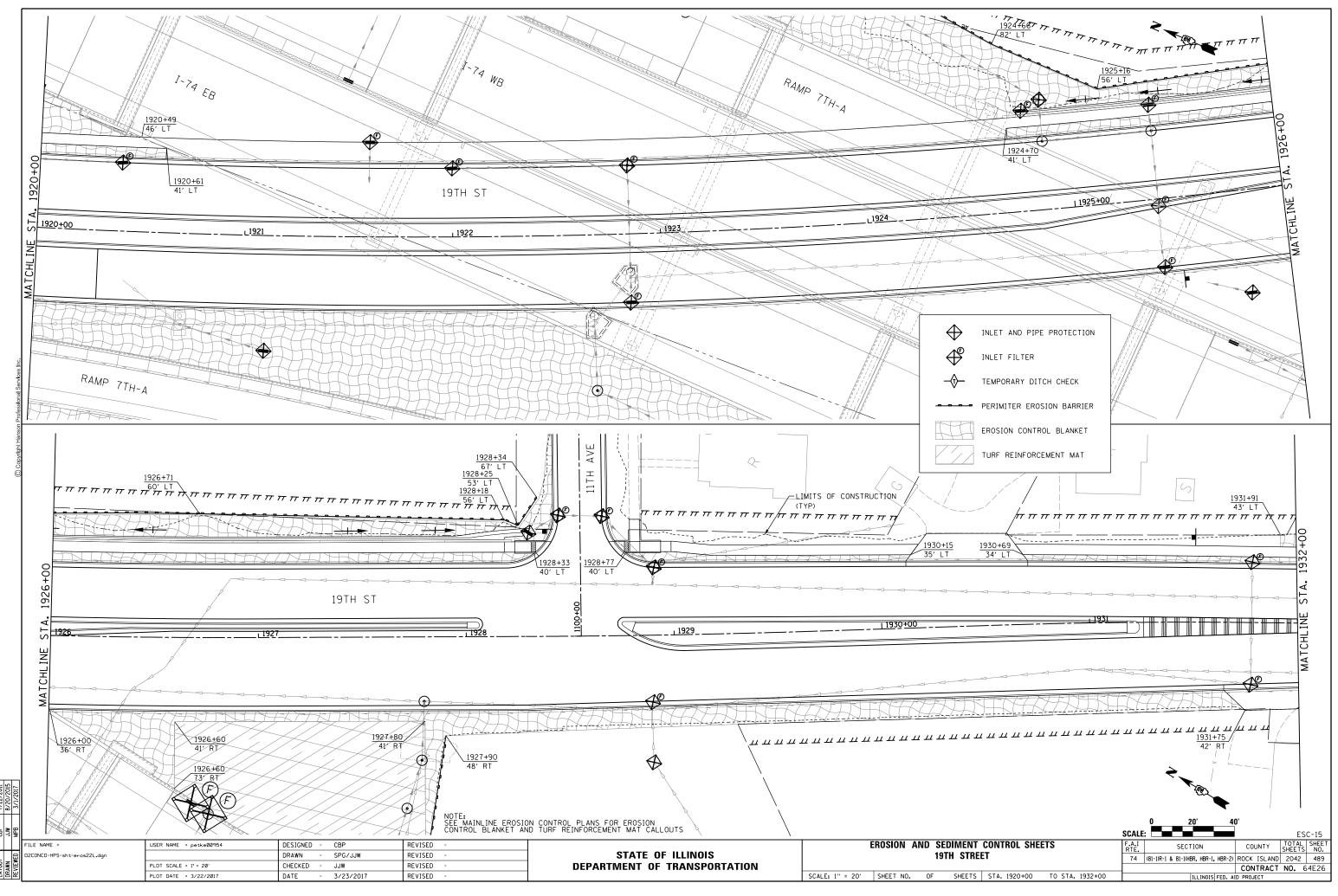


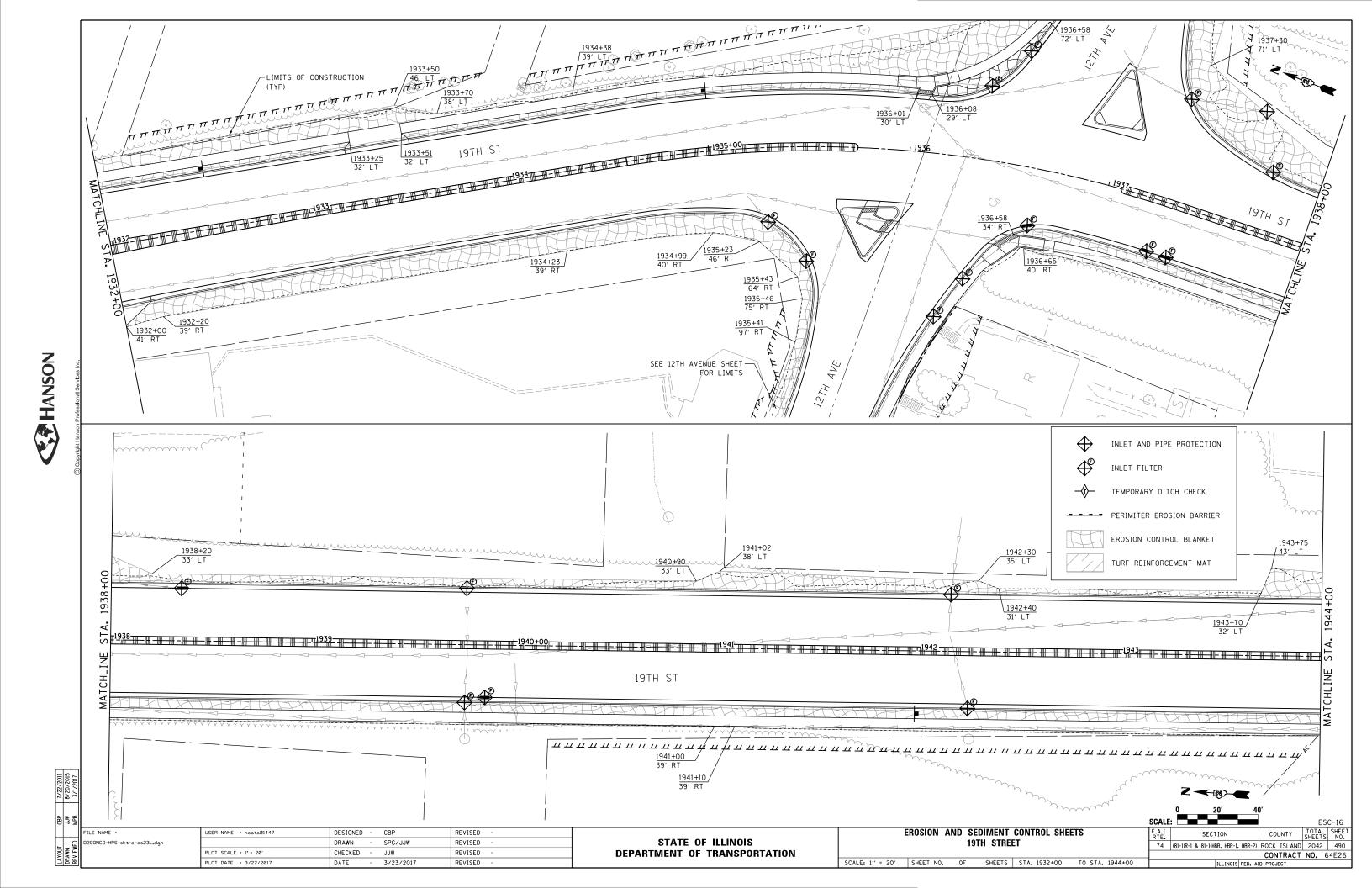
FILE NAME =	USER NAME = jtardy	DESIGNED - AAA	REVISED -		EROSION AND SEDIMENT CONTROL SHEETS	ESU-13 F.A.I SECTION COUNTY TOTAL SHEET RTE SECTION COUNTY SHEETS NO.
\D2CONCD-ABC-sht-EC-Prestage06.dgn		DRAWN - AAA	REVISED -	STATE OF ILLINOIS I–74 MAINLINE 74 (81-		74 (81-1)R-1 & 81-1(HBR, HBR-1, HBR-2) ROCK ISLAND 2042 487
	PLOT SCALE = 1" = 50'	CHECKED - JJT	REVISED -	DEPARTMENT OF TRANSPORTATION	STAGE 1–0	CONTRACT NO. 64E26
\$MODELNAME\$	PLOT DATE = 3/23/2017	DATE - 3/23/2017	REVISED -		SCALE: 1" = 50' SHEET NO. OF SHEETS STA. 155+00 TO STA. 161+00	ILLINOIS FED. AID PROJECT

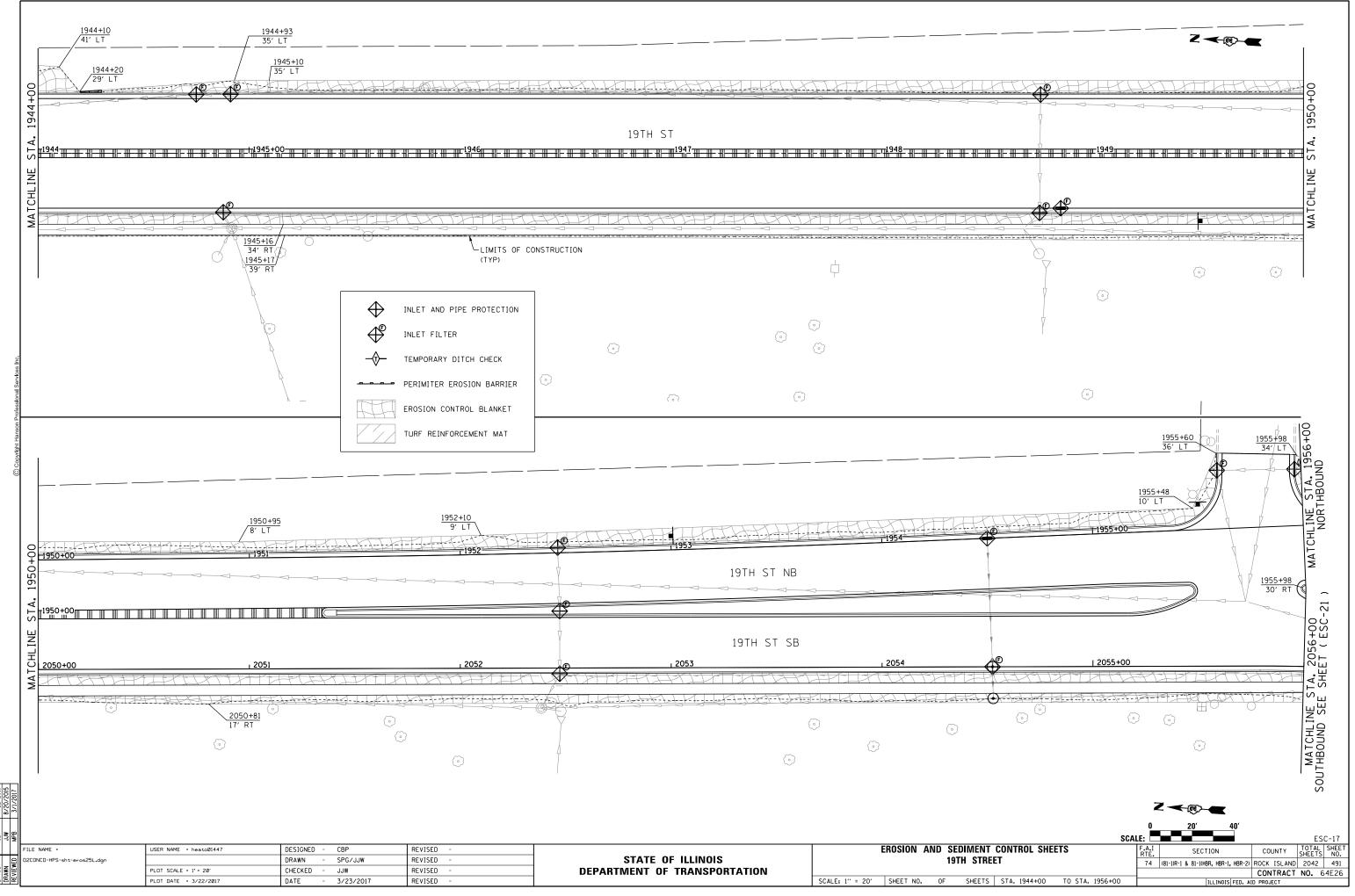


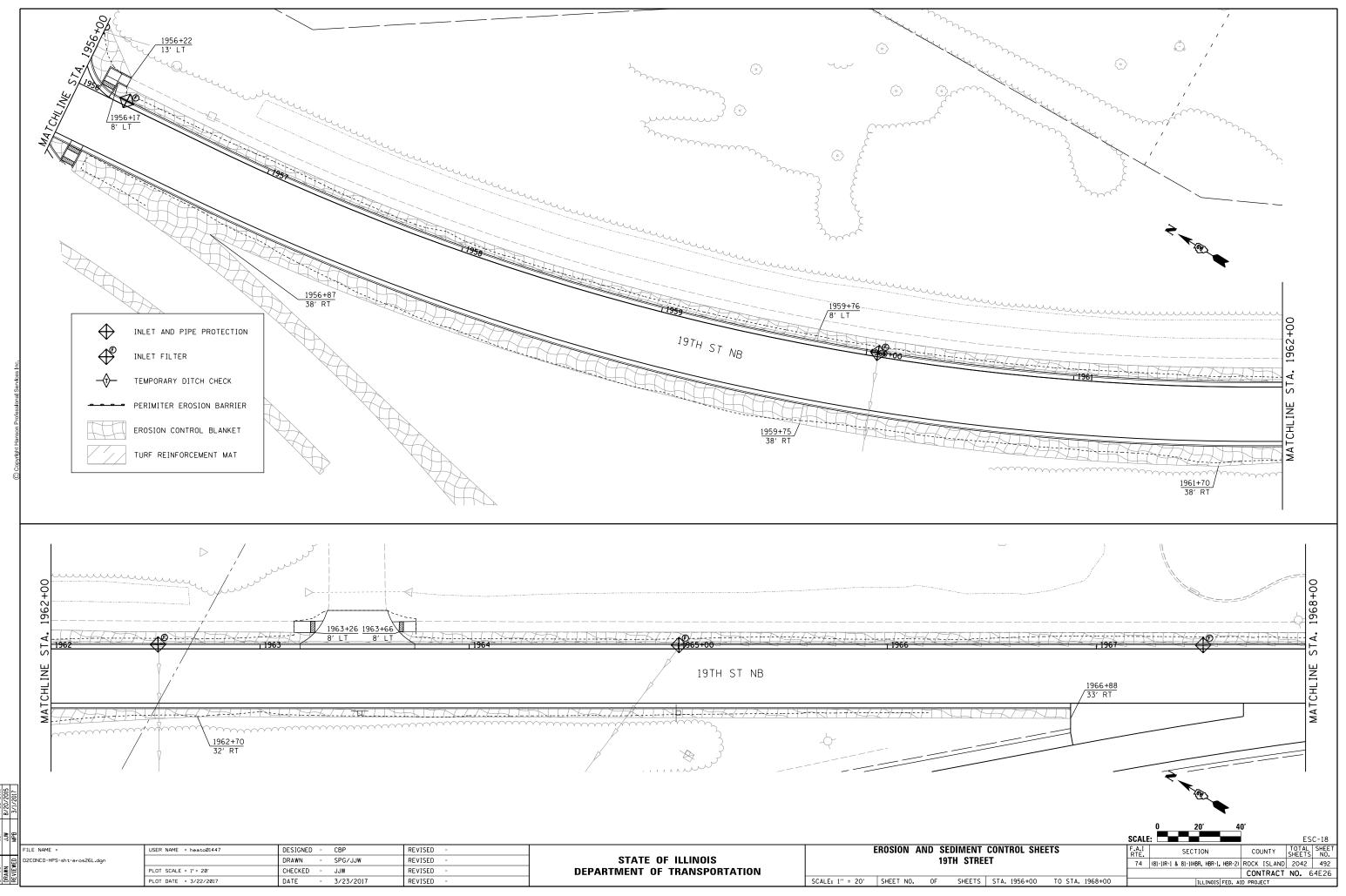
SCALE:

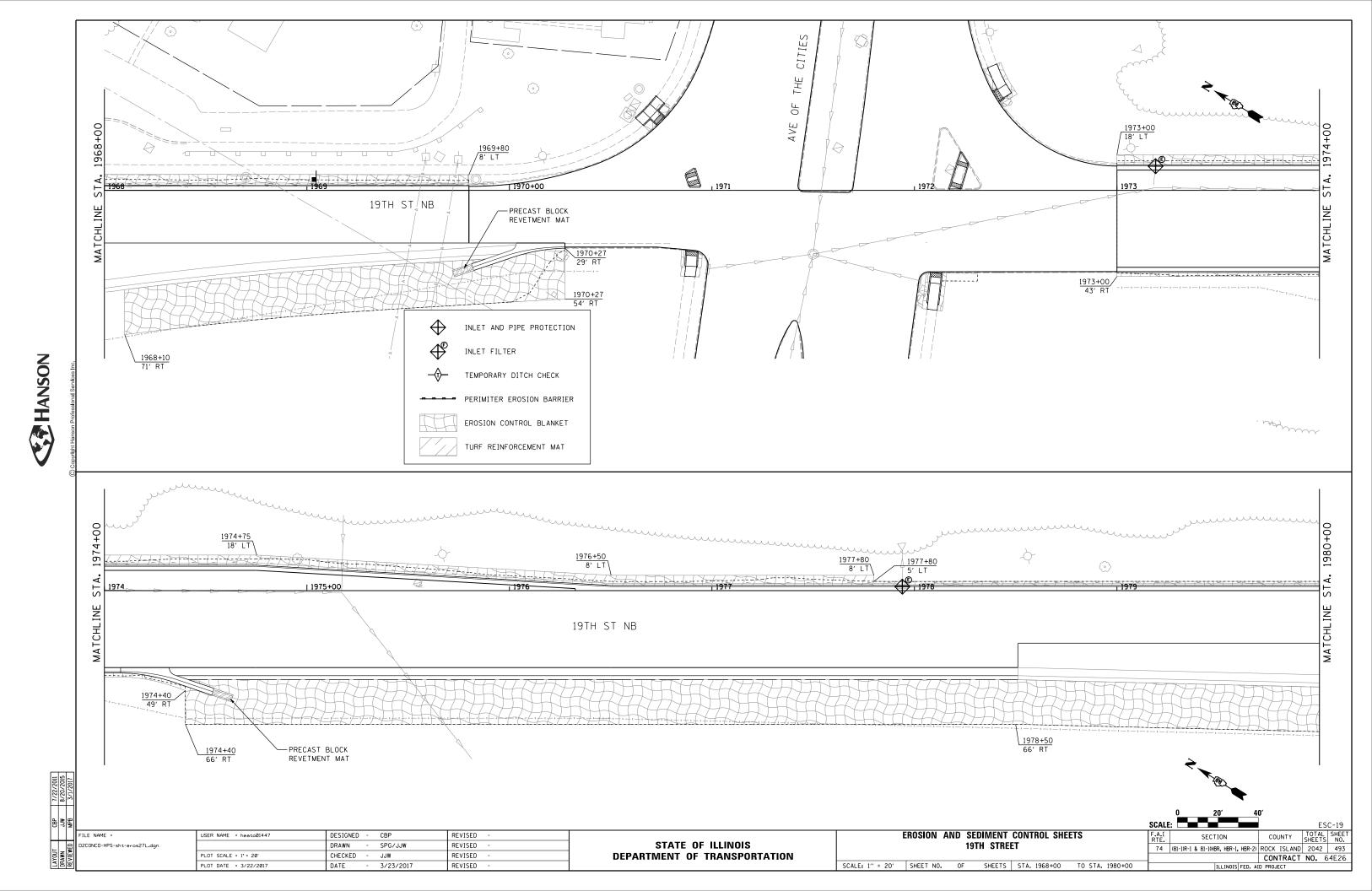


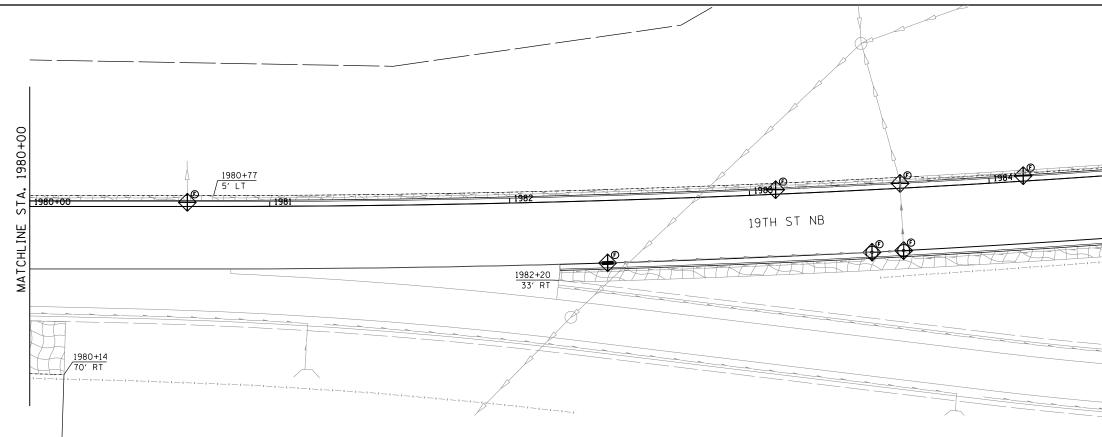




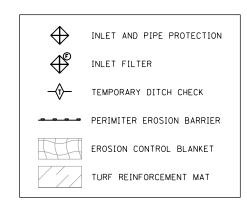









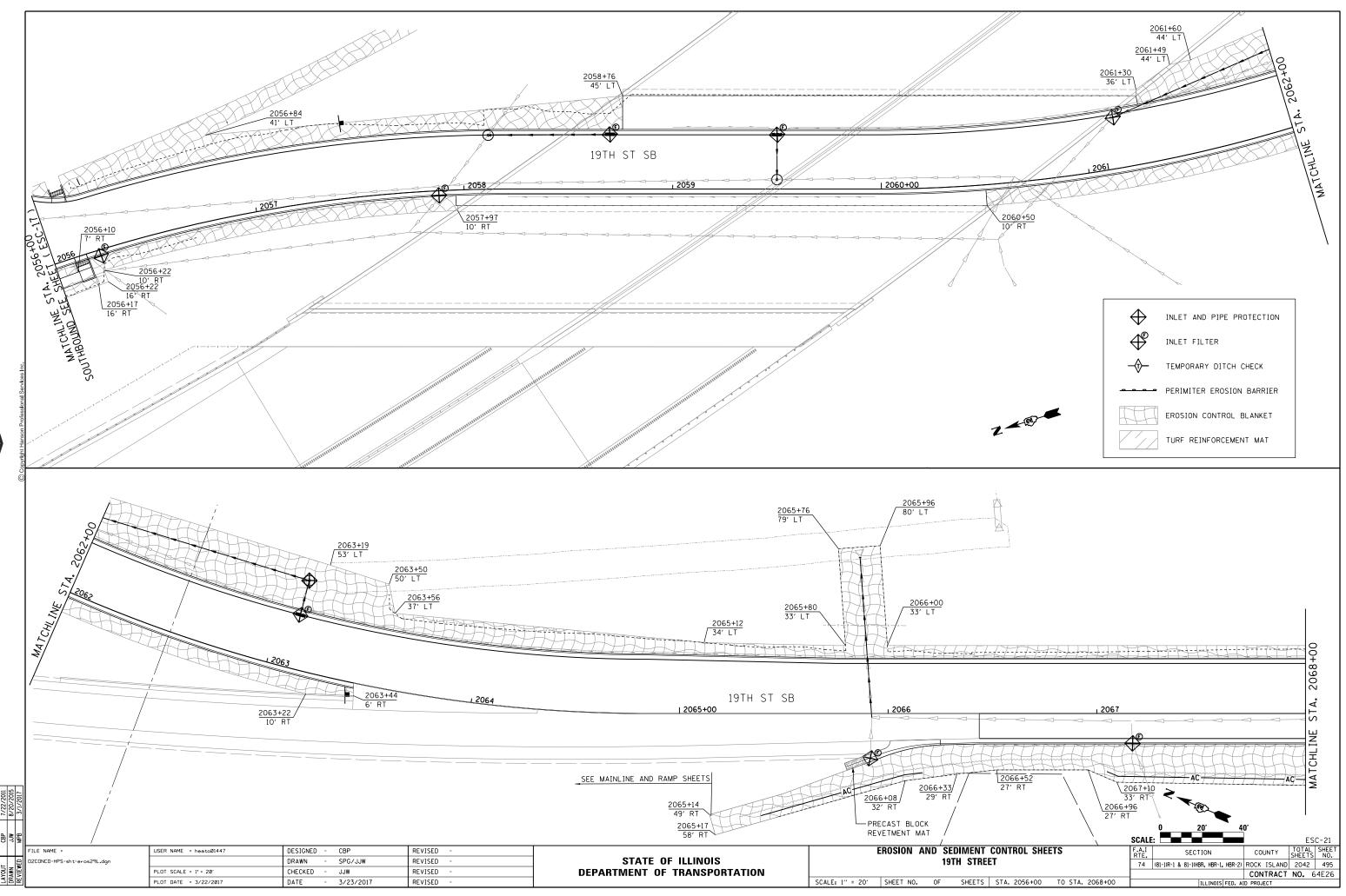
SEE MAINLINE AND RAMP SHEETS

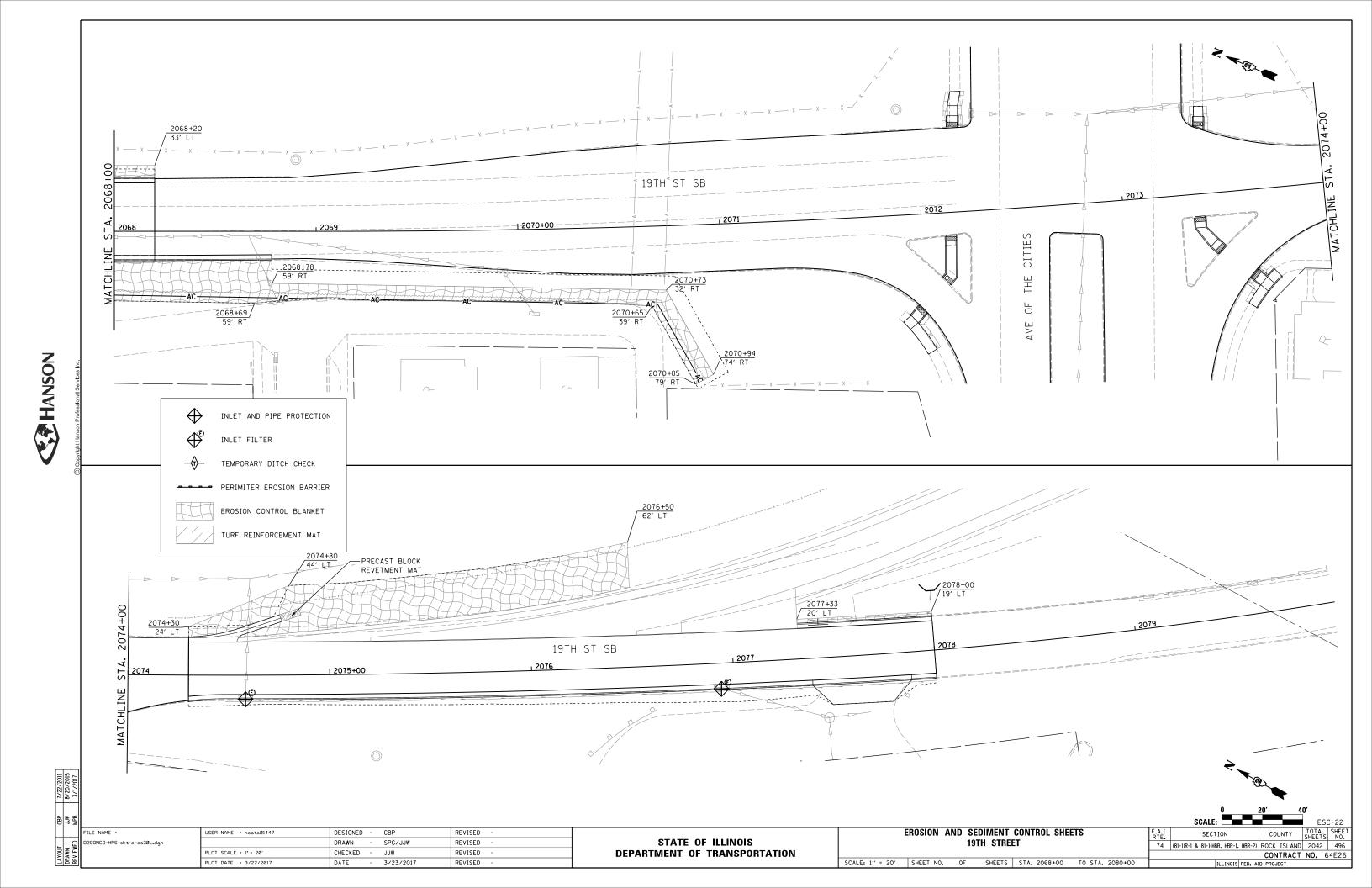


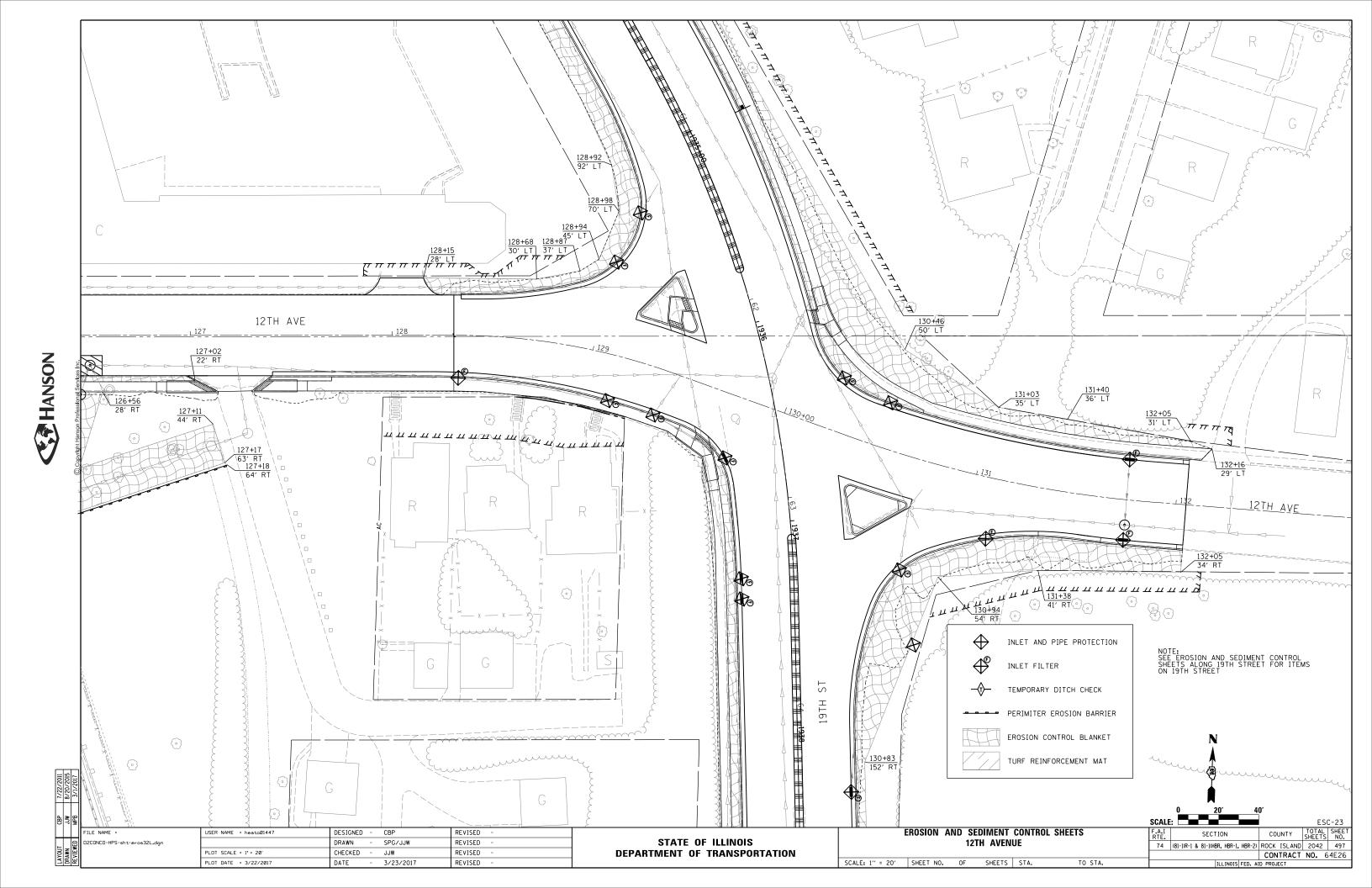
7/22/2011	8/20/2015	3/1/2017
CBP	MUL	MPB

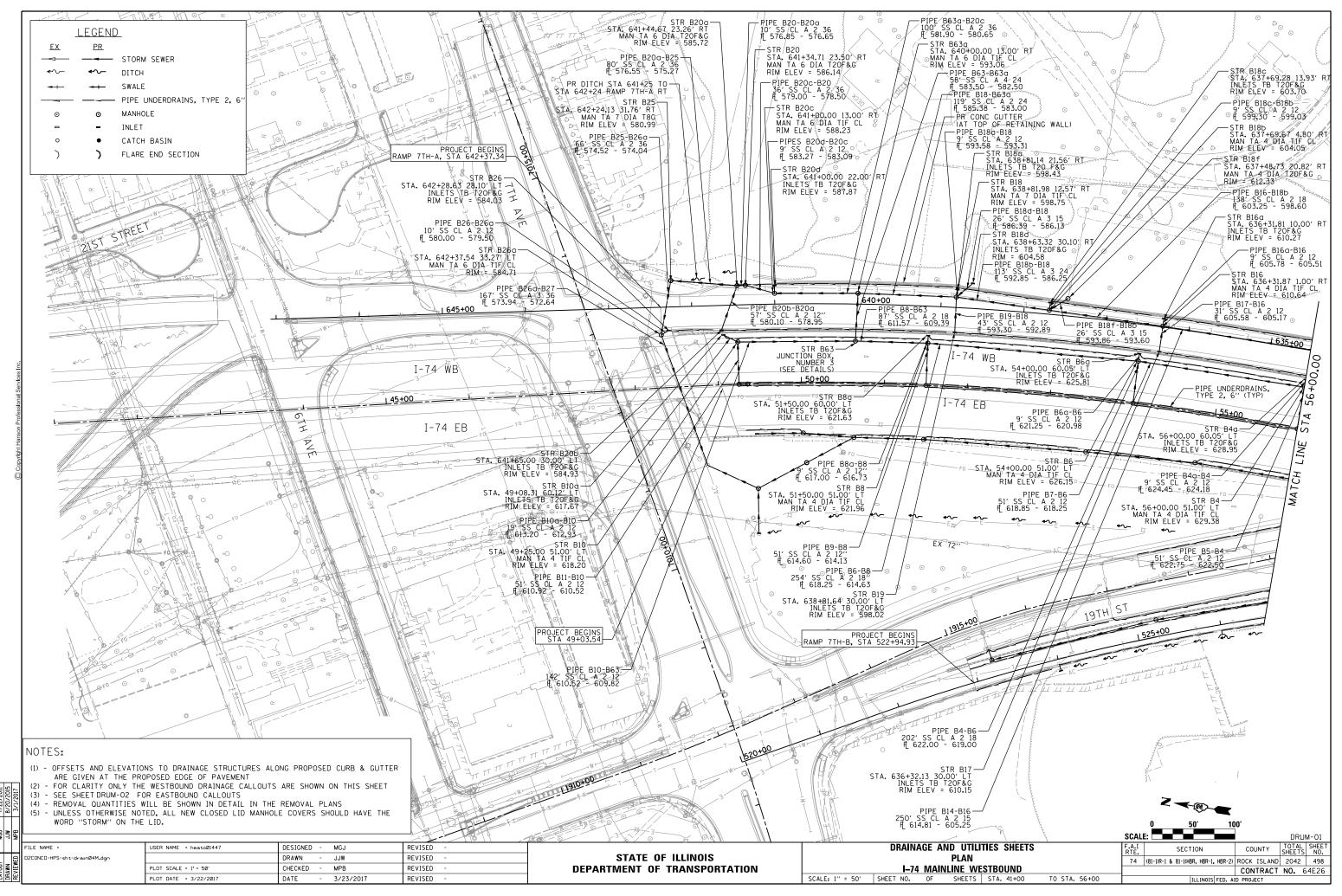
		FILE NAME =	USER NAME = heato01447	DESIGNED - CBP	REVISED -		ľ	EROSION AI	VD SE	DIMENT	C
	1991	D2CONCD-HPS-sht-eros28L.dgn		DRAWN - SPG/JJW	REVISED -	STATE OF ILLINOIS DEPARTMENT OF TRANSPORTATION	19TH STREET				έT
LAYOU DRAWN	VIEW		PLOT SCALE = 1" = 20'	CHECKED - JJW	REVISED -		L				
DR	쀹		PLOT DATE = 3/22/2017	DATE - 3/23/2017	REVISED -		SCALE: 1" = 20'	SHEET NO.	OF	SHEETS	

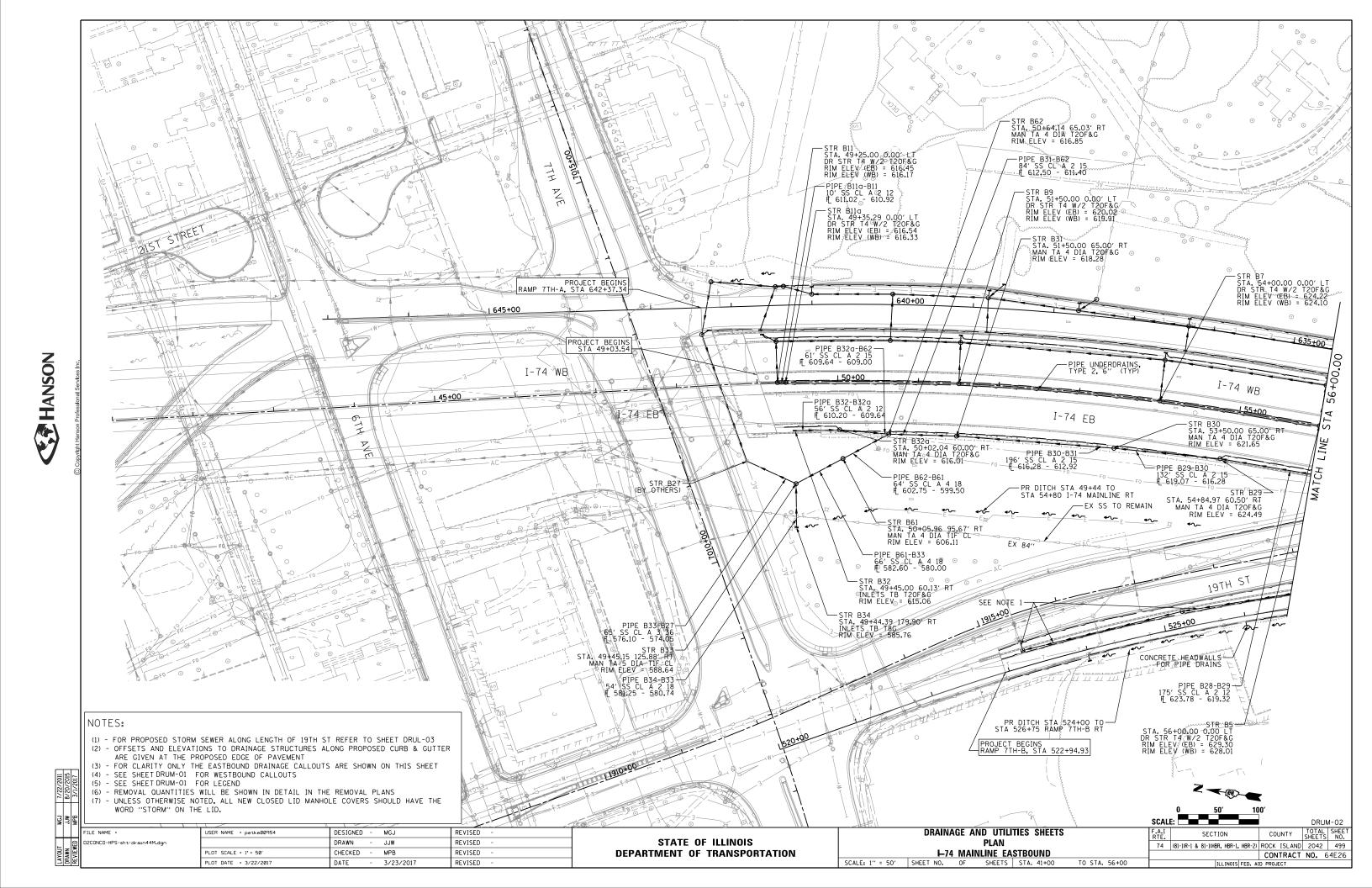


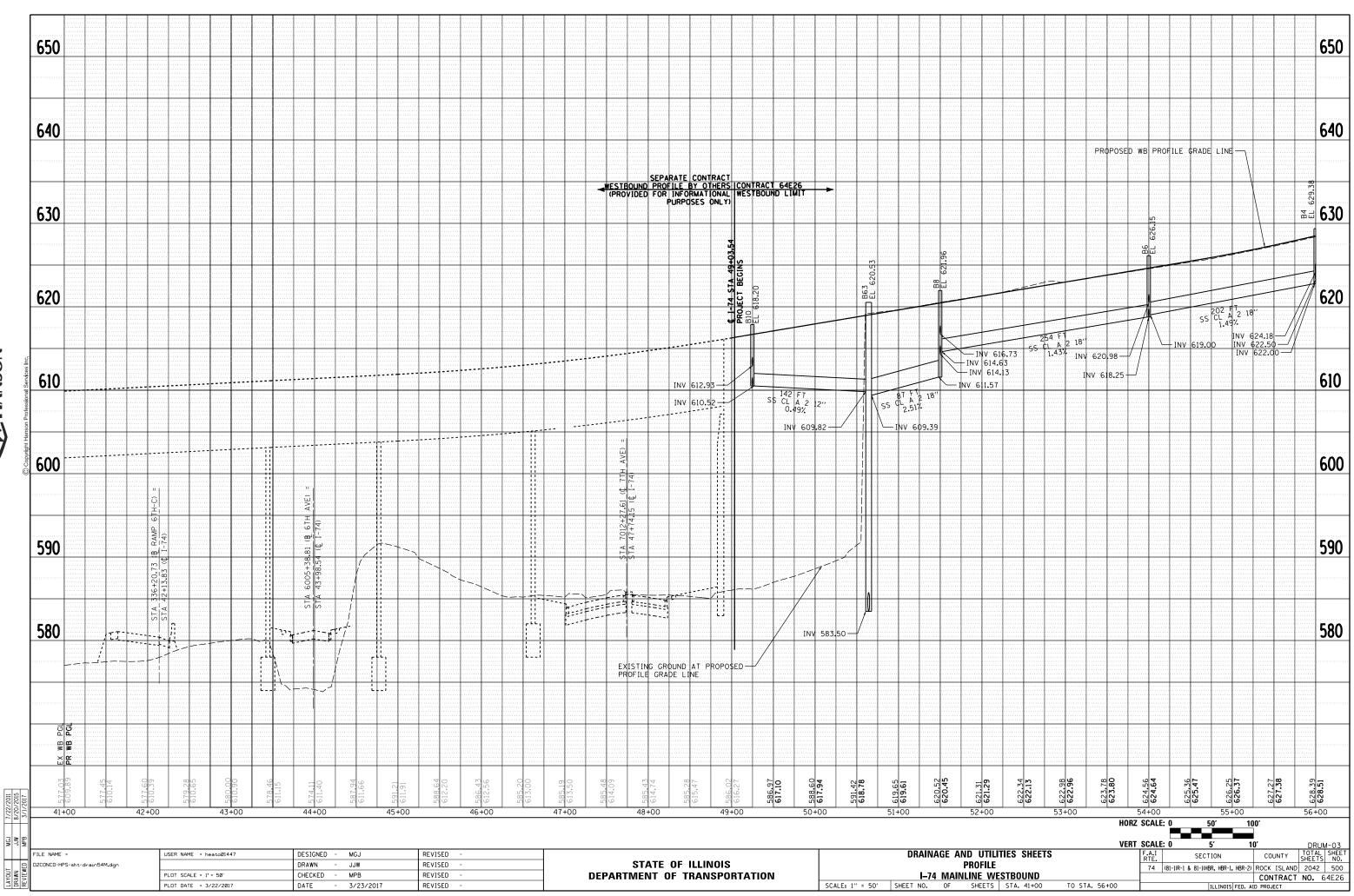












MCJ MPB