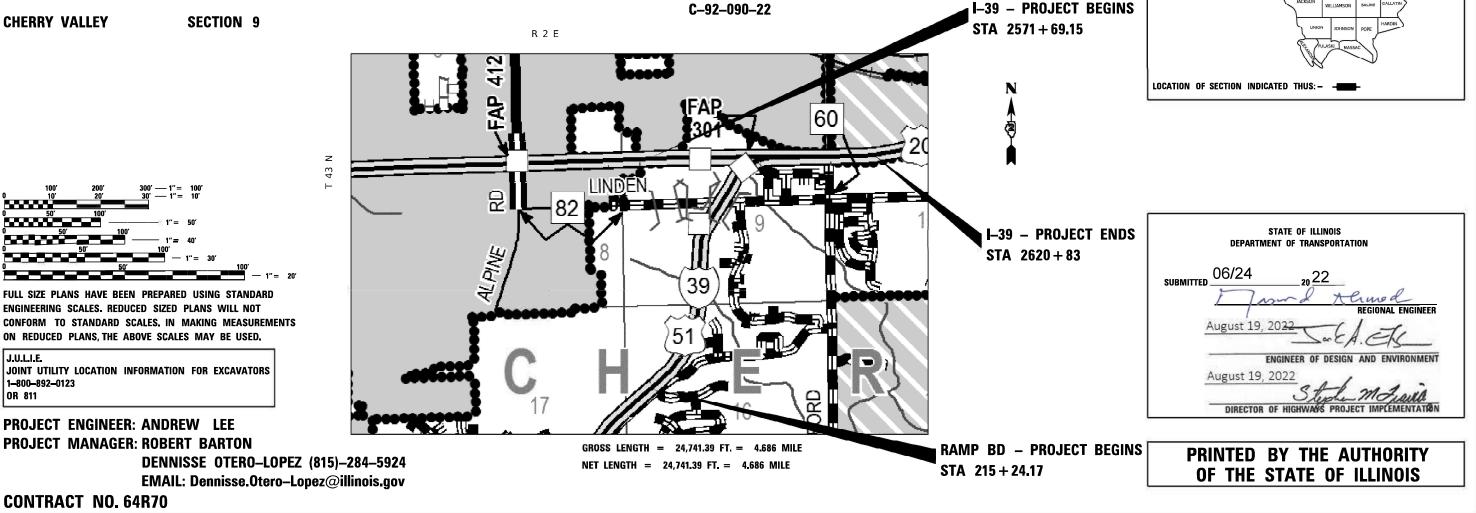
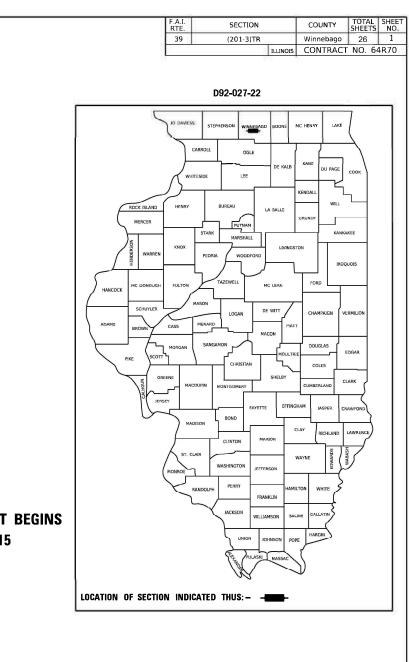


STATE OF ILLINOIS DEPARTMENT OF TRANSPORTATION

PROPOSED **HIGHWAY PLANS**

FAI ROUTE 39 (I-39/US 20) SECTION (201–3)TR **PROJECT NHPP-WPKZ(117)** WINNEBAGO COUNTY I-39 FROM 0.8 MIN OF BLACKHAWK **RD TO 0.3 MIE OF MULFORD RD &** US 20 FROM 0.6 MIW OF MULFORD





REV. 7/6/22

INDEX OF SHEETS

- 1 COVER SHEET
- 2 INDEX OF SHEETS / STATE STANDARDS
- 3 GENERAL NOTES
- 4 SUMMARY OF QUANTITIES
- 5 12 SCHEDULE OF QUANTITIES
- 13 26 TREE REMOVAL DETAILS

HIGHWAY STANDARDS

000001-08	STANDARD	SYMBOLS,	ABBREV
701001-02	OFF-ROAD	OPERATION	NS, 2L,
701006-05	OFF-ROAD	OPERATION	NS, 2L,
701011-04		MOVING OF	
701101-05	OFF-ROAD	OPERATION	IS, MULT
701106-02	OFF-ROAD	OPERATION	IS, MULT
701201-05	LANE CLOS	SURE, 2L,	2W, DA
701456-05	PARTIAL E	EXIT RAMP	CLOSUR
701901-08	TRAFFIC C	CONTROL DE	EVICES

USER NAME = Dennisse.Otero-Lopez	DESIGNED -	REVISED -								F.A.I. BTE	SECTION	COUNTY TO	JTAL SHEET	
	DRAWN -	REVISED -	STATE OF ILLINOIS		INDEX OF SHEETS & HIGHWAY STANDARDS			39	(201-3)TR	WINNEBAGO 2	26 2			
PLOT SCALE = 100.0000 / in.	CHECKED -	REVISED -	DEPARTMENT OF TRANSPORTATION					CONTRACT NO	O. 64R70					
PLOT DATE = 6/28/2022	DATE -	REVISED -		SCALE:	SHEET	OF	SHE	EETS	STA.	TO STA.	ILLINOIS FED. AID PRO/		AID PROJECT	

ABBREVIATIONS AND PATTERNS S, 2L, 2W, MORE THAN 15' AWAY S, 2L, 2W, 15' TO 24" FROM PAVEMENT EDGE ERATIONS, 2L, 2W, DAY ONLY S,MULTILANE, 15' TO 24" FROM PAVEMENT EDGE S,MULTILANE, MORE THAN 15' AWAY 2W, DAY ONLY FOR SPEEDS \geq 45 MPH CLOSURE FREEWAY / EXPRESSWAY VICES

GENERAL NOTES

The following listed utilities located within the project limits or immediately adjacent to the project construction limits are members of JULIE:

Mr. Carl Donahue	ATT Communications	Telephone	630-552-4677
Mr. Michael Norris	Buckeye Partners, LP	Petroleum	219-313-5321
Mr. Amir Mahmutagic	Com Ed Company	Electric	630-437-2212
Mr. Donald Belmore	Frontier	Telephone	815-544-6171
Mr. Héctor García	ATT	Telephone	630-573-5465
Mr. Saki Forah	Nicor Gas Co.	Gas	630-388-3019
Mr. Kyle Gruhn	RRWRD	Sewer	815-387-7400
Mr. Keith Koshinski	Comcast Cable	CATV	224-229-5432
Mr. Deven Barnhill	Windstrwam	Telephone	815-592-3395
Mr. Chuck Freeman	V. Cherry Valley	Water & Sewer	815-332-3441
Mr. Dan Galovich	Aldrige Electric	Communications	815-467-0428
Mr. Mark Thompson	Natural Gas Pipiline Co.	Pipeline	
Mr. Lance Sandy	iFiber		815-753-5798

IDOT is not a member of JULIE. If you are near any overhead lighting, intersection lighting or traffic signals, contact the IDOT Traffic Office at 815/284-5469 at least 48 hours prior to work.

Contractor shall take precautions to minimize incidental excavation of earth during tree removals. Any incidental earth removed during tree removal shall remain on site, and be utilized to fill the existing void left by the tree removal.

Per Special Provision for COMPLETION DATE PLUS WORKING DAYS, all trees shall be felled by March 31, 2023.

For the purpose of this tree removal contract 64R70, any proposed ROW/proposed easement shown on these plan sheets should be considered "not yet acquired". No work or tree removal shall take place within the proposed ROW/proposed easement lines shown on these plan sheets.

	USER NAME =	DESIGNED - Engineering Systems	REVISED -			GENER		
FILE NAME = 64R70.GN.DOCX	DRAWN - REVISED -		STATE OF ILLINOIS		AL NO	OTES		
FILE NAME = 64R70.GN.DUCX	PLOT SCALE =	CHECKED -	REVISED -	DEPARTMENT OF TRANSPORTATION		•=		• • = •
	PLOT DATE = 6/24/2022 3:17 PM	DATE - 6/24/2022 3:08 PM	REVISED -		SCALE:	SHEET NO. OF	SHEETS	STA.

ROUTE	SECTION	COUNTY	TOTAL	SHEE
ROUTE FAI 39	SECTION (201-3)TR	COUNTY Winnebago	TOTAL SHEETS 26	SHEE NO.
	SECTION (201-3)TR	COUNTY Winnebago CONTRACT NO	26	SHEE NO.

				90% FED 10% STATE
CODE NO .	ITEM	UNIT	TOTAL QUANTITY	0031 URBAN
20100110	TREE REMOVAL (6 TO 15 UNITS DIAMETER)	UNIT	2,765	2 , 765
20100210	TREE REMOVAL (OVER 15 UNITS DIAMETER)	UNIT	1,886	1,886
20100500	TREE REMOVAL, ACRES	ACRE	0.75	0.75
67100100	MOBILIZATION	L SUM	1	1
70100450	TRAFFIC CONTROL AND PROTECTION, STANCARD 701201	L SUM	1	1
70100825	TRAFFIC CONTROL AND PROTECTION, STANEARD 701456	L SUM	1	1

	USER NAME = Dennisse.Otero-Lopez	DESIGNED -	REVISED -						F.A.I. RTE	SECTION	COUNTY	TOTAL SH SHEETS	HEET NO		
		DRAWN -	REVISED -				39	(201-3)TR	WINNEBAGO	26	4				
	PLOT SCALE = 100.0000 / in	CHECKED -	REVISED -	DEPARTMENT OF TRANSPORTATION									CONTRACT	NO. 64R	.70
٩	PLOT DATE = 6/28/2022	DATE -	REVISED -		SCALE:	SHEET	OF	SHEETS	STA.	TO STA.		ILLINOIS FED	AID PROJECT		

CONSTR. CODE

,				20100110	20100210	20100500			
		NI		TREE REMOVAL	TREE REMOVAL				
	LOCATIO	N		(6 TO 15 UNITS	(OVER 15 UNITS	TREE REMOVAL,			
				DIAMETER)	DIAMETER)	ACRES			
ROAD	STATION	OFFSET	LT/RT	UNIT	UNIT	ACRE			
EX RAMP AD	47+35.7	144.81	LT	10		ACITE			
EX RAMP AD	47+38.7	248.71	LT	10					
EX RAMP AD	47+38.7	200.91		10					
EX RAMP AD	47+59.9		LT	11					
		182.29		12		0.05			
EX RAMP AD	47+71.0	235.00	LT	1.4		0.05			
EX RAMP AD	48+54.3	183.79	LT	14					
EX RAMP AD	49+56.1	301.01		12					
EX RAMP AD	49+86.8	434.59	LT	8					
EX RAMP AD	50+02.3	439.86	LT	11					
X RAMP AD	50+04.4	146.96	LT		29				
EX RAMP AD	50+15.7	387.02	LT		17				
EX RAMP AD	50+22.9	305.27	LT	8					
X RAMP AD	50+70.8	121.91	LT	9					
X RAMP AD	52+34.7	83.61	LT	9					
EX RAMP AD	54+23.1	396.85	LT		18				
EX US20	1154+32.00	213.18	RT	11					
EX US20	1154+34.37	224.69	RT	11					
EX US20	1155+15.18	213.85	RT	13					
EX US20	1155+85.12	210.70	RT		21				
EX US20	1155+85.7	231.53	RT		18				
EX RAMP DA	2563+74.5	334.28	LT	13					
EX RAMP DA	2567+00.0	470.84	LT		21				
X RAMP DA	2567+16.1	272.98	LT	11					
EX RAMP DA	2567+32.2	460.51	LT	7					
EX RAMP DA	2604+74.0	484.29	LT	6					
EX RAMP DA	2567+88.6	417.60	LT	<u> </u>	16				
EX RAMP DA	2568+65.4	352.03	LT	12	10				
EX RAMP DA	2573+82.0	63.86	RT	12	25				
EX RAMP DA	2574+11.2	93.99	RT	9	2				
EX RAMP DA	2574+11.2	89.20	RT	9					
EX RAMP DA	2574+73.8	169.13	RT	8					
EX RAMP DA	2575+17.6	65.65	RT	6					
EX RAMP DA	2575+28.3	78.47	RT	8					
X RAMP DA	2575+29.5	114.10	RT	6					
EX RAMP DA	2575+39.1	64.05	RT	12					
EX RAMP DA	2575+49.4	114.64	RT	7					
EX RAMP DA	2575+51.8	94.72	RT	6					
X RAMP DA	2575+81.6	46.14	RT	7					
X RAMP DA	2576+01.4	85.93	RT		27				
EX RAMP DA	2576+22.3	218.89	RT		19				
EX RAMP DA	2576+35.6	72.79	RT	14					
EX RAMP DA	2576+42.4	255.73	RT		16				
EX RAMP DA	2576+52.0	77.76	RT	6					
EX RAMP DA	2576+73.9	71.61	RT	6					
EX RAMP DA	2577+62.3	200.84	RT	14					
X RAMP DA	2577+62.5	110.06	RT		18				
X RAMP DA	2577+67.4	77.01	RT		27				
X RAMP DA	2578+10.5	91.47	RT		27				
X RAMP DA	2578+16.0	209.90	RT	6					
X RAMP DA	2578+56.2	280.37	RT		21				
EX RAMP DA	2578+68.8	284.31	RT		21				
EX RAMP DA	2579+88.4	129.71	RT	8	<u> </u>				
-A NAME DA	2379700.4		UBTOTAL	330	341	0.05			
		3	ODIOTAL	550	241	0.05			
I	REVISED -						F.A.I. RTE	SECTION	COUNTY S
	REVISED -		STA	TE OF ILLINOIS		SCHEDULE OF QUANTITIES	RTE. 39	(201-3)TR	
	REVISED -			T OF TRANSPORTATION				(201-2)1K	CONTRACT N

USER NAME = Dennisse.Otero-Lopez	DESIGNED -	REVISED -							F.A.I. BTE	SECTION	COUNTY	TOTAL SHEET	
	DRAWN -	REVISED -	STATE OF ILLINOIS	SCHEDULE OF QUANTITIES					39	(201-3)TR	WINNEBAGO	26 5	
PLOT SCALE = 100.0000 / in	CHECKED -	REVISED -	DEPARTMENT OF TRANSPORTATION	DEPARTMENT OF TRANSPORTATION							CONTRAC	F NO. 64R70	
PLOT DATE = 6/28/2022	DATE -	REVISED -		SCALE:	SHEET 1 O	F 8 SH	EETS	TA.	TO STA.		ILLINOIS FED. /	AID PROJECT	

				20100110	20100210	20100500
				TREE REMOVAL	TREE REMOVAL	
	LOCATIO	Ν		(6 TO 15 UNITS		TREE REMOVAL,
				DIAMETER)	(OVER 15 UNITS	ACRES
				DIAMETER)	DIAMETER)	
ROAD	STATION	OFFSET	LT/RT	UNIT	UNIT	ACRE
EX RAMP DA	2580+01.6	188.21	RT	8		
EX RAMP DA	2580+24.7	141.28	RT	12		
EX RAMP DA	2580+33.3	154.98	RT	8		
EX RAMP DA	2580+41.6	145.66	RT	6		
EX RAMP DA	2580+41.6	118.57	RT	6		
EX RAMP DA	2580+41.7	279.71	RT		26	
EX RAMP DA	2580+78.4	163.76	RT	8		
EX RAMP DA	2580+94.8	72.48	RT	7	1.0	
EX RAMP DA EX RAMP DA	2580+97.4 2581+10.4	32.17 242.97	RT RT	6	18	
EX RAMP DA	2581+34.9	52.82	RT	9		
EX RAMP DA	2581+49.7	82.47	RT	7		
EX RAMP DA	2581+51.7	122.29	RT	,	23	
EX RAMP DA	2582+13.2	67.15	RT	8		
EX RAMP DA	2582+74.9	150.01	RT	17		
EX RAMP DA	2583+84.0	112.52	RT	9		
EX RAMP DA	2584+53.1	160.42	RT	8		
EX RAMP DA	2584+93.0	152.85	RT	9		
EX RAMP DA	2585+05.7	155.02	RT	9		
EX RAMP DA	2585+17.8	176.46	RT	9		
EX RAMP DA	2585+33.6	141.62	RT	12		
EX RAMP DA	2585+42.5	138.41	RT	8		
EX RAMP DA	2586+08.8	121.52	RT		16	
EX RAMP DA	2586+77.9	103.22	RT	10		
EX RAMP DA	2586+78.8	100.41	RT		16	
EX RAMP DA	2587+63.7	87.04	RT		16	
EX RAMP DA EX RAMP DA	2587+99.5 2589+26.9	<u>124.27</u> 109.73	RT RT	8	24	
EX RAMP DA	2589+32.8	105.90	RT	8		
EX RAMP DA	2591+22.6	293.94	RT	0	27	
EX RAMP DA		297.68	RT	6		
EX RAMP DA	2591+94.0	68.94	RT	Ŭ	19	
EX RAMP DA	2593+77.0	47.74	RT		17	
EX RAMP DA	2593+93.7	247.35	RT		16	
EX RAMP DA	2594+00.6	239.36	RT	8		
EX RAMP DA	2594+60.3	55.08	RT		16	
EX RAMP DA	2594+61.4	80.92	RT	6		
EX RAMP DA	2595+68.8	296.40	RT		28	
EX I-39	2604+00	110.00	RT			0.22
EX RAMP BD	26+50.0	70.00	RT			0.33
EX RAMP BD	18+65.0	72.0	RT			0.02
EX RAMP BD	16+00.0	64.0	RT			0.04
EX I-39	2619+81.5	109.5	RT		22	
PR LINDEN	92+38.8	35.7	RT	8		
PR LINDEN	93+08.0	31.1	RT		33	
PR LINDEN	93+31.3	28.7	RT		36	
PR LINDEN	94+04.8	46.6	RT		10	
PR LINDEN	94+20.4	47.9	RT		18	
PR LINDEN PR LINDEN	95+92.4 96+31.3	69.9 67.5	RT	1 /	20	
PR LINDEN	96+31.3	<u> </u>	RT RT	14		
PR LINDEN	98+32.4 99+42.7	80.2	RT	8		
PR LINDEN	101+03.3	63.0	RT	9		
			UBTOTAL	1222	401	0.61
	REVISED -					
	REVISED -			TE OF ILLINOIS		SCHEDULE OF QUANTITIES
	REVISED - REVISED -	DEF	ARTMEN	IT OF TRANSPORTATION	SCALE: SHEET	2 OF 8 SHEETS STA.
-	NEVIDED -				JCALE: SHEET	2 ULU SHEETS STA.

USER NAME = Dennisse.Otero-Lopez	DESIGNED -	REVISED -					
	DRAWN -	REVISED -	STATE OF ILLINOIS		SC	HEDULE	OF QUA
PLOT SCALE = 100.0000 / in	CHECKED -	REVISED -	DEPARTMENT OF TRANSPORTATION				
PLOT DATE = 6/28/2022	DATE -	REVISED -		SCALE:	SHEET 2	OF 8	SHEETS

							· · · · · · · · · · · · · · · · · · ·	
				20100110	20100210	20100500		
	LOCATION	1		TREE REMOVAL (6 TO 15 UNITS DIAMETER)	TREE REMOVAL (OVER 15 UNITS DIAMETER)	TREE REMOVAL, ACRES		
ROAD	STATION	OFFSET	LT/RT	UNIT	UNIT	ACRE		
PR LINDEN	101+11.6	67.4	RT	6		ACILE		
PR LINDEN	101+17.5	66.4	RT	6				
PR LINDEN	101+67.6	43.8	RT	9				
PR LINDEN	103+10.8	58.2	RT	8				
PR LINDEN	103+58.9	44.2	LT	10				
PR LINDEN	104+28.2	49.6	LT	17				
PR LINDEN	105+10.4	51.4	LT	7				
PR LINDEN	105+17.8	51.6	RT	6	· · · · · · · · · · · · · · · · · · ·			
PR LINDEN	105+69.8	54.1	RT	6				
EX RAMP BD	32+03.1	54.3	RT	12				
EX RAMP BD	32+03.3	54.2	RT	14				
EX RAMP BD	32+04.6	53.7	RT	8				
EX RAMP BD	32+35.0	57.1	RT		16			
EX RAMP BD	32+46.9	50.4	RT	7				
EX RAMP BD	32+49.5	50.3	RT		17			
EX RAMP BD	32+77.0	53.7	RT		27			
EX RAMP BD	33+41.8	56.2	RT		27			
EX RAMP BD	33+56.7	58.1	RT		30			
EX RAMP BD	33+67.5	57.2	RT	15				
EX RAMP BD	35+58.5	48.3	RT		22			
EX RAMP BD	35+58.9	48.5	RT		22			
EX RAMP BD	35+67.9	65.0	RT	6				
EX RAMP BD	35+69.8	61.4	RT	7				
EX RAMP BD	35+70.9	62.2	RT	7				
EX RAMP BD	35+71.1	62.7	RT	6				
EX RAMP BD EX RAMP BD	35+96.9	37.6	RT	/	24			
EX RAMP BD	36+39.9 36+48.7	47.6 47.8	RT RT	10	24			
EX RAMP BD	36+69.4	47.8	RT	15				
EX RAMP BD	36+75.2	48.1	RT	14				
EX RAMP BD	37+00.8	56.9	RT	<u> </u>	36			
EX RAMP BD	37+24.5	50.5	RT	6				
EX RAMP BD	37+56.5	67.0	RT	-	24			
EX RAMP BD	37+57.8	54.0	RT	13				
EX RAMP BD	37+78.8	77.4	RT	14				
EX RAMP BD	37+86.2	57.2	RT		28			
EX RAMP BD	38+38.6	67.8	RT		22			
EX RAMP BD	38+44.3	65.9	RT		20			
EX RAMP BD	38+53.1	68.5	RT		22			
EX RAMP BD	38+53.7	64.4	RT		18			
EX RAMP BD	39+01.9	79.1	RT	15				
EX RAMP BD	39+29.2	79.0	RT		19			
EX RAMP BD	40+44.6	63.0	RT	6				
EX RAMP BD	40+71.7	90.4	RT		24			
EX RAMP BD	40+83.8	100.3	RT	6				
EX RAMP BD	40+84.9	99.3	RT	6				
EX RAMP BD EX RAMP BD	<u>41+18.8</u> 41+20.7	61.8 107.4	RT RT	12	20			
EX RAMP BD	41+20.7	49.8	RT	6	20			
EX RAMP BD	42+45.3	91.0	RT	12				
EX RAMP BD	42+74.9	47.3	RT	12				
EX RAMP BD	43+43.8	95.3	RT	10				
EX RAMP BD	43+69.0	55.3	RT	12				
EX RAMP BD	43+95.8	64.1	RT		23			
			SUBTOTAL	331	441	0		
	REVISED -		0.7.4				F.A.I. RTE. SECTION	
-	REVISED - REVISED - REVISED -			TE OF ILLINOIS T OF TRANSPORTATION		SCHEDULE OF QUANTITIES	F.A.I. SECTION RTE. 39 (201-3)TR	COUNTY TO SHE WINNEBAGO 2 CONTRACT NC

USER NAME = Dennisse.Otero-Lopez	DESIGNED - DRAWN -	REVISED - REVISED -	STATE OF ILLINOIS		SCH	IEDULE	OF QU	A
PLOT SCALE = 100.0000 / in. PLOT DATE = 6/28/2022	CHECKED - DATE -	REVISED - REVISED -	DEPARTMENT OF TRANSPORTATION	SCALE:	SHEET 3	OF 8	SHEETS	Ī

				20100110	20100210	20100500]	
				20100110	20100210	20100300	1	
							1	
	LOCATIO	N		TREE REMOVAL	TREE REMOVAL	TREE REMOVAL,		
	200/11/0			(6 TO 15 UNITS	(OVER 15 UNITS	ACRES		
				DIAMETER)	DIAMETER)			
ROAD	STATION	OFFSET	LT/RT	UNIT	UN I T	ACRE	-	
EX RAMP BD		55.8	RT	8			1	
EX RAMP BD		29.2	RT	8			1	
EX RAMP BD	44+24.9	97.0	RT	6]	
EX RAMP BD		43.4	RT		19			
EX RAMP BD		114.1	RT		24		_	
EX RAMP BD		108.7	RT	6			-	
EX RAMP BD		114.9	RT	12	20		-	
EX RAMP BD EX RAMP BD		115.4	RT RT	13	18		-	
EX RAMP BD		111.6 62.1	RT	15	10		1	
EX RAMP BD		109.6	RT	10	<u> </u>		1	
EX RAMP BD		93.1	RT	8			1	
EX RAMP BD		105.3	RT		22		1	
EX RAMP BD		48.5	RT	13			1	
EX RAMP BD	45+99.4	89.3	RT	11]	
EX RAMP BD		112.1	RT		21			
EX RAMP BD		104.7	RT	6			4	
EX RAMP BD		96.8	RT	6			4	
EX RAMP BD		69.6	RT	15			4	
EX RAMP BD		112.1	RT	0	23		4	
EX RAMP BD		83.1	RT RT	8			4	
EX RAMP BD EX RAMP BD		79.5 114.9	RT	13	16		1	
EX RAMP BD		107.0	RT	6	10		1	
EX RAMP BD		117.3	RT	0	16		1	
EX RAMP BD		80.2	RT	6			1	
EX RAMP BD		80.9	RT	11			1	
EX RAMP BD		116.6	RT		19]	
EX RAMP BD	48+60.6	124.1	RT		18]	
EX RAMP BD		49.3	RT	7			-	
EX RAMP BD		110.3	RT	12			4	
EX RAMP BD		43.5	RT	13			4	
EX RAMP BD		129.7	RT	13			-	
EX RAMP BD EX RAMP BD		123.1 93.5	RT RT	/	18		1	
EX RAMP BD		125.4	RT		21		1	
EX RAMP BD		133.3	RT		38		1	
EX RAMP BD		139.5	RT	12			1	
EX RAMP BD		72.7	RT	9			1	
EX RAMP BD	50+05.0	49.7	RT		15]	
EX RAMP BD		42.3	RT	7			1	
EX RAMP BD		124.4	RT		20		1	
EX RAMP BD		118.2	RT		25		4	
EX RAMP BD		85.2	RT	8			4	
EX RAMP BD		33.6	RT	0	20		4	
EX RAMP BD EX RAMP BD		84.2 46.1	RT RT	8			-	
EX RAMP BD		46.1	RT	8			1	
EX RAMP BD		82.4	RT	13			1	
EX RAMP BD		108.6	RT	14			1	
EX RAMP BD		129.3	RT	12			1	
EX RAMP BD		87.9	RT	8	<u> </u>		1	
EX RAMP BD		82.9	RT	8			1	
EX RAMP BD		87.4	RT	8]	
			SUBTOTAL	347	373	0]	
_	REVISED						FALL GEORGE	00000000
	REVISED - REVISED -		STA	TE OF ILLINOIS		SCHEDULE OF QUANTITIES	F.A.I. SECTION 39 (201-3)TR	COUNTY
-		DI		TE OF ILLINOIS T OF TRANSPORTATION	SCALE: SHEET		39 (201-3)TR	COUNTY WINNEBAGO CONTRAC FED. AID PROJECT

USER NAME = Dennisse.Otero-Lopez	DESIGNED -	REVISED -						
	DRAWN -	REVISED -	STATE OF ILLINOIS			HEDULE	E OF 0	ιUA
PLOT SCALE = 100.0000 / in.	CHECKED -	REVISED -	DEPARTMENT OF TRANSPORTATION					
PLOT DATE = 6/28/2022	DATE -	REVISED -		SCALE:	SHEET 4	OF 8	SHEE	٢S

				20100110	20100210	20100500				
	LOCATION			TREE REMOVAL (6 TO 15 UNITS DIAMETER)	TREE REMOVAL (OVER 15 UNITS DIAMETER)	TREE REMOVAL, ACRES				
ROAD	STATION	OFFSET	LT/RT	UNIT	UNIT	ACRE				
EX RAMP BD	50+54.4	92.8	RT	8						
EX RAMP BD	50+56.5	78.3	RT	6						
EX RAMP BD	50+59.5	93.8	RT	14			_			
EX RAMP BD	50+65.5	90.1	RT	14						
EX RAMP BD	50+68.8	95.9	RT	9						
EX RAMP BD	50+78.5	112.5	RT	13						
EX RAMP BD	50+79.9	104.0	RT	8						
EX RAMP BD	50+88.0	97.5	RT	12						
EX RAMP BD	50+94.9	87.8	RT		17					
EX RAMP BD	55+15.3	124.4	RT	7						
EX RAMP BD	55+18.0	127.3	RT	8						
EX RAMP BD	55+24.4	132.0	RT	6			_			
EX RAMP BD	55+45.0	132.0	RT	10			_			
EX RAMP BD	55+52.4	132.1	RT	10			_			
EX RAMP BD	56+41.4	159.9	RT	6			4			
EX RAMP BD	56+44.2	177.8	RT	6			4			
EX RAMP BD	56+47.7	183.2	RT	8			_			
EX RAMP BD	57+85.3	457.0	RT	14			_			
EX RAMP BD	58+75.8	252.1	RT	11			_			
EX RAMP BD	64+51.6	237.5	RT	9			_			
EX RAMP BD	65+54.9	51.2	RT	9			_			
EX RAMP BD	66+09.4	117.6	RT		22		_			
EX RAMP BD	66+16.7	180.8	RT	10			_			
EX RAMP BD	66+82.9	249.8	RT		17		_			
EX RAMP BD	68+58.4	72.6	RT	9			_			
EX RAMP BD	68+79.2	79.9	RT		16		_			
EX RAMP BD	69+00.2	82.2	RT	11	1.0		_			
EX RAMP BD	69+37.8	74.3	RT	7	18		_			
EX RAMP BD	69+52.3	40.7	RT	7			-			
EX RAMP BD	69+73.5	68.5	RT RT		22		-			
EX RAMP BD EX RAMP BD	<u>69+97.2</u> 70+87.9	43.1	RT	12	17		_			
EX RAMP BD	71+55.7	46.9 44.0	RT	9			-			
EX RAMP BD	72+25.2	64.1	RT				-			
EX RAMP BD	72+90.5	29.8	RT	12			-			
EX RAMP BD	73+17.2	35.3	RT	7			-			
EX RAMP BD	78+46.0	123.2		6	<u> </u>		-			
EX RAMP BD	78+48.9	190.3	RT	9			1			
EX RAMP BD	79+09.5	120.1	LT	9			1			
EX RAMP BD	81+28.4	54.5	RT	9			1			
EX RAMP BD	81+41.8	144.9	LT	6			1			
EX RAMP BD	81+56.6	60.3	RT	9			1			
EX RAMP BD	81+58.9	192.8	LT	6			1			
EX RAMP BD	81+69.5	43.5	RT	7			1			
EX RAMP BD	81+77.7	52.5	RT	14			1			
EX RAMP BD	82+12.4	91.4	RT	8			7			
EX RAMP BD	82+22.1	86.8	RT	9						
EX RAMP BD	82+33.0	94.9	RT	9						
EX RAMP BD	82+56.8	43.5	RT	6						
EX RAMP BD	82+57.6	91.1	RT	6						
EX RAMP BD	82+68.1	90.2	RT	6						
EX RAMP BD	82+69.5	48.8	RT	9						
EX RAMP BD	82+73.1	58.0	RT	13			_			
EX RAMP BD	82+77.1	122.7	RT	9			4			
		S	UBTOTAL	422	129	0				
NED -	REVISED -							FAI		
NED	REVISED - REVISED -	\neg	STA	TE OF ILLINOIS		SCHEDULE OF QUANTITIES		F.A.I. RTE 39	SECTION (201-3)TR	COUNTY TOTAL SHE SHEETS NC WINNEBAGO 26 9
KED -	REVISED -	DEI		T OF TRANSPORTATION						CONTRACT NO. 64R70
-	REVISED -				SCALE: SHEET	5 OF 8 SHEETS STA.	TO STA.		ILLINOIS FED. AI	ID PROJECT

USER NAME = Dennisse.Otero-Lopez	DESIGNED - DRAWN - CHECKED -	REVISED - REVISED -	STATE OF ILLINOIS		SCI	HEDULE	E OF	۵0/
	DATE -	REVISED - REVISED -	DEPARTMENT OF TRANSPORTATION	SCALE:	SHEET 5	OF 8	SHE	ETS

				20100110	20100210	20100500	1		
	LOCATION			TREE REMOVAL (6 TO 15 UNITS DIAMETER)	TREE REMOVAL (OVER 15 UNITS DIAMETER)	TREE REMOVAL, ACRES	-		
		05505T		8		1005	-		
		OFFSET	LT/RT	UNIT	UN I T 22	ACRE			
	82+94.6 82+95.1	51.6 90.5	RT RT	9	Z Z		-		
	84+42.7	54.4	LT	6			-		
	84+47.7	54.5	LT	6					
	86+68.8	204.3	LT	6					
	86+95.7	109.4	LT	12					
EX RAMP BD	87+05.3	127.5	LT	10					
	87+34.2	152.9	LT	6			_		
	87+84.1	64.1	LT	12			-		
	88+02.6	92.1	LT	6			-		
	88+05.2 553+72.4	93.9	LT	6 7					
	553+72.4	183.9 468.9	LT LT	8			-		
	554+19.0	279.0	LT	0	26		-		
	554+19.3	278.4	LT	15					
	554+19.3	280.9	LT	12]		
EX RAMP DA 25	554+37.8	398.9	LT	10]		
	554+38.5	513.8	LT	8					
	554+44.1	543.3	LT	6			4		
	554+59.7	218.2	LT	10			-		
	554+82.7	565.4	LT	6			-		
	554+84.6 555+07.9	471.8 152.6	LT LT	12 12			-		
	555+30.4	574.9	LT	8			-		
	555+42.5	500.5	LT	8			-		
	555+57.6	492.3	LT	6			-		
EX RAMP DA 25	556+13.7	320.6	LT		24				
	556+21.0	477.5	LT	6					
	556+22.7	476.2	LT	6			-		
	556+37.0	272.7	LT		24		-		
The second	556+41.1 557+00.2	547.3	LT LT	7	18		-		
	557+10.6	537.4 483.0	LT	7			-		
	557+11.5	533.9	LT	7			-		
	557+24.2	526.9	LT	6					
	557+77.5	207.5	LT		18				
	16+78.6	56.2	RT	3					
	17+04.5	60.6	RT	8					
	17+21.0	52.4	RT	6			-		
	17+45.9 17+84.9	48.7 55.7	RT RT	10			-		
	18+09.1	50.1	RT	9			-		
	19+21.7	36.7	RT	6			1		
	23+94.9	36.8	RT	7					
	25+43.4	37.5	RT	10					
	25+81.5	32.0	RT	8			4		
	26+08.0	36.2	RT	6			-		
	26+54.3 26+81.1	189.8 69.2	LT RT	6 8			-		
	27+05.2	214.5	LT	6			-		
	28+18.0	194.7	LT	6			1		
	28+57.4	183.9	LT	6			1		
	29+78.4	208.5	LT	6]		
	30+22.0	199.3	LT	6					
		0	SUBTOTAL	370	132	0	l		
	ED -						F.A RT	E SECTION	COUNTY TOTAL SHEETS
	ED - ED -			TE OF ILLINOIS		SCHEDULE OF QUANTITIES		9 (201-3)TR	WINNEBAGO 26
		_ UE		T OF TRANSPORTATION	SCALE: SHEET (OF 8 SHEETS STA.	TO STA.		CONTRACT NO. 64F

USER NAME = Dennisse.Otero-Lopez	DESIGNED -	REVISED -					
	DRAWN -	REVISED -	STATE OF ILLINOIS		SC	HEDULE	OF QUA
PLOT SCALE = 100.0000 / in	CHECKED -	REVISED -	DEPARTMENT OF TRANSPORTATION				
PLOT DATE = 6/28/2022	DATE -	REVISED -		SCALE:	SHEET 6	OF 8	SHEETS

				20100110	20100210	20100500
	LOCATIO	N		TREE REMOVAL (6 TO 15 UNITS DIAMETER)	TREE REMOVAL (OVER 15 UNITS DIAMETER)	TREE REMOVAL, ACRES
ROAD	STATION	OFFSET	LT/RT	UNIT	UN I T	ACRE
EX RAMP DB	32+96.8	61.2	RT	6		
EX RAMP DB	33+14.8	140.1	LT	6		
EX RAMP DB	33+94.7	123.0	LT	6		
EX RAMP DB	34+77.8	51.1	RT	12		
EX RAMP DB	36+29.6	35.8	RT	8		
EX RAMP DB EX RAMP DB	40+66.5 42+19.8	45.2 29.8	RT RT	6		
EX RAMP DB	43+93.4	29.8	RT	6 8		
EX RAMP DB	43+95.4	40.1	RT	<u> </u>		-
EX RAMP DB	45+85.9	40.1	RT	6		
EX RAMP DB	46+25.7	40.2	RT	8		
EX RAMP DB	46+80.2	32.4	RT	6		
EX RAMP DB	47+18.5	35.5	RT	9		
EX RAMP DB	51+90.5	30.1	RT	9		
EX RAMP DB	52+33.5	29.6	RT	10		
EX RAMP DB	60+07.2	63.7	LT	6		
EX RAMP DB	60+10.3	61.7	LT	9		
EX RAMP DB	60+21.4	62.5	LT	12		
EX RAMP DB	60+61.5	126.8	LT		32	
EX RAMP DB	62+34.5	47.4	RT		17	
EX RAMP DB	62+79.8	47.6	RT	10		
EX RAMP DB	62+99.9	47.4	RT	0	20	
EX RAMP DB	74+70.5	67.7	RT	9		
EX RAMP DB EX RAMP AD	74+87.3 64+65.4	53.9 223.3	RT LT	12		
EX RAMP AD	64+80.0	239.4		8		
EX RAMP AD	64+94.7	204.2	LT	7		
EX RAMP AD	65+01.1	204.2	LT	7		
EX RAMP AD	65+11.1	176.0	LT	7		
EX RAMP AD	65+22.2	166.9	LT	6		
EX RAMP AD	65+28.3	200.8	LT	6		
EX RAMP AD	65+34.1	209.1	LT	8		
EX RAMP AD	65+40.5	166.3	LT	6		
EX RAMP AD	65+66.2	177.0	LT	8		
EX RAMP AD	65+74.3	264.9	LT	12		
EX RAMP AD	65+77.5	120.7	LT	8		
EX RAMP AD	65+86.3	162.4	LT	6		
EX RAMP AD	65+88.3	167.0	LT	6		
EX RAMP AD	65+92.1	168.3	LT	7		
EX RAMP AD	66+03.8	166.8		6		
EX RAMP AD EX RAMP AD	66+26.1 66+28.6	243.3 67.2	LT LT	10 10		
EX RAMP AD EX RAMP AD	66+33.5	269.7		10		
EX RAMP AD	66+50.5	173.0	LT	6		
EX RAMP AD	66+68.0	64.3	LT	10		
EX RAMP AD	66+78.0	195.6	LT	7		
EX RAMP AD	66+86.5	166.2	LT	7		
EX RAMP AD	66+90.4	74.9	LT	10		
EX RAMP AD	66+97.2	190.0	LT	6		
EX RAMP AD	67+08.8	210.2	LT	6		
EX RAMP AD	67+10.9	211.1	LT	9		
EX RAMP AD	67+17.6	205.8	LT	8		
EX RAMP AD	67+25.7	209.9	LT	8		
EX RAMP AD	67+31.2	237.4	LT	7		
			UBTOTAL	404	69	0
	REVISED -					
	REVISED -			TE OF ILLINOIS		SCHEDULE OF QUANTITIES
	REVISED - REVISED -	DE	PARTMEN	T OF TRANSPORTATION	SCALE: SHEET	7 OF 8 SHEETS STA.
					JUALL. SHEET	, or a sheets sta.

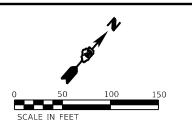
USER NAME = Dennisse.Otero-Lopez	DESIGNED -	REVISED -						
	DRAWN -	REVISED -	STATE OF ILLINOIS	1	SC	HEDULE	OF QUA	١
PLOT SCALE = 100.0000 / in.	CHECKED -	REVISED -	DEPARTMENT OF TRANSPORTATION	1				
PLOT DATE = 6/28/2022	DATE -	REVISED -		SCALE:	SHEET 7	OF 8	SHEETS	

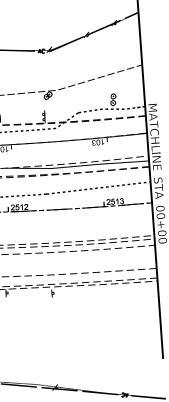
				20100110	20100210	20100500
	LOCATIO	Ν		TREE REMOVAL (6 TO 15 UNITS DIAMETER)	TREE REMOVAL (OVER 15 UNITS DIAMETER)	TREE REMOVAL, ACRES
ROAD	STATION	OFFSET	LT/RT	UNIT	UNIT	ACRE
EX RAMP AD	67+44.1	204.3	LT	6		
EX RAMP AD	67+57.8	169.5	LT	6		
EX RAMP AD	67+61.0	218.3	LT	7		
EX RAMP AD	67+70.1	214.2	LT	6		
EX RAMP AD	67+71.5	230.8	LT	9		
EX RAMP AD	67+89.6	172.6	LT	6		
EX RAMP AD	67+91.6	165.9	LT	7		
EX RAMP AD	68+01.2	194.1	LT	9		
EX RAMP AD	68+18.6	229.1	LT	8		
EX RAMP AD	68+27.1	210.2	LT	9		
EX RAMP AD	68+28.4	196.4	LT	7		
EX RAMP AD	68+28.9	223.1	LT	7		
EX RAMP AD	68+35.1	166.4	LT	6		
EX RAMP AD	68+37.4	162.0	LT	9		
EX RAMP AD	68+37.6	147.2	LT	6		
EX RAMP AD	68+39.9	148.3	LT	6		
EX RAMP AD	68+41.2	173.7	LT	8		
EX RAMP AD	68+42.0	125.1	LT	11		
EX RAMP AD	68+49.1	83.0	LT	8		
EX RAMP AD	68+81.6	91.2	LT	6		
EX RAMP AD	68+88.3	83.6	LT	6		
EX RAMP AD	68+90.4	47.1	LT	8		
EX RAMP AD	68+96.8	54.8	LT	7		
EX RAMP AD	68+97.4	54.1	LT	12		
EX RAMP AD	69+20.3	50.4	LT	8		
EX RAMP AD	69+32.0	59.7	LT	10		
EX RAMP AD	69+46.3	49.1	LT	9		
EX RAMP AD	69+47.7	53.2	LT	6		
EX RAMP AD	69+62.1	50.2	LT	8		
EX RAMP AD	69+62.6	102.4	LT	9		
EX RAMP AD	69+75.5	48.9	LT	8		
EX RAMP AD	99+93.0	45.7	RT	8		
MULFORD RD	47+40.0	51.3	LT	15		
EX RAMP DA	2569+74.6	91.3	RT	8		
EX RAMP DA	2569+79.9	131.6	RT	8		
EX RAMP DA	2570+02.0	172.1	RT	7		
EX RAMP DA	2570+10.0	179.4	RT	14		
			SUBTOTAL	298	0	0
			TOTAL	2,765	1,886	0.75

USER NAME = Dennisse.Otero-Lopez	DESIGNED -	REVISED -									F A I. BTE	SECTION	COUNTY	TOTAL	SHEET NO.
	DRAWN -	REVISED -	STATE OF ILLINOIS		5	SCHEDU	LE OF	QUANTIT	IES		39	(201-3)TR	WINNEBAG	0 26	12
PLOT SCALE = 100.0000 / in	CHECKED -	REVISED -	DEPARTMENT OF TRANSPORTATION										CONTRA	CT NO. 6	54R70
PLOT DATE = 6/28/2022	DATE -	REVISED -		SCALE:	SHEET 8	OF 8	3 SHE	ETS STA.		TO STA.		ILLINOIS FE	D. AID PROJECT		

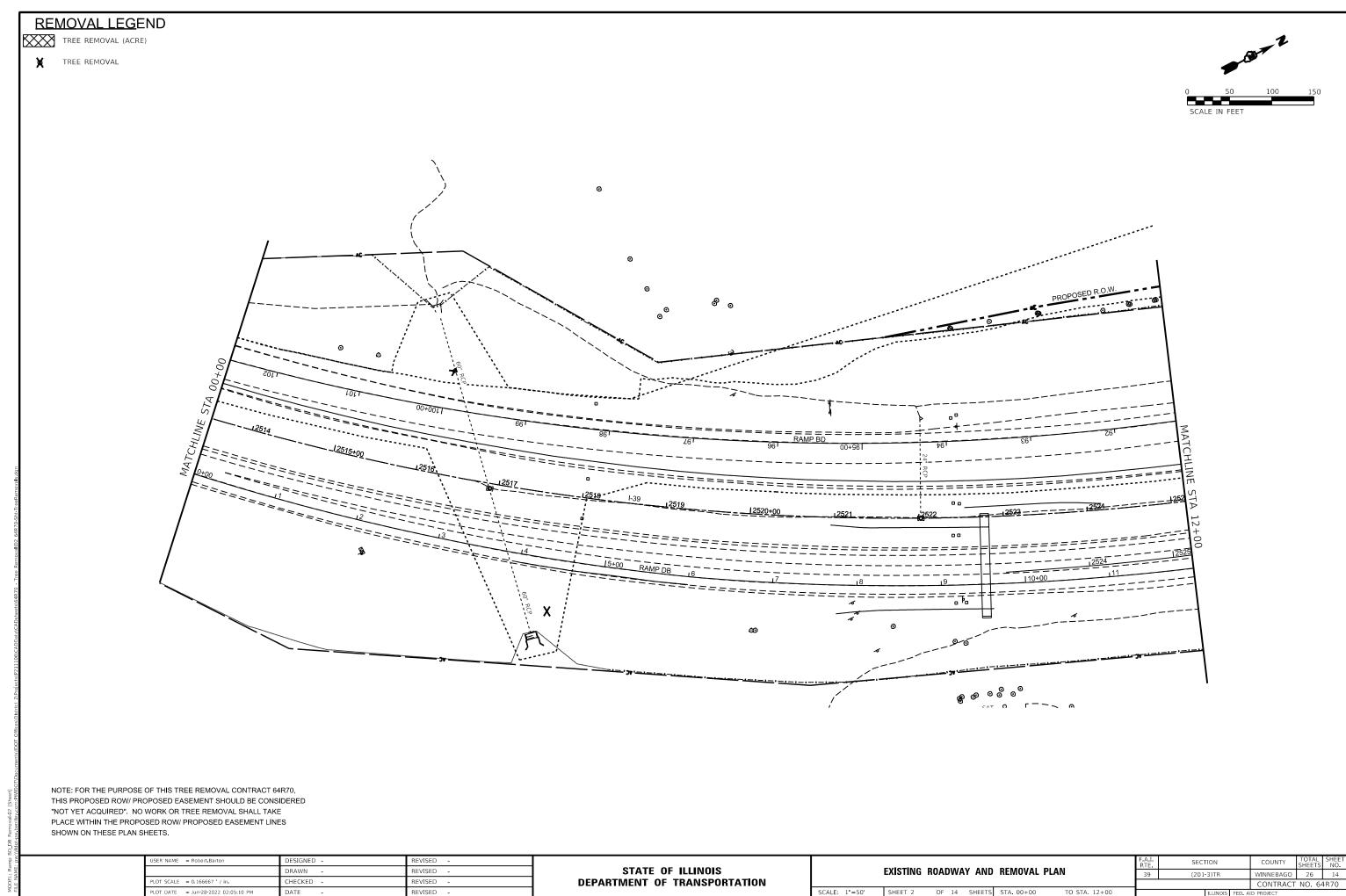
		PLOT DATE = Jun-28-2022		REVISED -		SCALE: 1"=50' SHEET 1 OF 14 SHEET
		PLOT SCALE = 0.166667		REVISED -	DEPARTMENT OF TRANSPORTATION	
		Soun name - Robert Balt			STATE OF ILLINOIS	EXISTING ROADWAY AN
		USER NAME = Robert.Bart	ton DESIGNED -	REVISED -		
	SHOWN ON THESE PL	AN SHEETS.				
			EASEMENT LINES			
				\sim	!	
				`\		
					I	
					i	
				<u> </u>	·	
				AC	AC -	
					vc	
						s a
						i
					۵	
					^Ų	=======================================
					۳	ι, Γ
			[<u>2503</u> <u>12504</u>	12505+0012506	1290 <i>1</i> 129081-3912509	
			.2503 2504	12505±00 2500	.2507 .2500 120 2500	12510+00
TREE REMOVAL (ACRE)						
TREE REMOVAL (ACRE)						
TREE REMOVAL (ACRE)						
TREE REMOVAL (ACRE)						
TREE REMOVAL (ACRE)						
TREE REMOVAL (ACRE)						
TREE REMOVAL (ACRE)				AC	AC	
TREE REMOVAL (ACRE)			OA			
TREE REMOVAL (ACRE)						
TREE REMOVAL (ACRE)						
TREE REMOVAL (ACRE)						
TREE REMOVAL (ACRE)						
TREE REMOVAL (ACRE)						
TREE REMOVAL (ACRE)						
TREE REMOVAL (ACRE)						
TREE REMOVAL (ACRE)						
TREE REMOVAL (ACRE)						
TREE REMOVAL (ACRE)						
TREE REMOVAL (ACRE)						
TREE REMOVAL (ACRE)						
TREE REMOVAL (ACRE)						
TREE REMOVAL (ACRE)						
TREE REMOVAL (ACRE)						
TREE REMOVAL (ACRE)	~					
	TREE REMOVAL					
REMOVAL LEGEND	TREE REMOVAL	(ACRE)				
	REMOVAL LI	<u>EG</u> END				

SCALE: 1"=50' SHEET 1 OF 14 SHEETS

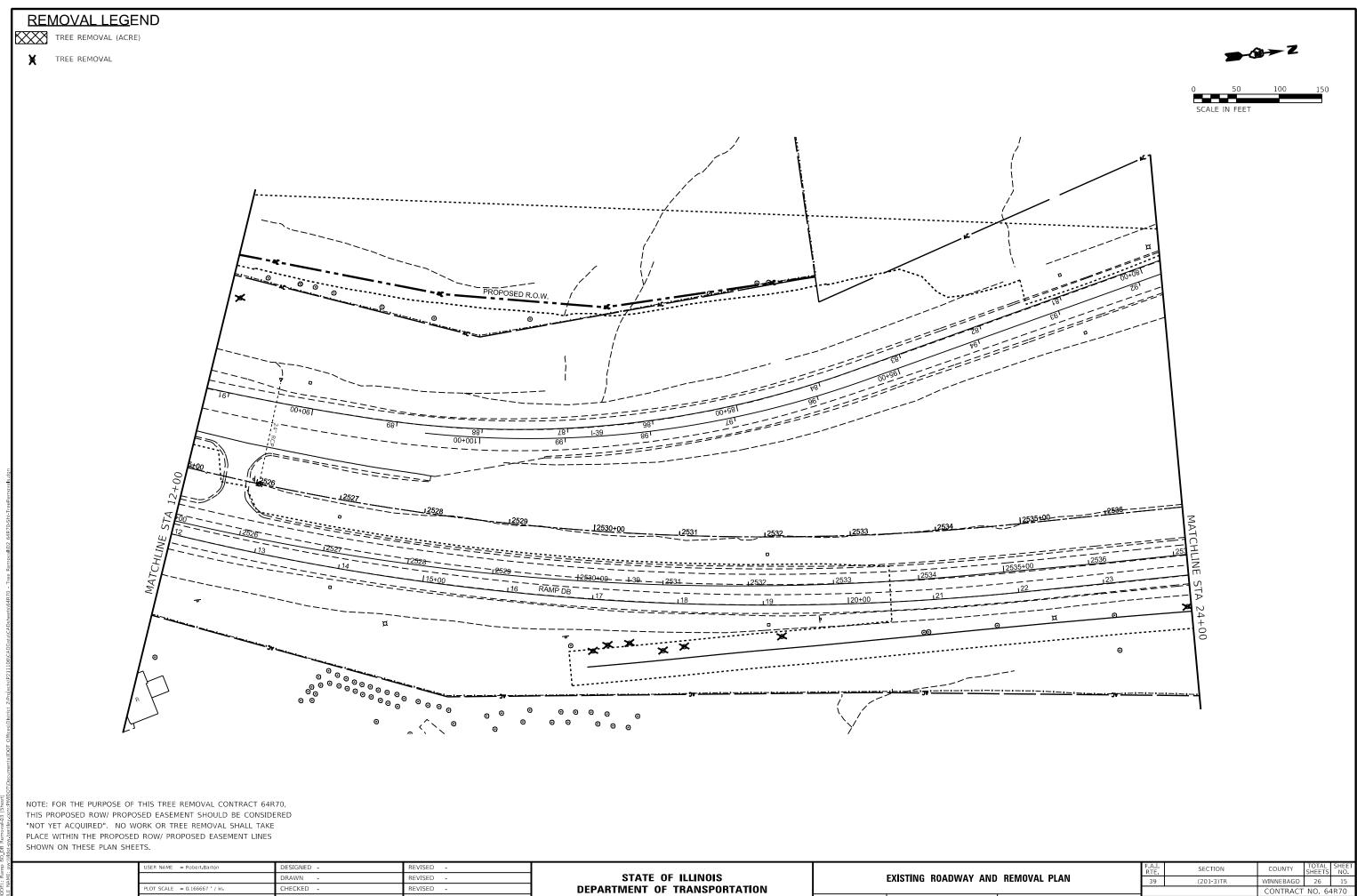




			SEC	FION		COUNTY	TOTAL SHEETS	SHEET NO.
ND REMOVAL PLAN		39	39 (201-3)TR			WINNEBAGO 26 1		
						CONTRACT	NO. 64	1R70
TS	STA. XX+XX TO STA. 00+00			ILLINOIS	FED. A	D PROJECT		

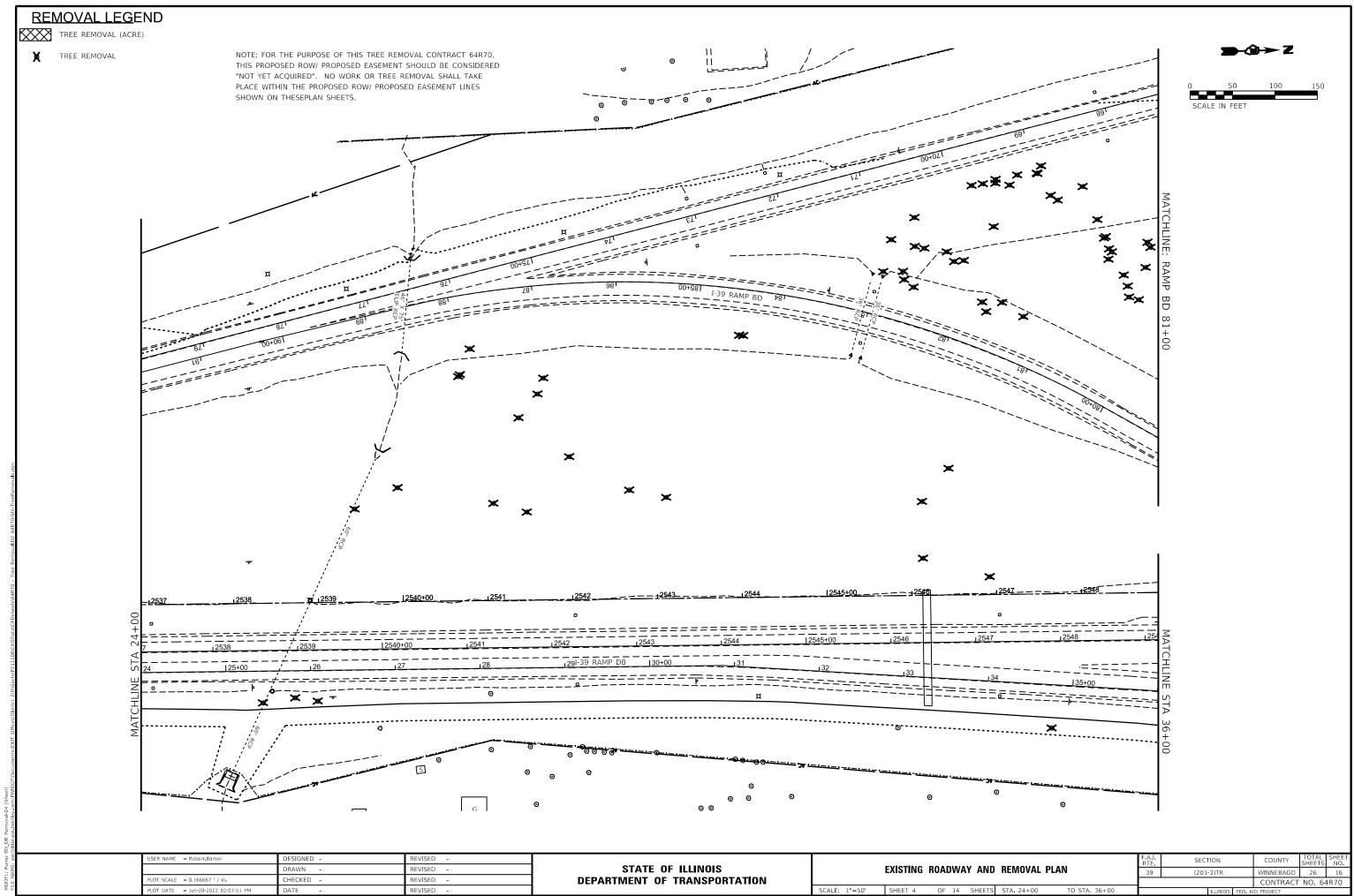


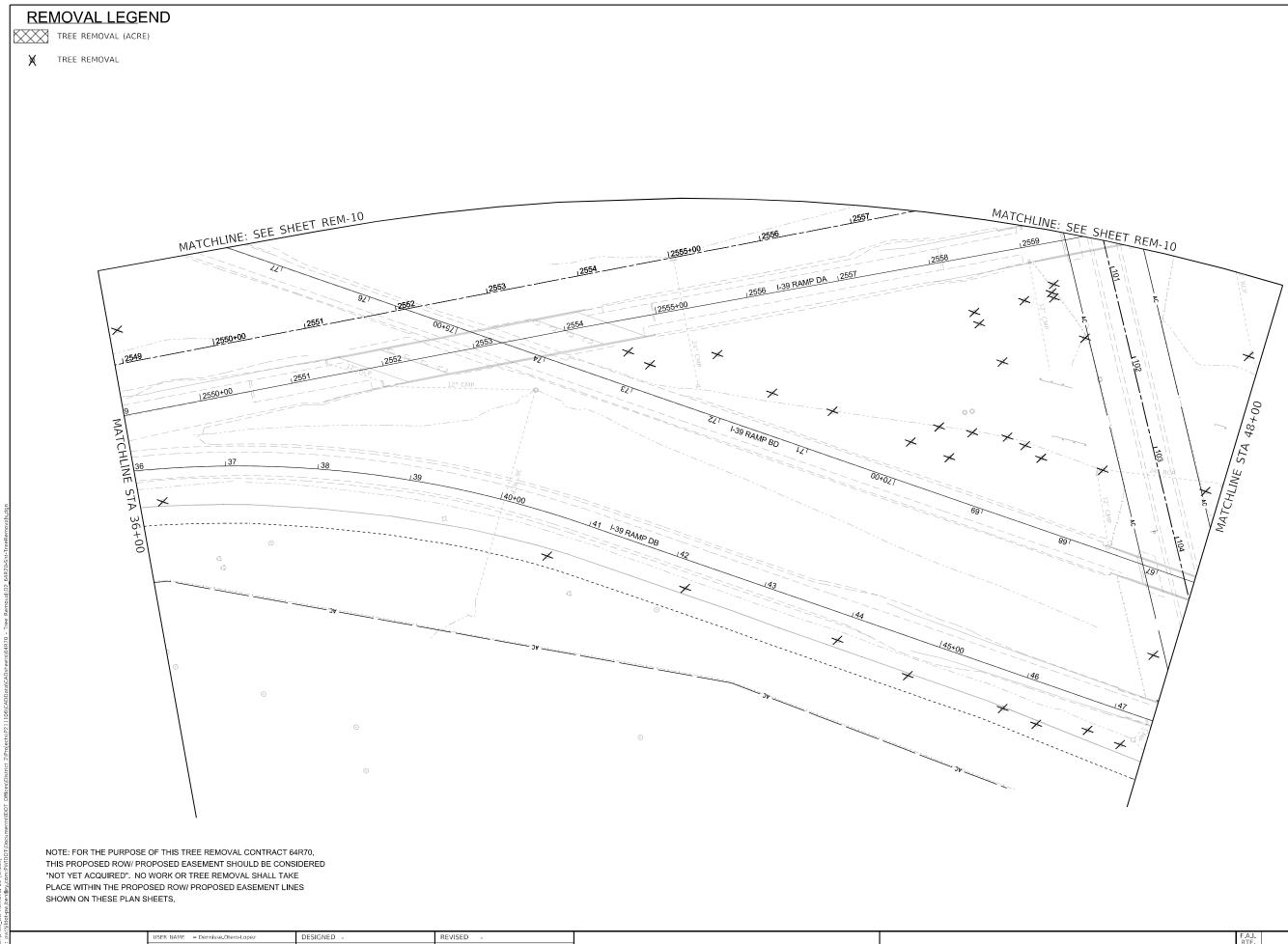
			F.A.I. RTE	SECT	ION		COUNTY	TOTAL SHEETS	SHEET NO.
ID	D REMOVAL PLAN		39	(201	-3)TR		WINNEBAGO	26	14
							CONTRACT	NO. 64	1R70
ΓS	STA. 00+00 TO STA. 12+	00			ILLINOIS	FED. AI	D PROJECT		



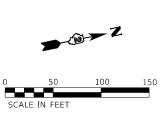
USER NAME = Robert.Barton	DESIGNED -	REVISED -						
	DRAWN -	REVISED -	STATE OF ILLINOIS		EXISTING	ROADWAY AND	REMOVAL PLA	AN
PLOT SCALE = 0.166667 / in	CHECKED -	REVISED -	DEPARTMENT OF TRANSPORTATION					
PLOT DATE = Jun-28-2022 02:06:30 PM	DATE - Jun-28-2022 02:06:30	PRIEVISED -		SCALE: 1"=50'	SHEET 3	OF 14 SHEETS	STA. 12+00	TO STA. 24+00

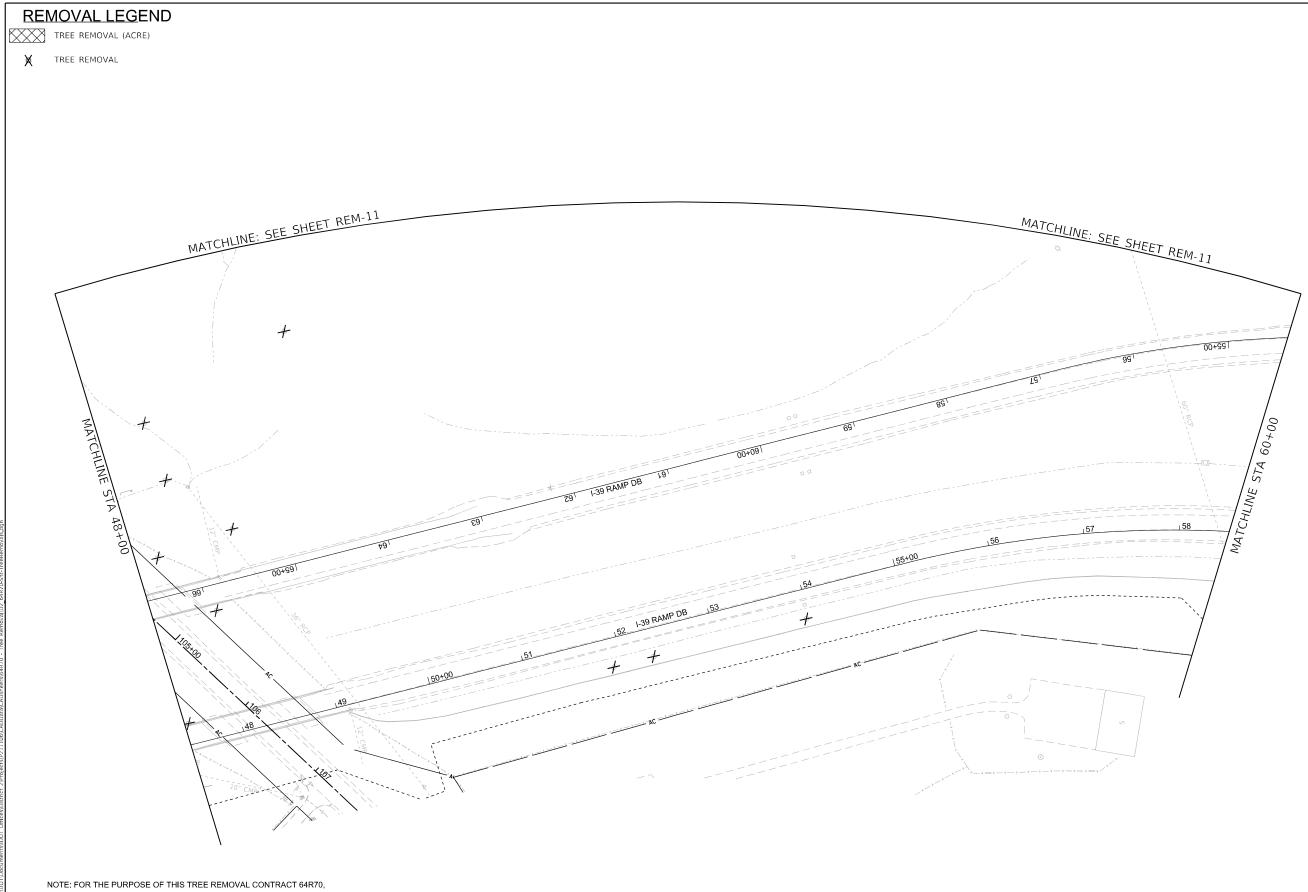
11.1.17





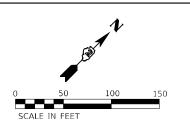
USER NAME = Dennisse Otero-Lopez	DESIGNED -	REVISED -							SECTION	COUNTY TOTAL SHEE
	DRAWN -	REVISED -	STATE OF ILLINOIS	EXISTING ROADWAY AND REMOVAL PLAN				39	(201-3)TR	WINNEBAGO 26 17
PLOT SCALE = 0.166667 / in.	CHECKED -	REVISED -	DEPARTMENT OF TRANSPORTATION						(CONTRACT NO. 64R70
PLOT DATE = 6/28/2022	DATE -	REVISED -		SCALE: 1"=50'	SHEET 5	OF 14 SHEETS STA. 36+00	TO STA. 48+00		ILLINOIS FED. A	ID PROJECT

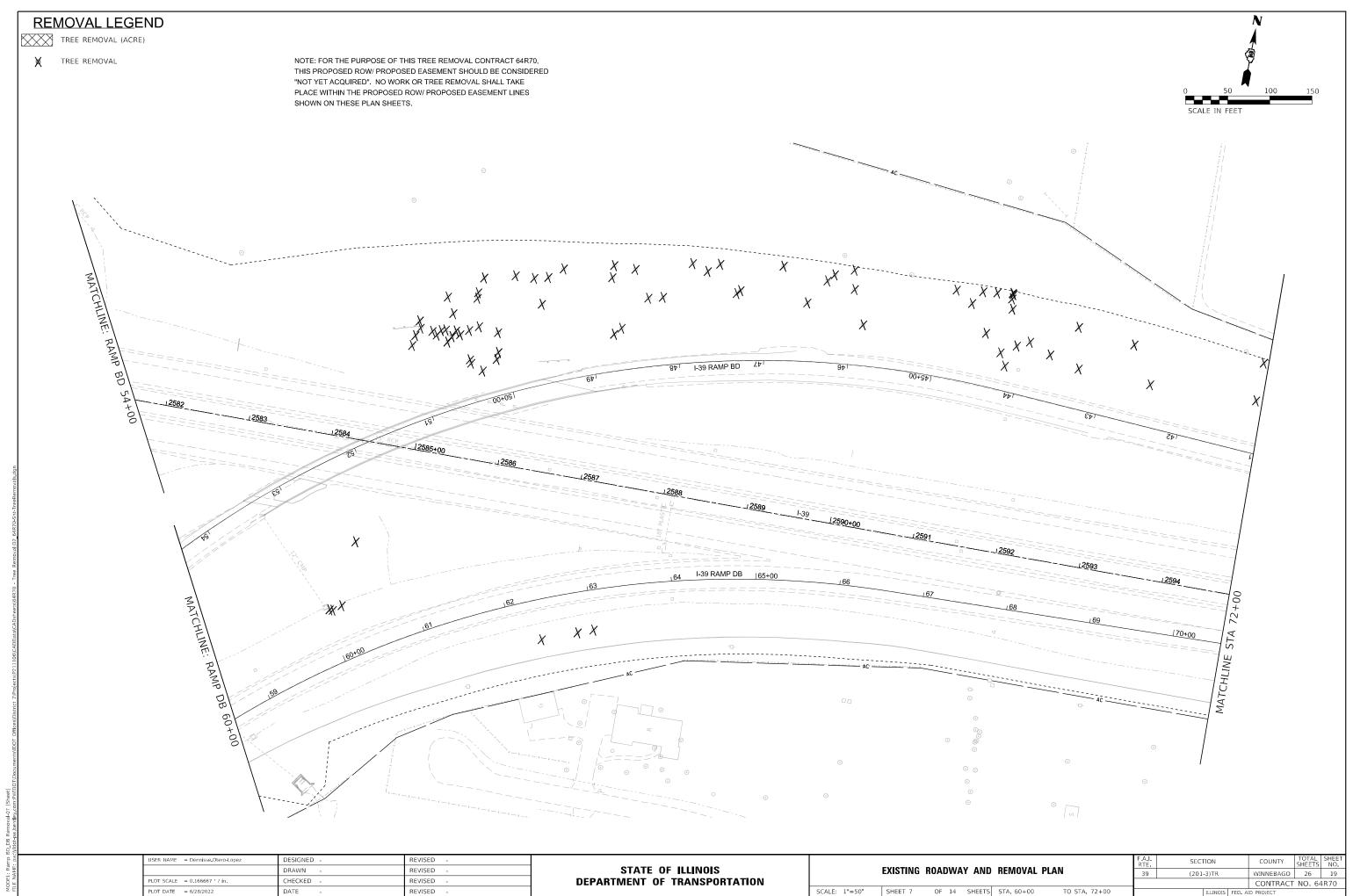


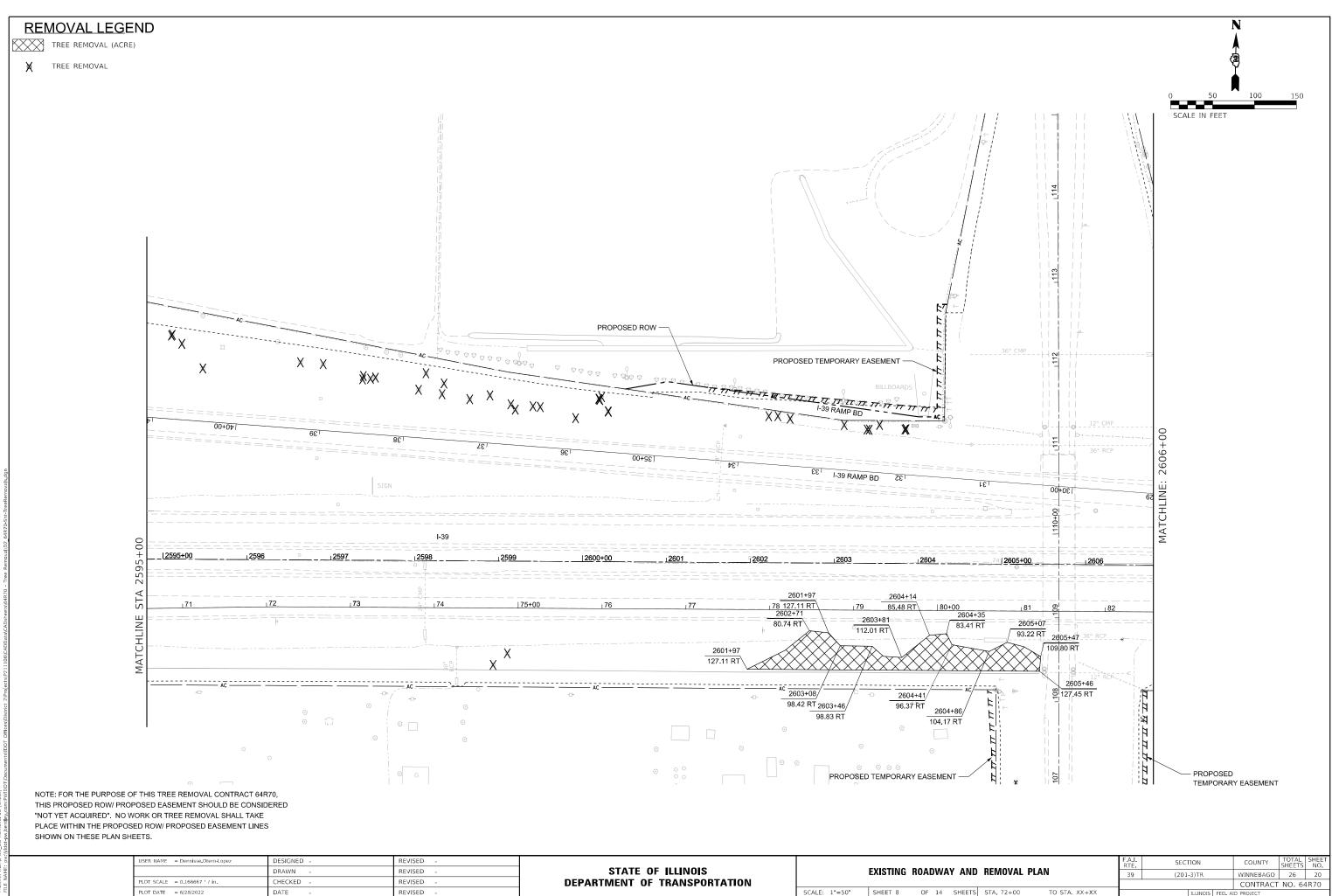


NOTE: FOR THE PURPOSE OF THIS TREE REMOVAL CONTRACT 64R70, THIS PROPOSED ROW/ PROPOSED EASEMENT SHOULD BE CONSIDERED "NOT YET ACQUIRED". NO WORK OR TREE REMOVAL SHALL TAKE PLACE WITHIN THE PROPOSED ROW/ PROPOSED EASEMENT LINES SHOWN ON THESE PLAN SHEETS.

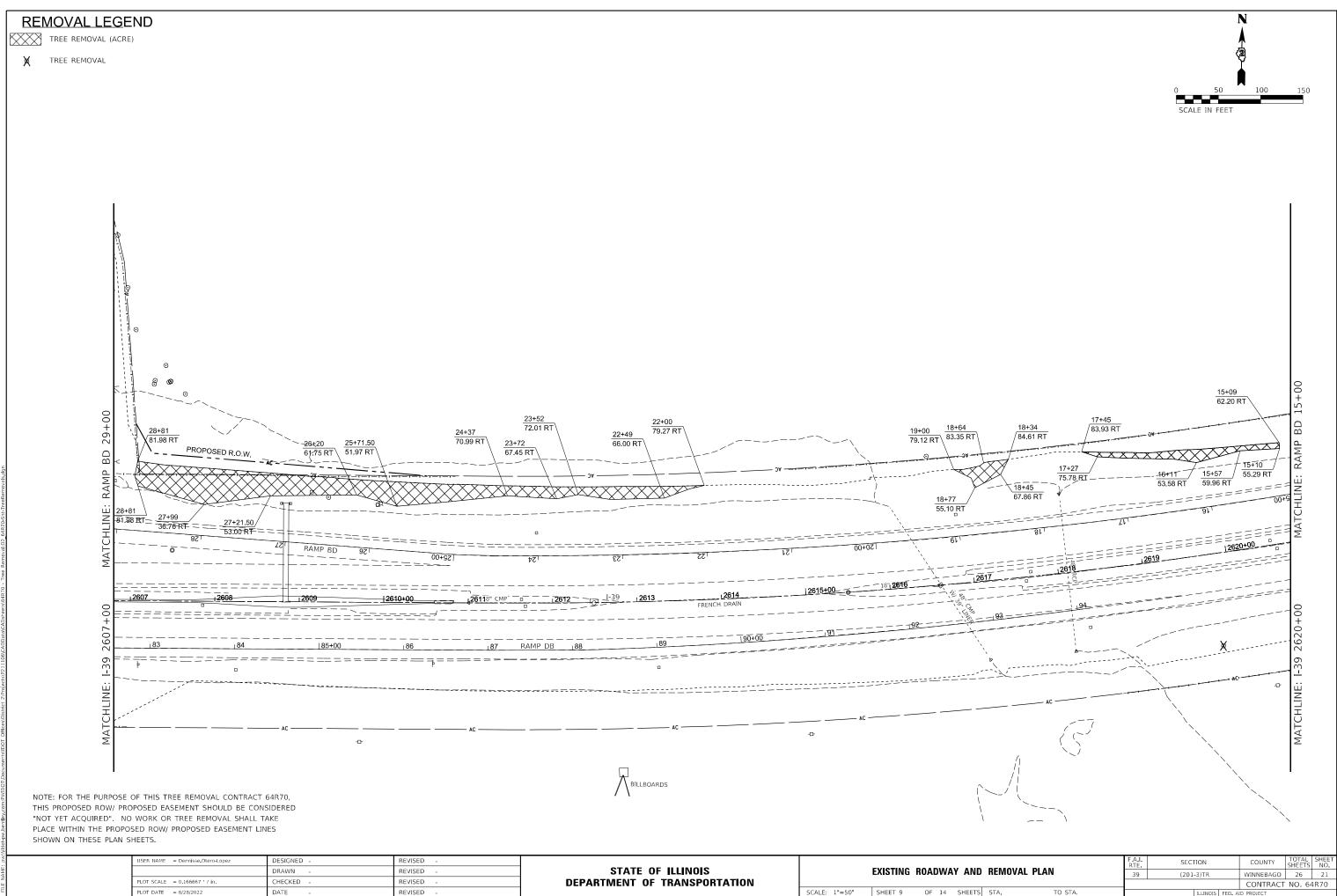
USER NAME = Dennisse Otero-Lopez	DESIGNED -	REVISED -								F.A.I. RTE	SECTION	COUNTY	TOTAL SHEET SHEETS NO.
PLOT SCALE = 0.166667.1 / In	DRAWN - CHECKED -	REVISED -	STATE OF ILLINOIS DEPARTMENT OF TRANSPORTATION	EXISTING ROADWAY AND REMOVAL PLAN				39	(201-3)TR	WINNEBAGO	26 18		
PLOT DATE = 6/28/2022	DATE -	REVISED -		SCALE: 1"=50'	SHEET 6	OF 14 SHEE	ETS S	STA. 48+00	TO STA. 60+00		ILLINOIS FED.	AID PROJECT	T NO. 64R70

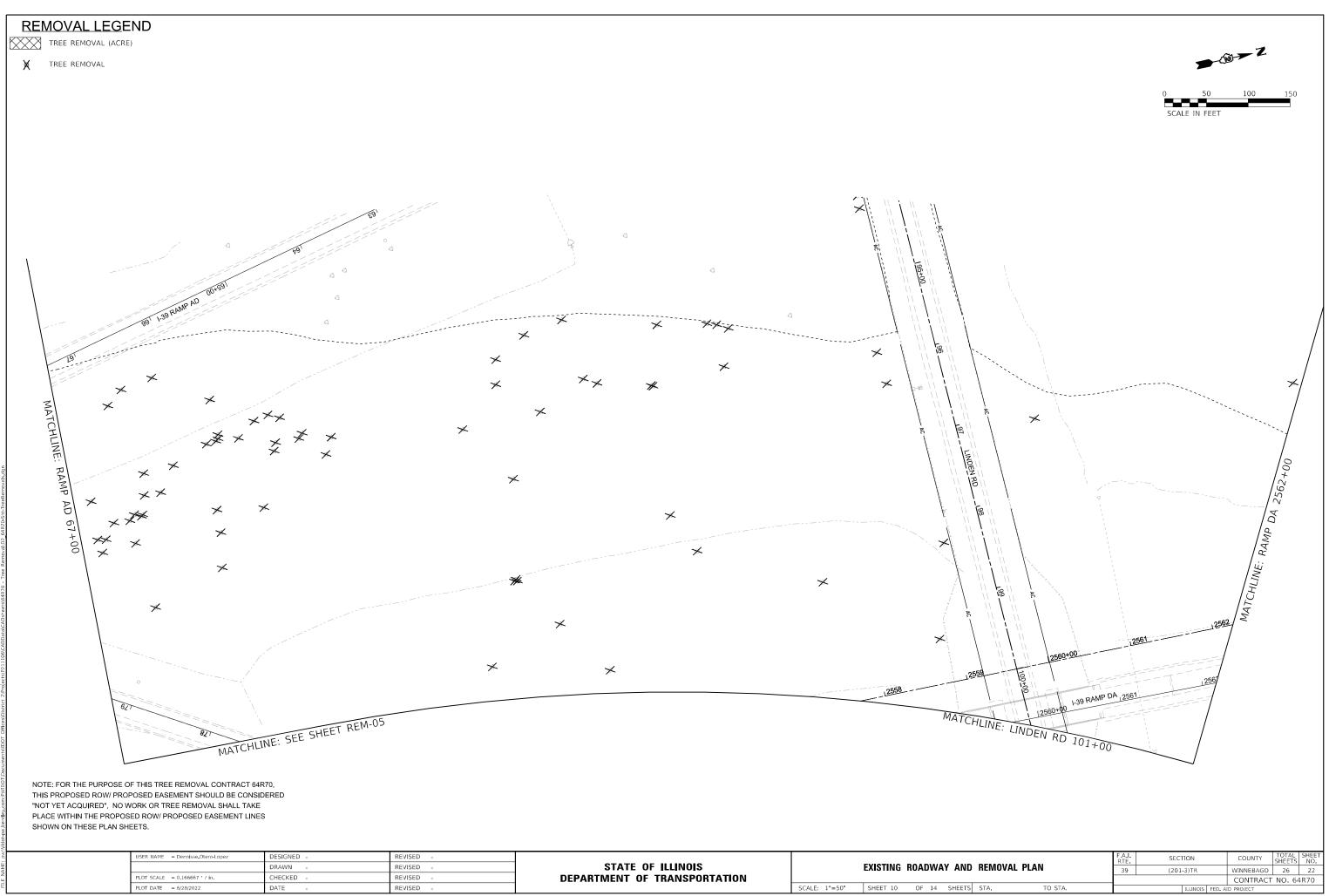







SCALE: 1"=50 SHEET 8 OF 14 SHEETS STA 72+00

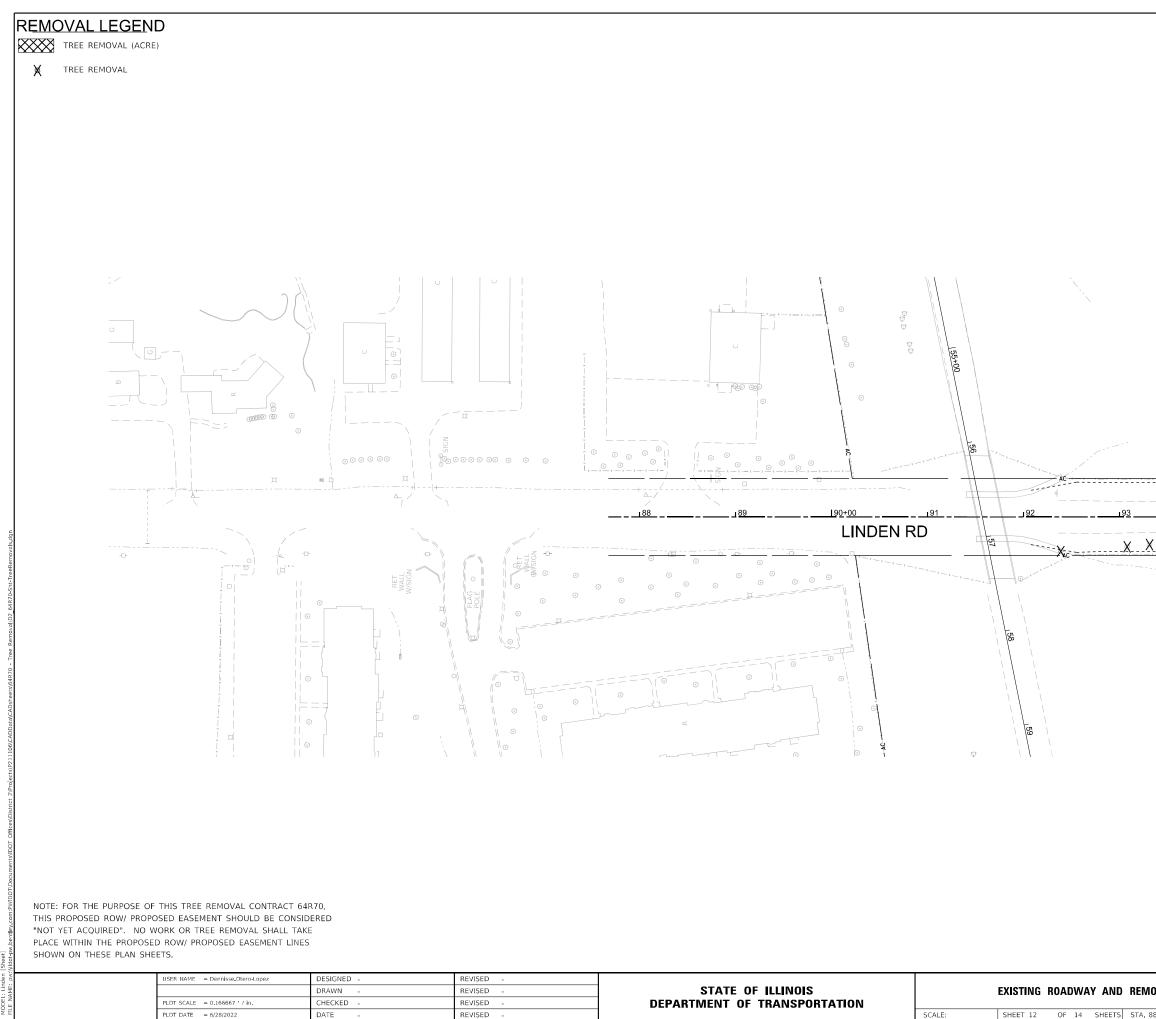




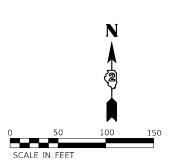
USER NAME = Dennisse.Otero-Lopez	DESIGNED -	REVISED -						
	DRAWN -	REVISED -	STATE OF ILLINOIS		EXISTING F	ROADWA	Y AND	R
PLOT SCALE = 0.166667 / in.	CHECKED -	REVISED -	DEPARTMENT OF TRANSPORTATION					
PLOT DATE = 6/28/2022	DATE -	REVISED -		SCALE: 1"=50'	SHEET 10	OF 14	SHEETS	S




USER NAME = Dennisse.Otero-Lopez	DESIGNED -	REVISED -			
	DRAWN -	REVISED -	STATE OF ILLINOIS		EXISTING ROADWAY AN
PLOT SCALE = 0.166667 / in.	CHECKED -	REVISED -	DEPARTMENT OF TRANSPORTATION		
PLOT DATE = 6/28/2022	DATE -	REVISED -		SCALE: 1"=50'	SHEET 11 OF 14 SHEET



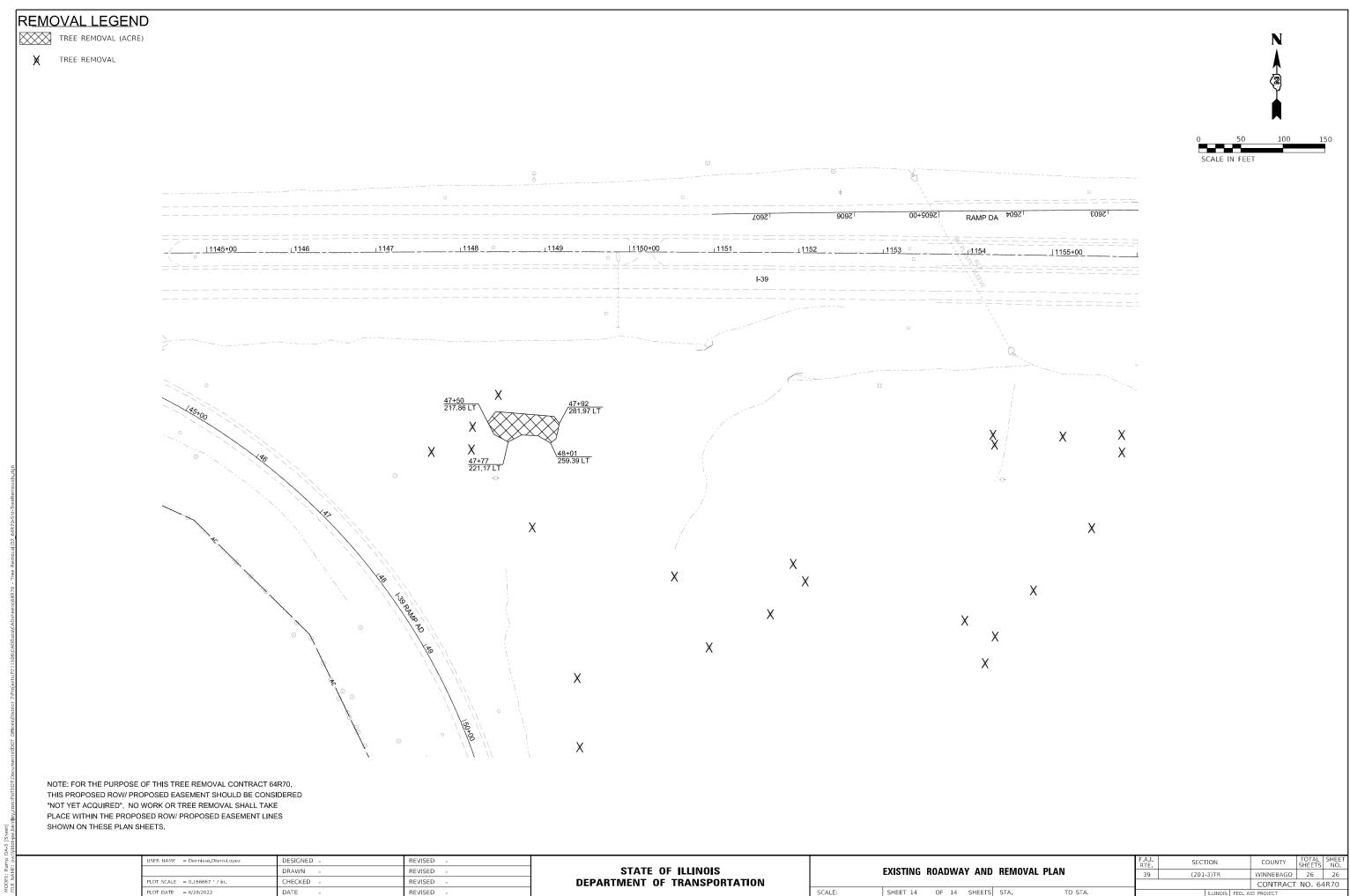
SHEET 12 OF 14 SHEET



	ID REMOVAL PLAN		F.A.I. SECTION			COUNTY	TOTAL SHEETS	SHEET NO.
٩D			39 (201-3)TR			WINNEBAGO	26	24
						CONTRACT	NO. 64	1R70
TS	STA 88+00 TO STA 94+00			ILLINOIS	FED. AI	D PROJECT		



USER NAME = Dennisse.Otero-Lopez	DESIGNED -	REVISED -				F A I BTE	SECTION	COUNTY	SHEETS	S
	DRAWN -	REVISED -	STATE OF ILLINOIS EXISTING ROADWAY AND REMOVAL PLAN				(201-3)TR	WINNEBAGO	26	Γ
PLOT SCALE = 0.166667 / in.	CHECKED -	REVISED -	DEPARTMENT OF TRANSPORTATION					CONTRACT	NO. 64	4R
PLOT DATE = 6/28/2022	DATE -	REVISED -		SCALE:	SHEET 13 OF 14 SHEETS STA. TO STA.		ILLINOIS FED.	AID PROJECT		_
										_



		STATE OF HUNDIS					DERA
DRAWN -	REVISED -	STATE OF ILLINOIS		EXISTING F	ROADWA	Y AND	REM
CHECKED -	REVISED -	DEPARTMENT OF TRANSPORTATION					
DATE -	REVISED -		SCALE:	SHEET 14	OF 14	SHEETS	STA.