11-04-2016 LETTING ITEM 054

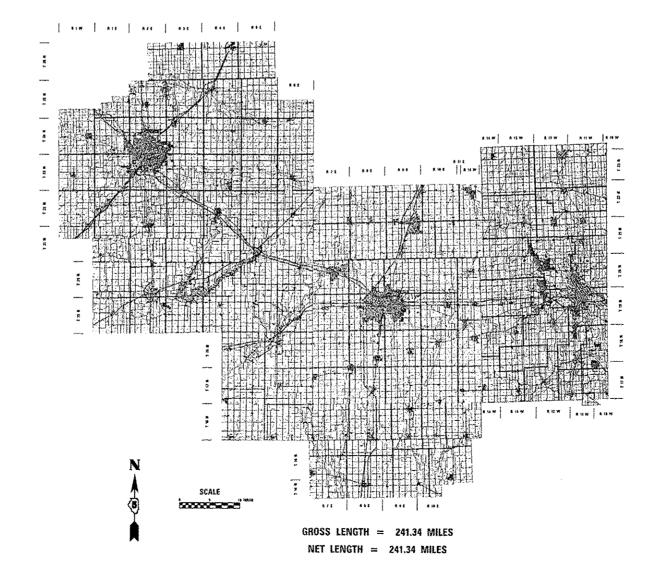
STATE OF ILLINOIS DEPARTMENT OF TRANSPORTATION

FOR INDEX OF SHEETS, SEE SHEET NO. 2

PROPOSED HIGHWAY PLANS

VARIOUS ROUTES
SECTION D5 WEED SPRAYING 2017–1
DISTRICT WIDE WEED SPRAYING
VARIOUS COUNTIES

C-95-072-16



F.A.I. SECTION COUNTY TOTAL SHEET SHEETS NO.


VAR. • VARIOUS 19 1 1

||ILLINOIS CONTRACT NO. 70C45


*D5 WEED SPRAYING 2017-1

D-95-072-16





PRINTED BY THE AUTHORITY OF THE STATE OF ILLINOIS



FULL SIZE PLANS HAVE BEEN PREPARED USING STANDARD ENGINEERING SCALES. REDUCED SIZED PLANS WILL NOT CONFORM TO STANDARD SCALES. IN MAKING MEASUREMENTS ON REDUCED PLANS, THE ABOVE SCALES MAY BE USED.

J.U.L.I.E.

JOINT UTILITY LOCATION INFORMATION FOR EXCAVATION
1-800-892-0123
OR 811

PROJECT ENGINEER: JASON W. STULTS
PROJECT DESIGNER: KARY DAWSON
PHONE NUMBER: 217–465–4181
CONTRACT NO. 70C45

0

0

 \circ

0

INDEX OF SHEETS

SHEET NO.	DESCRIPTION
1	COVER SHEET
2	INDEX OF SHEETS, LIST OF HIGHWAY STANDARDS & GENERAL NOTES
3	LOCATION MAP 1 - CHAMPAIGN AND VERMILION COUNTIES
4	LOCATION MAP 2 - CHAMPAIGN, DOUGLAS & PIATT COUNTIES
5	LOCATION MAP 3 - DEWITT AND MCLEAN COUNTIES
6	SUMMARY OF QUANTITIES
7-18	SCHEDULE OF QUANTITIES
19	HERBICIDE RESTRICTION MAP - RESTRICTED LOCATIONS

LIST OF HIGHWAY STANDARDS

ε
Н

GENERAL NOTES

G.N. - 100

ENGLISH UNITS OF MEASUREMENT SHALL GOVERN OVER AND SUPERSEDE ANY METRIC UNITS SHOWN IN THIS CONTRACT. WHERE INCLUDED, METRIC UNITS ARE FOR INFORMATION ONLY.

G.N. - 100A

ELECTRONIC FILES AND/OR ELECTRONIC SURVEY INFORMATION INCLUDING CADD FILES WILL NOT BE AVAILABLE TO THE CONTRACTOR.

G.N. - 107.12A (SPL)

RAILROAD PROTECTIVE LIABILITY INSURANCE AND RAILROAD FLAGGING ARE NOT INCLUDED IN THIS CONTRACT. ALL WEED SPRAYING OPERATIONS SHALL STOP 150 FEET EACH SIDE OF THE CENTERLINE OF RAILROAD TRACKS. THE CENTERLINE OF THE RAILROAD TRACKS SHALL BE DETERMINED IN THE FIELD BY THE ENGINEER.

G.N. - X032SPL

AREAS ARE ESTIMATED AND IT IS KNOWN THAT NOT ALL AREAS WILL BE ACCESSIBLE AT THE TIME OF APPLICATION DUE TO WET CONDITIONS OR ADJACENT FIELD CROPS,

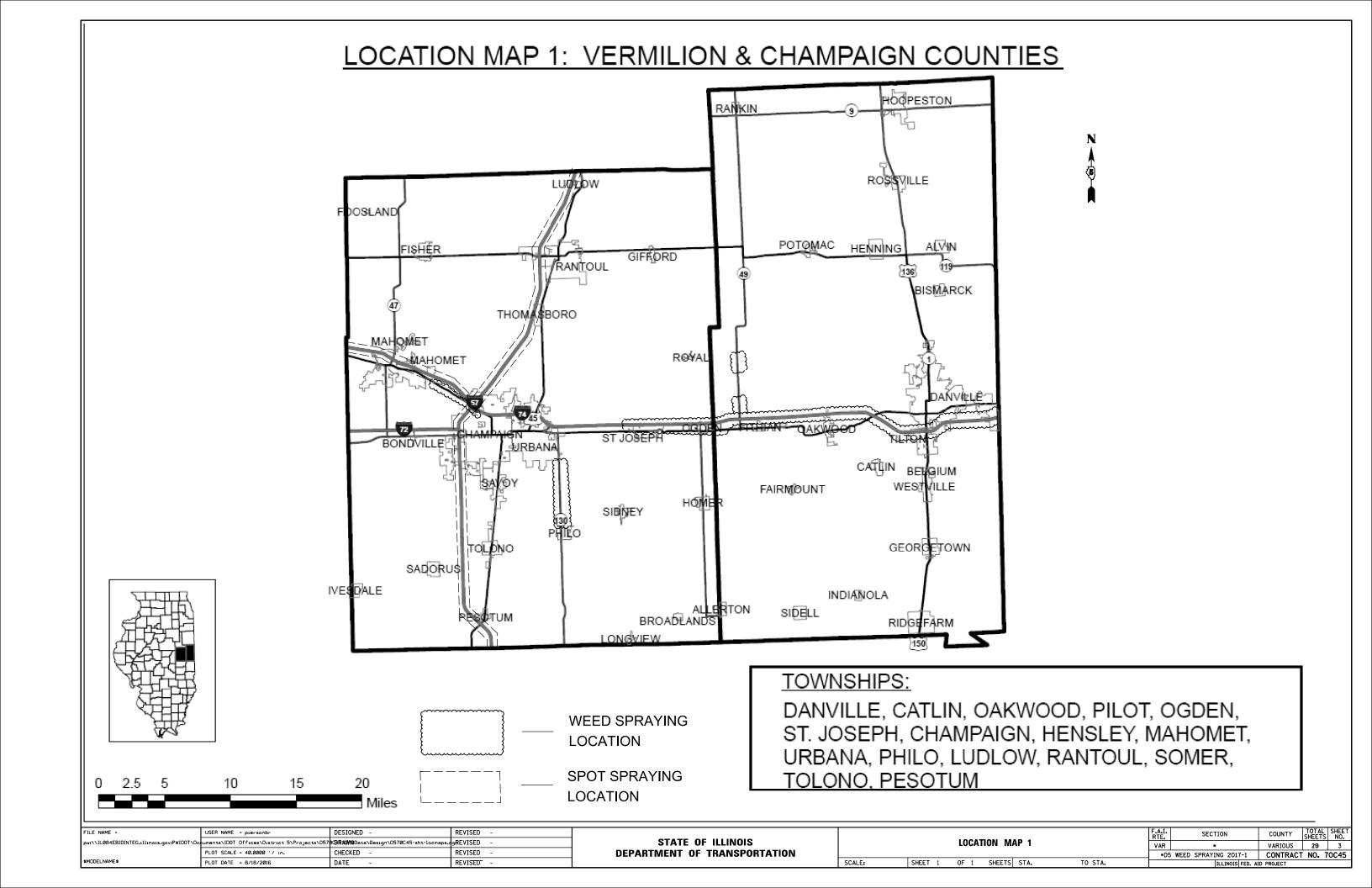
SCALE: N/A

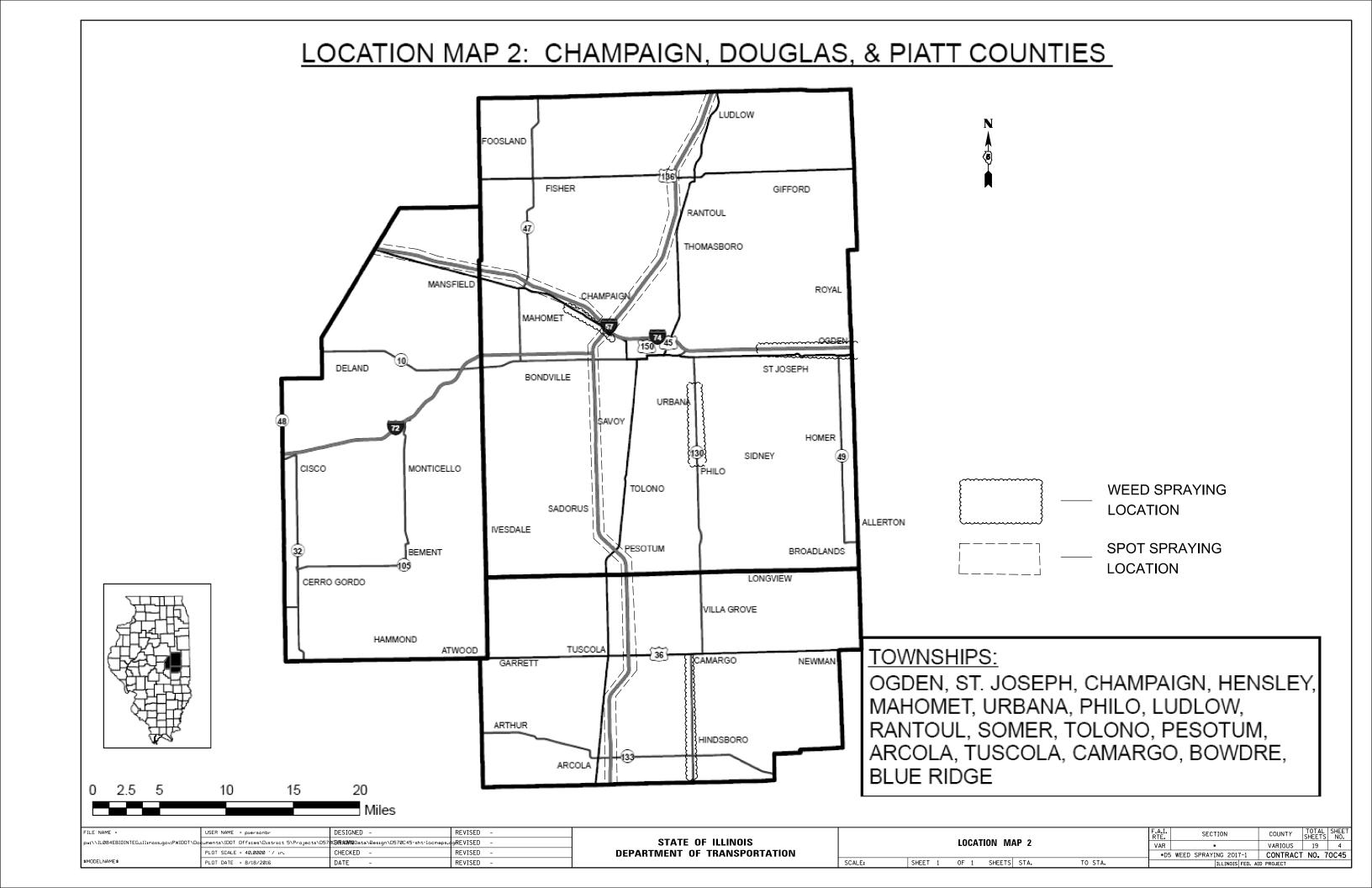
COMMITMENTS
THERE ARE NO COMMITMENTS ON THIS PROJECT.

	FILE NAME :	usem name = pre-monbr	DESIGNED -	REVISED -
1	phillicatesicintes.illinois.goviPWSOCT\Co	omentalipot Offices/District 5/Projects/057	KOBANNOData\Sasign\D578645-sht-gannota.	GREVISED -
1		PLOT SCALE = 40.2222 1/ m.	CHECKED -	REVISED -
1	#MCDELNAME#	PLCT DATE * 8/18/2016	DATE -	RÉVISED -

STATE	0F	ILLINOIS
DEPARTMENT (OF T	TRANSPORTATION

INDEX OF	SHEE	TS, LIST OF STAND	ARDS	F.A. RTE.	SECTION	COUNTY	TOTAL	SHEET ND.	
	& GF	NERAL NOTES		VAR.	4	VARIOUS	19	2	
	<u> </u>	·····		•05	WEED SPRAYING 2017-1	CONTRACT	NO. 7	0C45	1
SHEET 1	OF 1	SHEETS STA.	TO STA.		ILLINOIS FED. 41	D PROJECT			į





LOCATION MAP 3: DEWITT & MCLEAN COUNTIES √24}-EL PASO GRIDLEY CHENOA LEXINGTON HUDSON TOWANDA ANCHOR COLFAX COOKSVILLE NORMAL DANVERS BLOOMINGTON ARROWSMITH ELLSWORTH **WEED SPRAYING** LOCATION SAYBROOK STANFORD **SPOT SPRAYING** LOCATION BELLFLOWER MCLEAN TOWNSHIPS: FARMER CITY WAYNESVILLE SANTA ANNA, EMPIRE, DOWNS, WAPELLA OLD TOWN, BLOOMINGTON, NORMAL, DRY GROVE, WHITE OAK, DANVERS, DEWITT MOUNT HOPE, FUNKS GROVE, DALE, _(10)-TOWANDA, MONEY CREEK, LEXINGTON, CLINTON WELDON CHENOA, HUDSON, BELLFLOWER, WEST, EMPIRE, DOWNS, RANDOLPH, KENNEY 2.5 20 <u>[51]</u> 15

FILE NAME =	USER NAME = piersonbr	DESIGNED -	REVISED -					F	F.A.I.	SECTION	COUNTY	TOTAL	SHEET
pw:\\ILØ84EBIDINTEG.:llinois.gov:PWIDOT\Do	cuments\IDOT Offices\District 5\Projects\D57	0038XXXXXIData\Đesign\D570C45-sht-locmaps.	gREVISED -	STATE OF ILLINOIS		LOCATION MA	AP 3		VAR	*	VARIOUS	19	5
	PLOT SCALE = 40.0000 '/ in.	CHECKED -	REVISED -	DEPARTMENT OF TRANSPORTATION					*D5	WEED SPRAYING 2017-1	CONTRACT	T NO. 7	OC45
\$MODELNAME\$	PLOT DATE = 8/18/2016	DATE -	REVISED -		SCALE:	SHEET 1 OF 1 SHEETS	STA.	TO STA.		ILLINOIS FED. AI	D PROJECT		
												•	•

SUMMARY OF QUANTITIES

				CONSTRUC	TION CODE	
		*		VARIOUS COUNTIES VARIOUS COUNT VARIOUS ROUTES WEED CONTROL 0024		
CODE NO.	ITEM	UNIT	TOTAL QUANTITY	0031 RURAL 100% STATE	0031 URBAN 100% STATE	
67100100	MOBILIZATION	L SUM	1	0.6	0.4	
K0029636	ESCORT XP HERBICIDE	POUND	149	. 86	63	
X0325947	MILESTONE VM	GALLON	149	86	63	

1

FILE NAME =	USER NAME # piersonbr	DESIGNED -	REVISED -					F.A. RTF	SECTION	COUNTY TO	OTAL SHEET
pm\\IL\$84EBIDINTEC.:Ilino:a.gov;PVIDDT\Do	cumenta VIDOT Offices \District 5\Projects \D57	8008AM6Data\@assgn\0578645-sht-800.dgn	REVISED -	STATE OF ILLINOIS		SUMMARY OF QUANTITIES		VAR.	*	VARIOUS	19 6
****	PLOT SCALE * 40.0000 '/ in.	CHECKED -	REVISED ~	DEPARTMENT OF TRANSPORTATION				+05 WEE	D SPRAYING 2017-1	CONTRACT N	NO. 70C45
MCDECNAME	PLOT DATE = 8/18/2016	DATE -	REVISED -		SCALE: N/A	SHEET 1 OF 1 SHEETS STA.	TO STA.		ILLINOIS FED. A	AID PROJECT	

I-74 VERMILION COUNTY

					K0029636	X0325947	
ROUTE	LOCATION	STARTING LOCATION	ENDING LOCATION	ESTIMATED	ESCORT XP HERBICIDE	MILESTONE VM	URBAN / RURAL
				AREA			
				ACRES	POUND	GALLON	
I - 74	WB EOS TO FENCE	INDIANA STATE LINE	WEST OF LYNCH RD. INTERCHANGE	15.90	0.7	0.7	URBAN
I - 74	EB EOS TO FENCE	INDIANA STATE LINE	WEST OF LYNCH RD. INTERCHANGE	15.90	0.7	0.7	URBAN
I - 74	MEDIAN	INDIANA STATE LINE	WEST OF LYNCH RD. INTERCHANGE	2.37	0.1	0.1	URBAN
I - 74	WB EOS TO FENCE	WEST OF LYNCH RD. INTERCHANGE	EAST OF BOWMAN AVE. INTERCHANGE (DANVILLE)	39.48	1.9	1.9	URBAN
I - 74	EB EOS TO FENCE	WEST OF LYNCH RD. INTERCHANGE	EAST OF BOWMAN AVE. INTERCHANGE (DANVILLE)	39.48	1.9	1.9	URBAN
I - 74	MEDIAN	WEST OF LYNCH RD. INTERCHANGE	EAST OF BOWMAN AVE. INTERCHANGE (DANVILLE)	12.88	0.6	0.6	URBAN
I - 74	WB EOS TO FENCE	EAST OF BOWMAN AVE. INTERCHANGE (DANVILLE)	EAST OF THE VERMILION RIVER (DANVILLE)	13.80	0.6	0.6	URBAN
I - 74	EB EOS TO FENCE	EAST OF BOWMAN AVE. INTERCHANGE (DANVILLE)	EAST OF THE VERMILION RIVER (DANVILLE)	13.80	0.6	0.6	URBAN
I - 74	MEDIAN	EAST OF BOWMAN AVE. INTERCHANGE (DANVILLE)	EAST OF THE VERMILION RIVER (DANVILLE)	1.94	0.1	0.1	URBAN
I - 74	WB EOS TO FENCE	WEST VERMILION RIVER (DANVILLE)	EAST OF IL. 1 INTERCHANGE (DANVILLE)	11.78	0.6	0.6	URBAN
I - 74	EB EOS TO FENCE	WEST VERMILION RIVER (DANVILLE)	EAST OF IL. 1 INTERCHANGE (DANVILLE)	11.78	0.6	0.6	URBAN
I - 74	MEDIAN	WEST VERMILION RIVER (DANVILLE)	EAST OF IL. 1 INTERCHANGE (DANVILLE)	2.79	0.1	0.1	URBAN
I - 74	WB EOS TO FENCE	EAST OF IL. 1 INTERCHANGE (DANVILLE)	WEST OF IL. 1 INTERCHANGE (DANVILLE)	22.82	1.1	1.1	URBAN
I - 74	EB EOS TO FENCE	EAST OF IL. 1 INTERCHANGE (DANVILLE)	WEST OF IL. 1 INTERCHANGE (DANVILLE)	22.82	1.1	1.1	URBAN
I - 74	MEDIAN	EAST OF IL. 1 INTERCHANGE (DANVILLE)	WEST OF IL. 1 INTERCHANGE (DANVILLE)	2.60	0.1	0.1	URBAN
I - 74	WB EOS TO FENCE	WEST OF IL. 1 INTERCHANGE (DANVILLE)	EAST OF G STREET INTERCHANGE (TILTON)	2.91	0.1	0.1	URBAN
I - 74	EB EOS TO FENCE	WEST OF IL. 1 INTERCHANGE (DANVILLE)	EAST OF G STREET INTERCHANGE (TILTON)	2.91	0.1	0.1	URBAN
I - 74	MEDIAN	WEST OF IL. 1 INTERCHANGE (DANVILLE)	EAST OF G STREET INTERCHANGE (TILTON)	0.81	0.0	0.0	URBAN
			ESTIMATED TOTALS	236.77	11.0	11.0	
			URBAN ESTIMATED TOTALS	236.77	11.0	11.0	
APPLICATIO	N RATES:		RURAL ESTIMATED TOTALS	0.00	0.0	0.0	

MILESTONE: 6.0 OUNCES (LIQUID) / ACRE

FILE NAME =	USER NAME = piersonbr	DESIGNED -	REVISED -					F.A.	SECTION	COUNTY	TOTAL	SHEET
pw:\\ILØ84EBIDINTEG.:ll:nois.gov:PWIDOT\Do	cuments\IDOT Offices\District 5\Projects\D57	0 03BXWW Data\Đesign\D570C45-sht-schedule	.⊨gREVISED -	STATE OF ILLINOIS		SCHEDULE OF QUANTITIES		VAR.	*	VARIOUS	19	7
	PLOT SCALE = 40.0000 '/ in.	CHECKED -	REVISED -	DEPARTMENT OF TRANSPORTATION				•D5 WEED	SPRAYING 2017-1	CONTRACT	NO.	70C45
\$MODELNAME\$	PLOT DATE = 8/18/2016	DATE -	REVISED -		SCALE: N/A	SHEET 1 OF 12 SHEETS STA.	TO STA.		ILLINOIS FED. A			

I-74 VERMILION COUNTY

					K0029636	X0325947	
ROUTE	LOCATION	STARTING LOCATION	ENDING LOCATION	ESTIMATED	ESCORT XP HERBICIDE	MILESTONE VM	URBAN / RURAL
				AREA			
				ACRES	POUND	GALLON	
I - 74	WB EOS TO FENCE	EAST OF G STREET INTERCHANGE (TILTON)	WEST OF G STREET INTERCHANGE (TILTON)	6.17	0.3	0.3	URBAN
I - 74	EB EOS TO FENCE	EAST OF G STREET INTERCHANGE (TILTON)	WEST OF G STREET INTERCHANGE (TILTON)	6.17	0.3	0.3	URBAN
I - 74	MEDIAN	EAST OF G STREET INTERCHANGE (TILTON)	WEST OF G STREET INTERCHANGE (TILTON)	1.36	0.1	0.1	URBAN
I -74	WB EOS TO FENCE	WEST OF G STREET INTERCHANGE (TILTON)	EAST OF THE SALT FORK VERMILION RIVER	31.26	1.5	1.5	RURAL
I -74	EB EOS TO FENCE	WEST OF G STREET INTERCHANGE (TILTON)	EAST OF THE SALT FORK VERMILION RIVER	31.26	1.5	1.5	RURAL
I -74	MEDIAN	WEST OF G STREET INTERCHANGE (TILTON)	EAST OF THE SALT FORK VERMILION RIVER	8.46	0.4	0.4	RURAL
I -74	WB EOS TO FENCE	WEST OF SALT FORK VERMILION RIVER	EAST OF US 150 INTER. (M. L. KING DR.)	16.64	0.8	0.8	URBAN
I -74	EB EOS TO FENCE	WEST OF SALT FORK VERMILION RIVER	EAST OF US 150 INTER. (M. L. KING DR.)	16.64	0.8	0.8	URBAN
I -74	MEDIAN	WEST OF SALT FORK VERMILION RIVER	EAST OF US 150 INTER. (M. L. KING DR.)	3.03	0.1	0.1	URBAN
I -74	WB EOS TO FENCE	EAST OF US 150 INTER. (M.L. KING DR.)	WEST OF US 150 INTER. (M. L. KING DR.)	23.24	1.1	1.1	URBAN
I -74	EB EOS TO FENCE	EAST OF US 150 INTER. (M.L. KING DR.)	WEST OF US 150 INTER. (M. L. KING DR.)	23.24	1.1	1.1	URBAN
I -74	MEDIAN	EAST OF US 150 INTER. (M.L. KING DR.)	WEST OF US 150 INTER. (M. L. KING DR.)	1.59	0.1	0.1	URBAN
I -74	WB EOS TO FENCE	WEST OF US 150 INTER. (M.L. KING DR.)	1/4 MILE EAST OF OVERHEAD SN 092-0127 (SKYLINE DR.)	13.98	0.7	0.7	RURAL
I -74	EB EOS TO FENCE	WEST OF US 150 INTER. (M.L. KING DR.)	1/4 MILE EAST OF OVERHEAD SN 092-0127 (SKYLINE DR.)	13.98	0.7	0.7	RURAL
I -74	MEDIAN	WEST OF US 150 INTER. (M.L. KING DR.)	1/4 MILE EAST OF OVERHEAD SN 092-0127 (SKYLINE DR.)	2.17	0.1	0.1	RURAL
I -74	WB EOS TO FENCE	ON RAMP WEST OF WB REST AREA	EAST OF OAKWOOD INTERCHANGE	8.45	0.4	0.4	RURAL
I -74	EB EOS TO FENCE	OFF RAMP EAST OF WB REST AREA	EAST OF OAKWOOD INTERCHANGE	14.31	0.7	0.7	RURAL
I -74	MEDIAN	OFF RAMP EAST OF WB REST AREA	EAST OF OAKWOOD INTERCHANGE	6.83	0.3	0.3	RURAL
			ESTIMATED TOTALS	228.78	11.0	11.0	
			URBAN ESTIMATED TOTALS	98.08	4.7	4.7	
APPLICATIO	N RATES:		RURAL ESTIMATED TOTALS	130.70	6.3	6.3	

MILESTONE: 6.0 OUNCES (LIQUID) / ACRE

ESCORT XP HERBICIDE: 0.75 OUNCES (DRY) / ACRE

pw:\\IL084EBIDINTEG.ill:nois.gov:PWIDOT\Documents\IDOT\Offices\District 5\Projects\D57#Q9#WMMData\Design\D570C45-sht-schedule.bdfEVISED - STATE OF ILLINOIS	ľ	PLOT SCALE = 40.0000 '/ in.	CHECKED -	REVISED -	DEPARTMENT OF TRANSPORTA	TION
FILE NAME : USER NAME : piersonbr DESIGNED - REVISED -	I ⊢	'			STATE OF ILLINOIS	

		S	CHEDI	ULE	OF QU	ANTITIE	S
SCALE: N/A	SHEET	2	OF	12	SHEETS	STA.	

F.A. RTE.		SECTION		COUNTY	TOTAL SHEETS	SHE
VAR.		*		VARIOUS	19	8
•D5	WEED	SPRAYING 2017	-1	CONTRACT	NO. 7	OC4
		ILLINOIS	FED. Al	D PROJECT		

TO STA.

I-74 VERMILION COUNTY

					K0029636	X0325947	
ROUTE	LOCATION	STARTING LOCATION	ENDING LOCATION	ESTIMATED	ESCORT XP HERBICIDE	MILESTONE VM	URBAN / RURAL
				AREA			
				ACRES	POUND	GALLON	
I -74	WB EOS TO FENCE	EAST OF OAKWOOD INTERCHANGE	WEST OF OAKWOOD INTERCHANGE	25.54	1.2	1.2	RURAL
I -74	EB EOS TO FENCE	EAST OF OAKWOOD INTERCHANGE	WEST OF OAKWOOD INTERCHANGE	25.54	1.2	1.2	RURAL
I -74	MEDIAN	EAST OF OAKWOOD INTERCHANGE	WEST OF OAKWOOD INTERCHANGE	2.09	0.1	0.1	RURAL
I -74	WB EOS TO FENCE	WEST OF OAKWOOD INTERCHANGE	EAST OF IL 49 NORTH INTERCHANGE	47.89	2.2	2.2	RURAL
I -74	EB EOS TO FENCE	WEST OF OAKWOOD INTERCHANGE	EAST OF IL 49 NORTH INTERCHANGE	47.89	2.2	2.2	RURAL
I -74	MEDIAN	WEST OF OAKWOOD INTERCHANGE	EAST OF IL 49 NORTH INTERCHANGE	23.47	1.1	1.1	RURAL
I -74	WB EOS TO FENCE	EAST OF IL 49 NORTH INTERCHANGE	WEST OF IL 49 NORTH INTERCHANGE	22.42	1.1	1.1	RURAL
I -74	EB EOS TO FENCE	EAST OF IL 49 NORTH INTERCHANGE	WEST OF IL 49 NORTH INTERCHANGE	22.42	1.1	1.1	RURAL
I -74	MEDIAN	EAST OF IL 49 NORTH INTERCHANGE	WEST OF IL 49 NORTH INTERCHANGE	1.98	0.1	0.1	RURAL
I -74	WB EOS TO FENCE	WEST OF IL 49 NORTH INTERCHANGE	VERMILION / CHAMPAIGN COUNTY LINE	11.95	0.6	0.6	RURAL
I -74	EB EOS TO FENCE	WEST OF IL 49 NORTH INTERCHANGE	VERMILION / CHAMPAIGN COUNTY LINE	11.95	0.6	0.6	RURAL
I -74	MEDIAN	WEST OF IL 49 NORTH INTERCHANGE	VERMILION / CHAMPAIGN COUNTY LINE	6.83	0.3	0.3	RURAL
	·		ESTIMATED TOTALS	249.97	11.8	11.8	
			URBAN ESTIMATED TOTALS	0.00	0.0	0.0	
APPLICATIO	N RATES:		RURAL ESTIMATED TOTALS	249.97	11.8	11.8	

MILESTONE: 6.0 OUNCES (LIQUID) / ACRE

VERMILION / CHAMPAIGN COUNTY LINE	11.95	0.6	0.6	RURAL
VERMILION / CHAMPAIGN COUNTY LINE	11.95	0.6	0.6	RURAL
VERMILION / CHAMPAIGN COUNTY LINE	6.83	0.3	0.3	RURAL
ESTIMATED TOTALS	249.97	11.8	11.8	
URBAN ESTIMATED TOTALS	0.00	0.0	0.0	
RURAL ESTIMATED TOTALS	249.97	11.8	11.8	
	VERMILION / CHAMPAIGN COUNTY LINE VERMILION / CHAMPAIGN COUNTY LINE ESTIMATED TOTALS URBAN ESTIMATED TOTALS	VERMILION / CHAMPAIGN COUNTY LINE 11.95 VERMILION / CHAMPAIGN COUNTY LINE 6.83 ESTIMATED TOTALS 249.97 URBAN ESTIMATED TOTALS 0.00	VERMILION / CHAMPAIGN COUNTY LINE 11.95 0.6 VERMILION / CHAMPAIGN COUNTY LINE 6.83 0.3 ESTIMATED TOTALS 249.97 11.8 URBAN ESTIMATED TOTALS 0.00 0.0	VERMILION / CHAMPAIGN COUNTY LINE 11.95 0.6 0.6 VERMILION / CHAMPAIGN COUNTY LINE 6.83 0.3 0.3 ESTIMATED TOTALS 249.97 11.8 11.8 URBAN ESTIMATED TOTALS 0.00 0.0 0.0

\$MODELNAME\$	PLOT DATE = 8/18/2016	DATE -	REVISED -
	PLOT SCALE = 40.0000 '/ in.	CHECKED -	REVISED -
pw:\\ILØ84EBIDINTEG.:ll:nois.gov:PWIDOT\Do	cuments\IDOT Offices\District 5\Projects\D57	0 0-B ANYI Data\-Design\D570C45-sht-schedule.	μ β EVISED -
FILE NAME =	USER NAME = piersonbr	DESIGNED -	REVISED -

STATE OF ILLINOIS	
DEPARTMENT OF TRANSPORTATION	

SCHEDULE OF QUANTITIES								F.A. RTE.	SECTION	COUNTY	TOTAL SHEETS	SHEET NO.
		SU	HED	ULE	OF QUA	ANTITIES		VAR.	*	VARIOUS	19	9
							•D5	WEED SPRAYING 2017-1	CONTRACT	NO. 1	70C45	
SCALE: N/A	SHEET	3	OF	12	SHEETS	STA.	TO STA.	ILLINOIS FED. AID PROJECT				

I-74 CHAMPAIGN COUNTY

K0029636	X0325947	
		_

					K0029030	AU325947	
ROUTE	LOCATION	STARTING LOCATION	ENDING LOCATION	ESTIMATED	ESCORT XP HERBICIDE	MILESTONE VM	URBAN / RURAL
				AREA			
				ACRES	POUND	GALLON	
I -74	WB EOS TO FENCE	VERMILION / CHAMPAIGN COUNTY LINE	EAST OF IL 49 SOUTH INTERCHANGE (OGDEN)	4.35	0.2	0.2	RURAL
I -74	EB EOS TO FENCE	VERMILION / CHAMPAIGN COUNTY LINE	EAST OF IL 49 SOUTH INTERCHANGE (OGDEN)	4.35	0.2	0.2	RURAL
I -74	MEDIAN	VERMILION / CHAMPAIGN COUNTY LINE	EAST OF IL 49 SOUTH INTERCHANGE (OGDEN)	2.87	0.1	0.1	RURAL
I -74	WB EOS TO FENCE	EAST OF IL 49 SOUTH INTERCHANGE (OGDEN)	WEST OF IL 49 SOUTH INTERCHANGE (OGDEN)	26.21	1.2	1.2	RURAL
I -74	EB EOS TO FENCE	EAST OF IL 49 SOUTH INTERCHANGE (OGDEN)	WEST OF IL 49 SOUTH INTERCHANGE (OGDEN)	26.21	1.2	1.2	RURAL
I -74	MEDIAN	EAST OF IL 49 SOUTH INTERCHANGE (OGDEN)	WEST OF IL 49 SOUTH INTERCHANGE (OGDEN)	2.06	0.1	0.1	RURAL
I -74	WB EOS TO FENCE	WEST OF IL 49 SOUTH INTERCHANGE (OGDEN)	EAST OF ST. JOSEPH INTERCHANGE	48.19	2.3	2.3	RURAL
I -74	EB EOS TO FENCE	WEST OF IL 49 SOUTH INTERCHANGE (OGDEN)	EAST OF ST. JOSEPH INTERCHANGE	48.19	2.3	2.3	RURAL
I -74	MEDIAN	WEST OF IL 49 SOUTH INTERCHANGE (OGDEN)	EAST OF ST. JOSEPH INTERCHANGE	15.63	0.7	0.7	RURAL
I -74	WB EOS TO FENCE	EAST OF ST. JOSEPH INTERCHANGE	WEST OF ST. JOSEPH INTERCHANGE	13.09	0.6	0.6	URBAN
I -74	EB EOS TO FENCE	EAST OF ST. JOSEPH INTERCHANGE	WEST OF ST. JOSEPH INTERCHANGE	13.09	0.6	0.6	URBAN
I -74	MEDIAN	EAST OF ST. JOSEPH INTERCHANGE	WEST OF ST. JOSEPH INTERCHANGE	1.49	0.1	0.1	URBAN
			ESTIMATED TOTALS	205.73	9.6	9.6	
			URBAN ESTIMATED TOTALS	27.67	1.3	1.3	
APPLICATIO	N RATES:		RURAL ESTIMATED TOTALS	178.06	8.3	8.3	
APPLICATIO	N RATES:		RURAL ESTIMATED TOTALS	178.06	8.3	8.3	_

MILESTONE: 6.0 OUNCES (LIQUID) / ACRE

	EAST OF ST. JOSEPH INTERCHANGE	WEST OF ST. JOSEPH INTERCHANGE	13.09	0.6	0.6	URBAN
	EAST OF ST. JOSEPH INTERCHANGE	WEST OF ST. JOSEPH INTERCHANGE	1.49	0.1	0.1	URBAN
		ESTIMATED TOTALS	205.73	9.6	9.6	
		URBAN ESTIMATED TOTALS	27.67	1.3	1.3	
		RURAL ESTIMATED TOTALS	178.06	8.3	8.3	
/ ACF	RE					

FILE NAME =	USER NAME = piersonbr	DESIGNED -	REVISED -
pw:\\IL084EBIDINTEG.:111:no:s.gov:PWIDOT\Do	cuments\IDOT Offices\District 5\Projects\D57	0 05 AVVI Data\Đesign\D570C45-sht-schedule.	⊎ gR EVISED -
	PLOT SCALE = 40.0000 '/ in.	CHECKED -	REVISED -
\$MODELNAME\$	PLOT DATE = 8/18/2016	DATE -	REVISED -

STATE OF ILLINOIS	
DEPARTMENT OF TRANSPORTATION	

								F.A. RTE.	SECTION	COUNTY	TOTAL SHEETS	SHEET NO.
	SCHEDULE OF QUANTITIES							VAR.	*	VARIOUS	19	10
						•D5	WEED SPRAYING 2017-1	CONTRACT	NO. 7	70C45		
N/A SHEET 4 OF 12 SHEETS STA. TO STA.					ILLINOIS FED. AI	D PROJECT						

I-74 VARIOUS COUNTIES

K0029636

X0325947

					KUU29030	AU325947	
ROUTE	LOCATION	STARTING LOCATION	ENDING LOCATION	ESTIMATED	ESCORT XP HERBICIDE	MILESTONE VM	URBAN / RURAL
				AREA			
				ACRES	POUND	GALLON	
SPC	OT SPRAYING ONLY						
I -74	WB EOS TO FENCE	WEST OF I - 74 / I - 57 INTERCHANGE	CHAMPAIGN / PIATT COUNTY LINE	14.00	0.7	0.7	URBAN
I -74	EB EOS TO FENCE	WEST OF I - 74 / I - 57 INTERCHANGE	CHAMPAIGN / PIATT COUNTY LINE	14.00	0.7	0.7	URBAN
I -74	MEDIAN	WEST OF I - 74 / I - 57 INTERCHANGE	CHAMPAIGN / PIATT COUNTY LINE	10.00	0.5	0.5	URBAN
I -74	WB EOS TO FENCE	CHAMPAIGN / PIATT COUNTY LINE	PIATT / DEWITT COUNTY LINE	13.00	0.6	0.6	RURAL
I -74	EB EOS TO FENCE	CHAMPAIGN / PIATT COUNTY LINE	PIATT / DEWITT COUNTY LINE	13.00	0.6	0.6	RURAL
I -74	MEDIAN	CHAMPAIGN / PIATT COUNTY LINE	PIATT / DEWITT COUNTY LINE	7.00	0.3	0.3	RURAL
I -74	WB EOS TO FENCE	PIATT / DEWITT COUNTY LINE	DEWITT / MCLEAN COUNTY LINE	8.60	0.4	0.4	RURAL
I -74	EB EOS TO FENCE	PIATT / DEWITT COUNTY LINE	DEWITT / MCLEAN COUNTY LINE	8.60	0.4	0.4	RURAL
I -74	MEDIAN	PIATT / DEWITT COUNTY LINE	DEWITT / MCLEAN COUNTY LINE	4.50	0.2	0.2	RURAL
I -74	WB EOS TO FENCE	DEWITT / MCLEAN COUNTY LINE	EAST OF US 136 INTERCHANGE	2.70	0.1	0.1	RURAL
I -74	EB EOS TO FENCE	DEWITT / MCLEAN COUNTY LINE	EAST OF US 136 INTERCHANGE	2.70	0.1	0.1	RURAL
I -74	MEDIAN	DEWITT / MCLEAN COUNTY LINE	EAST OF US 136 INTERCHANGE	1.90	0.1	0.1	RURAL
			ESTIMATED TOTALS	100.00	4.7	4.7	
			URBAN ESTIMATED TOTALS	38.00	1.9	1.9	
APPLICATIO	N RATES:		RURAL ESTIMATED TOTALS	62.00	2.8	2.8	

MILESTONE: 6.0 OUNCES (LIQUID) / ACRE

FILE NAME =	USER NAME = piersonbr	DESIGNED -	REVISED -	Ī
pw:\\ILØ84EBIDINTEG.:llinois.gov:PWIDOT\Do	cuments\IDOT Offices\District 5\Projects\D57	0 038 AUMO Data\Đesign\D570C45-sht-schedule.	⊣ gR EVISED -	
	PLOT SCALE = 40.0000 '/ in.	CHECKED -	REVISED -	
\$MODELNAME\$	PLOT DATE = 8/18/2016	DATE -	REVISED -	
				_

STATE OF	ILLINOIS
DEPARTMENT OF	TRANSPORTATION

									F.A. RTE.	SECTION	COUNTY	TOTAL SHEETS	SHEET NO.
			SC	HED	ULE	OF QUA	ANTITIES		VAR.	VAR. * VARIOL			11
•D5 WEEL					WEED SPRAYING 2017-1	CONTRACT	NO. 1	70C45					
	SCALE: N/A	SHEET	5	0F	12	SHEETS	STA.	TO STA.	ILLINOIS FED. AID PROJECT				

I-74 MCLEAN COUNTY

					K0029636	X0325947	
ROUTE	LOCATION	STARTING LOCATION	ENDING LOCATION	ESTIMATED	ESCORT XP HERBICIDE	MILESTONE VM	URBAN / RURAL
				AREA			
				ACRES	POUND	GALLON	
I -74	WB EOS TO FENCE	EAST OF US 136 INTERCHANGE	WEST OF US 136 INTERCHANGE	22.78	1.1	1.1	RURAL
I -74	EB EOS TO FENCE	EAST OF US 136 INTERCHANGE	WEST OF US 136 INTERCHANGE	22.78	1.1	1.1	RURAL
I -74	MEDIAN	EAST OF US 136 INTERCHANGE	WEST OF US 136 INTERCHANGE	3.51	0.2	0.2	RURAL
I -74	WB EOS TO FENCE	WEST OF US 136 INTERCHANGE	EAST OF CH 21 INTERCHANGE (LEROY)	16.76	0.8	0.8	RURAL
I -74	EB EOS TO FENCE	WEST OF US 136 INTERCHANGE	EAST OF CH 21 INTERCHANGE (LEROY)	16.76	0.8	0.8	RURAL
I -74	MEDIAN	WEST OF US 136 INTERCHANGE	EAST OF CH 21 INTERCHANGE (LEROY)	11.00	0.5	0.5	RURAL
1-74	WB EOS TO FENCE	EAST OF CH 21 INTERCHANGE (LEROY)	WEST OF CH 21 INTERCHANGE (LEROY)	23.07	1.1	1.1	RURAL
I -74	EB EOS TO FENCE	EAST OF CH 21 INTERCHANGE (LEROY)	WEST OF CH 21 INTERCHANGE (LEROY)	23.07	1.1	1.1	RURAL
I -74	MEDIAN	EAST OF CH 21 INTERCHANGE (LEROY)	WEST OF CH 21 INTERCHANGE (LEROY)	4.01	0.2	0.2	RURAL
I -74	WB EOS TO FENCE	WEST OF CH 21 INTERCHANGE (LEROY)	EAST OF CH 36 INTERCHANGE (DOWNS)	43.24	2.0	2.0	RURAL
I -74	EB EOS TO FENCE	WEST OF CH 21 INTERCHANGE (LEROY)	EAST OF CH 36 INTERCHANGE (DOWNS)	43.24	2.0	2.0	RURAL
I -74	MEDIAN	WEST OF CH 21 INTERCHANGE (LEROY)	EAST OF CH 36 INTERCHANGE (DOWNS)	44.78	2.1	2.1	RURAL
I -74	WB EOS TO FENCE	EAST OF CH 36 INTERCHANGE (DOWNS)	WEST OF CH 36 INTERCHANGE (DOWNS)	15.38	0.7	0.7	URBAN
I -74	EB EOS TO FENCE	EAST OF CH 36 INTERCHANGE (DOWNS)	WEST OF CH 36 INTERCHANGE (DOWNS)	15.38	0.7	0.7	URBAN
I -74	MEDIAN	EAST OF CH 36 INTERCHANGE (DOWNS)	WEST OF CH 36 INTERCHANGE (DOWNS)	2.67	0.1	0.1	URBAN
I -74	WB EOS TO FENCE	WEST OF CH 36 INTERCHANGE (DOWNS)	EAST OF US 51 INTERCHANGE (BLOOMINGTON)	44.87	2.1	2.1	URBAN
I -74	EB EOS TO FENCE	WEST OF CH 36 INTERCHANGE (DOWNS)	EAST OF US 51 INTERCHANGE (BLOOMINGTON)	44.87	2.1	2.1	URBAN
I -74	MEDIAN	WEST OF CH 36 INTERCHANGE (DOWNS)	EAST OF US 51 INTERCHANGE (BLOOMINGTON)	46.47	2.2	2.2	URBAN
	<u>'</u>		ESTIMATED TOTALS	444.64	20.9	20.9	
			URBAN ESTIMATED TOTALS	169.64	7.9	7.9	
APPLICATIO	N RATES:		RURAL ESTIMATED TOTALS	275.00	13.0	13.0	

MILESTONE: 6.0 OUNCES (LIQUID) / ACRE

ESCORT XP HERBICIDE: 0.75 OUNCES (DRY) / ACRE

F	FILE NAME =	USER NAME = piersonbr	DESIGNED -	REVISED -					PTF S	SECTION
F	ow:\\ILØ84EBIDINTEG.:ll:no:s.gov:PWIDOT\Do	numents\IDOT Offices\District 5\Projects\D57	00 08/AUMI Data\Đesign\D570C45-sht-schedule.	⊭ gR EVISED -	STATE OF ILLINOIS		SCHEDULE OF QUANTITIES		VAR.	
		PLOT SCALE = 40.0000 '/ in.	CHECKED -	REVISED -	DEPARTMENT OF TRANSPORTATION					AYING 20
s	\$MODELNAME\$	PLOT DATE = 8/18/2016	DATE -	REVISED -		SCALE: N/A	SHEET 6 OF 12 SHEETS STA.	TO STA.		ILLINO

2017-1 CONTRACT NO. 70C45

I-74 / I-55 MCLEAN COUNTY

					K0029636	X0325947	
ROUTE	LOCATION	STARTING LOCATION	ENDING LOCATION	ESTIMATED	ESCORT XP HERBICIDE	MILESTONE VM	URBAN / RURAL
				AREA			
				ACRES	POUND	GALLON	
I -74	WB EOS TO FENCE	EAST OF US 51 INTERCHANGE (BLOOMINGTON)	WEST OF US 51 INTERCHANGE (BLOOMINGTON)	13.61	0.6	0.6	URBAN
I -74	EB EOS TO FENCE	EAST OF US 51 INTERCHANGE (BLOOMINGTON)	WEST OF US 51 INTERCHANGE (BLOOMINGTON)	13.61	0.6	0.6	URBAN
I -74	MEDIAN	EAST OF US 51 INTERCHANGE (BLOOMINGTON)	WEST OF US 51 INTERCHANGE (BLOOMINGTON)	2.85	0.1	0.1	URBAN
I -74	WB EOS TO FENCE	WEST OF US 51 INTERCHANGE (BLOOMINGTON)	EAST OF I-55 INTERCHANGE (VET. PRKWY)	9.11	0.4	0.4	URBAN
I -74	EB EOS TO FENCE	WEST OF US 51 INTERCHANGE (BLOOMINGTON)	EAST OF I-55 INTERCHANGE (VET. PRKWY)	9.11	0.4	0.4	URBAN
I -74	MEDIAN	WEST OF US 51 INTERCHANGE (BLOOMINGTON)	EAST OF I-55 INTERCHANGE (VET. PRKWY)	7.26	0.3	0.3	URBAN
I -74 / I-55	WB EOS TO FENCE	EAST OF I-55 INTERCHANGE (VET. PRKWY)	NORTH OF I-55 INTERCHANGE (VET. PRKWY)	57.48	2.7	2.7	URBAN
I -74 / I-55	EB EOS TO FENCE	EAST OF I-55 INTERCHANGE (VET. PRKWY)	NORTH OF I-55 INTERCHANGE (VET. PRKWY)	57.48	2.7	2.7	URBAN
I -74 / I-55	MEDIAN	EAST OF I-55 INTERCHANGE (VET. PRKWY)	NORTH OF I-55 INTERCHANGE (VET. PRKWY)	5.70	0.3	0.3	URBAN
I -74 / I-55	WB EOS TO FENCE	NORTH OF I-55 INTERCHANGE (VET. PRKWY)	SOUTH OF ILL 9 INTERCHANGE (MARKET ST.)	26.62	1.2	1.2	URBAN
I -74 / I-55	EB EOS TO FENCE	NORTH OF I-55 INTERCHANGE (VET. PRKWY)	SOUTH OF ILL 9 INTERCHANGE (MARKET ST.)	26.62	1.2	1.2	URBAN
I -74 / I-55	WB EOS TO FENCE	SOUTH OF ILL 9 INTERCHANGE (MARKET ST.)	NORTH OF ILL 9 INTERCHANGE (MARKET ST.)	27.92	1.3	1.3	URBAN
I -74 / I-55	EB EOS TO FENCE	SOUTH OF ILL 9 INTERCHANGE (MARKET ST.)	NORTH OF ILL 9 INTERCHANGE (MARKET ST.)	27.92	1.3	1.3	URBAN
I -74 / I-55	WB EOS TO FENCE	NORTH OF ILL 9 INTERCHANGE (MARKET ST.)	SOUTH OF I-55 INTERCHANGE (NORMAL)	32.48	1.5	1.5	URBAN
I -74 / I-55	EB EOS TO FENCE	NORTH OF ILL 9 INTERCHANGE (MARKET ST.)	SOUTH OF I-55 INTERCHANGE (NORMAL)	32.48	1.5	1.5	URBAN
I -74 / I-55	WB EOS TO FENCE	SOUTH OF I-55 INTERCHANGE (NORMAL)	WEST OF I-55 INTERCHANGE (NORMAL)	56.70	2.7	2.7	URBAN
I -74 / I-55	EB EOS TO FENCE	SOUTH OF I-55 INTERCHANGE (NORMAL)	WEST OF I-55 INTERCHANGE (NORMAL)	56.70	2.7	2.7	URBAN
I -74 / I-55	MEDIAN	SOUTH OF I-55 INTERCHANGE (NORMAL)	WEST OF I-55 INTERCHANGE (NORMAL)	5.70	0.3	0.3	URBAN
			ESTIMATED TOTALS	469.35	21.8	21.8	
			URBAN ESTIMATED TOTALS	469.35	21.8	21.8	
APPLICATIO	N RATES:		RURAL ESTIMATED TOTALS	0.00	0.0	0.0	

MILESTONE: 6.0 OUNCES (LIQUID) / ACRE

FILE NAME =	USER NAME = piersonbr	DESIGNED -	REVISED -					F.A.	SECTION	COUNTY	TOTAL	SHEET
pw:\\ILØ84EBIDINTEG.:ll:no:s.gov:PWIDOT\Do	cuments\IDOT Offices\District 5\Projects\D57	0035XXXXXIData\Đesign\D570C45-sht-schedule	.⊨ <mark>dRE</mark> VISED –	STATE OF ILLINOIS		SCHEDULE OF QUANTITIES		VAR.	*	VARIOUS	19	13
	PLOT SCALE = 40.0000 '/ in.	CHECKED -	REVISED -	DEPARTMENT OF TRANSPORTATION				•D5 WF	FD SPRAYING 2017-1	CONTRACT	NO. 7	0C45
\$MODELNAME\$	PLOT DATE = 8/18/2016	DATE -	REVISED -		SCALE: N/A	SHEET 7 OF 12 SHEETS STA.	TO STA.		ILLINOIS FED. A	AID PROJECT		

I-74 MCLEAN COUNTY

K0029030	AU323941
SOORT VE LIEBBIOIRE	MIL FOTONE V

					KUU29636	XU325947	
ROUTE	LOCATION	STARTING LOCATION	ENDING LOCATION	ESTIMATED	ESCORT XP HERBICIDE	MILESTONE VM	URBAN / RURAL
				AREA			
				ACRES	POUND	GALLON	
I -74	WB EOS TO FENCE	WEST OF I-55 INTERCHANGE (NORMAL)	EAST OF US 150 INTERCHANGE	12.73	0.6	0.6	URBAN
I -74	EB EOS TO FENCE	WEST OF I-55 INTERCHANGE (NORMAL)	EAST OF US 150 INTERCHANGE	12.73	0.6	0.6	URBAN
I -74	MEDIAN	WEST OF I-55 INTERCHANGE (NORMAL)	EAST OF US 150 INTERCHANGE	8.48	0.4	0.4	URBAN
I -74	WB EOS TO FENCE	EAST OF US 150 INTERCHANGE	WEST OF US 150 INTERCHANGE	17.92	0.8	0.8	RURAL
I -74	EB EOS TO FENCE	EAST OF US 150 INTERCHANGE	WEST OF US 150 INTERCHANGE	17.92	0.8	0.8	RURAL
I -74	MEDIAN	EAST OF US 150 INTERCHANGE	WEST OF US 150 INTERCHANGE	4.14	0.2	0.2	RURAL
I -74	WB EOS TO FENCE	WEST OF US 150 INTERCHANGE	EAST OF CH 53 INTERCHANGE (CARLOCK)	25.07	1.2	1.2	RURAL
I -74	EB EOS TO FENCE	WEST OF US 150 INTERCHANGE	EAST OF CH 53 INTERCHANGE (CARLOCK)	25.07	1.2	1.2	RURAL
I -74	MEDIAN	WEST OF US 150 INTERCHANGE	EAST OF CH 53 INTERCHANGE (CARLOCK)	31.90	1.5	1.5	RURAL
I -74	WB EOS TO FENCE	EAST OF CH 53 INTERCHANGE (CARLOCK)	WEST OF CH 53 INTERCHANGE (CARLOCK)	12.63	0.6	0.6	RURAL
I -74	EB EOS TO FENCE	EAST OF CH 53 INTERCHANGE (CARLOCK)	WEST OF CH 53 INTERCHANGE (CARLOCK)	12.63	0.6	0.6	RURAL
I -74	MEDIAN	EAST OF CH 53 INTERCHANGE (CARLOCK)	WEST OF CH 53 INTERCHANGE (CARLOCK)	2.92	0.1	0.1	RURAL
I -74	WB EOS TO FENCE	WEST OF CH 53 INTERCHANGE (CARLOCK)	MCLEAN / WOODFORD COUNTY LINE	5.87	0.3	0.3	RURAL
I -74	EB EOS TO FENCE	WEST OF CH 53 INTERCHANGE (CARLOCK)	MCLEAN / WOODFORD COUNTY LINE	5.87	0.3	0.3	RURAL
I -74	MEDIAN	WEST OF CH 53 INTERCHANGE (CARLOCK)	MCLEAN / WOODFORD COUNTY LINE	7.47	0.4	0.4	RURAL
-			ESTIMATED TOTALS	203.35	9.6	9.6	
			URBAN ESTIMATED TOTALS	33.94	1.6	1.6	
APPLICATIO	N RATES:		RURAL ESTIMATED TOTALS	169.41	8.0	8.0	
					1		

MILESTONE: 6.0 OUNCES (LIQUID) / ACRE

FILE NAME =	USER NAME = piersonbr	DESIGNED -	REVISED -	Ī
pw:\\ILØ84EBIDINTEG.:llinois.gov:PWIDOT\Do	cuments\IDOT Offices\District 5\Projects\D57	0 038 AUMO Data\Đesign\D570C45-sht-schedule.	⊣ gR EVISED -	
	PLOT SCALE = 40.0000 '/ in.	CHECKED -	REVISED -	
\$MODELNAME\$	PLOT DATE = 8/18/2016	DATE -	REVISED -	
				_

STATE OF	ILLINOIS
DEPARTMENT OF T	RANSPORTATION

								F.A. RTE.	SECTION	COUNTY	TOTAL SHEETS	SHEET NO.
		SC	HED	ULE	OF QUA	ANTITIES		VAR.	*	VARIOUS	19	14
								•D5	WEED SPRAYING 2017-1	CONTRACT	NO. 1	70C45
SCALE: N/A	SHEET	8	0F	12	SHEETS	STA.	TO STA.		ILLINOIS FED. A	D PROJECT		

I-39 MCLEAN COUNTY

					K0029636	X0325947	
ROUTE	LOCATION	STARTING LOCATION	ENDING LOCATION	ESTIMATED	ESCORT XP HERBICIDE	MILESTONE VM	URBAN / RURAL
				AREA			
				ACRES	POUND	GALLON	
I -39	NB EOS TO FENCE	WEST OF US 51 INTERCHANGE (NORMAL)	NORTH OF US 51 INTERCHANGE (NORMAL)	74.56	3.5	3.5	URBAN
I -39	SB EOS TO FENCE	WEST OF US 51 INTERCHANGE (NORMAL)	NORTH OF US 51 INTERCHANGE (NORMAL)	74.56	3.5	3.5	URBAN
I -39	MEDIAN	WEST OF US 51 INTERCHANGE (NORMAL)	NORTH OF US 51 INTERCHANGE (NORMAL)	8.64	0.4	0.4	URBAN
I -39	NB EOS TO FENCE	NORTH OF US 51 INTERCHANGE (NORMAL)	SOUTH OF BUSINESS US 51 INTERCHANGE	6.72	0.3	0.3	URBAN
I -39	SB EOS TO FENCE	NORTH OF US 51 INTERCHANGE (NORMAL)	SOUTH OF BUSINESS US 51 INTERCHANGE	6.72	0.3	0.3	URBAN
I -39	MEDIAN	NORTH OF US 51 INTERCHANGE (NORMAL)	SOUTH OF BUSINESS US 51 INTERCHANGE	3.97	0.2	0.2	URBAN
I -39	NB EOS TO FENCE	SOUTH OF BUSINESS US 51 INTERCHANGE	NORTH OF BUSINESS US 51 INTERCHANGE	17.65	0.8	0.8	URBAN
I -39	SB EOS TO FENCE	SOUTH OF BUSINESS US 51 INTERCHANGE	NORTH OF BUSINESS US 51 INTERCHANGE	17.65	0.8	0.8	URBAN
I -39	MEDIAN	SOUTH OF BUSINESS US 51 INTERCHANGE	NORTH OF BUSINESS US 51 INTERCHANGE	4.10	0.2	0.2	URBAN
I -39	NB EOS TO FENCE	NORTH OF BUSINESS US 51 INTERCHANGE	SOUTH OF CH 12 INTERCHANGE (HUDSON)	23.30	1.1	1.1	RURAL
I -39	SB EOS TO FENCE	NORTH OF BUSINESS US 51 INTERCHANGE	SOUTH OF CH 12 INTERCHANGE (HUDSON)	23.30	1.1	1.1	RURAL
I -39	MEDIAN	NORTH OF BUSINESS US 51 INTERCHANGE	SOUTH OF CH 12 INTERCHANGE (HUDSON)	12.63	0.6	0.6	RURAL
I -39	NB EOS TO FENCE	SOUTH OF CH 12 INTERCHANGE (HUDSON)	NORTH OF CH 12 INTERCHANGE (HUDSON)	19.82	0.9	0.9	RURAL
I -39	SB EOS TO FENCE	SOUTH OF CH 12 INTERCHANGE (HUDSON)	NORTH OF CH 12 INTERCHANGE (HUDSON)	19.82	0.9	0.9	RURAL
I -39	MEDIAN	SOUTH OF CH 12 INTERCHANGE (HUDSON)	NORTH OF CH 12 INTERCHANGE (HUDSON)	3.92	0.2	0.2	RURAL
I -39	NB EOS TO FENCE	NORTH OF CH 12 INTERCHANGE (HUDSON)	SOUTH OF CH 8 INTERCHANGE	21.11	1.0	1.0	RURAL
I -39	SB EOS TO FENCE	NORTH OF CH 12 INTERCHANGE (HUDSON)	SOUTH OF CH 8 INTERCHANGE	21.11	1.0	1.0	RURAL
I -39	MEDIAN	NORTH OF CH 12 INTERCHANGE (HUDSON)	SOUTH OF CH 8 INTERCHANGE	12.22	0.6	0.6	RURAL
			ESTIMATED TOTALS	371.80	17.4	17.4	
			URBAN ESTIMATED TOTALS	214.57	10.0	10.0	
PPLICATIO	N RATES:		RURAL ESTIMATED TOTALS	157.23	7.4	7.4	

MILESTONE: 6.0 OUNCES (LIQUID) / ACRE

FILE NAME =	USER NAME = piersonbr	DESIGNED -	REVISED	-
pw:\\ILØ84EBIDINTEG.:ll:no:s.gov:PWIDOT\Do	cuments\IDOT Offices\District 5\Projects\D57	0 038 AUMO Data\Đesign\D570C45-sht-schedule.	⊎₩EVISED	-
	PLOT SCALE = 40.0000 '/ in.	CHECKED -	REVISED	-
\$MODELNAME\$	PLOT DATE = 8/18/2016	DATE -	REVISED	-

STATE OF ILLINOIS
DEPARTMENT OF TRANSPORTATION

		_	=					F.A. RTE.	SECTION	COUNTY	TOTAL SHEETS	SHEET NO.
		S	CHED	ULE	OF QUA	ANTITIES		VAR.	*	VARIOUS	19	15
								•D5	WEED SPRAYING 2017-1	CONTRACT	NO. 7	70C45
Ά	SHEET	9	0F	12	SHEETS	STA.	TO STA.		ILLINOIS FED. A	D PROJECT		

I-39 / I-55 MCLEAN COUNTY

					K0029636	X0325947	
ROUTE	LOCATION	STARTING LOCATION	ENDING LOCATION	ESTIMATED	ESCORT XP HERBICIDE	MILESTONE VM	URBAN / RURAL
				AREA			
				ACRES	POUND	GALLON	
I -39	NB EOS TO FENCE	SOUTH OF CH 8 INTERCHANGE	NORTH OF CH 8 INTERCHANGE	18.84	0.9	0.9	RURAL
I -39	SB EOS TO FENCE	SOUTH OF CH 8 INTERCHANGE	NORTH OF CH 8 INTERCHANGE	18.84	0.9	0.9	RURAL
I -39	MEDIAN	SOUTH OF CH 8 INTERCHANGE	NORTH OF CH 8 INTERCHANGE	3.05	0.1	0.1	RURAL
I -39	NB EOS TO FENCE	NORTH OF CH 8 INTERCHANGE	MCLEAN / WOODFORD COUNTY LINE	12.02	0.6	0.6	RURAL
I -39	SB EOS TO FENCE	NORTH OF CH 8 INTERCHANGE	MCLEAN / WOODFORD COUNTY LINE	12.02	0.6	0.6	RURAL
SPO	OT SPRAYING ONLY						
I -55	NB EOS TO FENCE	NORTH OF I-74 INTERCHANGE (NORMAL)	MCLEAN / LIVINGSTON COUNTY LINE	7.50	0.4	0.4	RURAL
I -55	SB EOS TO FENCE	NORTH OF I-74 INTERCHANGE (NORMAL)	MCLEAN / LIVINGSTON COUNTY LINE	7.50	0.4	0.4	RURAL
I -55	MEDIAN	NORTH OF I-74 INTERCHANGE (NORMAL)	MCLEAN / LIVINGSTON COUNTY LINE	5.00	0.2	0.2	RURAL
I -55	NB EOS TO FENCE	LOGAN / MCLEAN COUNTY LINE	I-74 INTERCHANGE / VETERAN'S PRKWY.	5.50	0.3	0.3	RURAL
I -55	SB EOS TO FENCE	LOGAN / MCLEAN COUNTY LINE	I-74 INTERCHANGE / VETERAN'S PRKWY.	5.50	0.3	0.3	RURAL
I -55	MEDIAN	LOGAN / MCLEAN COUNTY LINE	I-74 INTERCHANGE / VETERAN'S PRKWY.	4.00	0.2	0.2	RURAL
'	1		ESTIMATED TOTALS	99.77	4.9	4.9	
			URBAN ESTIMATED TOTALS	0.00	0.0	0.0	
APPLICATIO	N RATES:		RURAL ESTIMATED TOTALS	99.77	4.9	4.9	

MILESTONE: 6.0 OUNCES (LIQUID) / ACRE

FILE NAME =	USER NAME = piersonbr	DESIGNED -	REVISED -
pw:\\ILØ84EBIDINTEG.:llinois.gov:PWIDOT\Do	cuments\IDOT Offices\District 5\Projects\D57	0 038)MMN Data\Đesign\D570C45-sht-schedule.	⊣ Ω EVISED -
	PLOT SCALE = 40.0000 '/ in.	CHECKED -	REVISED -
\$MODELNAME\$	PLOT DATE = 8/18/2016	DATE -	REVISED -

STATE OF	ILLINOIS
DEPARTMENT OF	TRANSPORTATION

			==.					F.A. RTE.	SECTION	COUNTY	TOTAL SHEETS	SHEET NO.
		SC	HEDU	JLE	OF QUA	ANTITIES		VAR.	*	VARIOUS	19	16
								•D5	WEED SPRAYING 2017-1	CONTRACT	NO. 7	70C45
N/A	SHEET	10	0F	12	SHEETS	STA.	TO STA.		ILLINOIS FED. AI	D PROJECT		

VARIOUS ROUTES CHAMPAIGN COUNTY

					K0029636	X0325947	
ROUTE	LOCATION	STARTING LOCATION	ENDING LOCATION	ESTIMATED	ESCORT XP HERBICIDE	MILESTONE VM	URBAN / RURAL
				AREA			
				ACRES	POUND	GALLON	
US-150	ROW TO ROW	MATTIS AVE. IN CHAMPAIGN	DUNCAN RD.	25.05	1.2	1.2	URBAN
US-150	ROW TO ROW	DUNCAN RD.	0.6 MILES EAST OF GRANDVIEW MEMORIAL GARDENS CEMETARY	1.92	0.1	0.1	URBAN
US-150	ROW TO ROW	0.6 MILES EAST OF GRANDVIEW MEMORIAL GARDENS CEMETARY	LINDSEY RD.	3.72	0.2	0.2	RURAL
US-150	NB EOS TO ROW	LINDSEY RD.	PRAIRIE VIEW RD.	15.15	0.7	0.7	URBAN
US-150	ROW TO ROW	WEST OF GLOVER OVERHEAD EAST OF ST. JOE	NORTH OF RAILROAD	1.98	0.1	0.1	URBAN
US-150	ROW TO ROW	SOUTH OF RAILROAD	EAST OF GLOVER OVERHEAD EAST OF ST. JOE	2.15	0.1	0.1	URBAN
ILL 130	ROW TO ROW	WINDSOR RD. SOUTH OF URBANA	CURTIS RD.	12.61	0.6	0.6	URBAN
ILL 130	ROW TO ROW	CURTIS RD.	NORTH VILLAGE LIMITS OF PHILO	56.46	2.6	2.6	RURAL
SPC	OT SPRAYING ONLY						
I -57	NB EOS TO FENCE	FORD / CHAMPAIGN COUNTY LINE	CHAMPAIGN / DOUGLAS COUNTY LINE	29.00	1.4	1.4	RURAL
I -57	SB EOS TO FENCE	FORD / CHAMPAIGN COUNTY LINE	CHAMPAIGN / DOUGLAS COUNTY LINE	29.00	1.4	1.4	RURAL
I -57	MEDIAN	FORD / CHAMPAIGN COUNTY LINE	CHAMPAIGN / DOUGLAS COUNTY LINE	16.00	0.8	0.8	RURAL
I -57	NB EOS TO FENCE	CHAMPAIGN / DOUGLAS COUNTY LINE	DOUGLAS / COLES COUNTY LINE	10.00	0.5	0.5	RURAL
I -57	SB EOS TO FENCE	CHAMPAIGN / DOUGLAS COUNTY LINE	DOUGLAS / COLES COUNTY LINE	10.00	0.5	0.5	RURAL
I -57	MEDIAN	CHAMPAIGN / DOUGLAS COUNTY LINE	DOUGLAS / COLES COUNTY LINE	6.00	0.3	0.3	RURAL
			ESTIMATED TOTALS	219.04	10.5	10.5	
			URBAN ESTIMATED TOTALS	58.86	2.8	2.8	
APPLICATIO	N RATES:		RURAL ESTIMATED TOTALS	160.18	7.7	7.7	

MILESTONE: 6.0 OUNCES (LIQUID) / ACRE

PLOT SCALE = 40.0000 '/ in. CHECKED - REVISED -	auguses personal persons	p#\\IL084EBIDINTEG.illinois.gov;PWIDOT\Documents\IDOT\Offices\District\5\Projects\D57\PDBAMWDota\Design\D570C45-sht-schedule\pdf\CYISED -
PLOT SCALE = 40.0000 '/ in. CHECKED - REVISED -		

STATE OF	ILLINOIS
DEPARTMENT OF	TRANSPORTATION

	F.A. RTE.	SECTION	COUNTY	TOTAL	SHEET NO.
SCHEDULE OF QUANTITIES	VAR.	*	VARIOUS	19	17
	•D5	WEED SPRAYING 2017-1	CONTRACT	NO.	70C45
SHEET 11 OF 12 SHEETS STA. TO STA.		TILLINOIS FED. A	ID PROJECT		

VARIOUS ROUTES: DOUGLAS, VERMILION & MCLEAN COUNTIES

					K0029636	X0325947		
ROUTE	LOCATION	STARTING LOCATION	ENDING LOCATION	ESTIMATED	ESCORT XP HERBICIDE	MILESTONE VM	URBAN / RURAL	
				AREA				
	DOUGLAS CO.			ACRES	POUND	GALLON		
ILL 130	ROW TO ROW	US-36	ILL 133	63.4	3.0	3.0	RURAL	
ILL 130	ROW TO ROW	IL 133	DOUGLAS / COLES COUNTY LINE	15.08	0.7	0.7	RURAL	
			ESTIMATED TOTALS	78.48	3.7	3.7		
			URBAN ESTIMATED TOTALS	0.00	0.0	0.0		
			RURAL ESTIMATED TOTALS	78.48	3.7	3.7		
					K0029636	X0325947		
ROUTE	LOCATION	STARTING LOCATION	ENDING LOCATION	ESTIMATED	ESCORT XP HERBICIDE	MILESTONE VM	URBAN / RURAL	
				AREA				
	VERMILION CO.			ACRES	POUND	GALLON		
ILL 49	ROW TO ROW	I-74 WB RAMPS	C.R. 1800N	1.45	0.1	0.1	RURAL	
ILL 49	ROW TO ROW	C.R. 2000N	C.R. 2250N	15.76	0.7	0.7	RURAL	
			ESTIMATED TOTALS	17.21	0.8	0.8		
			URBAN ESTIMATED TOTALS	0.00	0.0	0.0		
			RURAL ESTIMATED TOTALS	17.21	0.8	0.8		
					K0029636	X0325947		
ROUTE	LOCATION	STARTING LOCATION	ENDING LOCATION	ESTIMATED	ESCORT XP HERBICIDE	MILESTONE VM	URBAN / RURAL	
				AREA				
	MCLEAN CO.			ACRES	POUND	GALLON		
US-136	ROW TO ROW	ILL 54	C.R. 2950E	48.4	2.3	2.3	RURAL	
US-136	ROW TO ROW	C.R. 2950E	I-74 WB RAMPS	7.53	0.4	0.4	RURAL	
US-136	ROW TO ROW	I-74 EB RAMPS	TROTTER DR. (EAST LIMITS OF HEYWORTH)	111.4	5.2	5.2	RURAL	
ILL 54	ROW TO ROW	DEWITT / MCLEAN COUNTY LINE	STATE ST. IN BELLFLOWER	30.45	1.4	1.4	RURAL	
ILL 54	ROW TO ROW	STATE ST. IN BELLFLOWER	CHAMPAIGN / MCLEAN COUNTY LINE	35.8	1.7	1.7	RURAL	
			ESTIMATED TOTALS	233.58	11.0	11.0		
APPLICATIO	N RATES:		URBAN ESTIMATED TOTALS	0.00	0.0	0.0		
MILESTONE	MILESTONE: 6.0 OUNCES (LIQUID) / ACRE RURAL ESTIMATED TOTALS 233.58 11.0 11.0							
ESCORT XP	SCORT XP HERBICIDE: 0.75 OUNCE (DRY) / ACRE							
		DECIDIED DEVICED				le.		

STATE OF ILLINOIS

DEPARTMENT OF TRANSPORTATION

SCHEDULE OF QUANTITIES

SHEET 12 OF 12 SHEETS STA.

VARIOUS 19 18

•D5 WEED SPRAYING 2017-1 CONTRACT NO. 70C45

DESIGNED -

CHECKED -

uments\IDOT Offices\District 5\Projects\D57**008WWW**Data\Đesign\D570C45-sht-schedu!

ow:\\ILØ84EBIDINTEG.:111:no

REVISED

₽₽EVISED

REVISED

HERBICIDE RESTRICTION MAP

RESTRICTED LOCATIONS

ROUTE	COUNTY	LOCATION		TYPE OF SENSITIVE AREA	PROXIMITY
		BEGINNING	ENDING		
I-74	VERMILION	215.40	215.65	NATURE PRESERVE OR NATURAL AREA	NEAR THE VERMILION RIVER
I-74	VERMILION	211.06	211.31	THREATENED OR ENDANGERED SPECIES	NEAR THE SALT FORK VERMILION RIVER
1-74	VERMILION	208.35	209.35	NATURE PRESERVE OR NATURAL AREA	NEAR THE MIDDLE FORK VERMILION RIVER THROUGH KICKAPOO STATE PARK
I-74	VERMILION	208.35	209.35	NATURE PRESERVE OR NATURAL AREA	NEAR THE MIDDLE FORK VERMILION RIVER THROUGH KICKAPOO STATE PARK
1-74	CHAMPAIGN	172.43	172.16	NATURE PRESERVE OR NATURAL AREA	EAST OF IL 47 INTERCHANGE NEAR THE SANGAMON RIVER
I-39	MCLEAN	0.1 MILE S. OF MACKINAW RIV.	WOODFORD COUNTY LINE	NATURE PRESERVE OR NATURAL AREA	NEAR THE MACKINAW RIVER
I-57	CHAMPAIGN	219.17	219.43	ROADSIDE PRAIRIE REMNANT	SOUTH OF US 45 INTERCHANGE (PESOTUM) NEAR THE RAILROAD
IL-130	DOUGLAS	0.1 MILE N. OF EMBARRASS RIV.	0.1 MILE S. OF EMBARRASS RIV.	NATURE PRESERVE OR NATURAL AREA	NEAR THE EMBARRASS RIVER
IL-130	DOUGLAS	0.1 MILE N. OF SCATTERING FORK	0.1 MILE S. OF SCATTERING FORK	NATURE PRESERVE OR NATURAL AREA	NEAR SCATTERING FORK
I-55	MCLEAN	141.41	143.59	ROADSIDE PRAIRIE REMNANT	BEGINS AT LOGAN COUNTY LINE
I-55	MCLEAN	146.94	147.58	NATURE PRESERVE OR NATURAL AREA	
I-55	MCLEAN	148.73	148.79	NATURE PRESERVE OR NATURAL AREA	
I-55	MCLEAN	150.00	150.20	NATURE PRESERVE OR NATURAL AREA	
I-55	MCLEAN	151.70	152.33	ROADSIDE PRAIRIE REMNANT	
I-55	MCLEAN	154.00	155.14	ROADSIDE PRAIRIE REMNANT	
I-55	MCLEAN	173.15	176.60	ROADSIDE PRAIRIE REMNANT	
I-55	MCLEAN	175.98	176.29	THREATENED OR ENDANGERED SPECIES	
I-55	MCLEAN	177.14	177.20	NATURE PRESERVE OR NATURAL AREA	
I-55	MCLEAN	181.00	186.00	ROADSIDE PRAIRIE REMNANT	
IL-54	MCLEAN	DEWITT COUNTY LINE	1 MILE NORTH OF US 136	ROADSIDE PRAIRIE REMNANT	
IL-54	MCLEAN	E. LIMITS OF BELLFLOWER	1 MILE WEST OF CHAMP. CO. LINE	ROADSIDE PRAIRIE REMNANT	

FILE NAME =	USER NAME = piersonbr	DESIGNED -	REVISED -	
pw:\\ILØ84EBIDINTEG.:ll:no:s.gov:PWIDOT\Do	cuments\IDOT Offices\District 5\Projects\D57	0 0-8 XXXXI Data\Đesign\D570C45-sht-schedule.	⊎ R EVISED -	
	PLOT SCALE = 40.0000 '/ in.	CHECKED -	REVISED -	
\$MODELNAME\$	PLOT DATE = 8/18/2016	DATE -	REVISED -	

STATE OF	ILLINOIS
DEPARTMENT OF	TRANSPORTATION

HERBICIDE RESTRICTION MAP								
	RESTRICTED LOCATIONS							
	SHEET	1	OF 1		SHEETS STA	\	TO ST	