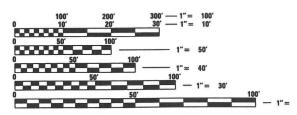
## 11-5-2021 LETTING ITEM 085

**INDEX OF SHEETS** 

1	COVER SHEET
2	GENERAL NOTES
3-4	SUMMERY OF QUANTITIES
5	SCHEDULE OF QUANTITIES
6	PROJECT OVERVIEW SHEET
7	ALIGNMENT TIES & BENCHMARKS
8	TYPICAL SECTION
9	PLAN AND PROFILE
10	REMOVALS
11–17	MAINTENANCE OF TRAFFIC SHEETS
18-26	STRUCTURAL RETAINING WALL PLANS
27	GUARDRAIL AGGREGATE EROSION TREATMENTS
28-32	CROSS SECTIONS

## **LIST OF STANDARDS**

000001-08	STANDARD SYMBOLS, ABBREVIATIONS AND PATTERNS
001001-02	AREAS OF REINFORCEMENT BARS
001006	DECIMAL OF AN INCH AND A FOOT
420001-09	PAVEMENT JOINTS
601001-05	PIPE UNDERDRAINS
601101-02	CONCRETE HEADWALL FOR PIPE UNDERDRAINS
606201-04	TYPE B GUTTER (INLET, OUTLET & ENTRANCE)
630001-12	STEEL PLATE BEAM GUARDRAIL
631033-08	TRAFFIC BARRIER TERMINAL TYPE 6B
701321-18	LANE CLOSURE, 2L, 2W, BRIDGE REPAIR WITH BARRIER
701501-06	URBAN LANE CLOSURE, 2L. 2W. UNDIVIDED
701901-08	TRAFFIC CONTROL DEVICES
BLR17-4	TRAFFIC CONTROL DEVICES - DAY LABOR
DEN1/-4	CONSTRUCTION
BLR21-9	TYPICAL APPLICATION OF TRAFFIC CONTROL DEVICES
DLNZ I-5	FOR CONSTRUCTION ON RURAL LOCAL HIGHWAYS
	FUN CONSTRUCTION ON NONAL LOCAL MONWATS



PLANS HAVE BEEN PREPARED USING STANDARD ENGINEERING SCALES. REDUCED SIZED PLANS WILL NOT CONFORM TO STANDARD SCALES. IN MAKING MEASUREMENTS ON REDUCED PLANS, THE ABOVE SCALES MAY BE USED.

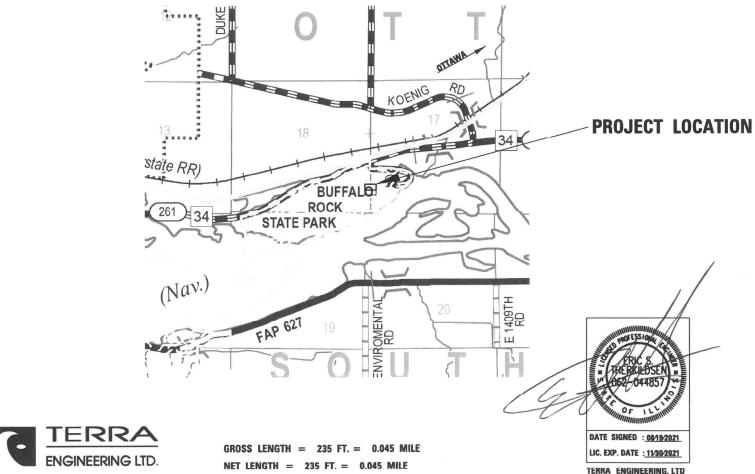
J.U.L.I.E.

JOINT UTILITY LOCATION INFORMATION FOR EXCAVATORS 1-800-892-0123 OR 811

## **STATE OF ILLINOIS DEPARTMENT OF TRANSPORTATION DIVISION OF HIGHWAYS**

## **IDOT/IDNR STATEWIDE BUFFALO ROCK STATE PARK**

**SECTION BUFFALO ROCK 2022 IDNR PROJECT 2–21–001 BUFFALO STATE PARK ROAD LASALLE COUNTY** C-30-002-22




**CONTRACT NO. 46924** 

0

0

0

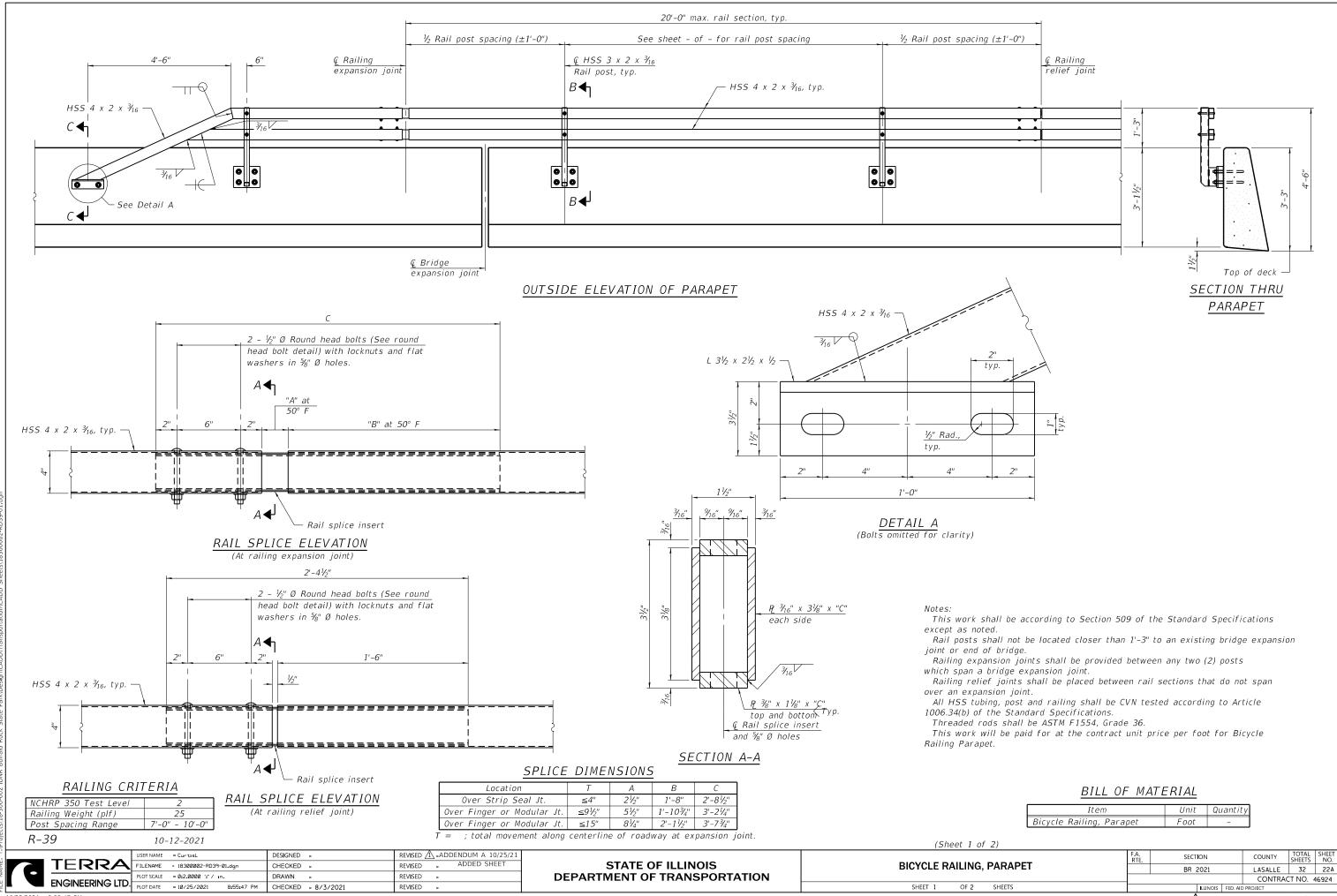




SECTION

BR 2021

I ASALI CONTRA



10/25/2021 8:55:47 PM

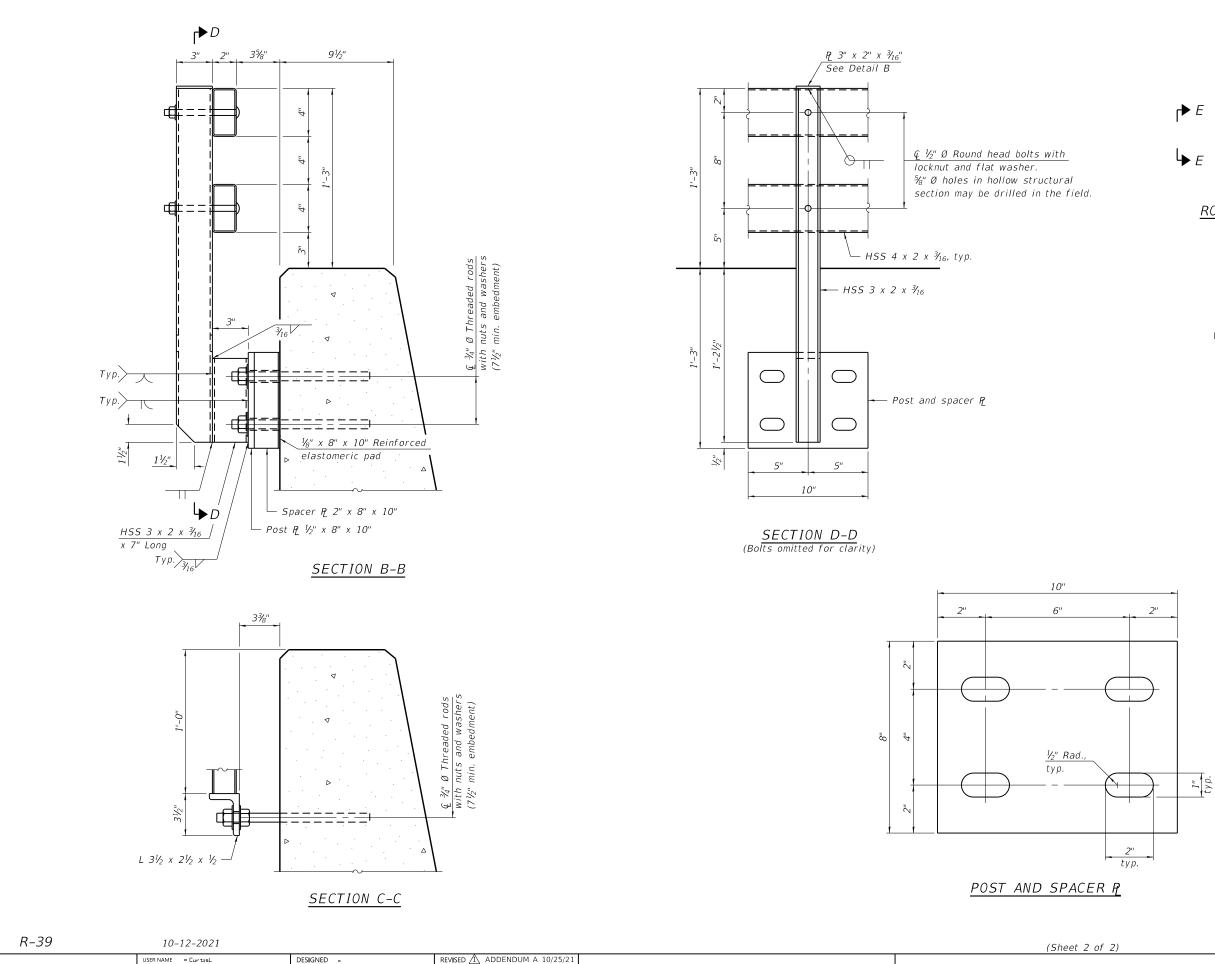
ERIAL	MAT	OF	BILL
-------	-----	----	------

Unit	Quantity
Foot	-
	Unit Foot

JI Z)							
	F.A. RTE.	SECT	SECTION			TOTAL SHEETS	SHEET NO.
G, PARAPET		BR 2	2021		LASALLE	32	22A
					CONTRAC	T NO. 4	46924
SHEETS	ILLINOIS FED. AID PROJECT						

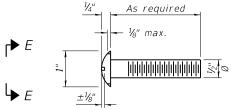
/1 ADDED SHEET 10/26/21

 $\wedge$ 



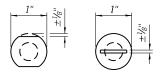
DESIGNED -REVISED \land ADDENDUM A 10/25/21 TERRA ADDED SHEET STATE OF ILLINOIS BICYCLE RAILING, REVISED -18300002-RD39-02.dor CHECKED -**DEPARTMENT OF TRANSPORTATION** LOT SCALE = 0:2.0000 ':' / in. DRAWN -REVISED -ENGINEERING LTD. PLOT DATE = 10/25/2021 8:41:38 PM CHECKED - 8/3/2021 REVISED -10/25/2021 8:41:38 PM

```
SHEET 2 OF 2
```



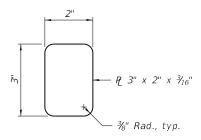
 $\Lambda$ 





Without slot With slot (shown) or recess or approved recess







of 2)								
	F.A. RTE.	SECTION		COUNTY	TOTAL SHEETS	SHEET NO.		
G, PARAPET		BR 2021		LASALLE	32	22B		
	CONTRA			CT NO. 46924				
SHEETS		ILUNOIS FI	ED. AID	D PROJECT				
		$\Lambda$	AD	DED SHEI	ET 10/	/26/21		