# Pre-Bid Meeting

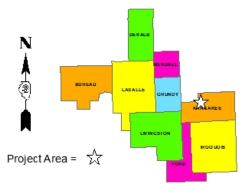
Contract 66A55 Item #19 November 6, 2015 Letting IL 102 over Rock Creek

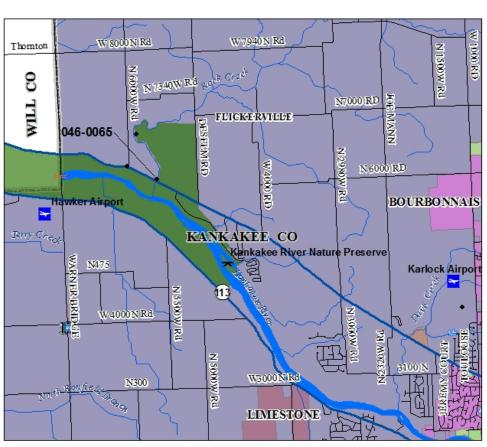
- Project Location Scope of Work
- Traffic Control Closure/Completion Date
- Meeting Minutes
- Questions
- Geotechnical Report Online
- Rock Cores
- Handouts

## **Opening Remarks**

#### **Project Location Map**

IL 102 Kankakee County SN 046-0065 Contract No.66A55





- Drilled Shaft Special Provision
- Environmental Coordination
- Contractor Access
- Status of Utilities

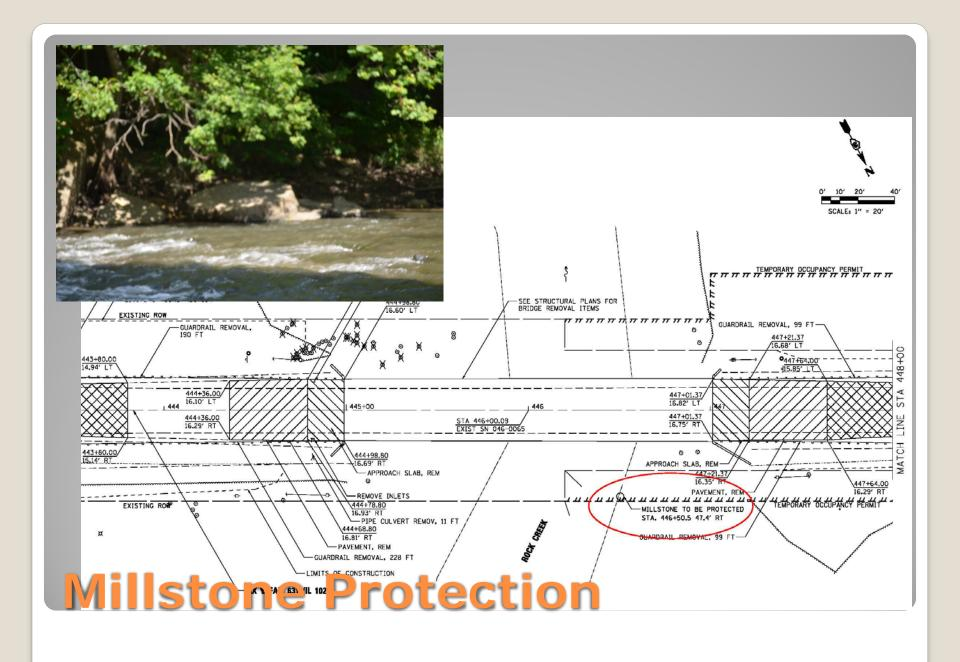
## **Meeting Agenda**


- Section 516 of the Standard Specifications has been replaced with the special provision in this contract.
- Significant changes were made.
  - Modified requirements for shaft cleaning.
  - Modified the definition of top of rock.
  - Modified the definition of an obstruction.
  - Modified the requirements for concrete placement including the requirement of a trial batch to demonstrate the control of slump for the temporary casing method.
  - Added requirement for a minimum concrete head pressure during concrete placement and removal of temporary casing.
  - Added a maximum infiltration rate allowed for the free fall placement of concrete.
  - Modified the requirements for placing concrete underwater in 503.08.
  - Modified the requirements for seal coats in cofferdams in 503.14.
  - Added some equipment requirements for concrete tremies to Section 1100.
  - Many other items were changed as well.

### **Drilled Shafts**

- Protection of Millstone.
- In-stream work restrictions.
- Tree protection/clearing restrictions.
- Temporary Occupancy Permit.

#### **Environmental Issues**

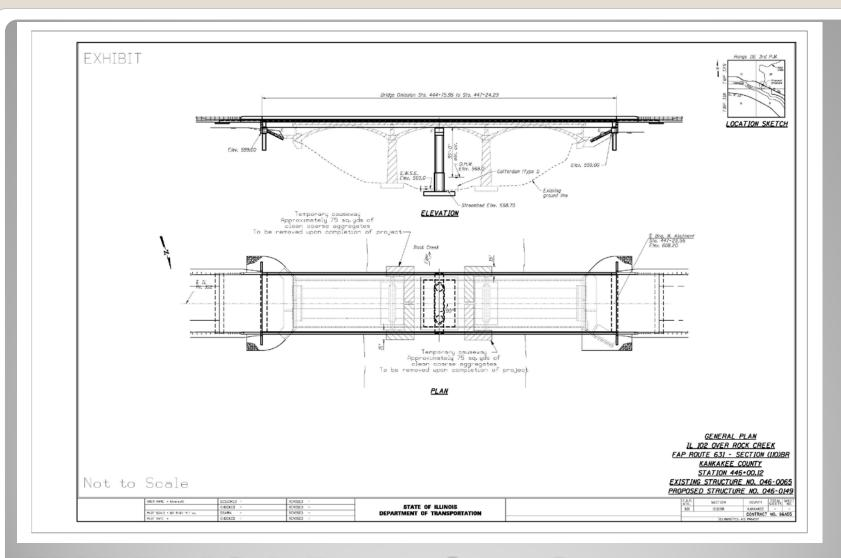




Millstone

- No in stream work is allowed from May 1<sup>st</sup> to June 30<sup>th</sup> to avoid the fish spawning season.
- Work platforms / coffer dams are allowed.
- Demolition debris shall not remain in the creek for more than 7 days.

#### In Stream Restrictions



## INDR 404 Permit - Causeway

Two oak trees in the southwest quadrant shall be protected from damage. Trimming allowed if required, but must be coordinated with the Park Superintendent.

#### Oak Tree Protection

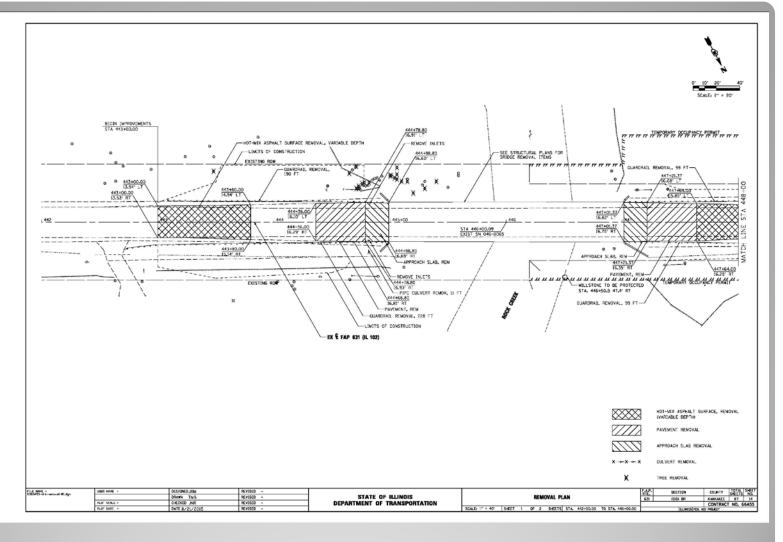


Oak Trees SW Quadrant

 Tree Removal is prohibited from April 1<sup>st</sup> to September 30<sup>th</sup> for protection of the Indiana and Northern Long-Eared bats.



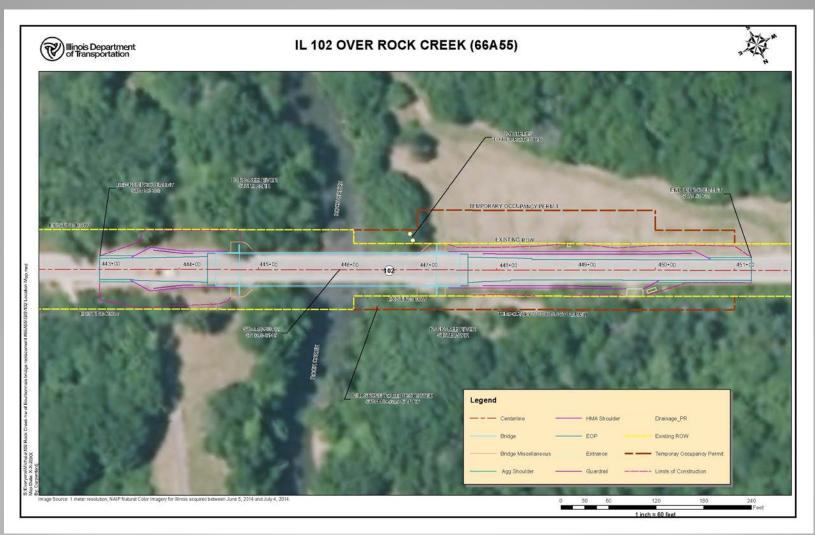
## Tree Clearing Restrictions



#### Tree Removal - Contractor Access

- Intent of the permit is to provide area for use as access/laydown area for the project work due to restricted existing right of way.
- All proposed maintenance activities / improvements in these areas must be approved by the Park Site Superintendent.

## **Temporary Occupancy Permit**



## **Contractor Access**



Temporary Occupancy Permit Area South Side of IL 102



Temporary Occupancy – NW Quadrant

- Access to the jobsite is limited to the existing right of way, and the Temporary Occupancy Permit area. (Special Provision for Contractor Access).
- The Kankakee River State Park Site
   Superintendent does not have sole authority
   to authorize access from other locations
   within the park.
- Project site topography will make access to the creek bed challenging. Pictures of the project in the following slides.

#### **Contractor Access**

 Status of Utilities – Handout with latest status of utilities information. Will be included with the meeting minutes.

## **Status of Utilities Update**



**Site Pictures** 



**Site Pictures** 



**Creek Bed Looking North** 



Looking East from W. Abutment




**East Abutment** 



**East Bank** 



Millstone



**NE Quadrant from West** 



NE Quadrant - Looking West



**NE Quadrant Looking West** 




**Pedestrian Bridge** 




**NE Abutment – Rock Outcrop** 



NW Wing



**SW Bank from NE Abutment** 



**NE Bank from Structure** 



Looking South from Structure



Structure from South

