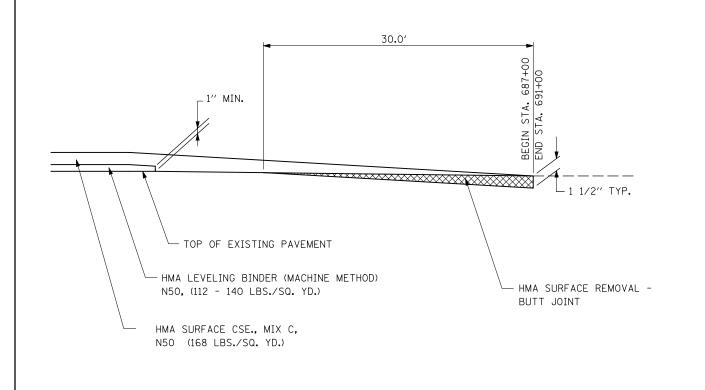
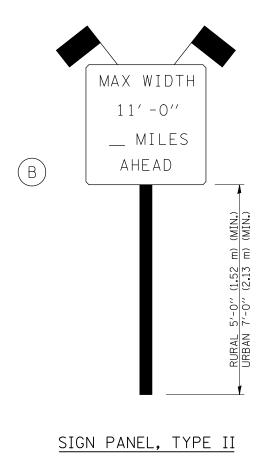
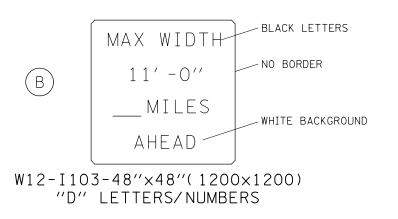
## TYPICAL BUTT JOINT DETAIL



## WIDTH RESTRICTION SIGNING





## GENERAL NOTES

- 1. ALL TRAFFIC CONTROL DEVICES SHALL BE FURNISHED, ERECTED AND MAINTAINED BY THE CONTRACTOR.
- 2. ALL (B) SIGNS SHALL HAVE FLAGS INSTALLED UNLESS OTHERWISE DIRECTED.
- 3. LOCATIONS OF TRAFFIC CONTROL DEVICES MAY BE ADJUSTED BY THE ENGINEER.
- 4. ALL TRAFFIC CONTROL SHOWN ON THIS SHEET SHALL BE PAID FOR AT THE CONTRACT LUMP SUM PRICE FOR WIDTH RESTRICTION SIGNING.
- 5. THE ILLINOIS DEPARTMENT OF TRANSPORTATION WILL SUPPLY ALL "ROUTE MARKER" SIGNS, IF APPLICABLE. THE CONTRACTOR SHALL NOTIFY THE DISTRICT BUREAU OF OPERATIONS A MINIMUM OF 10 WORKING DAYS PRIOR TO PLACEMENT OF WIDTH RESTRICTION SIGNING TO ENSURE AVAILABILITY OR FABRICATION OF THE "ROUTE MARKER" SIGNS.
- 6. ALL SIGNS SHALL BE POST MOUNTED UNLESS OTHERWISE DIRECTED.
- 7. ALL SIGNS SHOWN ORANGE (0) SHALL BE FLUORESCENT ORANGE.

## 11'-0"

W12-2(0)-48"×48"(1200×1200)

- SIGN (A) 2 SIGNS W12-2(0)-48"×48"(1200×1200) ARE TO BE PLACED AT EACH END OF THE REPAIR IN EACH DIRECTION ALONG ROUTE .
- SIGN B 2 SIGNS (SIGN PANEL, TYPE II) AS SHOWN ARE TO BE PLACED APPROXIMATELY 11 MILES EACH SIDE OF THE PROJECT ON ROUTE 836.

THE UPCHURCH GROUP, INC.	PL					
	PLI					
\roadway\lvr_bj_details.dgn						
FILE NAME =	US					

ŀ	USER NAME = \$USER\$	DESIGNED - DRAWN -	REVISED -	
	PLOT SCALE = \$SCALE\$	CHECKED -	REVISED -	
INC.	PLOT DATE = 8/20/2008 8:16:24 AM	DATE -	REVISED -	

STATE OF ILLINOIS
DEPARTMENT OF TRANSPORTATION

	 			RESTRICTION Le vermilion		
SCALE:	SHEET NO.	0F	SHEETS	STA.	TO STA.	

F.A.F RTE.							COUNTY	TOTAL SHEETS	SHEET NO.	
836		118BR-2						CHAMPAIGN	45	35
								CONTRACT	NO. 7	0600
FED.	ROAD	DIST.	NO.	5	ILLINOIS	FED.	AID	PROJECT		