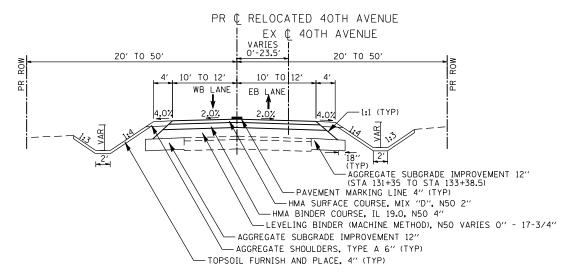
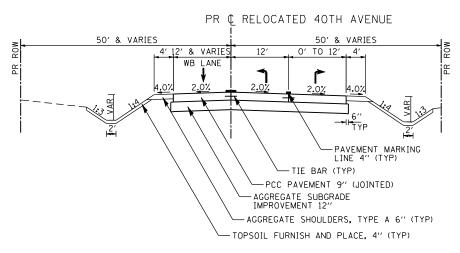
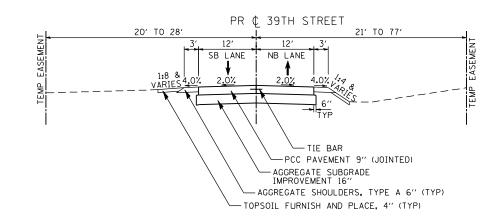
STA 162+08.00 TO STA 163+94.81



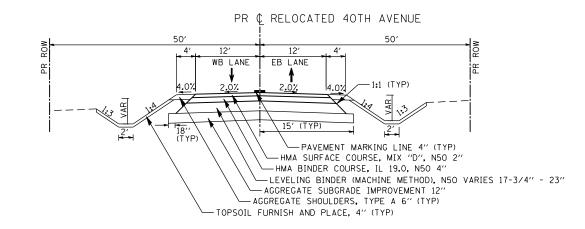
STA 131+35.00 TO STA 134+00.00



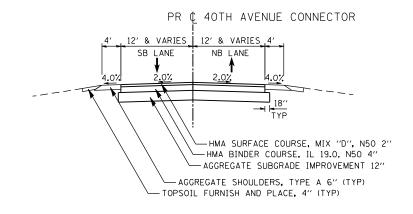
STA 134+50.00 TO STA 137+50.00



STA 140+00.00 TO STA 141+60.00



STA 134+00.00 TO STA 134+50.00



STA 821+00.00 TO STA 821+79.83



USER NAME = espina	DESIGNED	-		REVISED	-	
	DRAWN	-		REVISED	-	
PLOT SCALE = 20.0000 ' / IN.	CHECKED	-		REVISED	-	
PLOT DATE = 3/11/2013	DATE	-	3/11/2013	REVISED	-	

STATE OF DEPARTMENT OF	
DEI AITTIMETTI OI	IIIAIIOI OIIIAIIOII

SCALE:

FAP 595 (JOHN DEERE ROAD) PROPOSED TYPICAL SECTIONS					F.A.P. RTE.	SECTION	COUNTY	TOTAL SHEETS	SHEET NO.	
						595	(142-1)R & 142-1HB	ROCK ISLAND	507	30
				0_0				CONTRACT	NO. 64	1B84
	SHEET NO.	OF	SHEETS	STA.	TO STA.	ILLINOIS FED. AID PROJECT				