0

0

0

0

11-09-2018 LETTING ITEM 014

FOR INDEX OF SHEETS, SEE SHEET NO. 2

IMPROVEMENT IS LOCATED

IN THE CITY OF CHICAGO

### STATE OF ILLINOIS DEPARTMENT OF TRANSPORTATION

# **PROPOSED**

FAI ROUTE 94: 1-90/94 AT ADDISON ST (SN 016-0669)

> **SECTION 2018-064-BP** PROJECT: NHPP-HPGC(005) **BRIDGE PAINTING COOK COUNTY**

## HIGHWAY PLANS

C-91-271-18

#### 2014 ADT = 27900 POSTED SPEED LIMIT = 30 MPH

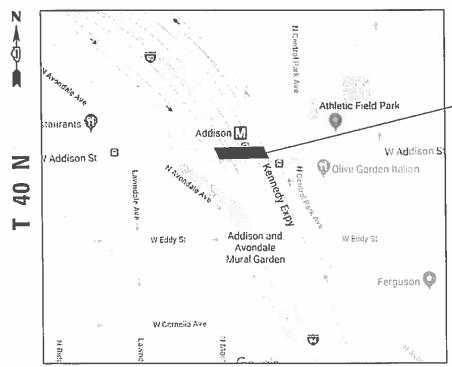
**ADDISON STREET:** 

TRAFFIC DATA

I-90/94 KENNEDY EXPY:

2017 ADT = 279400POSTED SPEED LIMIT = 55 MPH

### R 13 E



JEFFERSON TOWNSHIP

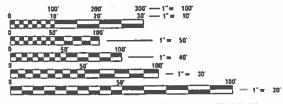
SN 016-0669 **ADDISON STREET** OVER 1-90/94 (JFK)

D-91-346-18



STATE OF ILLINOIS DEPARTMENT OF TRANSPORTATION

PRINTED BY THE AUTHORITY OF THE STATE OF ILLINOIS



FULL SIZE PLANS HAVE BEEN PREPARED USING STANDARD ENGINEERING SCALES. REDUCED SIZED PLANS WILL NOT CONFORM TO STANDARD SCALES. IN MAKING MEASUREMENTS ON REDUCED PLANS, THE ABOVE SCALES MAY BE USED.

CHICAGO UTILITY ALERT NETWORK 1-312-744-7000

(847) 221-3056 PROJECT ENGINEER: MIDY, J. ALAIN PROJECT MANAGER: AQUEEL, FAWAD (847) 705-4247

CONTRACT NO. 62G84

#### **INDEX OF SHEETS**

SHEET NO.	DESCRIPTION
1.	TITLE SHEET
2.	INDEX OF SHEETS AND GENERAL NOTES
3.	SUMMARY OF QUANTITIES
4-7.	BRIDGE DETAILS SN 016-0669
8.	FREEWAY ENTRANCE AND EXISTING RAMP CLOSURE DETAILS (TC-08)
9.	TRAFFIC CONTROL DETAILS FOR FREEWAY SINGLE AND MULTI-LANE WEAVE (TC-09)
10.	TRAFFIC CONTROL DETAILS FOR FREEWAY SHOULDER CLOSURES AND PARTIAL RAMP CLOSURES (TC-17)

#### STATE STANDARDS

STD NO.	DESCRIPTION
701400-09	APPROACH TO LANE CLOSURE, FREEWAY/EXPRESSWAY
701401-11	LANE CLOSURE, FREEWAY/EXPRESSWAY
701411-09	LANE CLOSURE, MULTILANE, AT ENTRANCE OR EXIT RAMP, FOR SPEEDS > 45 MPH
701428-01	TRAFFIC CONTROL SETUP AND REMOVAL FREEWAY / EXPRESSWAY
701446-09	TWO LANE CLOSURE, FREEWAY / EXPRESSWAY
701901-07	TRAFFIC CONTROL DEVICES

#### **GENERAL NOTES**

BEFORE STARTING ANY EXCAVATION, THE CONTRACTOR SHALL CALL •C.U.A.N.• AT (312) 744-7000 FOR FIELD LOCATIONS OF BURIED ELECTRIC, TELEPHONE AND GAS UTILITIES. 48 HOUR NOTIFICATION IS REQUIRED.

THE CONTRACTOR SHALL COORDINATE CONSTRUCTION ACTIVITIES WITH UTILITY COMPANIES, AND THE CITY OF CHICAGO.

THE CONTRACTOR WILL NOT BE ALLOWED TO SET UP A YARD OR FIELD OFFICE ON STATE PROPERTY WITHOUT WRITTEN PERMISSION FROM THE DEPARTMENT.

PLAN DIMENSIONS AND DETAILS RELATIVE TO EXISTING PLANS ARE SUBJECT TO NOMINAL CONSTRUCTION VARIATIONS. THE CONTRACTOR SHALL FIELD VERIFY EXISTING DIMENSIONS AND MAKE NECESSARY APPROVED ADJUSTMENTS PRIOR TO ORDERING OF MATERIALS. SUCH VARIATIONS SHALL NOT BE CAUSE FOR ADDITIONAL COMPENSATION FOR A CHANGE IN SCOPE OF THE WORK. HOWEVER, THE CONTRACTOR WILL BE PAID FOR THE QUANTITY ACTUALLY FURNISHED BASED AT THE UNIT PRICE BID FOR THE WORK.

THE CONTRACTOR SHALL CONTACT THE DISTRICT ONE TRAFFIC CONTROL SUPERVISOR AT (847)705-4151 A MINIMUM OF 72 HOURS IN ADVANCE OF BEGINNING WORK.

THESE PLANS HAVE BEEN PREPARED FROM NOTES RECEIVED FROM THE BUREAU OF MAINTENANCE BRIDGE INSPECTORS.

DO NOT SCALE PLANS FOR CONSTRUCTION DIMENSIONS.

IT SHALL BE THE CONTRACTOR'S RESPONSIBILITY TO PROTECT AND MAINTAIN THE EXISTING BRIDGE LIGHTING AT ANY LOCATIONS THAT LIGHTING IS ENCOUNTERED ADJACENT TO AN AREA TO BE CLEANED AND PAINTED.

THE CONTRACTOR SHALL BE REQUIRED TO PROVIDE ACCESS TO ABUTTING PROPERTY AT ALL TIMES DURING THE CONSTRUCTION OF THIS PROJECT.

WHEN ARTIFICIAL LIGHTING IS UTILIZED IN NIGHTTIME OPERATIONS, THE CONTRACTOR SHALL EXERCISE THE OUTMOST PRECAUTIONS PREVENTING ADVERSE VISIBILITY TO THE MOTORING PUBLIC AND ADJACENT RESIDENTIAL AREAS.

THE CONTRACTOR SHALL REQUEST AND GAIN THE APPROVAL FROM THE ILLINOIS DEPARTMENT OF TRANSPORTATION'S EXPRESSWAY TRAFFIC OPERATIONS ENGINEER AT www.idotics.com TWENTY FOUR (24) HOURS IN ADVANCE OF ALL DAILY LANE, RAMP AND SHOULDER CLOSURES AND 7 DAYS IN ADVANCE OF ALL PERMANENT AND WEEKEND CLOSURES ON ALL FREEWAYS AND/OR EXPRESSWAYS IN DISTRICT ONE.

CONTRACTOR MAY BE REQUIRED TO ATTEND WEEKLY COORDINATION MEETING TO COORDINATE INTERSTATE LANE CLOSURES WITH OTHER CONTRACTORS IN THE AREA. MEETINGS TAKE PLACE ON THURSDAY AT 10 AM AT THE IDOT EMERGENCY TRAFFIC PATROL GARAGE, 3501 S. NORMAL, CHICAGO, IL. CONTACT THE ILLINOIS DEPARTMENT OF TRANSPORTATION, EXPRESSWAY TRAFFIC CONTROL SUPERVISOR (847-705-4151) FOR MORE INFORMATION.

#### **GENERAL PAINT NOTES**

CLEANING AND PAINTING OF THE EXISTING STRUCTURAL STEEL SHALL BE AS SPECIFIED IN THE SPECIAL PROVISION FOR "CLEANING AND PAINTING EXISTING STEEL STRUCTURES".

ALL BEAMS, BEARINGS AND OTHER STRUCTURAL STEEL SHALL BE CLEANED PER NEAR WHITE BLAST CLEANING - SSPC-SP10.

THE AREAS SHALL BE PAINTED ACCORDING TO THE REQUIREMENTS OF PAINT SYSTEM 1 -OZ/E/U. THE COLOR OF THE FINAL FINISH COAT FOR ALL INTERIOR STEEL SURFACES SHALL BE GRAY, MUNSELL NO 5B 7/1. THE COLOR OF THE FINAL FINISH COAT FOR THE EXTERIOR AND BOTTOM FLANGE OF THE FASCIA BEAMS SHALL BE REDDISH BROWN, MUNSELL NO 2.5YR 3/4.

ALL ITEMS (SUCH AS, BUT NOT LIMITED TO: CONDUITS, BRACKETS AND DECK DRAINS) ATTACHED TO OUTSIDE OF THE FASCIA BEAMS SHOULD BE CLEANED AND PAINTED

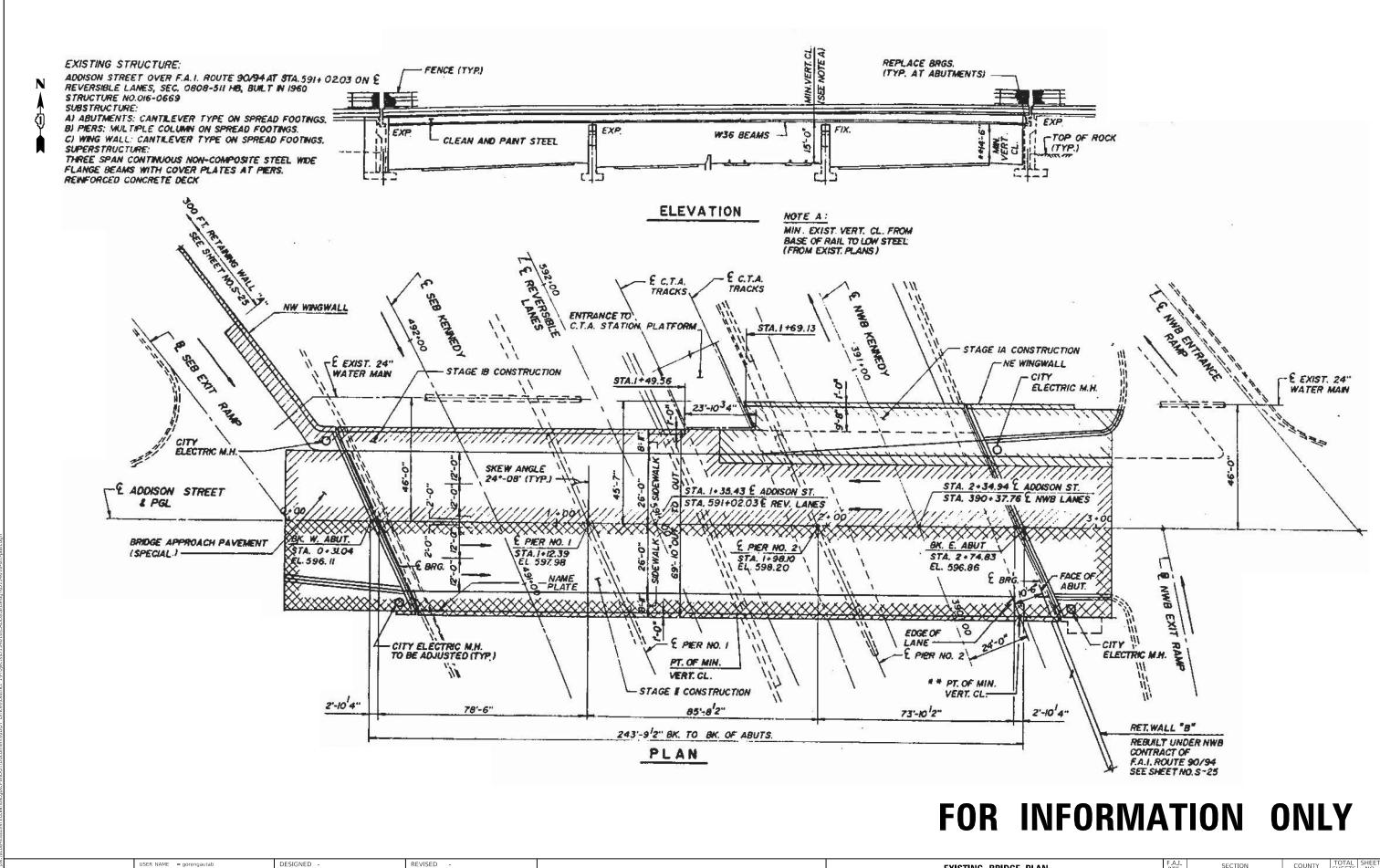
A MINIMUM OF TWO (2) AIR MONITOR WILL BE REQUIRED TO MONITOR ABRASIVE BLASTING OPERATIONS. SEE SPECIAL PROVISIONS FOR "CONTAINMENT AND DISPOSAL OF LEAD PAINT CLEANING RESIDUES."

USER NAME = gorengautab	DESIGNED -	REVISED -
	DRAWN -	REVISED -
PLOT SCALE = 100.0000 ' / in.	CHECKED -	REVISED -
PLOT DATE = 8/14/2018	DATE -	REVISED -

SCALE:

	GENERAL NOTES AND GENERAL PAINT NOTES.						SECTION	COUNTY	TOTAL SHEETS	SHEET NO.
GEN							2018-064-BP	соок	10	2
								CONTRAC	T NO. 62	2G84
	SHEET	OF	SHEETS	STA.	TO STA.		LILLINOIS FED. A	ID PROIECT		

	SLIMMA	RY OF QUANTITIES				CON	NSTRUCTIO	N TYPE C	ODE C	0044		SUMMARY OF QUANTITI				CO	NSTRUCTIO	N TYPE C	ODE	
		ANT OF GUARTITIES		URBAN TOTAL	0047							SUMMANT OF GUARTITE		TOTAL						
CODE NO		ITEM	UNIT	QUANTITIES	90% FED 10% STATE	E					CODE NO	ITEM	UNI		5					
67000400	ENGINEER'S FI	ELD OFFICE, TYPE A	CAL MO	6	6															
67100100	MOBILIZATION		L SUM	1	1															
	TRAFFIC CONTR	OL AND PROTECTION,		1											<u> </u>					
70102640	STANDARD 7018		L SUM	1	1															
70200100	NIGHTTIME WO	RK ZONE LIGHTING	L SUM	1	1															
X7011015	TRAFFIC CONTRO	DL AND PROTECTION (EXPRESSWAY	S L SUM	1	1															
																1				
Z0007112	CLEANING RESI	ND DISPOSAL OF LEAD PAINT DUES	L SUM	1	1															
Z0010501	CLEANING AND	PAINTING STEEL BRIDGE NO. 1	L SUM	1	1															
Z0048665	RAILROAD PROTE	CTIVE LIABILITY INSURANCE	L SUM	1	1															
																1				
																1				
																1				
FILE NAME =			ESIGNED -		REVISED				-	ATE OF	II I I NIOCO			1		F.A.I. RTE.	SECTIO	ON	COUNTY TO	TAL SHEET EETS NO.
pw:\\\L084EBIDINTEG		Offices\District \Projects\Di346I8\CADData\Design\Di346I8\B           PLOT SCALE = 100.0000 '/ in.         C	RAWWign - HECKED -		REVISED REVISED			n	SI EPARTMF	AIE UF	ILLINOIS TRANSPORTAT	ION	SUMMARY OF QUA	NTITIES		94	2018-064		COOK 1	10 3
			ATE -		REVISED				LI AIITIVIE	01	AITOI UNIAI	SCALE:	SHEET NO. OF SHEETS		TO STA.	FED. ROA	D DIST. NO. 1 IL		PROJECT N	02084



STATE OF ILLINOIS

**DEPARTMENT OF TRANSPORTATION** 

**EXISTING BRIDGE PLAN** 

ADDISON ST OVER 1-90/94 (SN 016-0669)

SHEET 1 OF 4 SHEETS STA.

2018-064-BP

COOK 10 4

CONTRACT NO. 62G84

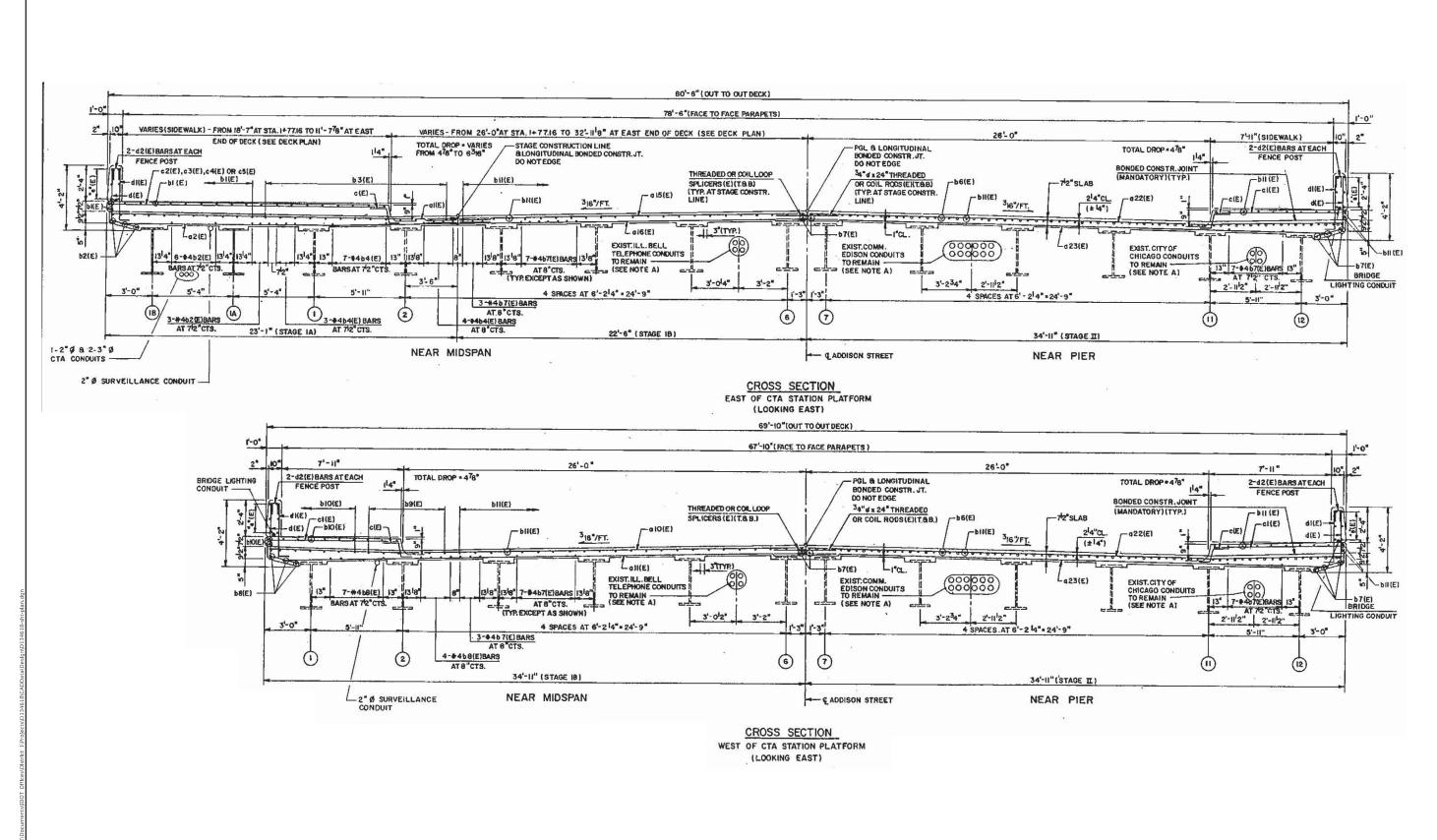
MODEL: Default

DRAWN

HECKED

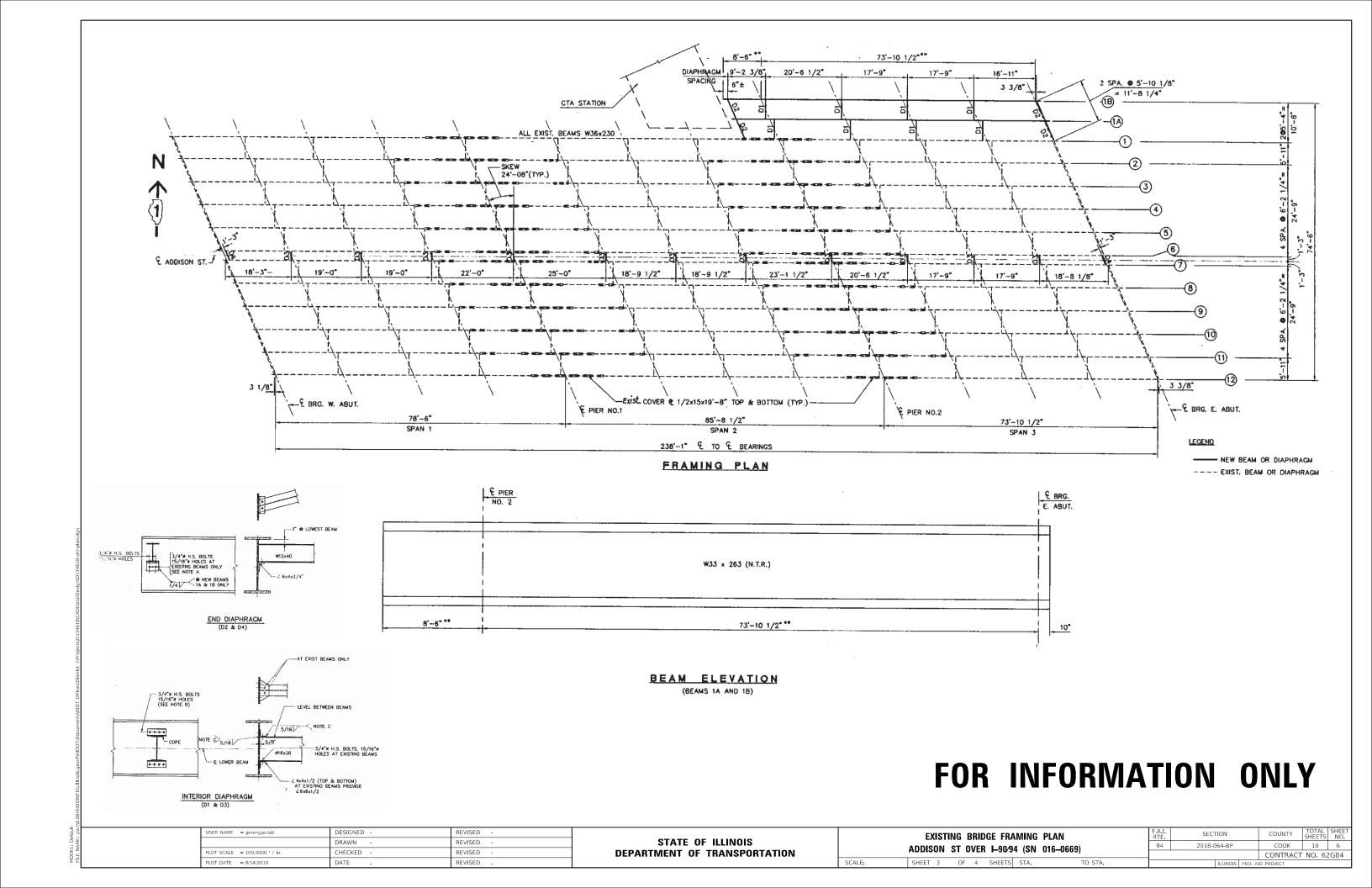
REVISED

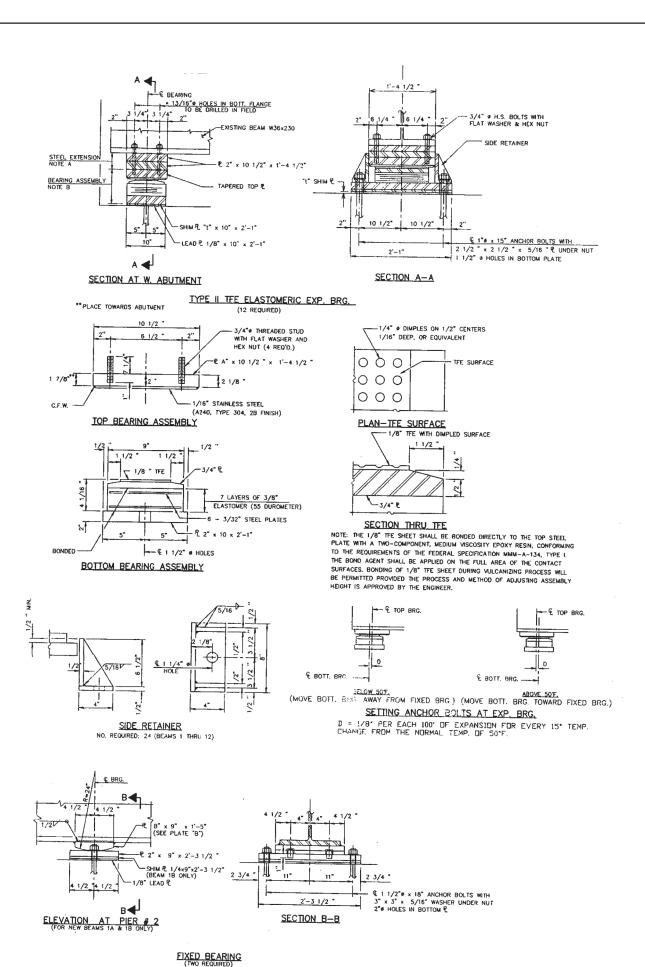
REVISED

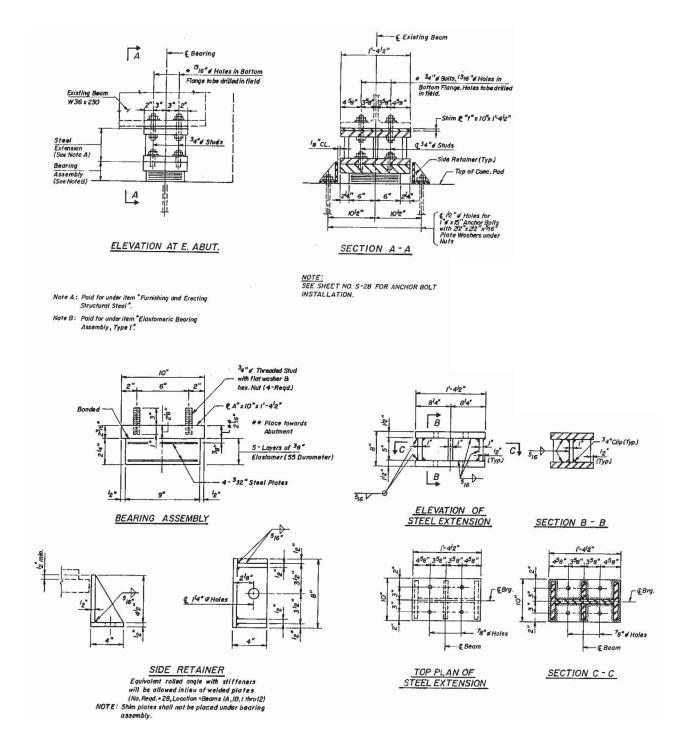


## FOR INFORMATION ONLY

USER NAME = gorengautab	DESIGNED -	REVISED -			EXISTING BRIDGE CROSS SECTION	F.A. I. RTE	SECTION	COUNTY	TOTAL SHEET SHEETS NO.
	DRAWN -	REVISED -	STATE OF ILLINOIS		ADDISON ST OVER I-90/94 (SN 016-0669)	94	2018-064-BP	соок	10 5
PLOT SCALE = 100.0000 ' / in.	CHECKED -	REVISED -	DEPARTMENT OF TRANSPORTATION		ADDISON SI OVER 1-30/34 (SN 010-0003)			CONTRAC	T NO. 62G84
PLOT DATE = 8/14/2018	DATE -	REVISED -		SCALE:	SHEET 2 OF 4 SHEETS STA. TO STA.		ILLINOIS FED. AI	D PROJECT	

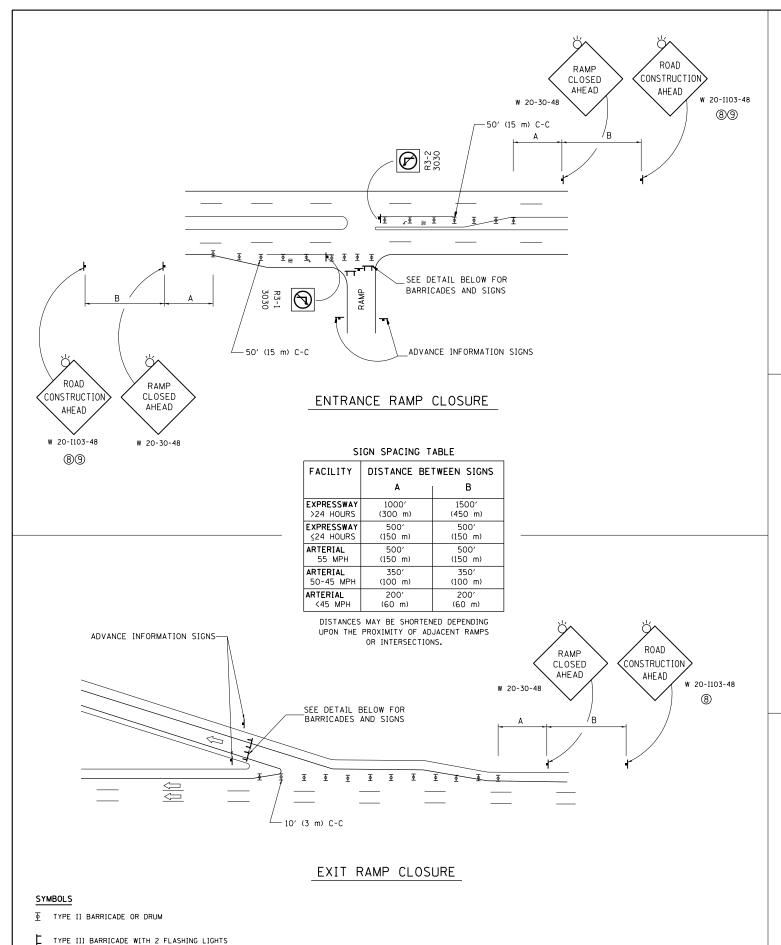


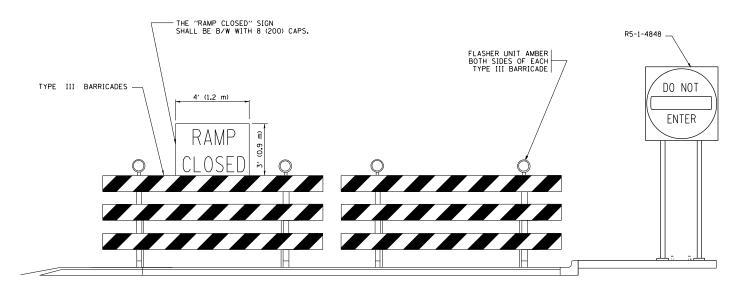




## FOR INFORMATION ONLY

USER NAME = gorengautab	DESIGNED -	REVISED -			EXISTING BRIDGE BEARING DETAILS	F.A.I. RTF	SECTION	COUNTY	TOTAL SHEET
	DRAWN -	REVISED -	STATE OF ILLINOIS			94	2018-064-BP	соок	10 7
PLOT SCALE = 100.0000 ' / in.	CHECKED -	REVISED -	DEPARTMENT OF TRANSPORTATION		ADDISON ST OVER 1-90/94 (SN 016-0669)			CONTRACT	T NO. 625G84
PLOT DATE = 8/14/2018	DATE -	REVISED -		SCALE:	SHEET 4 OF 4 SHEETS STA. TO STA.		ILLINOIS FED. A	D PROJECT	

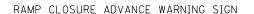


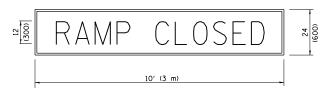


DETAIL FOR REQUIRED BARRICADES & SIGNS

5 (125) 6 (150) 5 (125) 6 (150)

(125)





BLACK LEGEND ON ORANGE BACKGROUND MOUNTED DIAGONALLY E MOD FONT 1 (25) BORDER

THESE SIGNS ARE REQUIRED ON ALL THE EXIT GUIDE SIGNS FOR EXIT RAMPS THAT WILL BE CLOSED FOR MORE THAN FOUR (4) CONSECUTIVE DAYS.

#### 5 (125) 6 (150) 5 (125) BLACK LEGEND ON WHITE BACKGROUND 6 (150) 5 (125) 1/2 (12) BORDER 6 (150)

4' (1.2 m)

RAMP CLOSURE ADVANCE INFORMATION SIGN

E MOD FONT

THESE BLANK AREAS SHALL BE FILLED WITH THE DATES AND THE TIME THAT THE RAMP WILL BE

THESE SIGNS ARE REQUIRED ON BOTH SIDES OF THE RAMP, MINIMUM OF 1 WEEK IN ADVANCE OF THE CLOSURE.

THESE SIGNS SHALL BE FABRICATED AND PAID FOR ACCORDING TO THE TEMPORARY INFORMATION SIGNING SPECIAL PROVISION

#### GENERAL NOTES:

- ① CONES MAY BE SUBSTITUTED FOR DRUMS OR TYPE II BARRICADES DURING DAY OPERATIONS, CONES SHALL BE A MINIMUM OF 28 (700) HIGH.
- (2) VERTICAL BARRICADES SHALL NOT BE USED FOR RAMP CLOSURES.
- 3 A FLAGGER SHALL BE POSITIONED AT EACH CLOSED RAMP THAT IS OPEN TO CONSTRUCTION VEHICLES, PRECEEDED BY A W20-7 FLAGGER WARNING SIGN.
- 4 ALL ROUTE MARKERS AND TRAILBLAZER ASSEMBLIES WHICH DIRECT MOTORISTS TO A CLOSED ENTRANCE RAMP SHALL BE COVERED WHEN THE RAMP IS CLOSED FOR MORE THAN FOUR (4) DAYS.
- 5 THE SIGNING AND BARRICADING WHICH IS REQUIRED BY THIS DETAIL SHALL BE INCLUDED IN THE COST OF TRAFFIC CONTROL AND PROTECTION (EXPRESSWAYS).

- 6 AUTHORIZATION FROM THE DISTRICT'S BUREAU OF TRAFFIC IS REQUIRED FOR ALL RAMP CLOSURES.
- (7) THE RAMP CLOSURE ADVANCE INFORMATION SIGNS SHALL BE ERECTED IF THE CLOSURE TIME EXCEEDS TWENTY-FOUR (24) HOURS, ADDITIONAL ADVANCE WARNING SIGNS ON EXIT GUIDE SIGNING WILL BE REQUIRED FOR EXIT RAMP CLOSURES THAT EXCEED FOUR (4) DAYS IN LENGTH
- (8) ROAD CONSTRUCTION AHEAD SIGNS MAY BE OMITTED WHEN THIS DETAIL IS USED IN CONJUNCTION WITH OTHER TRAFFIC CONTROL THAT ALREADY INCLUDES A ROAD CONSTRUCTION AHEAD SIGN.
- ARTERIAL ROAD CONSTRUCTION AHEAD SIGNS SHALL BE INSTALLED ON THE LEFT SIDE OF TRAFFIC IF THE MEDIAN IS MORE THAN 10 FT WIDE.

ALL DIMENSIONS ARE IN INCHES (MILLIMETERS)
UNLESS OTHERWISE SHOWN.

FILE NAME =	USER NAME = gorengautab	DESIGNED - D.W.S.	REVISED - S.P.B. 01-07		ENTRANCE AND EXIT RAMP	F.A.I.	SECTION	COUNTY S	TOTAL SHEET
pw:\\ILØ84EBIDINTEG.:lll:nois.gov:PWIDOT\	Documents\IDOT Offices\District 1\Projects\Di3	346IBRAANDNata\Design\DistStd.dgn	REVISED - S.P.B. 12-09	STATE OF ILLINOIS	CLOSURE DETAILS	94	2018-064-BP	COOK	10 8
	PLOT SCALE = 100.0000 ' / 10.	CHECKED -	REVISED - M.D. 06-13	DEPARTMENT OF TRANSPORTATION	CLUSURE DETAILS		TC-08	CONTRACT N	NO. 62G84
Default	PLOT DATE = 8/14/2018	DATE - 02-83	REVISED - M.D. 01-18		SCALE: NONE SHEET 1 OF 1 SHEETS STA. TO STA.			ID PROJECT	

