

0

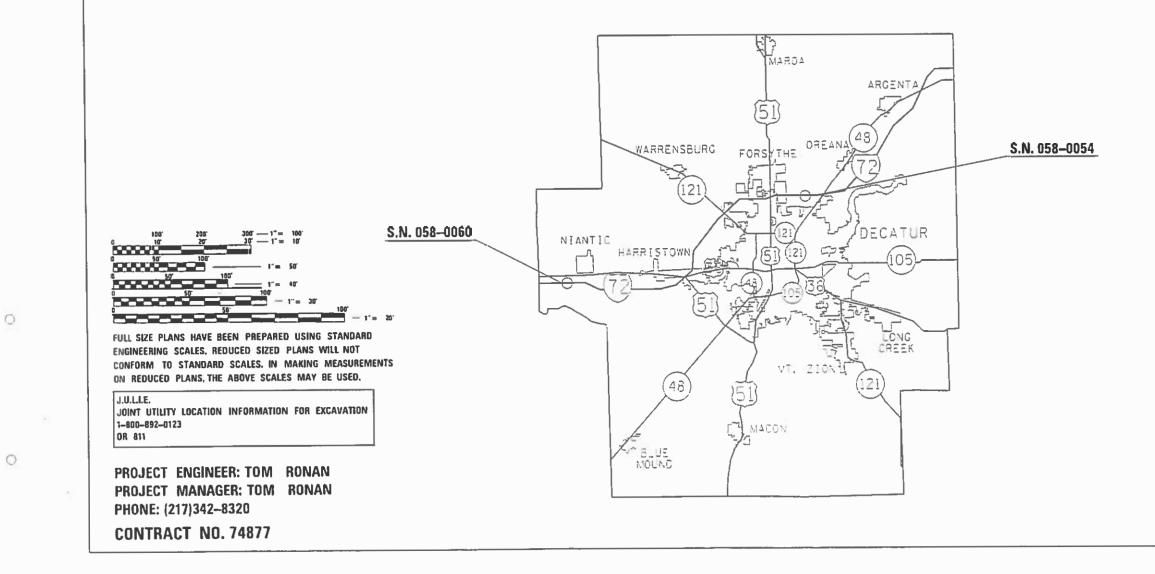
11-09-2018 LETTING ITEM 030

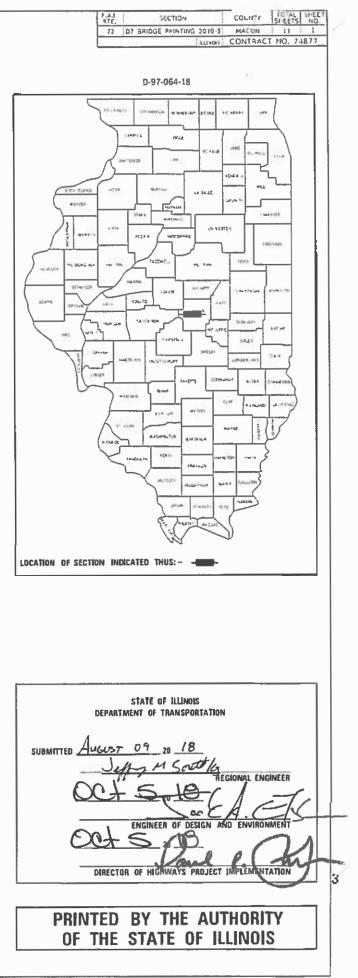
FOR INDEX OF SHEETS, SEE SHEET NO. 2

STATE OF ILLINOIS DEPARTMENT OF TRANSPORTATION

# PROPOSED HIGHWAY PLANS

FAI 72 (I–72) SECTION D7 BRIDGE PAINTING 2019–3 BRIDGE PAINTING PROJECT NHPP–YICH(930) MACON COUNTY C–97–114–18





## INDEX OF SHEETS

### SHEET NO. DESCRIPTION

2

- TITLE SHEET 1
  - INDEX OF SHEETS, GENERAL NOTES, LOCATION DESCRIPTIONS,
- SUMMARY OF QUANTITIES 3
- 4 LOCATION MAP
- 5-11 EXISTING STRUCTURE PLANS

THE FOLLOWING STANDARDS ARE A PART OF THESE PLANS AND ARE INCLUDED AFTER SHEET NO. 11:

- 000001-06 STANDARD SYMBOLS, ABBREVIATIONS, & PATTERNS
- 701101-05 OFF-ROAD OPERATIONS, MULTI-LANE, 15' TO 24" FROM PAVEMENT EDGE
- 701106-02 OFF-ROAD OPERATIONS, MULTI-LANE, MORE THAN 15' AWAY
- 701400-09 APPROACH TO LANE CLOSURE, FREEWAY/EXPRESSWAY
- 701401-11 LANE CLOSURE, FREEWAY/EXPRESSWAY
- 701402-12 LANE CLOSURE, FREEWAY/EXPRESSWAY, WITH BARRIER
- 701901-07 TRAFFIC CONTROL DEVICES
- 704001-08 TEMPORARY CONCRETE BARRIER

# <u>GENERAL NOTES</u>

THE PROPOSED PROJECT IS LOCATED AT 2 LOCATIONS ON INTERSTATE 72 IN MACON COUNTY IN DISTRICT 7.

THE WORK INCLUDED IN THIS SECTION CONSISTS OF CLEANING AND PAINTING THE BRIDGES AS SPECIFIED IN THE PLANS AND SPECIAL PROVISIONS.

THE STRUCTURAL STEEL SHALL BE CLEANED AND PAINTED AS SPECIFIED IN THE PLANS AND THE SPECIAL PROVISIONS.

ALL DECK DRAINS SHALL BE PAINTED ACCORDING TO THE REQUIREMENTS OF PAINT SYSTEM 1 - OZ/E/U. ANY DAMAGE CAUSED BY THE CONTRACTOR SHALL BE REPAIRED AT THEIR OWN EXPENSE AND NO ADDITIONAL COMPENSATION WILL BE ALLOWED.

ONLY STRUCTURAL STEEL IS TO BE PAINTED. ALL OTHER SURFACES WILL BE PROTECTED FROM BEING PAINTED. ALL PAINT AND OVERSPRAY WILL BE REMOVED AT THE CONTRACTOR'S EXPENSE.

THE SSPC OP1 AND OP2 PAINTING CONTRACTOR CERTIFICATION WILL BE REQUIRED FOR THIS PROJECT.

# BRIDGE LOCATION DESCRIPTIONS

LOCATION #1

BRIDGE # 1 ROUTE: FAI 72 MARKED: I-72 SECTION: 58-64HB-2 STATION: 258+36.38 STRUCTURE NUMBER: 058-0054

TYPE OF BRIDGE: WELDED PLATE GIRDERS-2 SPANS (5 GIRDERS) LOCATION: 1.83 MILES SOUTH OF FAS 549 FEATURE CARRIED/SPANNED: TR 150 (GREENSWITCH ROAD) OVER I-72

COLOR OF THE FINISH COAT SHALL BE GRAY, MUNSELL 5B 7/1.

CLEANING AND PAINTING OF THE EXISTING STRUCTURAL STEEL SHALL BE AS SPECIFIED IN THE SPECIAL PROVISION FOR "CLEANING AND PAINTING EXISTING STEEL STRUCTURES". ALL STRUCTURAL STEEL, INCLUDING GIRDERS, BEARINGS, AND DIAPHRAGMS/LATERAL BRACING, SHALL BE CLEANED BY SSPC-SPIO- NEAR WHITE METAL BLAST CLEANING. CLEANING AND PAINTING OF THE EXISTING STRUCTURAL STEEL SHALL BE AS SPECIFIED IN THE SPECIAL PROVISION FOR "CLEANING AND PAINTING EXISTING STEEL STRUCTURES". THIS STRUCTURE CONTAINS LEAD PAINT.

THE DESIGNATED AREAS CLEANED PER NEAR WHITE METAL BLAST CLEANING - SSPC-SP10 SHALL BE PAINTED ACCORDING TO THE REQUIREMENTS OF PAINT SYSTEM 1 - OZ/E/U.

ONE AIR MONITOR WILL BE REQUIRED AT THIS LOCATION.

LOCATION #2
BRIDGE # 2 ROUTE: FAI 72 MARKED: I-72 SECTION: 58-61HB STATION: 52+47.46 STRUCTURE NUMBER: 058-0060
TYPE OF BRIDGES: WELDED BOX GIRDERS-2 SPANS (2 GIRDE LOCATION: 1.5 MILES SOUTHWEST OF NIANTIC FEATURE CARRIED/SPANNED: TR 4 (ACOM ROAD) OVER I-72
COLOR OF THE FINISH COAT SHALL BE GRAY, MUNSELL 5B 7
CLEANING AND PAINTING OF THE EXISTING STRUCTURAL STE BE AS SPECIFIED IN THE SPECIAL PROVISION FOR "CLEANI PAINTING EXISTING STEEL STRUCTURES". ALL STRUCTURAL INCLUDING BOX GIRDERS, DIAPHRAGMS/LATERAL BRACING, A

SHALL BE CLEANED BY SSPC-SP10- NEAR WHITE METAL BLAST CLEANING. THIS STRUCTURE CONTAINS LEAD PAINT.

THE DESIGNATED AREAS CLEANED PER NEAR WHITE METAL BLAST CLEANING

- SSPC-SP10 SHALL BE PAINTED ACCORDING TO THE REQUIREMENTS OF PAINT SYSTEM 1 - OZ/E/U.

TWO AIR MONITORS WILL BE REQUIRED AT THIS LOCATION.

USER NAME = steffenmk	DESIGNED -	REVISED -			INDEX	OF SH	IEETS, GENERAL NOTE	с.	F.A.I BTE	SECTION	COUNTY	TOTAL SHEET
	DRAWN -	REVISED -	STATE OF ILLINOIS					.0,	72	D-7 BRIDGE PAINTING 2019-	3 MACON	11 2
PLOT SCALE = 100.0000 ' / in.	CHECKED -	REVISED -	DEPARTMENT OF TRANSPORTATION			AND BR	RIDGE LOCATIONS				CONTRACT	T NO. 74877
PLOT DATE = 8/14/2018	DATE -	REVISED -		SCALE:	SHEET 2	OF	SHEETS STA.	TO STA.		ILLINOIS FED.	AID PROJECT	

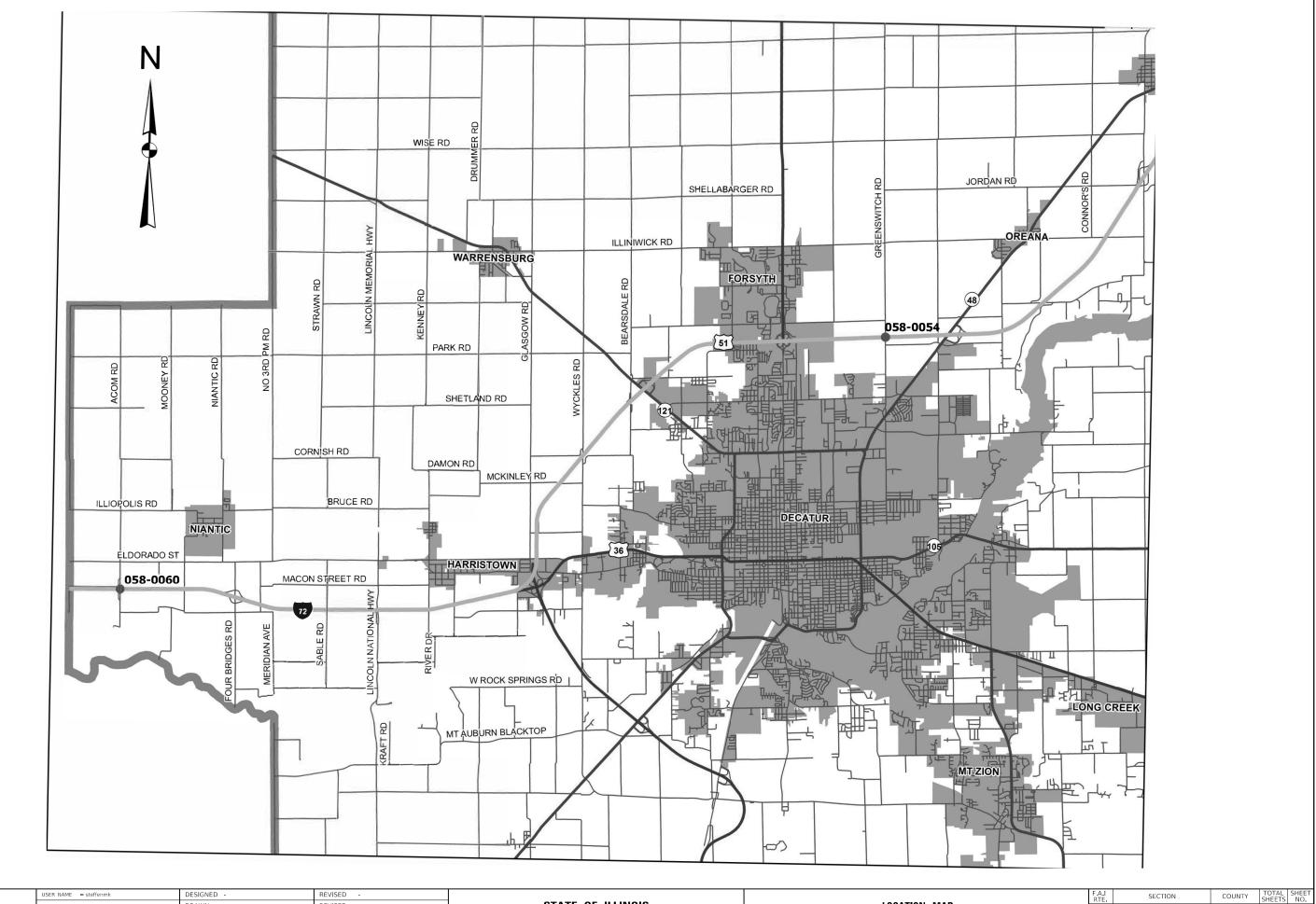
RDERS)

7/1. STEEL SHALL ANING AND AL STEEL, , AND BEARINGS,

SUMMARY     OF     QUANTITIES     DOMETRUETION THE CODE       CODE NO     ITEM     UNIT     DUTAL     0047     DOTAL       67100100     MOBILIZATION     L     SUM     1     0.5     0.5     1       67100100     MOBILIZATION     L     SUM     1     0.5     0.5     1       70102007     TRAFFIC CONTROL AND PROTECTION, STANDARD     EACH     2     1     1     1       70100200     TRAFFIC CONTROL AND PROTECTION, STANDARD     L     SUM     1     0.5     0.5     1       701402     C     C     C     C     1     1     1       7014002     TRAFFIC CONTROL AND PROTECTION, STANDARD     L     SUM     1     0.5     0.5     1       70400100     TEMPORARY CONCRETE BARRIER     FOOT     550     275     275     1				90% FED 10% STATE			
CODE NO     ITEM     UNIT     OUNTIES     OUNTIES     OUNTIES     OUNTIES       67100100     MOBILIZATION     L     L     L     MIT     OUNTIES     MIT     OUNTIES     MIT		SUMMARY OF QUANTITIES		-	CONS	STRUCTION TYPE	CODE
And G7100100MOBILIZATIONLSIAMIntIntInt67100100MOBILIZATIONLSIAM10.50.5170100201TRAFFIC CONTROL AND PROTECTION, STANDARDEACH2111170100201TRAFFIC CONTROL AND PROTECTION, STANDARDEACH2111170100200TRAFFIC CONTROL AND PROTECTION, STANDARDLSUM10.50.5170100200TRAFFIC CONTROL AND PROTECTION, STANDARDLSUM10.50.5170100200TRAFFIC CONTROL AND PROTECTION, STANDARDLSUM10.50.5170100200TRAFFIC CONTROL AND PROTECTION, STANDARDLSUM10.50.5170400200TRAFFIC CONTROL AND PROTECTION, STANDARDLSUM10.50.5170400200TRAFFIC CONTROL AND PROTECTION, STANDARDFONTSUM111170400200TEMPORARY CONCRETE BARRIERFONT165022752752751170400200RELOCATE TEMPORARY CONCRETE BARRIERFONT16508255825382511<	CODE NO		UNIT				
Nome ControlNome ControlNome Control70100207TRAFFIC CONTROL AND PROTECTION, STANDARDEACH2111701402TO1402LLLLLLL701402TRAFFIC CONTROL AND PROTECTION, STANDARDL SUM10.50.5LL701402TRAFFIC CONTROL AND PROTECTION, STANDARDL SUM10.50.5LL701401TAFFIC CONTROL AND PROTECTION, STANDARDL SUM10.50.5LL7040010TEMPORARY CONCRETE BARRIERFOOT1650825082501LL70600250IMPACT ATTENUATORS, TELPORARY (NON-EACH2111LL70600350IMPACT ATTENUATORS, RELOCATE (NON-EACH633ILLLLLLLLLLLLLLLLLLLLLLLLLLLLLLLLL <td< td=""><td></td><td></td><td></td><td></td><td>0112111</td><td></td><td></td></td<>					0112111		
TolloopTolloopTolloopTolloopTolloopTolloopTolloopTakefic control and protection, standardL sumL sum </td <td>67100100</td> <td>MOBILIZATION</td> <td>L SUM</td> <td>1</td> <td>0.5</td> <td>0.5</td> <td></td>	67100100	MOBILIZATION	L SUM	1	0.5	0.5	
TolloopTolloopTolloopTolloopTolloopTolloopTolloopTakefic control and protection, standardL sumL sum </td <td></td> <td></td> <td></td> <td></td> <td></td> <td></td> <td></td>							
Image: constraint of the state of the sta	70100207	TRAFFIC CONTROL AND PROTECTION, STANDARD	EACH	2	1	1	
NoteNoteNoteNote701401International		701402					
NoteNoteNoteNote701401International							
And TOMODINGAnd <b< td=""><td>70100800</td><td>TRAFFIC CONTROL AND PROTECTION, STANDARD</td><td>L SUM</td><td>1</td><td>0.5</td><td>0.5</td><td></td></b<>	70100800	TRAFFIC CONTROL AND PROTECTION, STANDARD	L SUM	1	0.5	0.5	
Image: constraint of the second sec		701401					
Image: constraint of the second sec							
Impact Attenuators, Temporary (NON-EACHImpact Attenuators, Temporary (NON-Impact Attenuators, Tem	70400100	TEMPORARY CONCRETE BARRIER	FOOT	550	275	275	
Impact Attenuators, Temporary (NON-EACHImpact Attenuators, Temporary (NON-Impact Attenuators, Tem							
ActionActionActionActionActionActionREDIRECTIVE), TEST LEVEL 3Image: ActionImage: ActionImag	70400200	RELOCATE TEMPORARY CONCRETE BARRIER	FOOT	1650	825	825	
ActionActionActionActionActionActionREDIRECTIVE), TEST LEVEL 3Image: ActionImage: ActionImag							
And And And Antipart of the second	70600250	IMPACT ATTENUATORS, TEMPORARY (NON-	EACH	2	1	1	
REDIRECTIVE), TEST LEVEL 3Image: Constant of the second of th		REDIRECTIVE), TEST LEVEL 3					
REDIRECTIVE), TEST LEVEL 3Image: Constant of the second of th							
And the second	70600350	IMPACT ATTENUATORS, RELOCATE (NON-	EACH	6	3	3	
ZOOO7112CONTAINMENT AND DISPOSAL OF LEAD PAINTLSUM10.50.5CLEANING RESIDUESIIIIIIIIIIIIIIIIIIIIIIIIIIIIIIIIII		REDIRECTIVE), TEST LEVEL 3					
ZOOO7112CONTAINMENT AND DISPOSAL OF LEAD PAINTLSUM10.50.5CLEANING RESIDUESIIIIIIIIIIIIIIIIIIIIIIIIIIIIIIIIII							
CLEANING RESIDUES   I	X7040125	PINNING TEMPORARY CONCRETE BARRIER	EACH	240	120	120	
CLEANING RESIDUES   I							
ZO010501   CLEANING AND PAINTING STEEL BRIDGE NO. 1   L SUM   1   1	Z0007112	CONTAINMENT AND DISPOSAL OF LEAD PAINT	L SUM	1	0.5	0.5	
		CLEANING RESIDUES					
ZO010502   CLEANING AND PAINTING STEEL BRIDGE NO. 2   L SUM   1   1   1     Image: Contract of the state of the s	Z0010501	CLEANING AND PAINTING STEEL BRIDGE NO. 1	L SUM	1	1		
ZO010502   CLEANING AND PAINTING STEEL BRIDGE NO. 2   L SUM   1   1     Image: Steel bridge no. 2   Image: Steel bri							
	Z0010502	CLEANING AND PAINTING STEEL BRIDGE NO. 2	L SUM	1		1	

USER NAME = steffenmk	DESIGNED -	REVISED -		Í .			
	DRAWN -	REVISED -	STATE OF ILLINOIS	ĺ	S	UMMARY	OF QUA
PLOT SCALE = 100.0000 ' / in.	CHECKED -	REVISED -	DEPARTMENT OF TRANSPORTATION	l			
PLOT DATE = 8/14/2018	DATE -	REVISED -		SCALE:	SHEET	OF	SHEETS

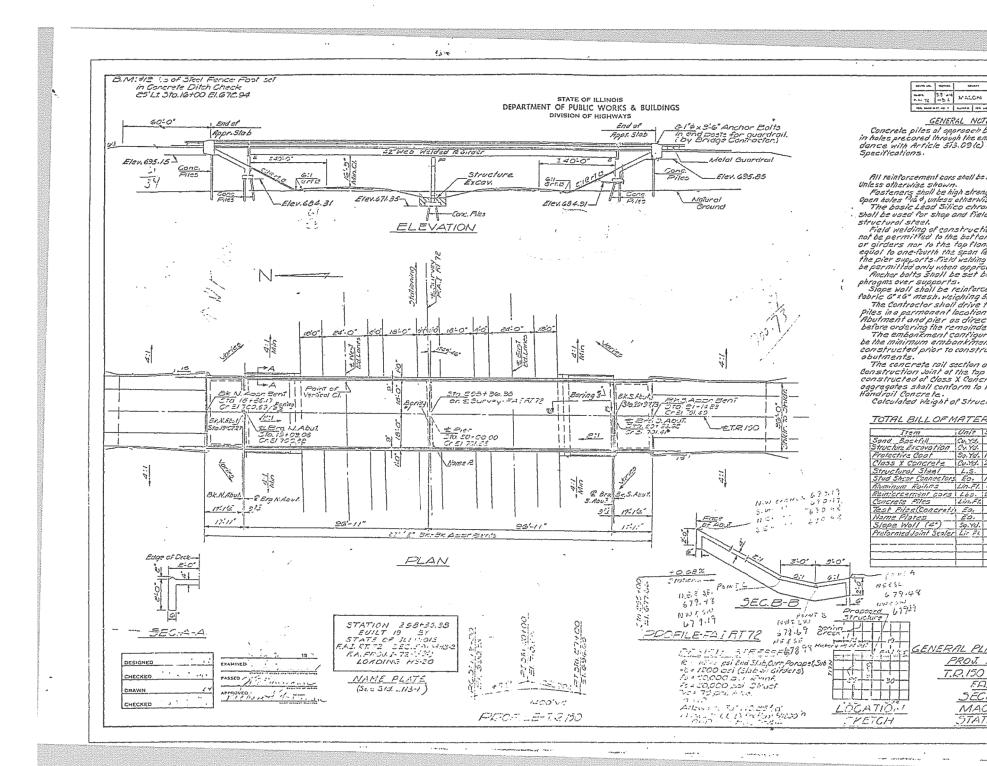
UANTITIE	s	F.A.I RTE.	SECTI		COUNTY	TOTAL SHEET SHEETS NO.
		72	D7 BRIDGE PAIR			11 3 NO. 74877
S STA.	TO STA.		T	ILLINOIS FED. AI	D PROJECT	



USER NAME = steffenmk	DESIGNED -	REVISED -						
	DRAWN -	REVISED -	STATE OF ILLINOIS			LOCA	TION M	A
PLOT SCALE = 100.0000 ' / in.	CHECKED -	REVISED -	DEPARTMENT OF TRANSPORTATION					
PLOT DATE = 8/14/2018	DATE -	REVISED -		SCALE:	SHEET	OF	SHEETS	

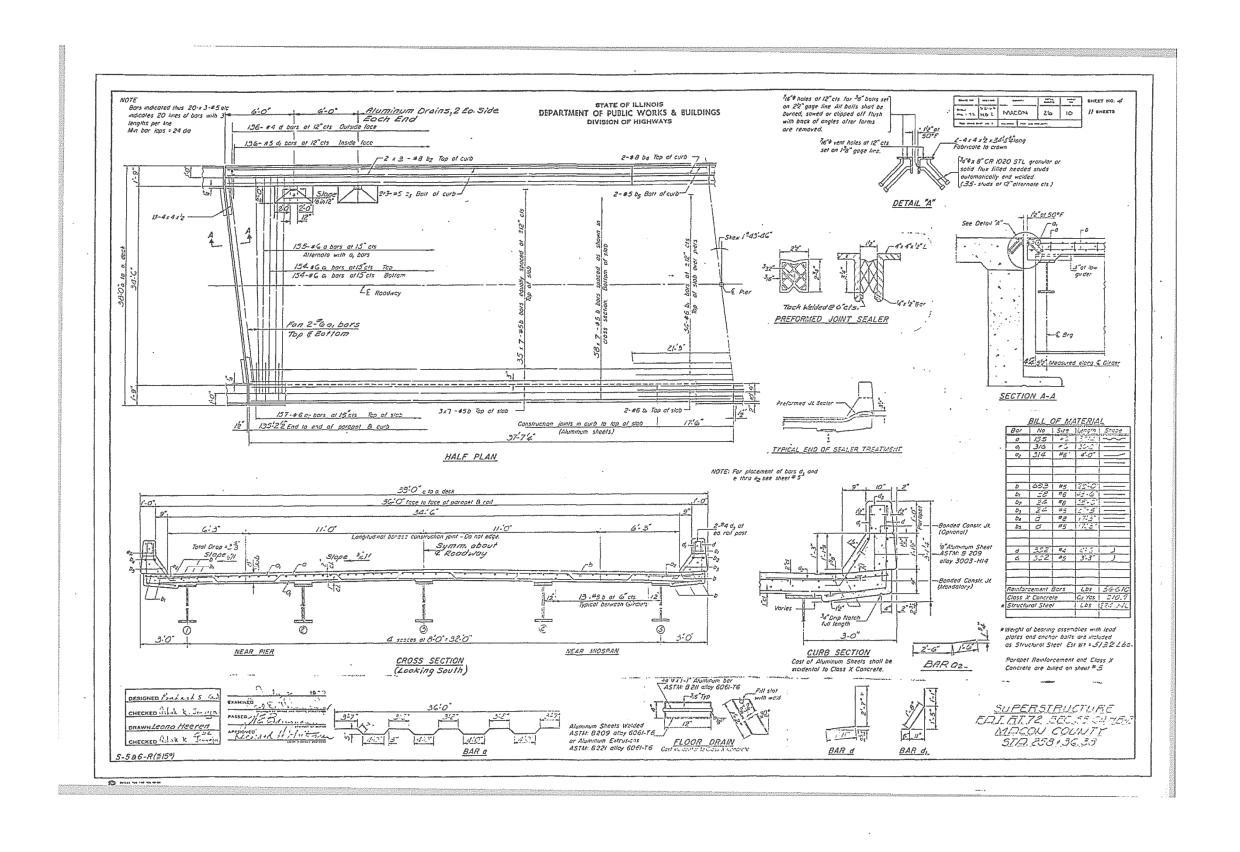
efault 5. ouvritt 04.EBDDATEC IIII.oole...onv.BUIDOTD.DocurroonerUDOTD.Officeol Directed: 7:Doctored: 238.

			RTE		SE	ECTIC	DN		COUNTY	SHEETS	NO.
IV	IAP		72	D7	BRIDGE	PAIN	TING	2019-3	MACON	11	4
_			_						CONTRACT	NO. 74	1877
S	STA.	TO STA.				IL	LINOIS	FED. AI	D PROJECT		

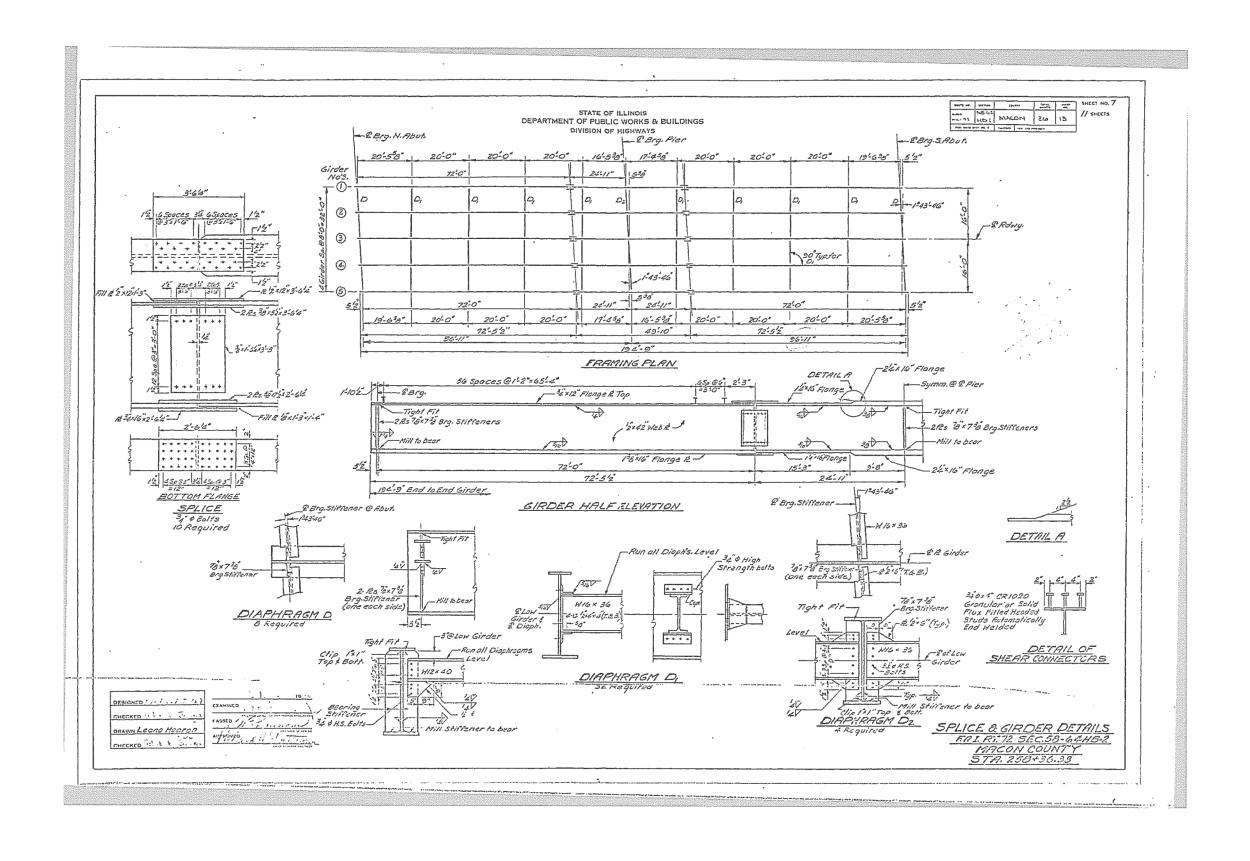


USER NAME = steffenmk	DESIGNED -	REVISED -			E	XISTING	STRUCT	JRE PLANS		F A I RTE	SECTION	COUNTY	TOTAL	SHEET
	DRAWN -	REVISED -	STATE OF ILLINOIS		_					72 C	D7 BRIDGE PAINTING 20	19-3 MACON	11	5
PLOT SCALE = 100,0000 / in.	CHECKED -	REVISED -	DEPARTMENT OF TRANSPORTATION				058-005	ł				CONTRA	CT NO. 74	4877
PLOT DATE = 8/14/2018	DATE -	REVISED -		SCALE:	SHEET	OF	SHEETS	STA.	TO STA.		ILLINOIS	ED. AID PROJECT		

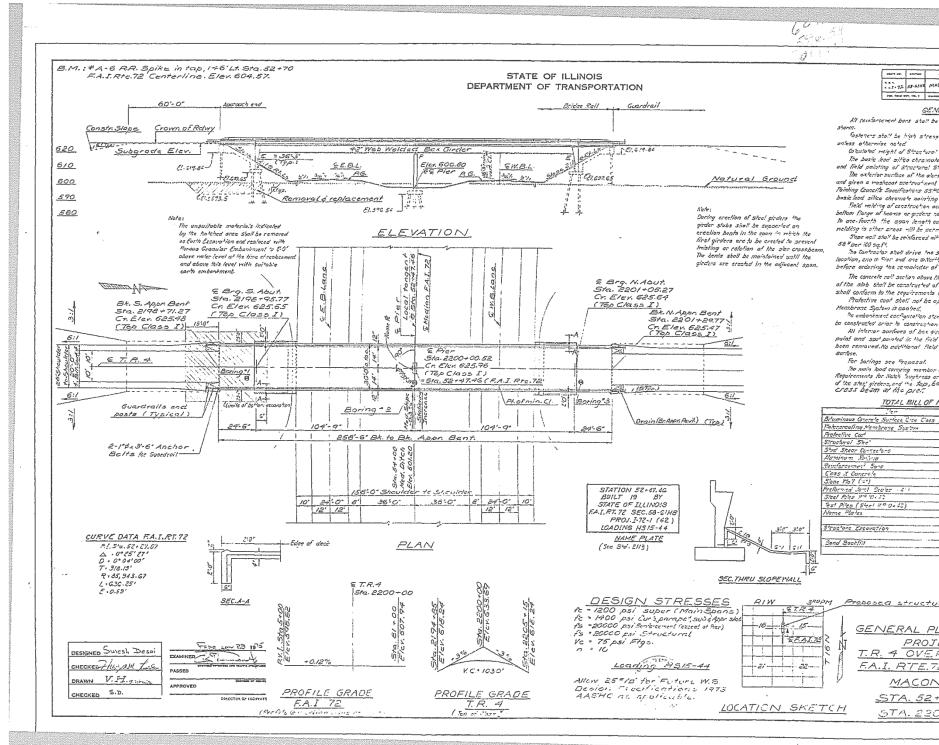
Image: Star Star Star Star Star Star Star Star		
NOTES     Specificants shall be driven the entionkment in accor- 19(c) of the Stondord     hall be lapped 24 diameters     strength beits-Botts 3/4, therwise noted.     chamber point system d field pointing of     ruction accessories will tottom fings of beams on langth each way from string in other oress will toproved by the Engineer condingth each way from string for accessories will toproved by the Engineer on langth each way from string for access the stat oftion one each of South divected by the Engineer oinder of piles.     Inforced with weided wire wing 58" per 100 suff.     the the topic for a distance point one each of South divected by the Engineer oinder of piles.     forced with weided wire wing 58" per 100 suff.     for a dove the monoblary top of the stab shall ba Concrete, except the mostruction of the stab based stat basial ba Concrete, except the most based stat based based top above the monoblary top of the stab shall ba Concrete, except the most based stat based top above the monoblary top of the stab shall ba Concrete, except the most based stat based top above the monoblary top of the stab shall ba Concrete at the stab top above the monoblary top at the stab shall ba Concrete at the stab top at the stab shall base top at the stab sha		
All Cold With Waided Wire All Cold With Waided Wire ing Starper 100 s. 17: rive two concrete test often one each of South threacted by the Engineer onder of piles. Hyportian shown shall krimont that must be not above the monoblary a top of the slab shall be Concrete, escept the m to the requirements of Structural Steel = 2840-40 (bs <u>TERIAL</u> <u>Mit Super Sub Totof</u> <u>102</u> <u>104</u> <u>1057</u> <u>1057</u> <u>1057</u> <u>1057</u> <u>1057</u> <u>1057</u> <u>1057</u> <u>1057</u> <u>1057</u> <u>1057</u> <u>1057</u> <u>1057</u> <u>1057</u> <u>1057</u> <u>1057</u> <u>1057</u> <u>1057</u> <u>1057</u> <u>1057</u> <u>1057</u> <u>1057</u> <u>1057</u> <u>1057</u> <u>1057</u> <u>1057</u> <u>1057</u> <u>1057</u> <u>1057</u> <u>1057</u> <u>1057</u> <u>1057</u> <u>1057</u> <u>1057</u> <u>1057</u> <u>1057</u> <u>1057</u> <u>1057</u> <u>1057</u> <u>1057</u> <u>1057</u> <u>1057</u> <u>1057</u> <u>1057</u> <u>1057</u> <u>1057</u> <u>1057</u> <u>1057</u> <u>1057</u> <u>1057</u> <u>1057</u> <u>1057</u> <u>1057</u> <u>1057</u> <u>1057</u> <u>1057</u> <u>1057</u> <u>1057</u> <u>1057</u> <u>1057</u> <u>1057</u> <u>1057</u> <u>1057</u> <u>1057</u> <u>1057</u> <u>1057</u> <u>1057</u> <u>1057</u> <u>1057</u> <u>1057</u> <u>1057</u> <u>1057</u> <u>1057</u> <u>1057</u> <u>1057</u> <u>1057</u> <u>1057</u> <u>1057</u> <u>1057</u> <u>1057</u> <u>1057</u> <u>1057</u> <u>1057</u> <u>1057</u> <u>1057</u> <u>1057</u> <u>1057</u> <u>1057</u> <u>1057</u> <u>1057</u> <u>1057</u> <u>1057</u> <u>1057</u> <u>1057</u> <u>1057</u> <u>1057</u> <u>1057</u> <u>1057</u> <u>1057</u> <u>1057</u> <u>1057</u> <u>1057</u> <u>1057</u> <u>1057</u> <u>1057</u> <u>1057</u> <u>1057</u> <u>1057</u> <u>1057</u> <u>1057</u> <u>1057</u> <u>1057</u> <u>1057</u> <u>1057</u> <u>1057</u> <u>1057</u> <u>1057</u> <u>1057</u> <u>1057</u> <u>1057</u> <u>1057</u> <u>1057</u> <u>1057</u> <u>1057</u> <u>1057</u> <u>1057</u> <u>1057</u> <u>1057</u> <u>1057</u> <u>1057</u> <u>1057</u> <u>1057</u> <u>1057</u> <u>1057</u> <u>1057</u> <u>1057</u> <u>1057</u> <u>1057</u> <u>1057</u> <u>1057</u> <u>1057</u> <u>1057</u> <u>1057</u> <u>1057</u> <u>1057</u> <u>1057</u> <u>1057</u> <u>1057</u> <u>1057</u> <u>1057</u> <u>1057</u> <u>1057</u> <u>1057</u> <u>1057</u> <u>1057</u> <u>1057</u> <u>1057</u> <u>1057</u> <u>1057</u> <u>1057</u> <u>1057</u> <u>1057</u> <u>1057</u> <u>1057</u> <u>1057</u> <u>1057</u> <u>1057</u> <u>1057</u> <u>1057</u> <u>1057</u> <u>1057</u> <u>1057</u> <u>1057</u> <u>1057</u> <u>1057</u> <u>1057</u> <u>1057</u> <u>1057</u> <u>1057</u> <u>1057</u> <u>1057</u> <u>1057</u> <u>1057</u> <u>1057</u> <u>1057</u> <u>1057</u> <u>1057</u> <u>1057</u> <u>1057</u> <u>1057</u> <u>1057</u> <u>1057</u> <u>1057</u> <u>1057</u> <u>1057</u> <u>1057</u> <u>1057</u> <u>1057</u> <u>1057</u> <u>1057</u> <u>1057</u> <u>1057</u> <u>1057</u> <u>1057</u> <u>1057</u> <u>1057</u> <u>1057</u> <u>1</u>	NOTES	
All and the second seco	strength bolts. Bolts 3,44,	
Aforced with waided wire ing 38 <sup>th</sup> per 100 sp. 11: often one each of South threacted by the Engineer often one each of South threacted by the Engineer often shown should known that must be nstruction of the ten above the monoblary is top of the slob should be Participted to the structional Steel = 2240-2016s TERIAL <u>att Super Sub Think</u> <u>150 01257 1057</u> <u>150 01253 2245</u> <u>150 0128 2025 2245</u> <u>150 0128 2025 2245</u> <u>150 0128 2025 2245</u> <u>150 0128 2025 2005</u> <u>150 0128 2025 2005</u> <u>150 0128 2025 2005</u> <u>150 0128 7005</u> <u>150 0127 7005</u> <u>150 0127 7005</u> <u>150 0175 005</u> <u>150 0175 005</u> <u>150 0175 005</u> <u>150</u>	ruction accessories will tationn flange af beams of lange far a distance san langth each way from slaing in other areas will narower but the fan lane n	
Non above the mandstary 1   a to of the slab sholl be 1   Benarete, escept the 1   In to the requirements of   Structural Steel = 2240-2016   ITER/HL   atr Super Sub Tetal   Atrochus Steel = 2240-2016   ITER/HL   atr Super Sub Tetal   Atrochus Steel = 2240-2016   March 173   March 1057   March 1057 <t< td=""><td>afarced with weided wire ing 58° per 100 sq.ft. rive two concrete test ofion one eoch at South birected by the Engineer oinder of piles. Figuration shawn shall Krasnt that must be</td><td>203</td></t<>	afarced with weided wire ing 58° per 100 sq.ft. rive two concrete test ofion one eoch at South birected by the Engineer oinder of piles. Figuration shawn shall Krasnt that must be	203
<u>TERIAL</u> <u>777 Super Sub Toto/</u> <u>178 1057 17057</u> <u>178 1057 17057</u> <u>178 1057 17057</u> <u>178 1057 17057</u> <u>178 1290 1295</u> <u>179 1250 1255</u> <u>179 1250 1255</u> <u>171 150 07E2 FAIRT72</u> <u>FAI DOUTE 7</u> <u>2ECTION 3564 H32</u> <u>1ACON COUNTY</u>	tion above the mandstory e top of the slabsholl be Concrete, except the In to the requirements of	\$
<u>07 1-72 2:24 )</u> 40 150 <u>0VER EA IRT</u> 12 <u>EPI QOUTE TE</u> 5ECTION <u>5564H3-2</u> MACON COUNTY	TERIAL       mit     Super     Sub     Tatol       vidi     173     173       vidi     102     Vidi     102       vidi     1057     Vidi     1057       vidi     129.6     265.5     423.1       vidi     1490     1490     1490       vidi     159.5     425.6     436.7       vidi     159.7     125.6     436.7       vidi     157.7     125.6     125.6       vidi     157.7     125.7     125.6       vidi     157.7     125.7     125.7       vidi     157.7     125.7     125.7       vidi     157.7     125.7     125.7       vidi     157.7     127.7     127.7       vidi     157.7     127.7     127.7	
	<u>07 1-72 2:24 )</u> 40 150 <u>0782 EATRT</u> 72 <u>EPL QOUTE 7.:</u> 5 <u>ECTION 53:64 H3-2</u> MACON COUNTY	



USER NAME = steffenmk	DESIGNED -	REVISED -			FXIS	TING S	STRUCTURE PLANS		F.A.I BTE	SECTION	COUNTY	TOTAL SHEET
	DRAWN -	REVISED -	STATE OF ILLINOIS		LAID				72	D7 BRIDGE PAINTING 20	19-3 MACON	11 6
PLOT SCALE = 100.0000 ' / in.	CHECKED -	REVISED -	DEPARTMENT OF TRANSPORTATION			0	58–0054				CONTRACT	T NO. 74877
PLOT DATE = 8/14/2018	DATE -	REVISED -		SCALE: SH	IEET	OF	SHEETS STA.	TO STA.		ILLINOIS F	ED. AID PROJECT	

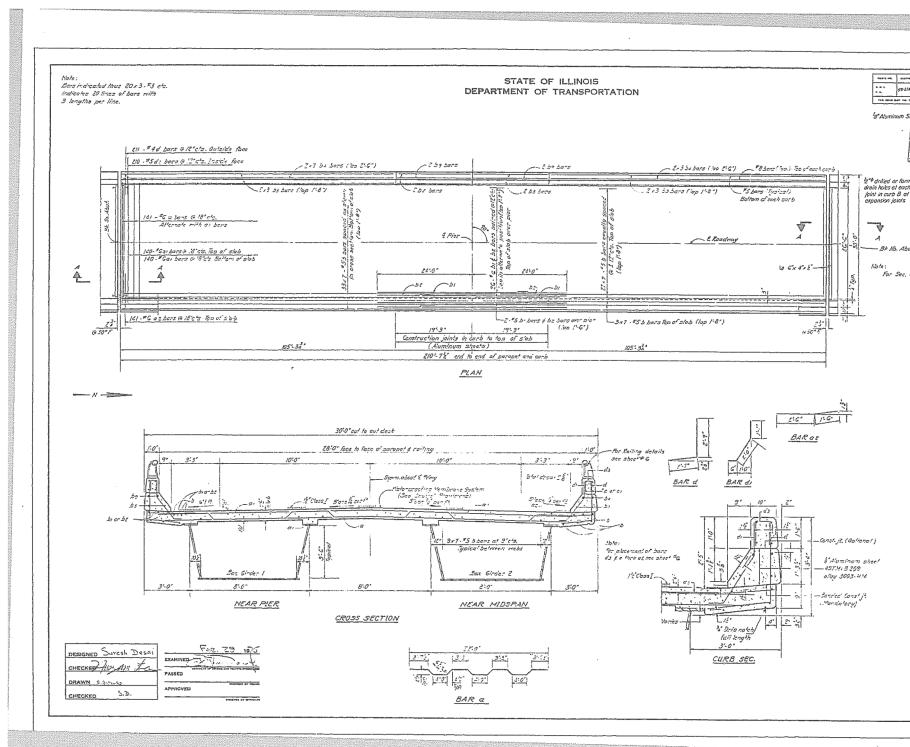


	-	•								<del></del>				
USER NAME = steffenmk	DESIGNED -	REVISED -			FX	(ISTING S	STRUCTU	RE PLANS		F.A.I BTE	SECTION	COUNT	Y   TOTAL '	SHEET
	DRAWN -	REVISED -	STATE OF ILLINOIS							72 C	7 BRIDGE PAINTING 2	019-3 MACO	N 11	7
PLOT SCALE = 100.0000 ' / in.	CHECKED -	REVISED -	DEPARTMENT OF TRANSPORTATION			L L	58–0054			<u> </u>		CONTR	ACT NO. 7	4877
PLOT DATE = 8/14/2018	DATE -	REVISED -		SCALE:	SHEET	OF	SHEETS	STA.	TO STA.		ILLINOIS	FED. AID PROJECT		



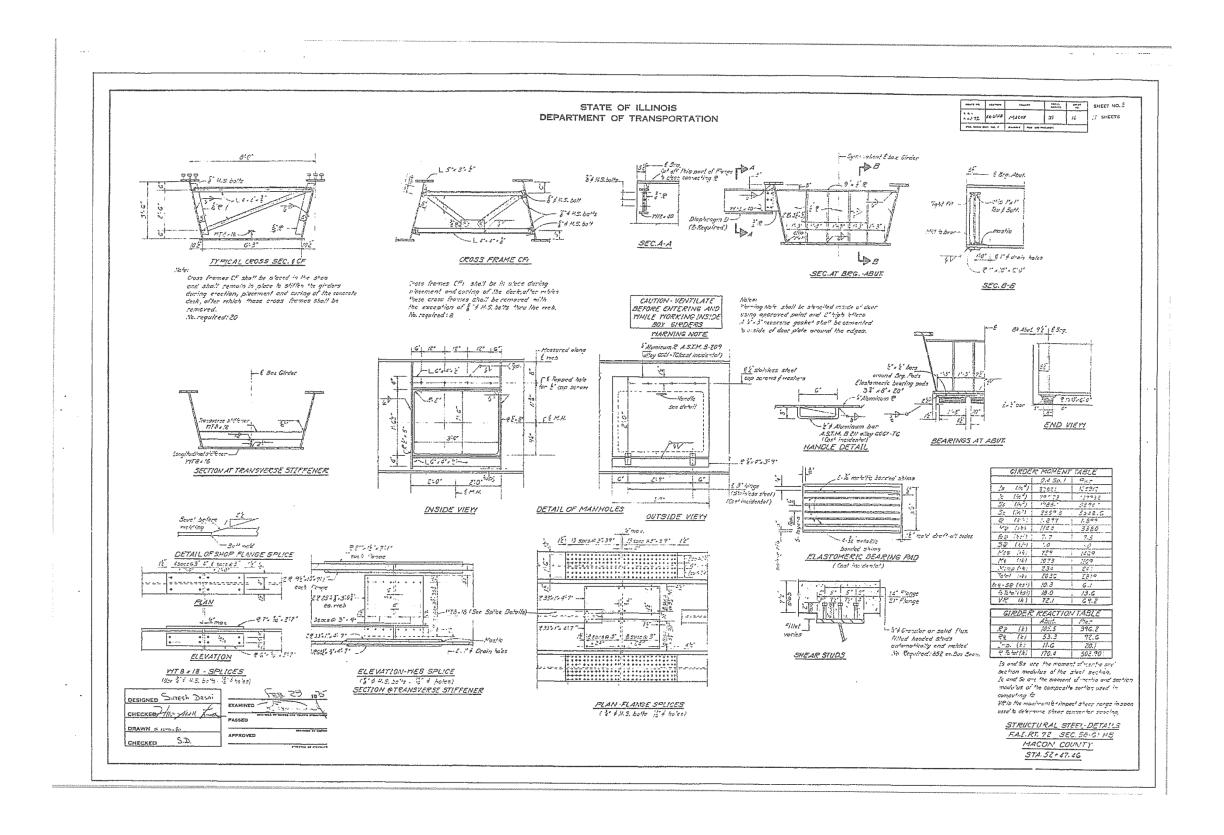
USER NAME = steffenmk	DESIGNED -	REVISED -			E)		STRUCTU	RE PLANS		I RTF	SECTION	COUNTY	TOTAL S	SHEET
	DRAWN -	REVISED -	STATE OF ILLINOIS		L/					72	D7 BRIDGE PAINTING 2019-3	MACON	11	8
PLOT SCALE = 100.0000 / in.	CHECKED -	REVISED -	DEPARTMENT OF TRANSPORTATION				)58–0060					CONTRAC		877
PLOT DATE = 8/14/2018	DATE -	REVISED -		SCALE:	SHEET	OF	SHEETS	STA.	TO STA.		ILLINOIS FED. AID	PROJECT		

			4		
					1 1
			<u></u>		
MACON			SHEET NO. /		-
	31	Ÿ	// SUCETS		
	L NOT		1		1
			unicos otternos		
					1
			nhales la é,		
	" o 236,96 al 1948 an		be used for ste		
Steel.				1	
ent in oa	cerdance	with the	tall be aleaned Steel Structures	r 1	1
5.PC- 5.9 100 soco	' and SSI ified the	-c.er3 Structur	tállomes ág the 16/ Steel		
accessor	ies mill a	ef be per	nilleo' la lite		( ·
5 6003 M	in trans in	te mien e	a distanse covo vovoento, Field	1	
ermitted with weld	only whe had wise t	n aporer abrie 6%	eei by the Ergin C mesh, weighin		
crih Abul	a pires a direc	ted by t	pria permonen he Engineer	"	
of piles					
of Class	X Concert	=te+=tce;	an joint at the lo of the aggregates	ŝ	1 1
ta of Har	croit Con	izcete.	hiel Maternitek	- 1	ļ
				- I	].
27.0413 54 1077 04 41	ar be the : le aluten	nisinyn enta	embar (mænf ir och	~~~:	
9112 257	stal 5a -	airen in	abon coats of		
eld cost	nill be r	equired	d forms tava for interior		
F MAT.	70.000	6.1	5/15 15-21		
	Tono 59.65	158	232 (9)		n shanga sa janar sa sanar
	2.2		1 6 . 5.		
	East	.701 5.1	1702		
	20.25	50930	20710 179630		
	So te.	·			
	21-21	<u>50 (</u>	100 2:00	-	Anna Anna A
	Ench :		5 1 2		
	.				de la construcción de la const
	Cu. 12 - 1	!	40 40		
	Cu.rag.		180 180		P 1 5
	<u>ن</u> ــــــــــــــــــــــــــــــــــــ	l,		1	
					1
ture					
					Printer in
ριΔι	1 2	FIF	1/47100	,	
			VATION	-	1
JEC JR	T:I E.A.	IP"	(42) T.E. 72		wolw
			<u>V 58-6141</u>		
				=	
N (	<u>cov</u>	IVTY	•		ì
2+47	461	F.A.I.	72)		
					an ge e tradactor to
	.46( 00.5				na gra i nagarin i na dagaga
					an da a a sa an a a sa an
00-		2(7)			the design of the second s

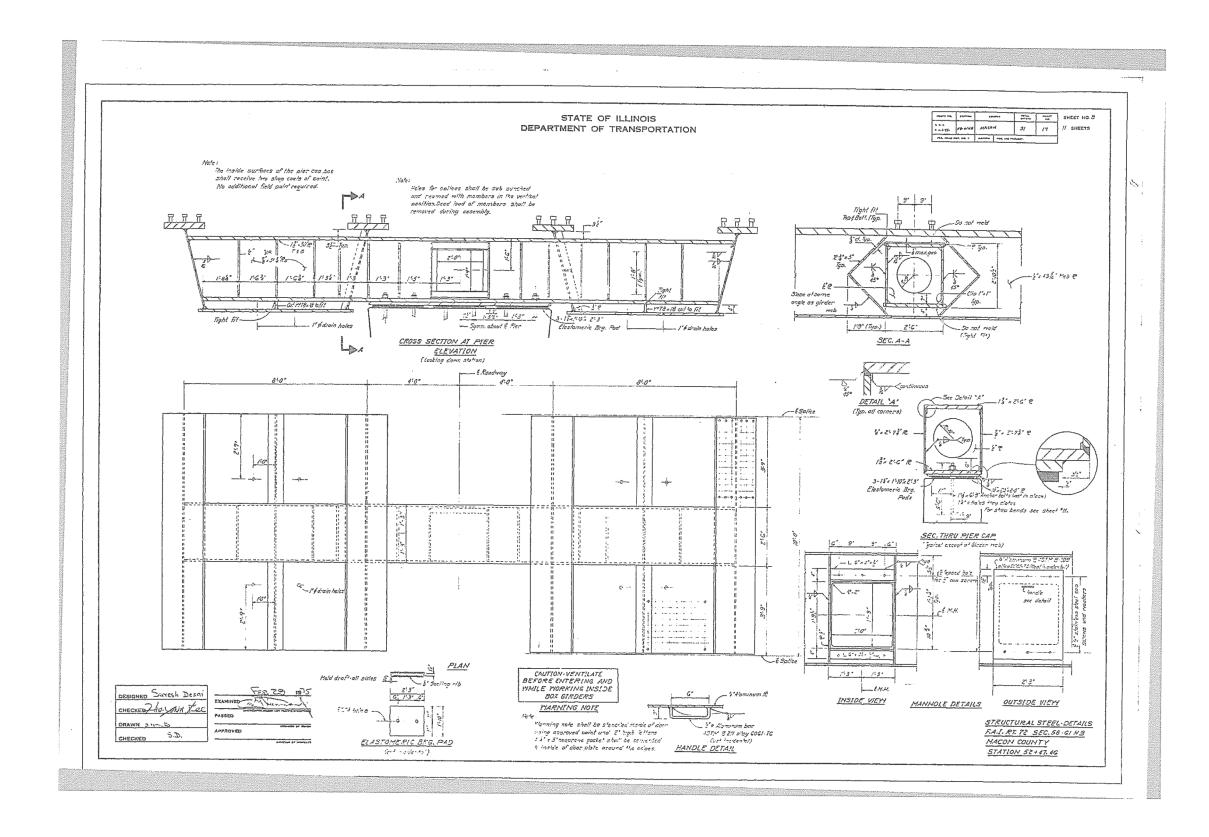


USER NAME = steffenmk	DESIGNED -	REVISED -		EXISTING STRUCTURE PLANS						F.A.I	SECTION	COUNTY	TOTAL S	HEET
	DRAWN -	REVISED -	STATE OF ILLINOIS	058–0060		0	72	D7 BRIDGE PAINTING 2019-3	MACON	11	9			
PLOT SCALE = 100.0000 / in.	CHECKED -	REVISED -	DEPARTMENT OF TRANSPORTATION						CONTRAC	T NO. 748	377			
PLOT DATE = 8/14/2018	DATE -	REVISED -		SCALE. SHEET OF SHEETS STA.				TO STA.		ILLINOIS FED. AI	ID PROJECT			

-	*****	11 11	13		T NO. 5		1
	en   min en		{ '3		22/5		
	7	Toper.	nea curo sing Ihrai tasian ja simed law	le opening mbrane al o jaints. Di ugh memb ints and a v points.	rane al		
4	RAIN	HOLE	<u>s</u>				ĺ
d -	see shee	181					
a 2	NG 2000						
							1
		÷					
			OF MA	TERIA	Ł		
			DF MA	TERIA			
	bar a	BILL C	5.52	24.04			
	Bar a	BILL C	5.22	122-023		میں میں ایک	na mining n
	6ar a a) as	BILL C No. 137 280 282	5:5e *G *G *G	29-0 28:0 4:0		والمحتوية المحتولة المح	
	Bar a as as b	BILL C	5:55 #G #G #G	28:0° 28:0° 4:0° 2:1°6°		والمحتمد والمحتم المحتم المحتم والمحتم و	
	Bar a a a b b b b	BILL C	5/20 76 76 76 76 76 76	23:0° 28:0° 4:0° 3:16° 35:0 13:7° 29:8°		میں میں ایک	
	вал а) а) а) а) а) а) а) а) а) а) а) а) а)	BILL C No. 147 580 282 462 30 30 24 24	5:22 *G *G *G *G *G *5 *3	29:0 28:0 4:0 3:16 3:17 35:0 13:7 29:9 30:3			n and a second se
	ваг а) аг аг аг аг аг аг аг аг аг аг аг аг аг	BILL C No. 201 202 202 202 20 20 20 20 24 24 24 8	5:22 #G #G #G #G #G #5 #3	23:0° 28:0° 4:0° 3:16° 35:0 13:7° 29:8°			
	вал а) а) а) а) а) а) а) а) а) а) а) а) а)	BILL C No. 147 580 282 462 30 30 24 24	5-22 *3 *6 *6 *6 *5 *6 *5 *3 *5	(11-0 <sup>-1</sup> ) 29-0 28-0 4-10 4-10 39-5 39-5 39-5 39-3 -29-9 -20			
	вал а) а) а) а) а) а) а) а) а) а) а) а) а)	BILL C 1.6. -21 -280 282 	5:5= #G #G #G #G #S #S #S #S	(11-0 <sup>-1</sup> ) 29-0 28-0 4-10 4-10 39-5 39-5 39-5 39-3 -29-9 -20			
	вал а) а) а) а) а) а) а) а) а) а) а) а) а)	BILL C No. 200 202 202 30 30 24 24 6 8	5:5= #G #G #G #G #S #S #S #S	21100-11 2910 2810 410 3510 3510 3510 3913 7913 7913 7913			
	6ar a a a b b b b b b b b b b b b b	BILL C No. 111 280 282 462 30 30 32 30 32 30 30 30 30 30 30 30 30 30 30 30 30 30	5-22 *G *G *G *G *G *G *G *G *S *S *S *8	23-00 <sup>-1</sup> 23-00 28-00 28-00 39-00 39-00 39-00 39-00 79-000 79-00 79-00 79-00 79-00 70-00 7			
	6ar a a a b b b b b b b b b b b c a c c a c c a c c c a c c c c c c c c c c c c c	BILL C No. 237 280 282 30 30 23 24 24 8 8	5-22 *G *G *G *G *G *G *G *G *S *S *S *8	21100-11 2910 2810 410 3510 3510 3510 3913 7913 7913 7913			
	Bar a a a b b b b b b b b b b b b b b b b	BILL C No. 200 200 200 200 200 200 200 200 200 20	5/22 #6 #6 #6 #6 #6 #8 #8 #8 #8 #8 #8	23-0-1 28-0 410 39-0 39-0 39-3 7-29-9 39-3 7-29-9 7-9 7			
	Bar a a a b b b b b b b b b b b b b b b b	BILL C 1.16 200 202 20 20 20 20 20 20 20 20 20 20 2	5/22 #6 #6 #6 #6 #6 #8 #8 #8 #8 #8 #8	23-00 <sup>-1</sup> 23-00 28-00 28-00 39-00 39-00 39-00 39-00 70-00 70-000 70-00 7			
	Bar a a a b b b b b b b b b b b b b	BILL C 1.16 200 202 20 20 20 20 20 20 20 20 20 20 2	5/24 *2 *2 *2 *2 *2 *2 *2 *2 *2 *2	25.0° 28.0° 410° 35:0 3979° 3913° 7913° 7913° 7913° 7913° 7913° 7913° 7913° 7913° 7913° 7913° 7913° 7913° 7913° 7913°			
	da: a a a b b b b b b b b b b b c b c c c c c c c c c c c c c	BILL C No. 107 200 202 202 202 202 202 202 202 20 20 2	5:23 73 76 76 76 76 76 76 76 76 78 78 78 78 78 78 78 78 78 78	12+04 250 250 310 550 250 250 250 292 292 292 292 292 292 292 292 292 29			
	da: a a a b b b b b b b b b b b c b c c c c c c c c c c c c c	BILL C No. 107 200 202 202 202 202 202 202 202 20 20 2	5:23 73 76 76 76 76 76 76 76 76 78 78 78 78 78 78 78 78 78 78	12+04 250 250 310 550 250 250 250 292 292 292 292 292 292 292 292 292 29			n da har na h
	da: a a a b b b b b b b b b b b c b c c c c c c c c c c c c c	BILL C No. 107 200 202 202 202 202 202 202 202 20 20 2	5:23 73 76 76 76 76 76 76 76 76 78 78 78 78 78 78 78 78 78 78	(11-0-1) 29:07 28:07 4:07 30:07 39:16 39:16 39:17 79:19 70:19			n da har na h
	dar a a) a) b) bi bi bi bi bi bi bi bi bi bi	BILL 6 16 19 19 19 19 19 19 19 19 19 19	5:55 *5 *6 *6 *6 *6 *6 *6 *6 *6 *6 *6	1 2 42 0 2 42 0 2 45 0 4 10 3 10 2 3 10 2 3 10 2 3 10 2 1 2 10 2 3 10 2 1 2			
	dar a a a a a b b b b b b b b b c b c c c c c c c c c c c c c	BILL C 1 No 1 No 1 No 1 No 1 No 1 Separation 1 Sepa	Size *C *C *C *C *C *C *C *C *C *C	1 (2 + 0 + 1) 2 + 0 + 0 2 + 0 + 0 4 + 0 			n da har na h
	dar a a a a a b b b b b b b b b c b c c c c c c c c c c c c c	BILL C 1/6 1/7 500 500 500 500 500 500 500 50	5:22 *2 *2 *2 *2 *2 *2 *2 *2 *3 *3 *3 *3 *5 *5 *5 *5 *5 *5 *5 *5 *5 *5	1 (2 + 0 + 1) 2 + 0 + 0 2 + 0 + 0 4 + 0 			n da har na h
	dar a a a a a b b b b b b b b b c b c c c c c c c c c c c c c	BILL C 16 17 17 17 17 17 17 17 17 17 17	5:22 *G *G *G *G *G *G *G *G *G *G	1 (2 + 0 + 1) 2 + 0 + 0 2 + 0 + 0 4 + 0 			n da har na h



USER NAME = steffenmk	DESIGNED -	REVISED -		EXISTING STRUCTURE PLANS						SECTION	COUNTY	TOTAL SHEET
	DRAWN -	REVISED -	STATE OF ILLINOIS						72	D7 BRIDGE PAINTING 2019-3	MACON	11 10
PLOT SCALE = 100.0000 ' / in.	CHECKED -	REVISED -	DEPARTMENT OF TRANSPORTATION			058–0060					CONTRACT	T NO. 74877
PLOT DATE = 8/14/2018	DATE -	REVISED -		SCALE:				TO STA.		ILLINOIS FED. AI	D PROJECT	



USER NAME = steffenmk	DESIGNED -	REVISED -		FUSTING			EXISTING STRUCTURE PLANS				SECTION	COUNTY	TOTAL SHEET
	DRAWN -	REVISED -	STATE OF ILLINOIS	058-0060				RTE. 72	D7 BRIDGE PAINTING 2019-3	MACON	11 11		
PLOT SCALE = 100.0000 ' / in.	CHECKED -	REVISED -	DEPARTMENT OF TRANSPORTATION						CONTRACT	T NO. 74877			
PLOT DATE = 8/14/2018	DATE -	REVISED -		SCALE:	SHEET	OF	SHEETS	STA.	TO STA.		ILLINOIS FED. AI	D PROJECT	
			•										