



TAMAROA

SN 073-7010

POSTED SPEED : 55 MPH

 \bigcirc

Ο

J.U.L.I.E. JOINT UTILITY LOCATION INFORMATION FOR EXCAVATION 1-800-892-0123 OR 811

PROJECT ENGINEER CHARLES STEIN PROJECT DESIGNER LISA PRITCHETT

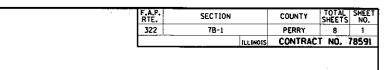
CONTRACT NO. 78591

GROSS LENGTH = 40.0 FT. = 0.008 MILES NET LENGTH = 40.0 FT. = 0.008 MILES

POP 720

18

T4S





D-99-044 - 17

STATE OF ILLINOIS **DEPARTMENT OF TRANSPORTATION** Junist 11 20 17 SUBMITTED_ REGION FIVE ENGINEER ENGINEER OF DESIGN AND ENVIRONMEN 1100 DIRECTOR OF PROGRAM DEVELOPMENT **PRINTED BY THE AUTHORITY**

OF THE STATE OF ILLINOIS

AN NEOS-EBIDINTEG.IIknois gav PWILIOTDacume www.www.www.www. SMODELNAMES	SIEDOT OfficestDistrict SIProjects/78591(CADUate)C4Us PLOT SCALE - 100 0000 / m PLOT DATE - 1/2 //2017	CHECKED . DATE	REVISED . REVISED . REVISED .	STATE OF ILLINOIS DEPARTMENT OF TRANSPORTATION	SCALE: SHEET OF SHEETS STA.
PLE NAME *	USER NAME = pilcheoli	DESIGNED -	REVISED .	STATE OF HUNDES	
					Examined By:
				·	Examined By:
					Examined By:
					Examined By:
					Examined By:
					Examined By:
					Prepared By:
					Dropored Du
-					

8 DISTRICT STUDIES & PLANS ENGINEER Narcy DISTRICT LAND ACQUISITION ENGINEER 8 DISTRICT PROGRAM DEVELOPMENT ENGINEER DISTRICT OPERATIONS ENGINEER DISTRICT PROJECT IMPLEMENTATION ENGINEER DISTRICT CONSTRUCTION ENGINEER DISTRICT MATERIALS ENGINEER F.A.P. RTE 322 SECTION COUNTY COUNTY SHEETS NO. PERRY 8 2 78-1 CONTRACT NO. 78591 TO STA. ILLINOIS FED. AID PROJECT

INDEX OF SHEETS

SHEET NO. DESCRIPTION

- COVER SHEET 1
- 2 SIGNATURE SHEET
- INDEX OF SHEETS, STANDARDS, GENERAL NOTES, COMMITMENTS 3
- 4 5 SUMMARY OF QUANTITIES
- 6 TYPICAL
- PLAN VIEW OF CULVERT 073-7010 7
- FINAL SECTION 8

FACTORS USED FOR ESTIMATING PLAN QUANTITIES ARE AS FOLLOWS AND SHALL NOT BE USED FOR THE BASIS OF FINAL QUANTITIES:

ALL AGGREGATE

RIPRAP

EARTHWORK COMPACTION SHALL BE TO THE SATISFACTION OF THE ENGINEER.

AT ALL LOCATIONS WHERE THE PROPOSED HOT MIX ASPHALT OR CONCRETE PAVEMENT JOINS AN EXISTING HOT MIX ASPHALT OR CONCRETE PAVEMENT, A FULL DEPTH SAWED JOINT SHALL BE CONSTRUCTED. THE COST OF THIS JOINT WILL BE INCLUDED IN THE COST OF THE TYPE OF PAVEMENT BEING CONSTRUCTED.

RECLAIMED ASPHALT PAVEMENT (RAP) WILL NOT BE ALLOWED FOR USE AS AGGREGATE IN AGGREGATE SHOULDERS, TYPE B.

THERE ARE NO AVAILABLE WASTE SITES ON THE EXISTING RIGHT OF WAY WITHIN THE PROJECT LIMITS. DISPOSAL WILL BE THE RESPONSIBILITY OF THE CONTRACTOR AND WASTE MUST BE DISPOSED OF IN ACCORDANCE WITH ARTICLE 202.03 OF THE STANDARD SPECIFICATIONS.

REMOVAL OF EXISTING AGGREGATE SHOULDERS SHALL BE INCLUDED IN THE COST OF EARTH EXCAVATION.

A CALCIUM CHLORIDE ACCELERATOR WILL BE ALLOWED FOR CLASS C PATCHES PER ARTICLE 1013.01.

STANDARDS

- 000001-06 STANDARD SYMBOLS, ABBREVIATIONS AND PATTERNS
- 442201-03 CLASS C AND D PATCHES
- CONCRETE END SECTIONS FOR ELLIPTICAL PIPE CULVERTS, 15" THRU 72" EQUIVALENT DIAMETER 542011-02
- 542311-06 TRAVERSABLE PIPE GRATE
- 701001-02 OFF-ROAD OPERATIONS, 2L, 2W, MORE THAN 15' AWAY
- 701006-05 OFF-ROAD OPERATIONS, 2L, 2W, 15' TO 24" FROM PAVEMENT EDGE
- 701201-04 LANE CLOSURE, 2L, 2W, DAY ONLY, FOR SPEEDS * 45 MPH
- 701301-04 LANE CLOSURE, 2L, 2W, SHORT TIME OPERATIONS
- 701311-03 LANE CLOSURE, 2L, 2W, MOVING OPERATIONS DAY ONLY
- 701901-06 TRAFFIC CONTROL DEVICES
- 780001-05 TYPICAL PAVEMENT MARKINGS
- BLR 21-9 TYPICAL APPLICATION OF TRAFFIC CONTROL DEVICES FOR CONSTRUCTION ON RURAL LOCAL HIGHWAYS

PERRY COUNTY SHERIFF STEVE BAREIS 618-357-5212

FILE NAME =	USER NAME = pritchettII	DESIGNED -	REVISED -		INDEX OF SHEETS, STANDARDS,)S	F.A.P. BTE	SECTION	COUNTY TOT.	AL SHEET	
pw:\\IL084EBIDINTEG.illinois.gov:PWIDOT\Documen	s\IDOT Offices\District 9\Projects\78591\CADData\CADs	e @R740A4N -ShtB-Typ_Sch_Ties_GeopakElements.dg	n REVISED -	STATE OF ILLINOIS	GENERAL NOTES. COMMITMENTS			,	322	7B-1	PERRY 8	3		
	PLOT SCALE = 100.0000 ' / in.	CHECKED -	REVISED -	DEPARTMENT OF TRANSPORTATION		GEI	NERAL N	UTES, CO	UNINITIVIE	115			CONTRACT NO.	78591
Default	PLOT DATE = 8/24/2017	DATE -	REVISED -		SCALE:	SCALE: OF SHEETS STA. TO STA.		TO STA.		ILLINOIS FED.	AID PROJECT			

GENERAL NOTES

QUANTITIES SHOWN IN THE PLANS FOR PATCHING ARE ESTIMATES. THE ACTUAL AMOUNT OF PATCHING REQUIRED WILL BE DETERMINED BY THE ENGINEER.

2.05 TONS/CU. YD.

1.50 TONS/CU. YD.

COMMITMENTS

THE FOLLOWING SHALL BE CONTACTED 3 WEEKS PRIOR TO ANY WORK INVOLVING TRAFFIC CONTROL AND PROTECTION THAT AFFECTS THE PUBLIC AND PRIOR TO THE 21 DAY NOTIFICATION SIGNING:

	SUMMARY OF QUANTITIES	COUNTY:	PERRY
	SUMMARI UF QUANTITIES	ROUTE:	FAP 322
		FUNDING:	80% FEDERAL, 20% S
		LOCATION:	RURAL
CODE	ITEM DESCRIPTION	UNIT	ROADWAY
NUMBER		UNIT	0004
20200100	EARTH EXCAVATION	CU YD	2
20400800	FURNISHED EXCAVATION	CU YĐ	5
20700220	POROUS GRANULAR EMBANKMENT	CU YD	3
25000200	SEEDING, CLASS 2	ACRE	0.
25000400	NITROGEN FERTILIZER NUTRIENT	POUND	
25000500	PHOSPHORUS FERTILIZER NUTRIENT	POUND	
25000600	POTASSIUM FERTILIZER NUTRIENT	POUND	
25000700	AGRICULTURAL GROUND LIMESTONE	TON	0.
25100630	EROSION CONTROL BLANKET	SO YD	48
28100105	STONE RIPRAP, CLASS A3	SO YD	1
44201347	CLASS C PATCHES, TYPE IV, 9 INCH	SQ YD	5
48101600	AGGREGATE SHOULDERS, TYPE B 8"	SQ YD	4

FILE NAME =	USER NAME = pritchettil	DESIGNED -	REVISED -							F.A.P. RTE	SECTION	COUNTY	TOTAL SHEETS	HEET
pw:\/(L084EBIDINTEG.illingis.gov:PW1DOT\Dacunx	s\[DOT Offices\District 9\Projects\78591\CADData\CADs	e @RAMAN -ShtB-Typ_Son_Tes_GeopakElements.dg	REVISED -	STATE OF ILLINOIS						322	7B-1	PERRY	8	4
1	PLOT SCALE = 100.0000 ' / in.	CHECKED -	REVISED -	DEPARTMENT OF TRANSPORTATION								CONTRACT	F NO. 78	91ز
Default	PLOT DATE = 8/24/2017	DATE -	REVISED -		SCALE:						ILUNOIS FED.	AID PROJECT		

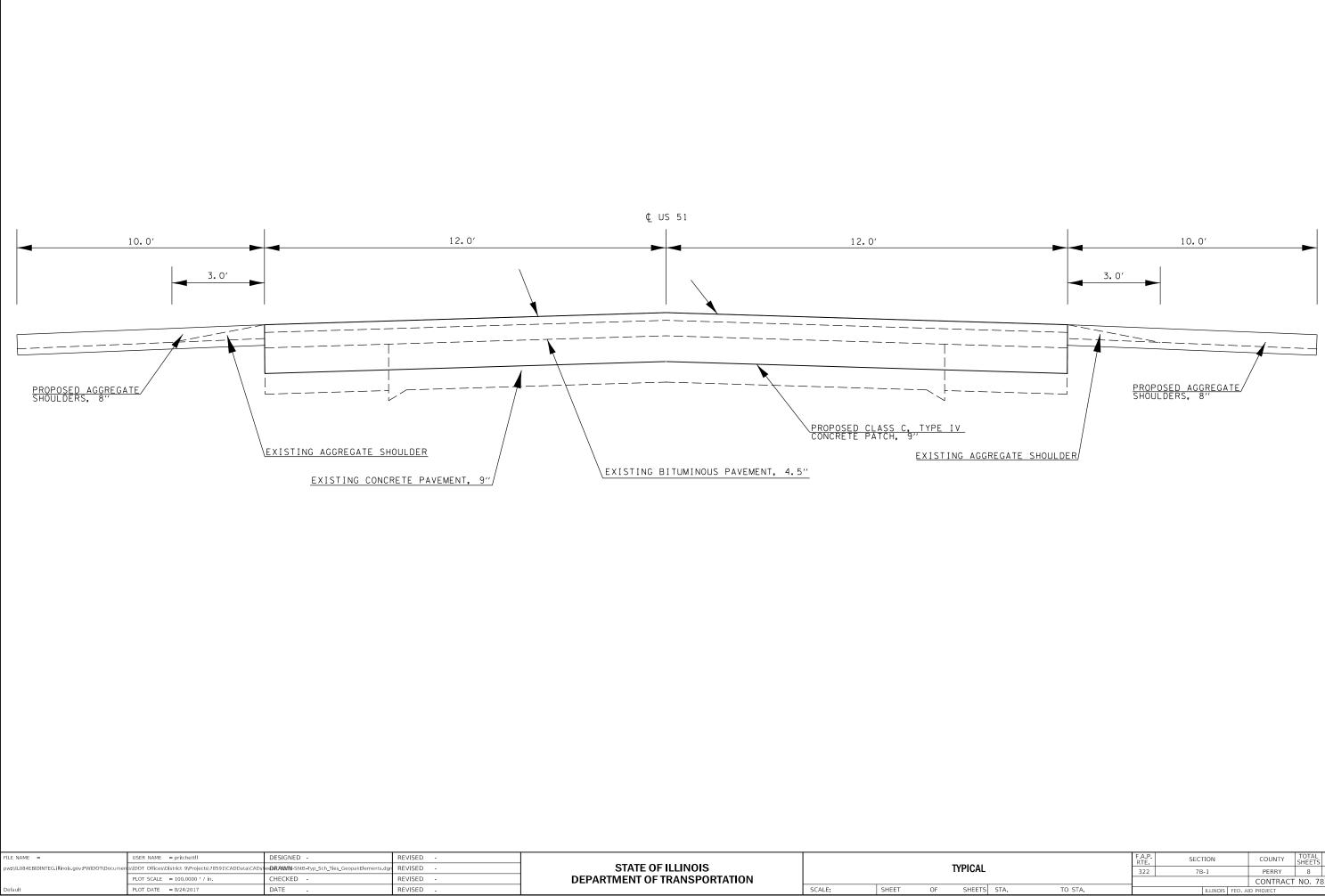
1Y:	PERRY
JTE:	FAP 322
I NG:	80% FEDERAL, 20% STATE
I ON:	RURAL
	ROADWAY
	00 0 억
	1
	88
	52
	4
	1
	1
	1
	63
	34
	• • • • • • • • • • • • • • • • • • • •

Y:	PERRY
E:	FAP 322
G:	80% FEDERAL, 20% STATE
N:	RURAL
	ROADWAY
	0004
	1
	88
	52
	4
	1
	1
	1
	63
	34

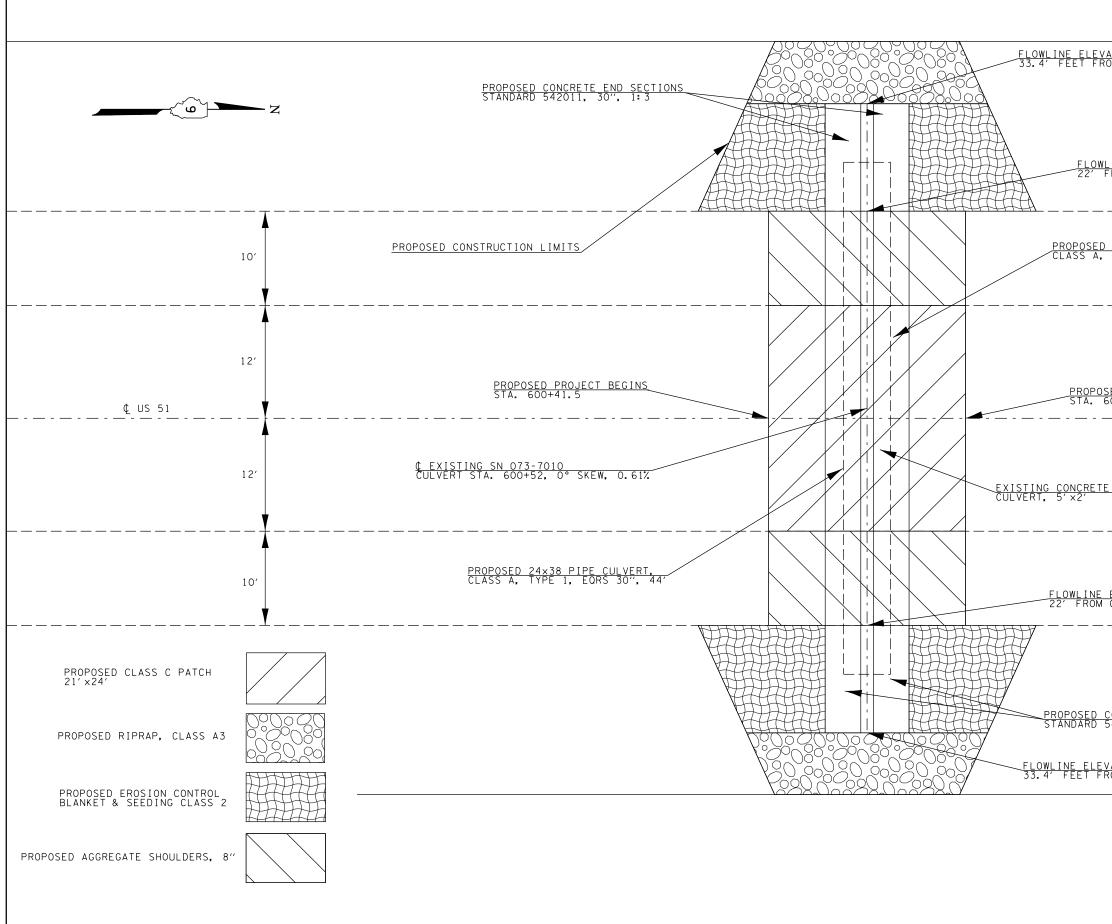
	$\mathbf{X} = \mathbf{X} = $	COUNTY:	PERRY
	SUMMARY OF QUANTITIES - CONT	ROUTE:	FAP 322
		FUND ING:	80% FEDERAL, 20% STAT
		LOCATION:	RURAL
CODE	ITEM DESCRIPTION	UNIT	ROADWAY
NUMBER			0004
50100300	REMOVAL OF EXISTING STRUCTURES NO. 1	EACH	1
542A5485	PIPE CULVERTS, CLASS A, TYPE 1 EQUIVALENT ROUND-SIZE 30"	FOOT	88
54260311	TRAVERSABLE PIPE GRATE	FCOT	52
54263330	CONCRETE END SECTION. STANDARD 542011, 30", 1:3	EACH	4
67100100	MOBILIZATION	LSUM	1
70100450	TRAFFIC CONTROL AND PROTECTION, STANDARD 701201	LSUM	1
70101830	TRAFFIC CONTROL AND PROTECTION, STANDARD BLR 21	LSUM	1
78001110	PAINT PAVEMENT MARKING - LINE 4"	FOOT	63
X7015005	CHANGEABLE MESSAGE SIGN	CAL DA	34

* SPECIALTY ITEM

FILE	NAME =	USER NAME = pritchettil	DESIGNED -	REVISED -								F.A.P.	SECTION	COUNTY	TOTAL SHEET
pw:	\\1L084EBID[NTEG.Illinois.gov:PWIDONDocumen	s\iDOT Offices\District 9\Projects\78591\CA@Data\CADst	e@R70001-ShtB-Typ_Sch_Ties_GeopaxElements.dgr	REVISED -	STATE OF ILLINOIS	SUMMARY OF QUANTITIES				322	7B-1	PERRY	8 5		
		PLOT SCALE = 100,0000 ' / in.	CHECKED -	REVISED -	DEPARTMENT OF TRANSPORTATION								CONTRACT	NO. 78591	
Defa	ault	PLOT DATE = 8/24/2017	DATE -	REVISED -		SCALE:	SHEET	OF	SHEETS	STA.	TO STA.		ILLINOIS FED. /	ID PROJECT	



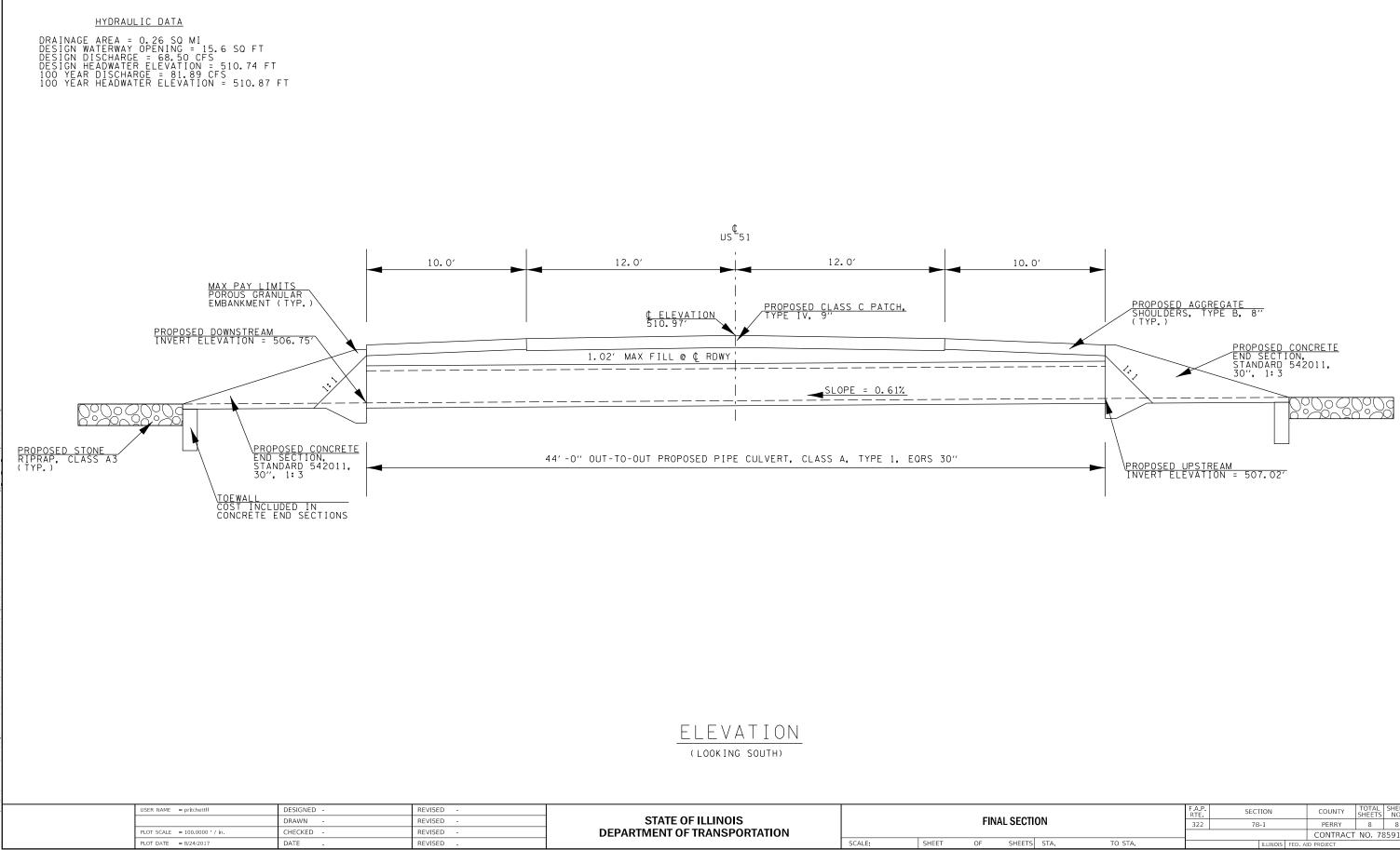
			F.A.P. RTE	SEC	FION		COUNTY	TOTAL SHEETS	SHEET NO.
L		322	76	7B-1			8	6	
			_				CONTRACT	NO. 78	3591
ΤS	STA.	TO STA.			ILLINOIS	FED. AI	ID PROJECT		



FILE NAME =	USER NAME = pritchettll	DESIGNED -	REVISED -					
pw:\\IL084EBIDINTEG.illinois.gov:PWIDOT\Documen	s\IDOT Offices\District 9\Projects\78591\CADData\CADsl	ee DRAMAN -ShtB-Typ_Sch_Ties_GeopakElements.dgr	REVISED -	STATE OF ILLINOIS		PLAN \	IEW OF (CULVER
	PLOT SCALE = 100.0000 / in.	CHECKED -	REVISED -	DEPARTMENT OF TRANSPORTATION				
Default	PLOT DATE = 8/24/2017	DATE -	REVISED -		SCALE:	SHEET	OF	SHEETS

		R.O.W.		
ATION AT END SECTION, DM CENTERLINE, 507.27'				
<u>INE ELEVATION AT END OF P</u> ROM CENTERLINE, 507.20'	PIPE			
RUM CENTERLINE, 507.20				
<u>24x38 PIPE CULVERT.</u> TYPE 1, EQRS 30″, 44′			40'	
			·	
<u>ED PROJECT ENDS</u> 00+62.5			V	
				- —
BOX				
			40′	
<u>ELEVATION AT END OF PIPE</u> CENTERLINE, 506.93'				
CONCRETE END SECTIONS, 542011, 30", 1:3				
<u>ATION AT END SECTION.</u> COM CENTERLINE, 506.867	P	D. W.	V	
	IV. (J. W.		
ERT 073-7010	F.A.P. RTE. 322	SECTION 7B-1	COUNTY TOTAL SHEETS PERRY 8	SHEET NO. 7
S STA. TO STA.		ILLINOIS FED	CONTRACT NO. 78 AID PROJECT	591

FINAL SECTION



אחודי				SECT	ION		COUNTY	TOTAL SHEETS	SHEET NO.
CTION			322	7B	-1		PERRY	8	8
							CONTRACT	NO. 78	3591
TS	STA.	TO STA.			ILLINOIS	FED. AI	D PROJECT		