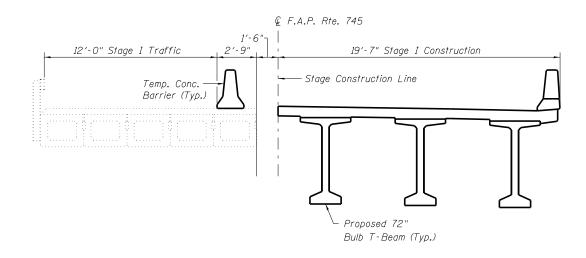
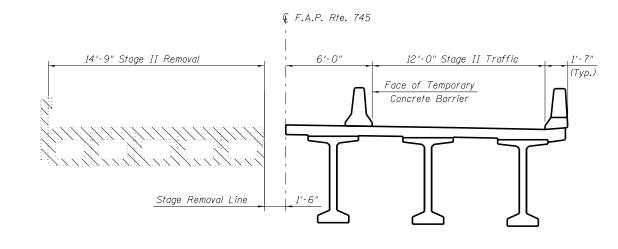


## STAGE I REMOVAL

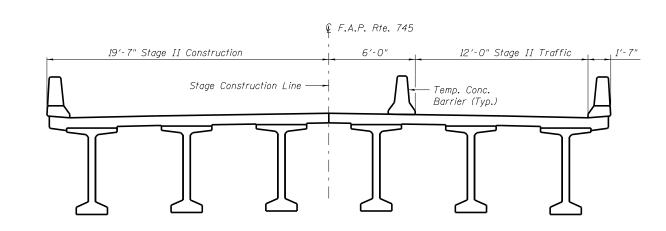
(Looking East)





## STAGE II REMOVAL

(Looking East)



## STAGE II CONSTRUCTION

(Looking East)

## STAGE I CONSTRUCTION

(Looking East)


Note:

See sheet 4 of 20 for Temporary Concrete Barrier Details.

Hatched area indicates removal of existing structures.

For quantity of Temporary Concrete Barrier, see roadway plans.

Removal of Existing railing and wearing surface is included in the cost of Removal of Existing Structures.



FILE NAME = IL104 Over Liehr Creek.dgn	USER NAME =	DESIGNED - CMW	REVISED -
		CHECKED - SAL	REVISED -
	PLOT SCALE =	DRAWN - TJW	REVISED -
	PLOT DATE =	CHECKED - SAL	REVISED -

STATE OF ILLINOIS
DEPARTMENT OF TRANSPORTATION

F.A.P.–745	STAGE CONSTRUCTION DETAILS (IL 104) OVERL LIEHR CREEK – S.N. 075–512
	SHEET NO. 3 OF 22 SHEETS

F.A.P. RTE.	SECTION					COUNTY	TOTAL SHEETS	SHEET NO.
745	5 108B-2					PIKE	64	27
						CONTRAC	T NO.	72981
FED. RD	. DIST.	NO.	6	ILLINOIS	FED. A	ID PROJECT		