

ČURB;

© 12.11' CUT "X" @ FACE OF CURB;

DESCRIPTION

SET "X" @ C OF EAST PIER @ C OF VAN BUREN ST.

SET "X" ON WESTERLY JAYWALL OF I-90 \odot \updownarrow OF VAN BUREN ST.

BENCHMARKS

MONUMENT | ELEVATION

BM 1140

BM 1141

BM 1142

BM 1143

BM 1144

BM 1145

BM 1146

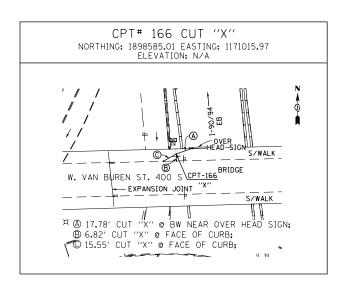
BM 1147

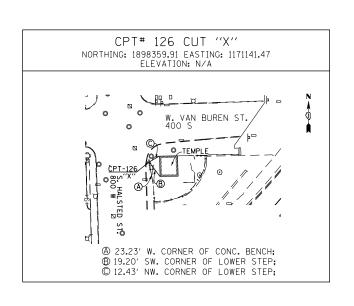
BM 1345

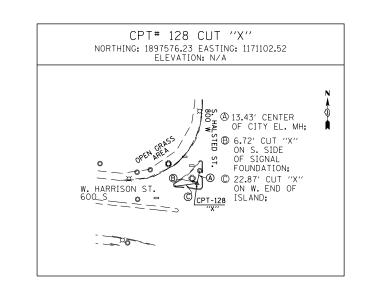
582.6782

579.3332

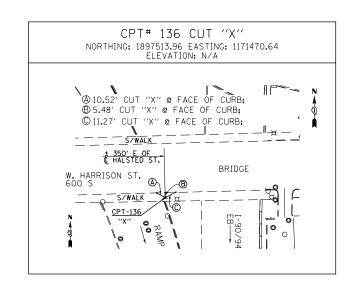
575.1320







SCALE: NONE



POLE *40

•	Trai	Systems

	D160X62-sht-ATB-05.dgn	DESIGNED - JLV	REVISED -
	USER NAME = BAWitort	DRAWN - BAW	REVISED -
	PLOT SCALE = 100.0000 ' / in.	CHECKED - JMG	REVISED -
	PLOT DATE = 8/19/2014	DATE - 8/20/2014	REVISED -
_			

STATE OF ILLINOIS **DEPARTMENT OF TRANSPORTATION**

		F.A.I RTE.	SECTION	COUNTY	TOTAL SHEETS	SHEET NO.				
ALIGNMENT, TIES AND BENCHMARKS			90/94/290	2013-074I	COOK	58	14			
							CONTRACT	T NO. 6	0X62	
	SHEET 5	OF 9	SHEETS	STA.	TO STA.		TILL INDIS FED. /	IN PROJECT		