11-21-14 LETTING ITEM 012

FOR INDEX OF SHEETS, SEE SHEET NO. 2

THE IMPROVEMENT IS LOCATED IN THE

VILLAGE OF LIBERTYVILLE

 $\circ$ 

 $\bigcirc$ 

0

0

STATE OF ILLINOIS

**DEPARTMENT OF TRANSPORTATION** 

**DIVISION OF HIGHWAYS** 

PROPOSED HIGHWAY PLANS

> F.A.P. ROUTE 371: PETERSON RD AT METRA RR SECTION: 98SB-BR BRIDGE REPAIRS LAKE COUNTY

> > C-91-385-14

LIBERTYVILLE TOWNSHIP

LOCATION OF IMPROVEMENT SN 049-0127

24

TILL SIZE PLANS HAVE BEEN PREPABED USING STANDARD PLANS WILL NOT CONFORM TO STANDARD SCALES. REDUCED SIZED PLANS WILL NOT CONFORM TO STANDARD SCALES. IN MAKING MEASUREMENTS ON REDUCED PLANS. THE ABOVE SCALES MAY BE USED.

JULIE.

JULIE.

JULIE.

JULIE.


JULIE.

JULIEL

SPEED LIMIT = 50 MPH 2007 ADT = 7,500

D-91-385-14





PRINTED BY THE AUTHORITY OF THE STATE OF ILLINOIS

PROJECT ENGINEER: J. ALAIN MIDY (847) 221–3056
PROJECT MANAGER: ISSAM RAYYAN (847) 705–4178

CONTRACT NO. 60Y46

1-800-892-0123 OR 811

#### INDEX OF SHEETS

SHEET NO. DESCRIPTION

# 1 TITLE SHEET 2 INDEX OF SHEETS, STATE STANDARDS, AND CENERAL NOTES 3 SUMMARY OF QUANTITIES 4 - 6 BRIDGE REPAIRS

AND PARTIAL RAMP CLOSURES (TC-17)

TRAFFIC CONTROL DETAILS FOR FREEWAY SHOULDER CLOSURES

#### LIST OF STATE STANDARDS

STANDARD NO.	OESCRIPTION
701006-05	OFF-RO OPERATIONS, 2L. 2W, 15' TO 24" FROM PAVEMENT EDGE
701101-04	OFF-RD OPERATIONS, MULTILANE, 15' TO 24" FROM PAVEMENT EDGE
701901-03	TRAFFIC CONTROL DEVICES

#### GENERAL NOTES

BEFORE STARTING ANY EXCAVATION, THE CONTRACTOR SHALL CALL "J.U.L.I.E." AT 1-800-892-0123 OR 811 FOR FIELD LOCATIONS OF BURIED ELECTRIC, TELEPHONE AND GAS FACILITIES, 48 HOURS NOTIFICATION IS REQUIRED.

THE CONTRACTOR SHALL COORDINATE CONSTRUCTION ACTIVITIES WITH UTILITY COMPANIES AND THE VILLAGE OF LIBERTYVILLE

PLAN DIMENSIONS AND DETAILS RELATIVE TO EXISTING PLANS ARE SUBJECT TO NOMINAL CONSTRUCTION VARIATIONS. THE CONTRACTOR SHALL FIELD VERIFY EXISTING DIMENSIONS AND DETAILS AFFECTING NEW CONSTRUCTION AND MAKE NECESSARY APPROVED ADJUSTMENTS PRIOR TO CONSTRUCTION OR ORDERING OF MATERIALS. SUCH VARIATIONS SHALL NOT BE CAUSE FOR ADDITIONAL COMPENSATION FOR A CHANGE IN SCOPE OF THE WORK, HOWEVER, THE CONTRACTOR WILL BE PAID FOR THE QUANTITY ACTUALLY FURNISHED BASED AT THE UNIT PRICE BID FOR THE WORK.

THE RESIDENT ENGINEER SHALL CONTACT THE DISTRICT ONE TRAFFIC CONTROL SUPERVISOR AT (847) 705-4470. A MINIMUM OF 72 HOURS PRIOR TO THE INSTALLATION OF ANY TEMPORARY TRAFFIC CONTROL DEVICES

DO NOT SCALE PLANS FOR CONSTRUCTION DIMENSIONS

TREE CLEARING FOR ACCESS SHALL BE DONE ACCORDING TO ARTICLE 201.10

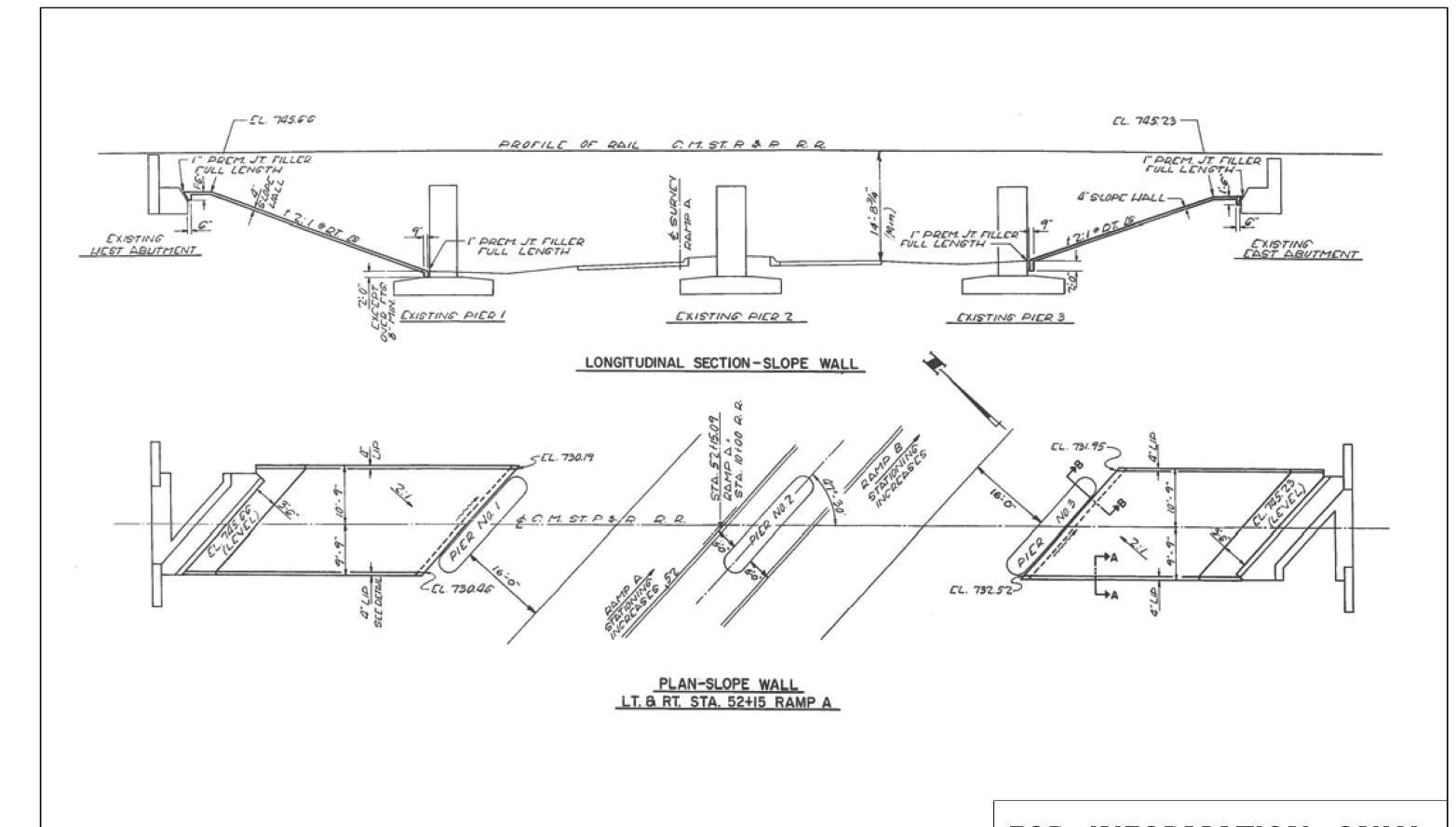
	FILE NAME :	USER NAME = autornanp	DESIGNED	-	REVISED -
	01\pv_4ork\p41dat\osbornenp\dQ402974\D1	38514-sht-plan,dgn	ORAWN	•	REVISEO -
		PLOT SCALE < 100,0000 1/ 10	CHECKED	-	REVISEO -
	Dafault	PLOT DATE . 8/22/2014	DATE	-	REVISEO -
1					• • • • • • • • • • • • • • • • • • • •

STATI	E OF	ILLINOIS
DEPARTMENT	0F	TRANSPORTATION

	INDEX OF	SHEETS,	STATE	STANDARDS, AN	ID GENERAL NOTES
i	SCALES	SHEET	OF	SHEETS STA.	TO STA.

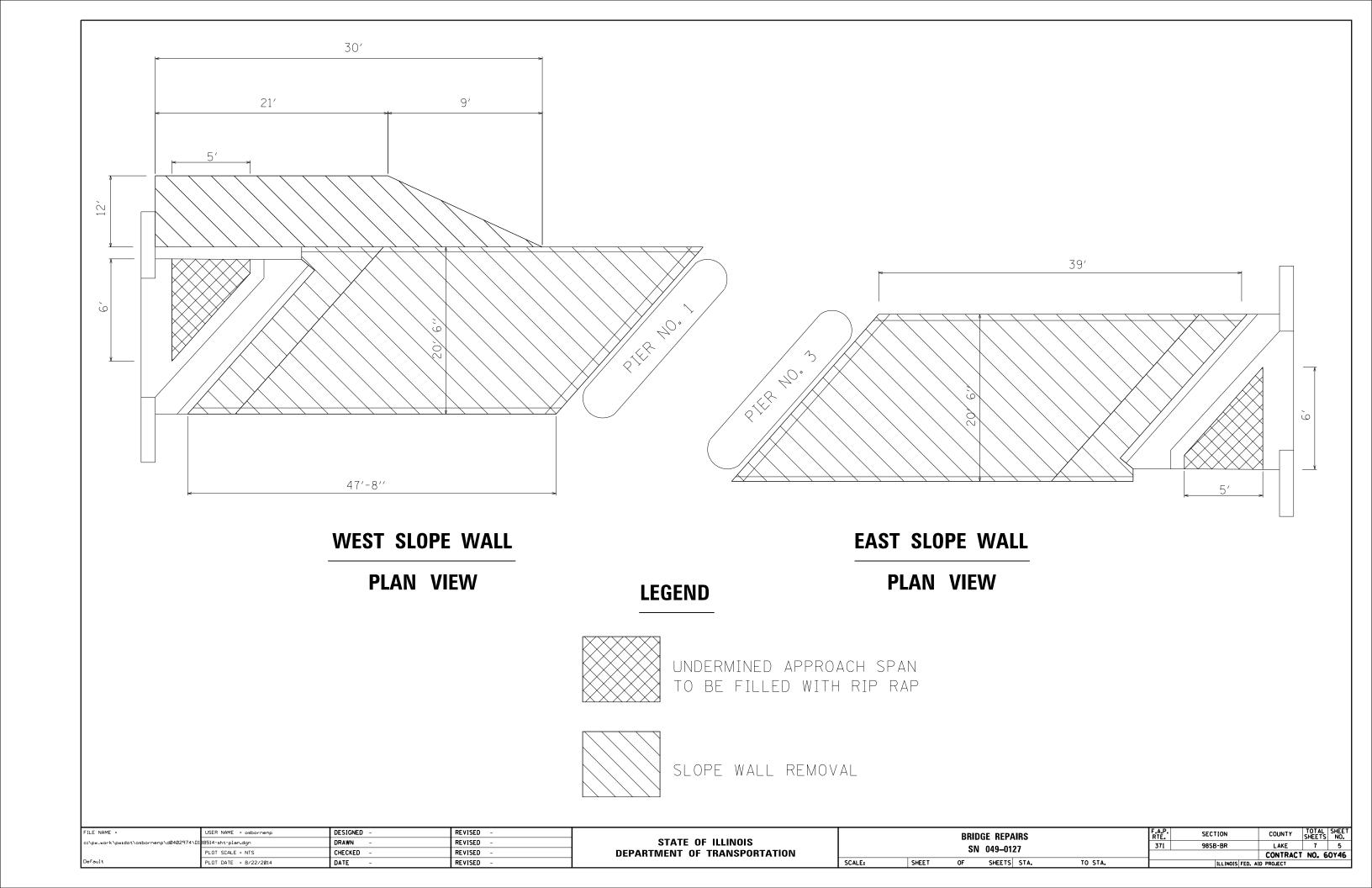
RTE.	SECTION 98SB-BR	COUNTY	SHEETS 7	NO.
	7972 011	CONTRAC	T NO. 6	0Y46

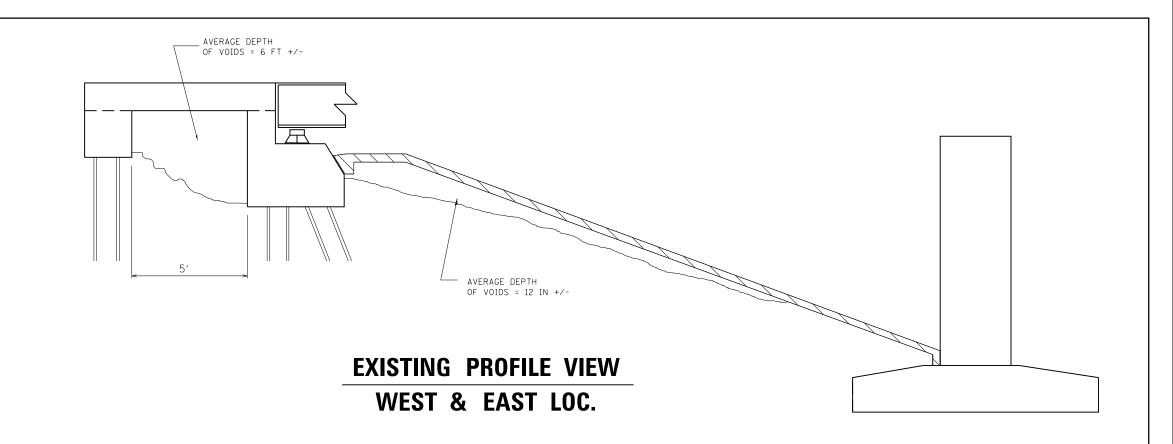
URBAN CONSTRUCTION TYPE CODE CONSTRUCTION TYPE CODE 100%. STATE SUMMARY OF QUANTITIES SUMMARY OF QUANTITIES TOTAL TOTAL QUANTITIES OUANTITIES CODE NO ITEM UNIT CODE NO ITEM UNIT 0014 STONE RIPRAP, CLASS A5 SO YO 236 236 28100109 SO YD 236 236 28200200 FILTER FABRIC 79 79 30300001 AGGREGATE SUBGRADE IMPROVEMENT CU YD 50104650 SLOPE WALL REMOVAL SO YD 232 232 ¥ 63301510 REMOVE AND REERECT STEEL PLATE BEAM GUARDRAIL, TYPE A FOOT 25 25 67000400 ENGINEER'S FIELD OFFICE. TYPE A CAL MO 67100100 MOBILIZATION L SLM 51.4 20030850 TEMPORARY INFORMATION SIGNING 51.4 SO FT 20048665 RAILROAD PROTECTIVE LIABILITY INSURANCE L SUM \* Specialty Hem REVISED -DESIGNED -STATE OF ILLINOIS DRAWN ~ REVISED SUMMARY OF QUANTITIES CHECKED -REVISED -DEPARTMENT OF TRANSPORTATION PLOT SCALE . 100,0000 1/ /n. SCALE SHEET NO. OF SHEETS STA. TO STA DATE REVISEO PLDT DATE . 8/22/2014



## FOR INFORMATION ONLY

FILE NAME =	USER NAME = osbornenp	DESIGNED -	REVISED -		BRIDGE REPAIRS		F.A.P.	SECTION	COUNTY	SHEET NO.			
c:\pe_work\peidot\osborne	\d0402974\D186514-sht-plan.dgn	DRAWN -	REVISED -	STATE OF ILLINOIS					371	98SB-BR	LÅKE	7 4	
	PLOT SCALE = 100.0000 ' / in.	CHECKED -	REVISED -	DEPARTMENT OF TRANSPORTATION	SN 049-0127					<u> </u>		CONTRACT	T NO. 60Y46
Default	PLOT DATE = 8/22/2014	DATE -	REVISED -		SCALE: SHEET OF SHEETS STA. TO STA.			ILLINOIS FED.		1,02 001 10			





### **LEGEND**



SLOPE WALL REMOVAL



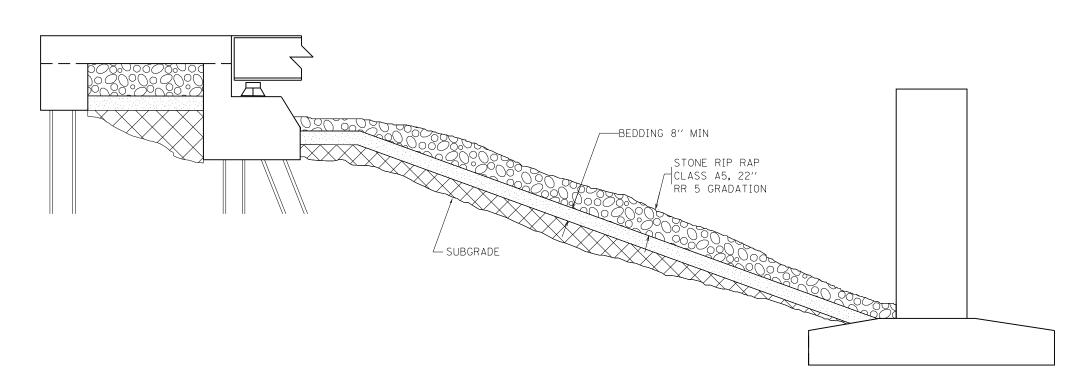
AGGREGATE SUBGRADE IMPROVEMENT



BEDDING



RIPRAP



# PROPOSED PROFILE VIEW WEST & EAST LOC.

FILE NAME =	USER NAME = osbornenp	DESIGNED -	REVISED -		BRIDGE REPAIRS				F.A.P.	SECTION	COUNTY	CHEETS	SHEET		
c:\pw_work\pwidot\osbornenp\d0402974\D:	38514-sht-plan.dgn	DRAWN -	REVISED -	STATE OF ILLINOIS							371	98SB-BR	LAKE	7	6
	PLOT SCALE = 100.0000 '/ in.	CHECKED -	REVISED -	DEPARTMENT OF TRANSPORTATION			21/	049-0127	1				CONTRACT	NO. 6	0Y46
Default	PLOT DATE = 8/22/2014	DATE -	REVISED -		SCALE: SHEET OF SHEETS STA. TO STA.			TO STA.		ILLINOIS FED. AI					

