11-21-14 LETTING ITEM 019

FOR INDEX OF SHEETS, SEE SHEET NO. 2

IMPROVEMENTS ARE LOCATED IN THE VILLAGES OF ROLLING MEADOWS AND **GLENVIEW**

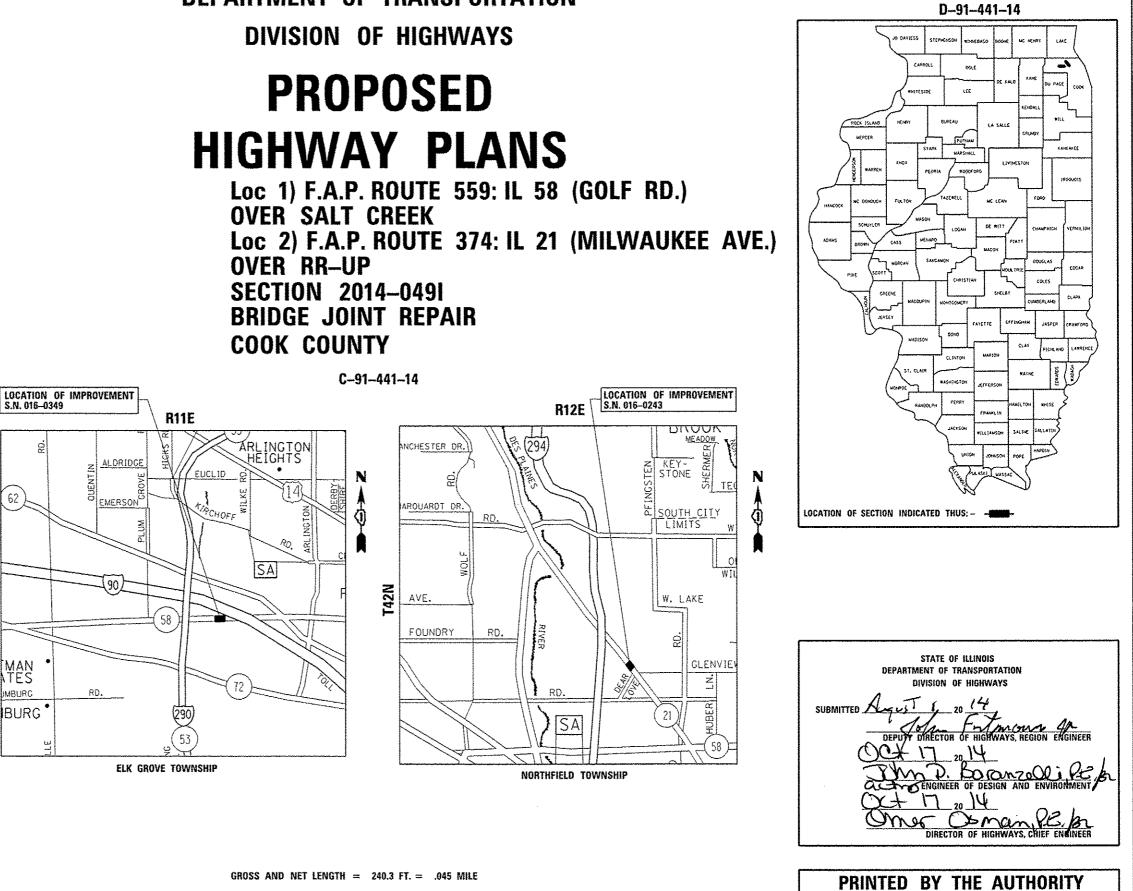
TRAFFIC DATA


 $\frac{\text{IL} \ 21}{2013} \text{ ADT} = 31,700$ SPEED LIMIT = 45 MPH

IL 58 $\overline{2013}$ ADT = 33,100 SPEED LIMIT = 45 MPH



DEPARTMENT OF TRANSPORTATION





62

MAN

MBURG

BURG

T41N

ENGINEERING SCALES. REDUCED SIZED PLANS WILL NOT CONFORM TO STANDARD SCALES. IN MAKING MEASUREMENTS ON REDUCED PLANS, THE ABOVE SCALES MAY BE USED.

J.U.L.I.E. JOINT UTILITY LOCATION INFORMATION FOR EXCAVATION 1-800-892-0123 OR 811

PROJECT ENGINEER: J. ALAIN MIDY (847) 221-3056 PROJECT MANAGER: ISSAM RYYAN


CONTRACT NO. 60Y63

0

Ο

0

0



OF THE STATE OF ILLINOIS

SHEET NO.	DESCRIPTION
1	TITLE SHEET
2	INDEX OF SHEETS, STATE STANDARDS, AND CENERAL NO
3	SUMMARY OF QUANTITIES
4~5	LOCATION 1: SN 016-0349 (IL 58 OVER SALT CREEK)
6-7	LOCATION 2: SN 016-0243 (IL 21 OVER UP RR)
8	TRAFFIC CONTROL AND PROTECTION FOR SIDEROADS, IN AND DRIVEWAYS (TC-10)

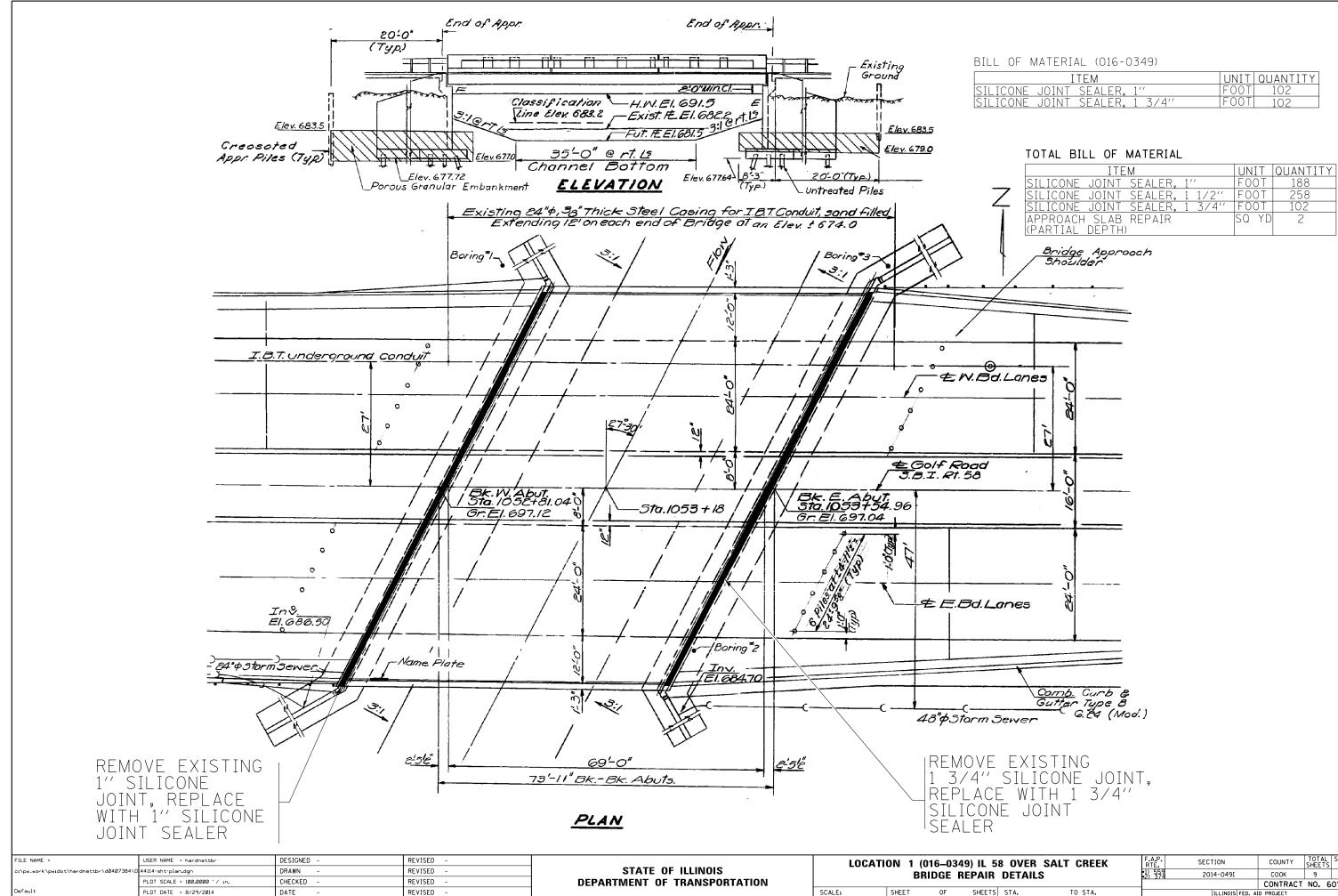
SHEET NO. E 1 2 3 4-5 6-7 8	EX OF SHEETS DESCRIPTION TITLE SHEET INDEX OF SHEETS. STATE STANDARDS, AND GENERAL NOTES SUMMARY OF QUANTITIES LOCATION 1: SN DIG-0349 (IL 58 OVER SALT CREEK) LOCATION 2: SN DIG-0243 (IL 21 OVER UP RR) TRAFFIC CONTROL AND PROTECTION FOR SIDEROADS, INTERSECTIONS, AND DRIVEWAYS (TC-10) ARTERIAL ROAD INFROMATION SIGN (TC-22)	GENERAL NOTES BEFORE STARTING ANY EXCAVATION, THE CONTRACTOR SHALL CALL "J.U.I.E." AT (800) 892-0123 OR 811 FOR FIELD LOCATIONS OF BURIED ELECTRIC, TELEPHONE AND GAS UTILITIES. 48 HOUR NOTIFICATION IS REQUIRED. THE CONTRACTOR SHALL COORDINATE CONSTRUCTION ACTIVITIES WITH UTILITY COMPANIES, AND THE VILLAGES OF ROLLING MEADOWS AND GLENVIEW. THE CONTRACTOR WILL NOT BE ALLOWED TO SET UP A YARD OR FIELD OFFICE ON STATE PROPERTY WITHOUT WRITTEN PERMISSION FROM THE DEPARTMENT. IT SHALL BE THE CONTRACTOR'S RESPONSIBILITY TO VERIFY ALL DIMENSIONS AND CONDITIONS EXISTING IN THE FIELD PRIOR TO CONSTRUCTION AND ORDERING OF MATERIALS. THE CONTRACTOR SHALL CONTACT THE DISTRICT ONE TRAFFIC CONTROL SUPERVISOR AT 1847/105-705-4470 A MINIMUM OF 72 HOURS IN ADVANCE	
SHEET NO. E 1 2 3 4-5 6-7 8	DESCRIPTION TITLE SHEET INDEX OF SHEETS, STATE STANDARDS, AND GENERAL NOTES SUMMARY OF QUANTITIES LOCATION 1: SN DIG-0349 (IL 58 OVER SALT CREEK) LOCATION 2: SN DIG-0243 (IL 21 OVER UP RR) TRAFFIC CONTROL AND PROTECTION FOR SIDEROADS, INTERSECTIONS, AND DRIVEWAYS (TC-10)	 "J.U.LI.E." AT (800) 892-0123 OR 811 FOR FIELD LOCATIONS OF BURIED ELECTRIC, TELEPHONE AND CAS UTILITIES. 48 HOUR NOTIFICATION IS REQUIRED. THE CONTRACTOR SHALL COORDINATE CONSTRUCTION ACTIVITIES WITH UTILITY COMPANIES, AND THE VILLAGES OF ROLLING MEADOWS AND GLENVIEW. THE CONTRACTOR WILL NOT BE ALLOWED TO SET UP A YARD OR FIELD OFFICE ON STATE PROPERTY WITHOUT WRITTEN PERMISSION FROM THE DEPARTMENT. IT SHALL BE THE CONTRACTOR'S RESPONSIBILITY TO VERIFY ALL DIMENSIONS AND CONDITIONS EXISTING IN THE FIELD PRIOR TO CONSTRUCTION AND ORDERING OF MATERIALS. THE CONTRACTOR SHALL CONTACT THE DISTRICT ONE TRAFFIC CONTROL SUPERVISOR AT (847)705-705-4470 A MINIMUM OF 72 HOURS IN ADVANCE 	
3 4~5 6~7 8	SUMMARY OF QUANTITIES LOCATION 1: SN 016-0349 (IL 58 OVER SALT CREEK) LOCATION 2: SN 016-0243 (IL 21 OVER UP RR) TRAFFIC CONTROL AND PROTECTION FOR SIDEROADS, INTERSECTIONS, AND DRIVEWAYS (TC-10)	UTILITY COMPANIES, AND THE VILLAGES OF ROLLING MEADOWS AND GLENVIEW. THE CONTRACTOR WILL NOT BE ALLOWED TO SET UP A YARD OR FIELD OFFICE ON STATE PROPERTY WITHOUT WRITTEN PERMISSION FROM THE DEPARTMENT. IT SHALL BE THE CONTRACTOR'S RESPONSIBILITY TO VERIFY ALL DIMENSIONS AND CONDITIONS EXISTING IN THE FIELD PRIOR TO CONSTRUCTION AND ORDERING OF MATERIALS. THE CONTRACTOR SHALL CONTACT THE DISTRICT ONE TRAFFIC CONTROL SUPERVISOR AT (847)T05-705-4470 A MINIMUM OF 72 HOURS IN ADVANCE	
6~7 8	LOCATION 2: SN 016-0243 (IL 21 OVER UP RR) TRAFFIC CONTROL AND PROTECTION FOR SIDEROADS, INTERSECTIONS, AND DRIVEWAYS (TC-10)	OFFICE ON STATE PROPERTY WITHOUT WRITTEN PERMISSION FROM THE DEPARTMENT. IT SHALL BE THE CONTRACTOR'S RESPONSIBILITY TO VERIFY ALL DIMENSIONS AND CONDITIONS EXISTING IN THE FIELD PRIOR TO CONSTRUCTION AND ORDERING OF MATERIALS. THE CONTRACTOR SHALL CONTACT THE DISTRICT ONE TRAFFIC CONTROL SUPERVISOR AT (847)705-705-4470 A MINIMUM OF 72 HOURS IN ADVANCE	
	AND DRIVEWAYS (TC-10)	DIMENSIONS AND CONDITIONS EXISTING IN THE FIELD PRIOR TO CONSTRUCTION AND ORDERING OF MATERIALS. THE CONTRACTOR SHALL CONTACT THE DISTRICT ONE TRAFFIC CONTROL SUPERVISOR AT (847)705-705-4470 A MINIMUM OF 72 HOURS IN ADVANCE	
		SUPERVISOR AT (847)705-705-4470 A MINIMUM OF 72 HOURS IN ADVANCE	
		OF BEGINNING WORK.	
		THESE PLANS HAVE BEEN PREPARED FROM NOTES RECEIVED FROM THE BUREAU OF MAINTENANCE BRIDGE INSPECTORS.	
STATE	STANDARDS	THE CONTRACTOR SHALL BE REQUIRED TO PROVIDE ACCESS TO ABUTTING PROPERTY AT ALL TIMES DURING THE CONSTRUCTION OF THIS PROJECT.	
STANDARE 701601-09 701701-09 701801-05	URBAN LANE CLOSURE, MULTILANE, IW OR 2W WITH NONTRAVERSABLE MEDIAN URBAN LANE CLOSURE, MULTILANE INTERSECTION	THE CONTRACTOR SHALL TAKE NECESSARY PRECAUTIONS TO INSURE THAT NO DEBRIS WILL ENDANGER OR INTERFERE WITH TRAFFIC ON THE THE RAILROAD BENEATH THE BRIDGE ACCORDING TO ARTICLE 107.12 OF THE STANDARD SPECIFICATIONS. THIS WORK WILL NOT BE PAID FOR SEPARATELY, BUT SHALL BE INCLUDED IN THE CONTRACT UNIT PRICE FOR THE APPROPRIATE PAY ITEM INVOLVED AND NO ADDITIONAL COMPENSATION WILL BE ALLOWED.	
701901-03	TRAFFIC CONTROL DEVICES	THE DEPARTMENT HAS DETERMINED THAT IN STREAM WORK IS NOT REQUIRED FOR THE WORK SPECIFIED IN THIS CONTRACT. THE DEPARTMENT HAS NOT OBTAINED A 404 PERMIT. IF THE CONTRACTOR CHOOSES TO USE ACTIVITIES REQUIRING AN USACE 404 PERMIT IT IS THE CONTRACTOR'S RESPONSIBILITY TO SECURE THE PROPER USACE PERMITS.	
	د		
•ard~#ttbr\d0407384\D	USER NAME = handmatter DESIGNED - REVISED - 14114-shtsplan.dgn DRAWN - REVISED -	STATE OF ILLINOIS GENERAL NOTES	TOTAL S SHEETS 9

STANDARD NO	DESCRIPTION

701601-09	URBAN LANE CLOSURE, MULTILANE, 1W OR WITH NONTRAVERSABLE MEDIAN	2₩
701701-09	URBAN LANE CLOSURE, MULTILANE INTERS	ECTION

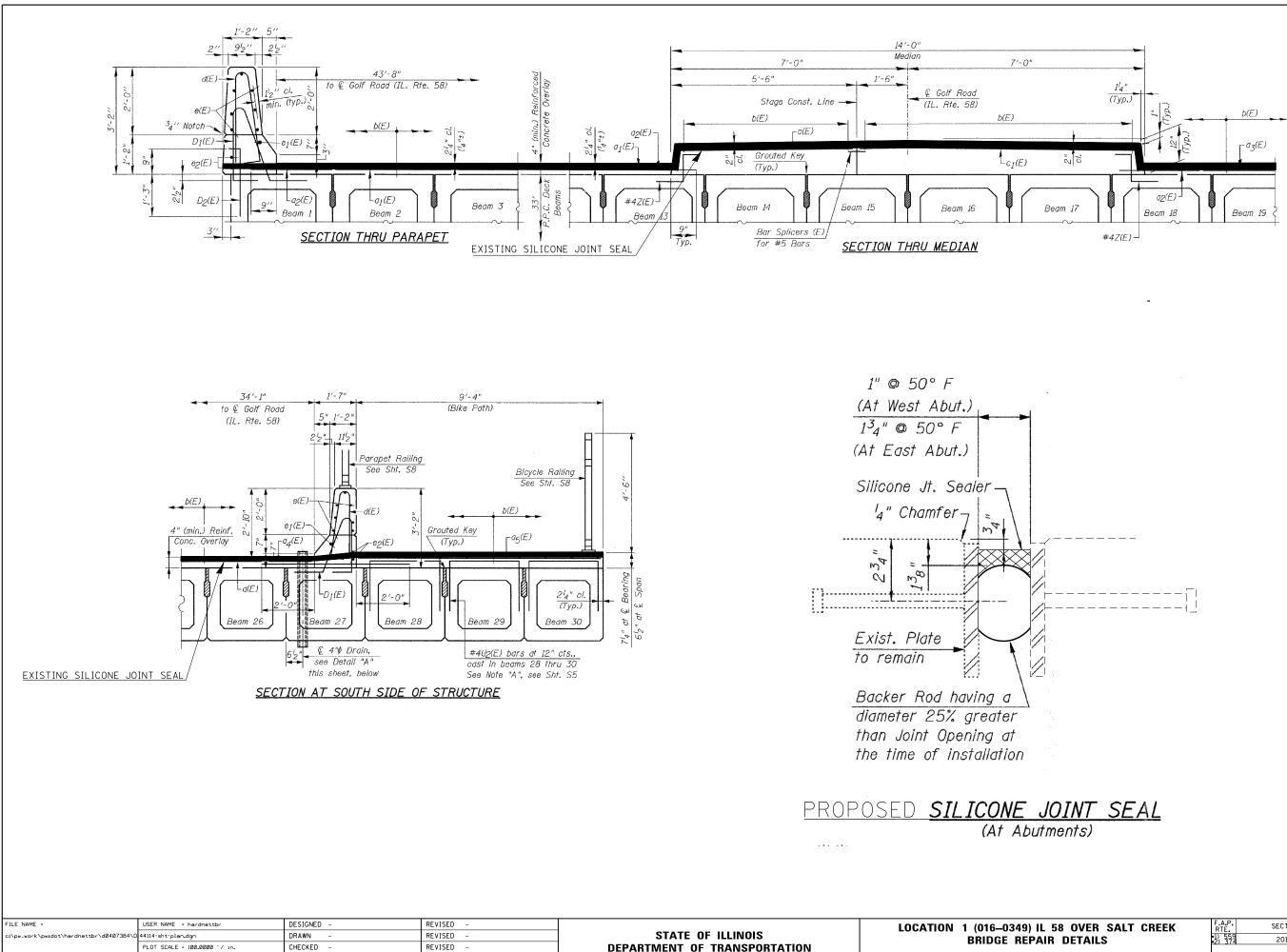
			100%. STATE	550 7,60	374		·									<u></u>		
	SUMMARY OF QUANTITIES		URBAN	126.50	126 C	ONSTRUCT	ION TYPE	CODE			SUMMARY OF QUANTITIES				CONSTR	UCTION TYPE	CODE	
CODE NO	ITEM	UNIT	TOTAL QUANTITIES	0014 016-0349	0014 016-0243	****				CODE NO	ITEM	UNIT	TOTAL QUANTITIES		and the first second			in e forde and an advance de anticipation e de la constante e de la constante e de la constante e de la constan
7100100	MOBILIZATION	L SUM	1	0. 5	0.5													
												-						
0102630	TRAFFIC CONTROL AND PROTECTION. STANDARD 701601	l Sum	1	0.5	0.5													
0102640	TRAFFIC CONTROL AND PROTECTION, STANDARD 701801	l Sum	1	0.5	0.5													
0001800	APPROACH SLAB REPAIR (PARTIAL DEPTH)	SC YD	2		2						-							
0021904	SILICONE JOINT SEALER, 1"	FOOT	188	102	86													
0021906	SILICONE JOINT SEALER. 1.5"	FOOT	258		258													
0021907	SILICONE JOINT SEALER. 1.75"	FOOT	102	102										-				
0048665	RAILROAD PROTECTIVE LIABILITY INSURANCE	LSUM	1															
														·····				
	· · · · · · · · · · · · · · · · · · ·															·····		
																		-
																·····		

E NAME = workparldorbord	1101101/20407384/2144/4-111-2001/dgn DR/	SIGNED - AWN - ECKED -	<u> </u>	REVISED REVISED REVISED	-		1	S	TATE OF		SUI	MARY OF QUANTI	TIES ·		F.A.P. RTE. 2) 372	5ECTION 2014-0491	COUNTY	9
·		ICKED -	· · · · · · · · · · · · · · · · · · ·	REVISED		·		JEPARIM	ENT OF	RANSPORTATION		OF SHEETS STA		STA.	_	NO. 1 [ILLINOIS FED,	CONTRACT	NO. 60Y



ITEM	UNIT	QUANTITY
_ICONE JOINT SEALER, 1''	FOOT	102
ICONE JOINT SEALER, 1 3/4"	FOOT	102

5	B OVER SAL	CREEK	F.A.P. RTE	SECTION	COUNTY	TOTAL SHEETS	SHEET NO.			
R	DETAILS		1) 559 2) 374	2014-0491	СООК	9	4			
			CONTRACT NO. 60Y63							
TS	STA.	TO STA.	ILLINOIS FED. AID PROJECT							



SCALE: SHEET OF SHEET

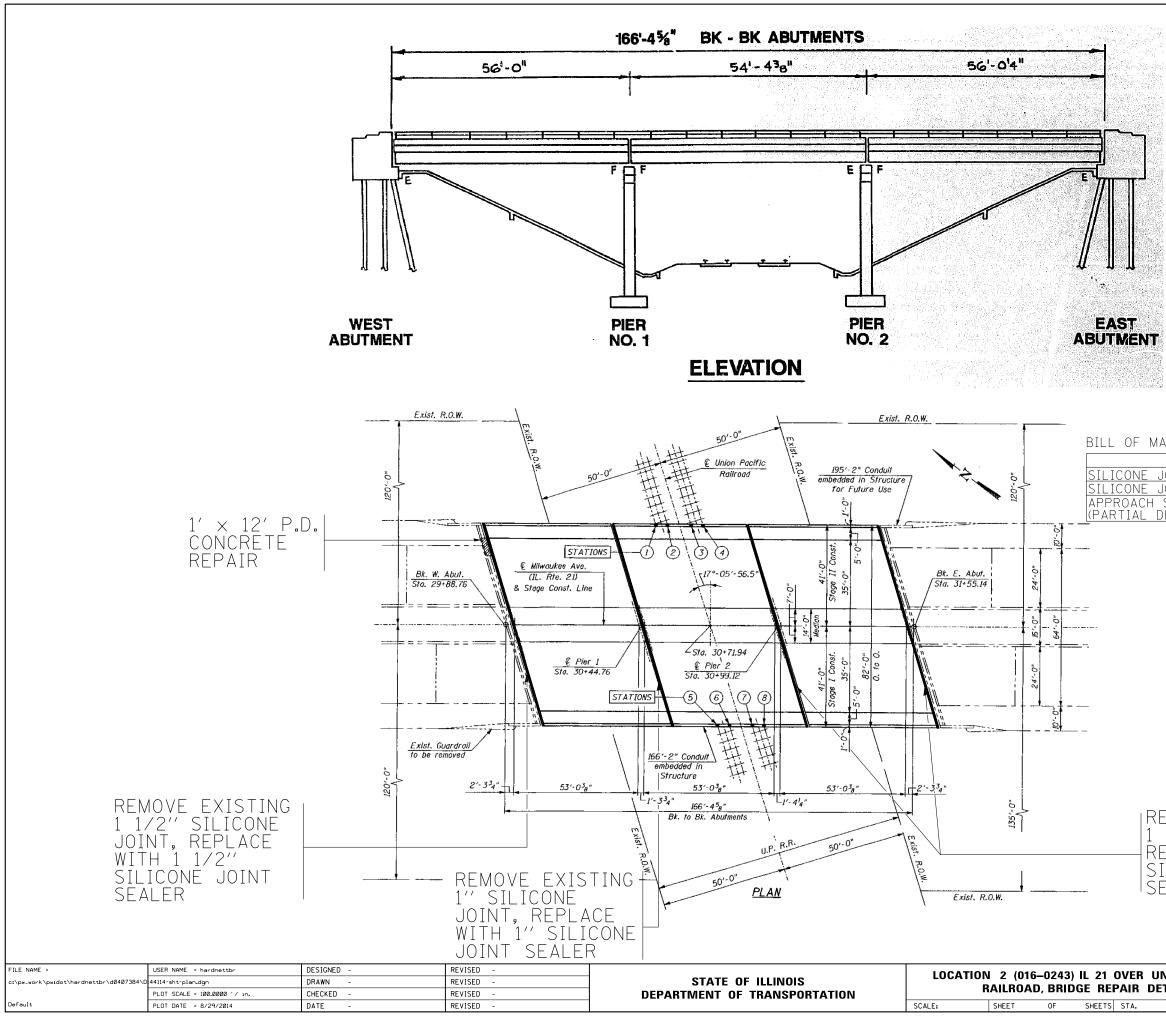
REVISED

DATE

Default

PLOT DATE = 8/29/2014

5	8 OVER SAL	r creek	F.A.P. RTE	SECTION	COUNTY	TOTAL SHEETS	SHEET NO.			
R	DETAILS		1) 559 2) 374	2014-0491	СООК	9	5			
					CONTRACT	NO. 6	50Y63			
TS	STA.	TO STA.	ILLINOIS FED. AID PROJECT							

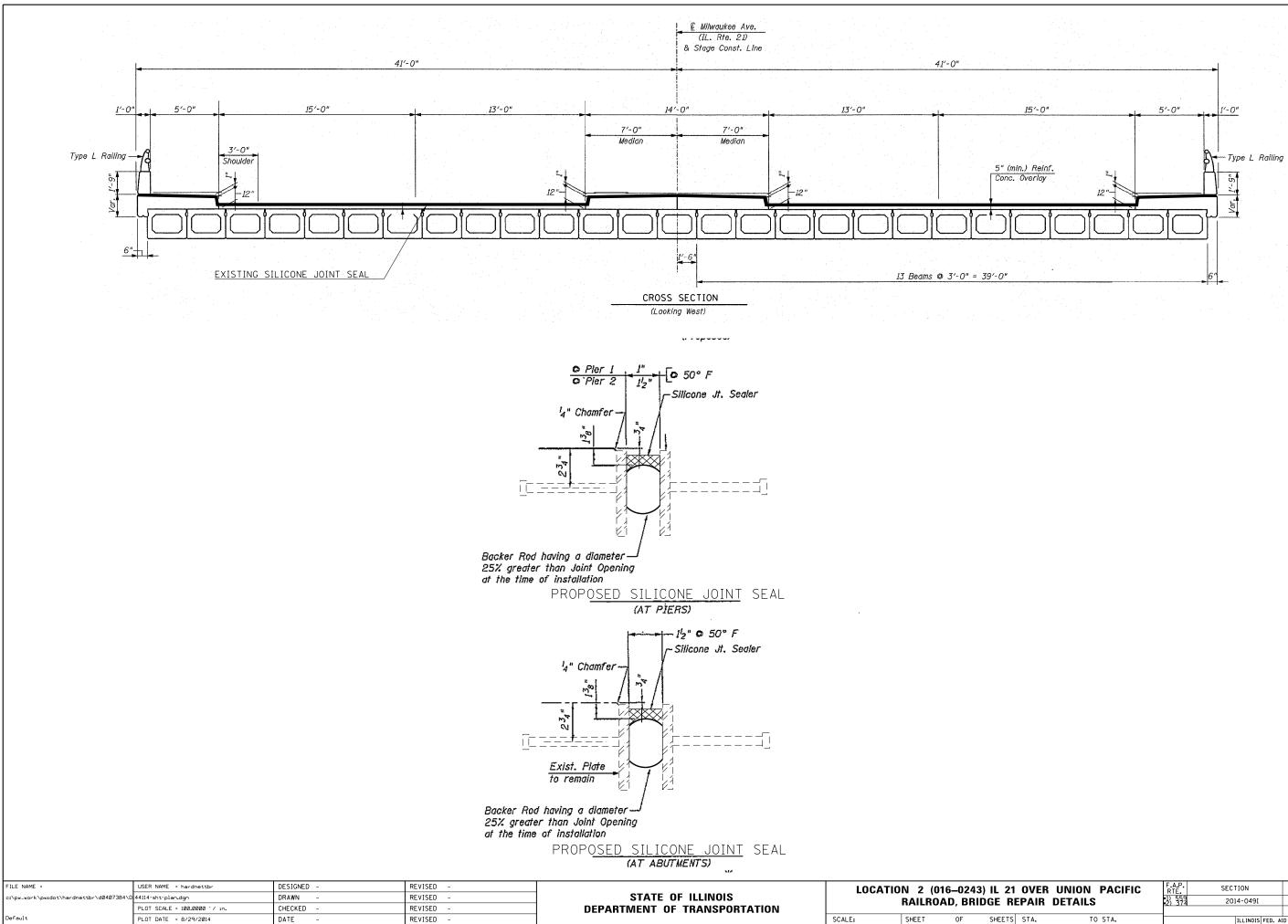


BILL OF MATERIAL (SN 016-0243)

ITEM	UNIT	QUANTITY	
_ICONE JOINT SEALER, 1′′	FOOT	86	
LICONE JOINT SEALER, 1 1/2"	FOOT	258	
PROACH SLAB REPAIR	SQ YD	2	
ARTIAL DEPTH)			

REMOVE EXISTING 1 1/2" SILICONE JOINT, -REPLACE WITH 1 1/2" SILICONE JOINT SEALER

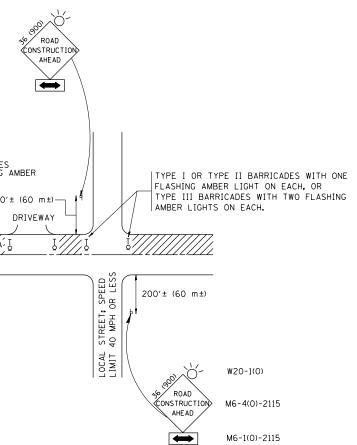
OVER UNION PACIFIC			F.A.P. RTE.	SECTION	COUNTY	TOTAL SHEETS	SHEET NO.		
EPAIR DETAILS		1) 559 2) 374	2014-0491	СООК	9	6			
				CONTRACT	NO. 6	0Y63			
'S STA.	TO	STA.	ILLINDIS FED. AID PROJECT						



21 OVER UNION PACIFIC	F.A.P. RTE. 1) 559	SECTION	COUNTY	TOTAL SHEETS	SHEET NO.			
REPAIR DETAILS		2014-0491	СООК	9	7			
			CONTRACT	NO. 6	0Y63			
S STA. TO STA.	ILLINOIS FED. AID PROJECT							

15 (380) 21 (530))'± (150		₩		200
		COLLECTOR SPEED LIMIT> 40 MPH (60 km/h)	200'± (150 m±)	ROAD STRUCTION AHEAD	-
TRAFFIC	CONTROL	AND	PROTE	CTION	FOR
NOTES: A. <u>for no lane res</u>	TRICTION ON THE	SIDE ROA	D OR DRIVEN	IAYS	
1. SIDE ROAD WITH A SHOWN ON THE DR.					
ONE ROAD CONS AND FLAG MOUN OF THE MAIN ROUN	TED ON IT APPRO				LASHER
b) THE CLOSED POP BLOCKING WITH		OR TYPE	III BARRICAD		
2. SIDE ROAD WITH A AS SHOWN ON THE	SPEED LIMIT GR	EATER TH	AN 40 MPH (6		
a) ONE ROAD CONS FLASHER MOUNT OF THE MAIN RO	ED ON IT APPROX				A
b) THE CLOSED POP BLOCKING WITH OF THE CLOSED	TYPE III BARRICA				
3. WHEN THE SIDE RC SIGNING AND THE BE USED IN LIEU	AD LIES BETWEEN WORK ZONE, A SIM	NGLE HEAD	ED ARROW (N		

FILE NAME =	USER NAME = hardnettbr	DESIGNED - LHA	REVISED - J. OBERLE 10-18-95	STATE OF ILLINOIS		TRAFFIC CONTROL AND PROTECTION FOR	F.A.P. SECTION	COUNTY TOTAL SHEET
c:\pw_work\pwidot\hardnettbr\d0407384\D	44114-sht-plan.dgn	DRAWN -	REVISED - A. HOUSEH 03-06-96				1) 559 2014-049I	СООК 9 8
	PLOT SCALE = 100.0000 '/ in.	CHECKED -	REVISED - A. HOUSEH 10-15-96	DEPARTMENT OF TRANSPORTATION		SIDE ROADS, INTERSECTIONS, AND DRIVEWAYS	TC_10	CONTRACT NO. 60Y63
	PLOT DATE = 8/29/2014	DATE - 06-89	REVISED -T. RAMMACHER 01-06-00		SCALE: NONE	SHEET NO. 1 OF 1 SHEETS STA. TO STA.	FED. ROAD DIST. NO. 1 ILLINOIS FED.	

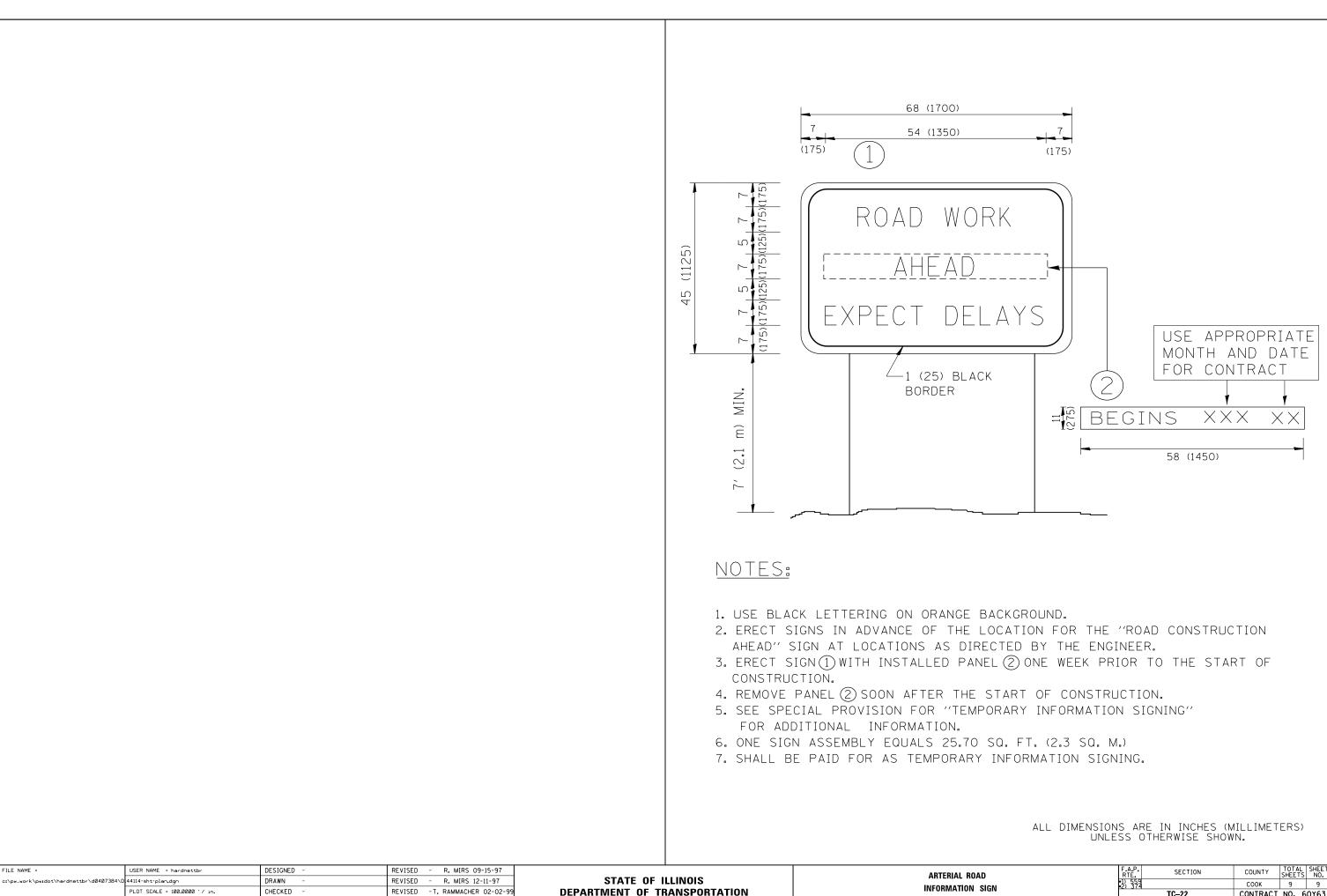


SIDE ROADS, INTERSECTIONS, AND DRIVEWAYS

B. FOR A LANE CLOSURE ON A SIDE ROAD OR DRIVEWAY:
USE APPLICABLE PORTIONS OF THE TYPICAL APPLICATION OF TRAFFIC CONTROL DEVICES (STD. 701501, STD. 701606 OR THE APPROPRIATE STANDARD).
THE SPACING OF SIGNS AND BARRICADES SHALL BE ADJUSTED FOR FIELD
CONDITIONS AS DIRECTED BY THE ENGINEER. THE DIRECTIONAL ARROW SHALL BE COVERED OR REMOVED WHEN NO LONGER CONSISTENT WITH THE
SIDE ROAD LANE CLOSURE.

- C. ADVANCE WARNING SIGNS ARE TO BE OMITTED ON DRIVEWAY UNLESS OTHERWISE NOTED.
- D. THE TRAFFIC CONTROL AND PROTECTION FOR SIDE ROADS, INTERSECTIONS, AND DRIVEWAYS SHALL BE INCIDENTAL TO THE COST OF SPECIFIED TRAFFIC CONTROL STANDARDS OR ITEMS.

All	dīme	ensions	are	in	millimeters	(inches)	
un	less	otherw	ise :	shc	wn.		



REVISED - C. JUCIUS 01-31-07

PLOT DATE = 8/29/2014

DATE

SCALE: NONE SHEET NO. 1 OF 1 SHEETS

ROAD N_SIGN			F.A.P. RTE.	SECTION		COUNTY	TOTAL SHEETS	SHEET NO.
			1) 559 2) 374			СООК	9	9
				TC-22		CONTRACT	NO. 6	60Y63
	STA.	TO STA.	FED. ROAD DIST. NO. 1 ILLINOIS FED. AID PROJECT					