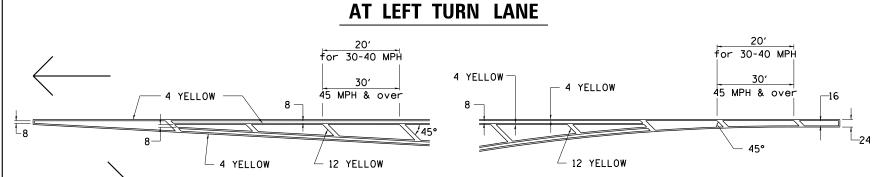
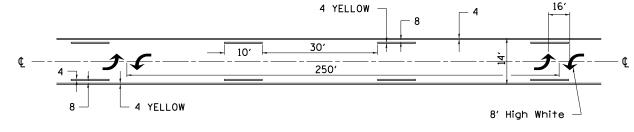
TYPICAL PAVEMENT MARKINGS

MEDIAN PAVEMENT MARKING

TYPICAL PAVEMENT MARKING FOR FLUSH MEDIAN



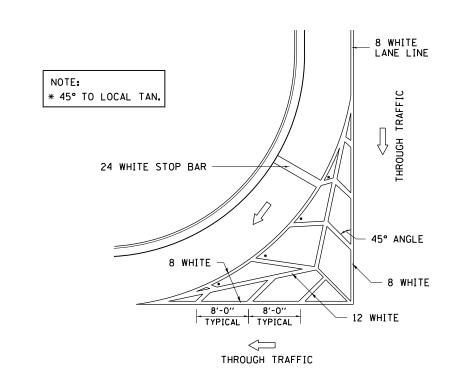


.. ALL DIMENSIONS ARE IN INCHES UNLESS OTHERWISE NOTED.

TYPICAL ISLAND **OFFSET SHOULDER WIDTH**

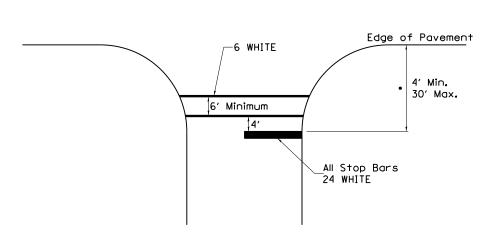
24 WHITE -−8 WHITE -24 WHITE 8 WHITE 5 Diagonals Minimum -12 WHITE

TYPICAL MARKING FOR **PAINTED ISLANDS**



STANDARD CROSSWALK MARKING

See Schedules for Locations



• Distance to the nearest edge of the intersecting roadway in the absence of a marked crosswalk.

FILE NAME =	USER NAME = dossdd	DESIGNED	REVISED - <u>6-2</u> 7-14			F.A.I. SECTION	COUNTY TOTAL SHEET
0:\BR\Doss\Rock Island\64K16 Cleaning	& Painting SN 081-0120 & 0127\CADD\D2-sht-co	venDBgA₩N	REVISED - <u>3-05</u> -12	STATE OF ILLINOIS	REGION 2 / DISTRICT 2 STANDARD	88 D2 BRIDGE PAINTING 2015-1	ROCK ISLAND 17 8
	PLOT SCALE = 100.0000 ' / in.	CHECKED	REVISED	DEPARTMENT OF TRANSPORTATION			CONTRACT NO. 64K16
	PLOT DATE = Wed Aug 06 11:16:15 2014	DATE	REVISED		SCALE: SHEET NO OF SHEETS STA TO STA	FED. ROAD DIST. NO ILLINOIS FED. AID	