REMOVAL LEGEND

PAVEMENT REMOVAL

DRAINAGE STRUCTURE TO BE REMOVED

C * * COMB. CONC. CURB AND GUTTER REMOVAL

-X * * PIPE CULVERT/STORM SEWER REMOVAL

DRIVEWAY PAVEMENT REMOVAL

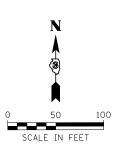
PAVED SHOULDER REMOVAL

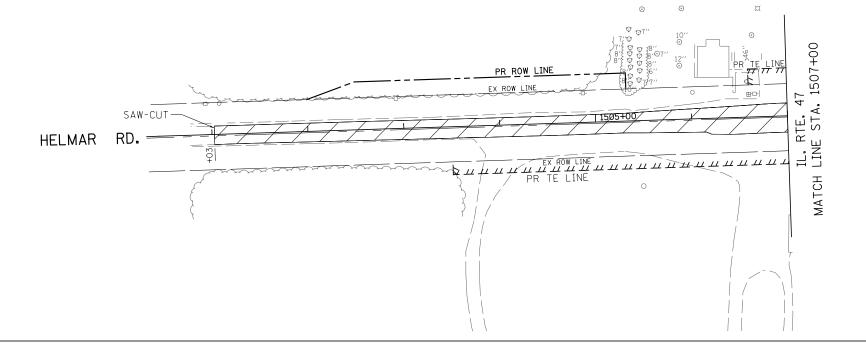
REMOVAL OF EXISTING STRUCTURES


ISLAND PAVEMENT REMOVAL

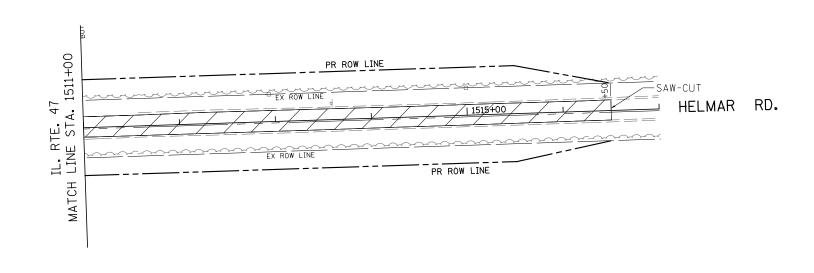
BUILDING REMOVAL

HMA SURFACE REMOVAL









FILE NAME =	USER NAME = bdecraene	DESIGNED - KU	REVISED -		HELMAR RD.	F.A.P.	SECTION	COUNTY TOTAL SHEET
V:\3195\66B84 (North Section)\CADD Shee	75\66884 (North Section)\CADD Sheets\D366884-sht-rem-19.dgn		REVISED - STATE OF ILLINOIS		REMOVAL PLANS		(109, 110)R-1	KENDALL 619 96
	PLOT SCALE = 100.0000 '/ in.	CHECKED - ST	REVISED -	DEPARTMENT OF TRANSPORTATION	KEWUVAL PLANS			CONTRACT NO. 66B84
\$MODELNAME\$	PLOT DATE = 7/14/2014	DATE - 7/01/2014	REVISED -		SCALE: 1"=50" SHEET NO. 19 OF 19 SHEETS STA. N/A TO STA. N/A		ILLINOIS FED. AI	D PROJECT