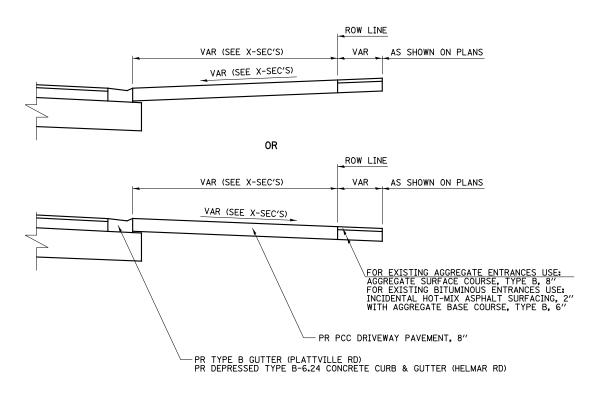


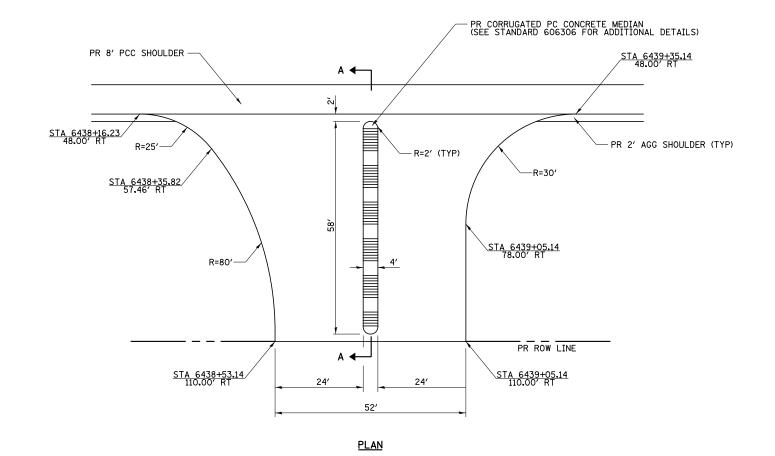
NOTE: SEE PLAN VIEW FOR DRIVEWAY CONSTRUCTION LIMITS.

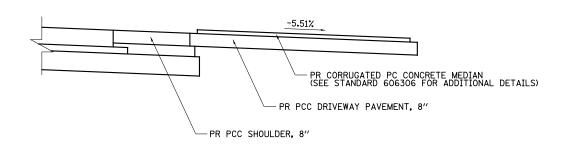


SECTION A-A

ENTRANCES ADJACENT TO CURB & GUTTER

ENTRANCE DETAILS





SECTION A-A

ENTRANCE AT IL RTE 47 - STA 6438 + 79 RT

FILE NAME =	USER NAME = bdecraene	DESIGNED -	LDZ	REVISED -			II DTE 47		F.A.P	SECTION	COUNTY	TOTAL SHEET
V:\3195\66B84 (North Section)\CADD Sheet	s\D366B84-sht-details-6.dgn	DRAWN -	SGM	REVISED -	STATE OF ILLINOIS		IL. RTE. 47 Details			(109, 110)R-1	KENDALL	619 410
	PLOT SCALE = 2.000 '/ in.	CHECKED -	DJD	REVISED -	DEPARTMENT OF TRANSPORTATION	DETAILS		320	Clos, Hower		T NO. 66B84	
1	PLOT DATE = 7/14/2014	DATE -	7/01/2014	REVISED -		SCALE: N/A	SHEET NO. 6 OF 15 SHEETS STA. N/A	TO STA. N/A		ILL INDIS FED. AT		