11-21-14 LETTING ITEM 067

FOR INDEX OF SHEETS, SEE SHEET NO. 2

HIGHWAY STANDARDS: 420001-07 701422-06

0

0

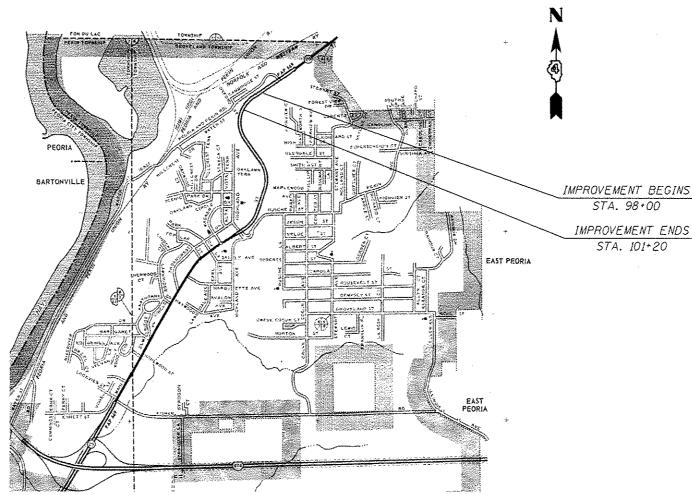
0

0

STATE OF ILLINOIS DEPARTMENT OF TRANSPORTATION DIVISION OF HIGHWAYS

PROPOSED **HIGHWAY PLANS**


FAP ROUTE 669 (IL 29 /US 24) SECTION 11-1-5 **TAZEWELL COUNTY** C-94-017-15



GROSS LENGTH = 320 FT. = 0.06 MILE NET LENGTH = 320 FT. = 0.06 MILE

ADT = 23,700 (2013) %SU = 4.22%MU = 3.16

FUNCTIONAL CLASSIFICATION: OTHER PRINCIPAL ARTERIAL

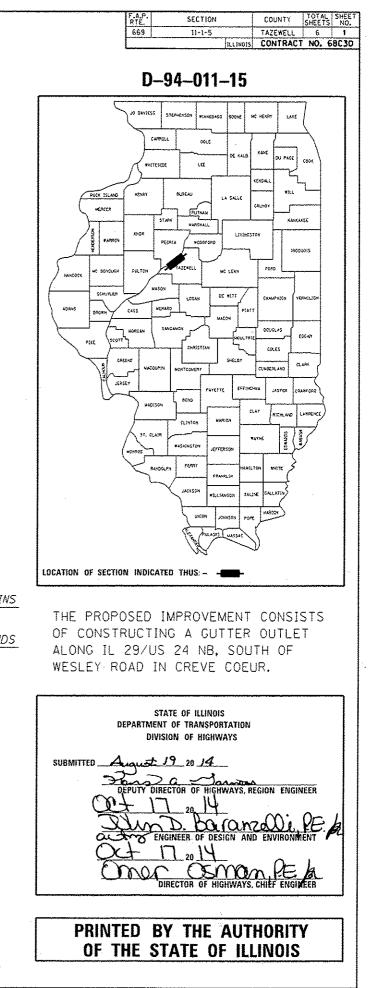


FULL SIZE PLANS HAVE BEEN PREPARED USING STANDARD ENGINEERING SCALES. REDUCED SIZED PLANS WILL NOT CONFORM TO STANDARD SCALES. IN MAKING MEASUREMENTS ON REDUCED PLANS, THE ABOVE SCALES MAY BE USED.

J.U.L.I.E. JOINT UTILITY LOCATION INFORMATION FOR EXCAVATION 1-800-892-0123 OR 811

PROJECT ENGINEER: RICH DOTSON PROJECT MANAGER: KEVIN HORST

CATALOG NO. 035084-00D CONTRACT NO. 68C30



INDEX OF SHEETS:

1	COVER	SHEET
---	-------	-------

- **INDEX OF SHEETS & PROJECT SPECIFIC NOTES** 2
- SUMMARY OF QUANTITIES 3
- SCHEDULE OF QUANTITIES 4
- PLAN SHEET 5
- **GUTTER OULET DETAIL** 6

PROJECT SPECIFIC NOTES:

- 1. COST OF CLASS SI CONCRETE (OUTLET).
- 2. LANE CLOSURE.

FILE NAME +	USER NAME = aubrayga	DESIGNED -	REVISED -		1	F.A.P.	SECTION	COUNTY	TOTAL SHEET
68C30_Morildgn	<u> </u>	DRAWN -	REVISED -	STATE OF ILLINOIS	INDEX OF SHEETS & PROJECT SPECIFIC NOTES	669	11-1-5	TAZEWELL	6 2
	PLOT SCALE > 100.0000 ' / in.	CHECKED ~	REVISED -	DEPARTMENT OF TRANSPORTATION				CONTRACT	T NO. 68030
Qefaule	PLOT DATE * 8/21/2014	DATE +	REVISED -		SCALE: SHEET OF SHEETS STA TO STA		ILLINDIS FED. A	ALD PROJECT	

ANY EXCAVATION REQUIRED TO CONSTRUCT THE PROPOSED CLASS SI CONCRETE (OUTLET) SHALL BE INCLUDED IN THE

A CHANGEABLE MESSAGE SIGN SHALL BE INSTALLED FOR NORTHBOUND TRAFFIC ONE WEEK IN ADVANCE OF WORK **BEGINNING TO NOTIFY MOTORISTS OF THE UPCOMING**

					. I
	CODE NO.	ITEM	UNIT	TOTAL QUANTITY	
	44000400	GUTTER REMOVAL	FOOT	15	
	44004000	PAVED DITCH REMOVAL	FOOT	5	
	60600095	CLASS SI CONCRETE (OUTLET)	CU YĐ	4	
	67100100	MOBILIZATION	L SUM	1	
	70100315	TRAFFIC CONTROL AND PROTECTION, STANDARD 701422	EACH	1	
	X0320882	GUTTERS TO BE CLEANED	FOOT	320	
•	X0549200	CLEANING PAVED DITCH	FOOT	305	
°,	x7015005	CHANGEABLE MESSAGE SIGN	CAL DA	15	
17					
				-	
				· · ·	
				· · · · · · · · · · · · · · · · · · ·	
					ļ
	· .				
			•		

FILE NAME =	USER NAME = aubroyge	DESIGNED -	REVISED		
68C28_Hars.dgn		DRAWN -	REVISED -	STATE OF ILLINOIS	CHRANTADY OF OHA
	PLOT SCALE + 100.0000 1/ 10-	CHECKED	REVISED -	DEPARTMENT OF TRANSPORTATION	SUMMARY OF QUA
L	PLOT DATE + 8/21/2014	DATE	REVISED -		

		······································		
CONST. CODE				
100% STATE				
0044				
15				
5				
4				
1				
320				
305				
15				
	F.A.P. RTE.	SECTION	COUNTY TO	AL SHEET
TES	RTE. 669	11-1-5	TAZEWELL (5 3
		hu piore e	CONTRACT NO	. 00030

SCHEDULE OF QUANTITIES

GUTTER REMOVAL						
LOCATION FO						
98+27.50 TO	15					
TOTAL= 15						

PAVED DITCH REMOVAL						
LOCATION FOOT						
98+32.50 TO	5					
TOTAL= 5						

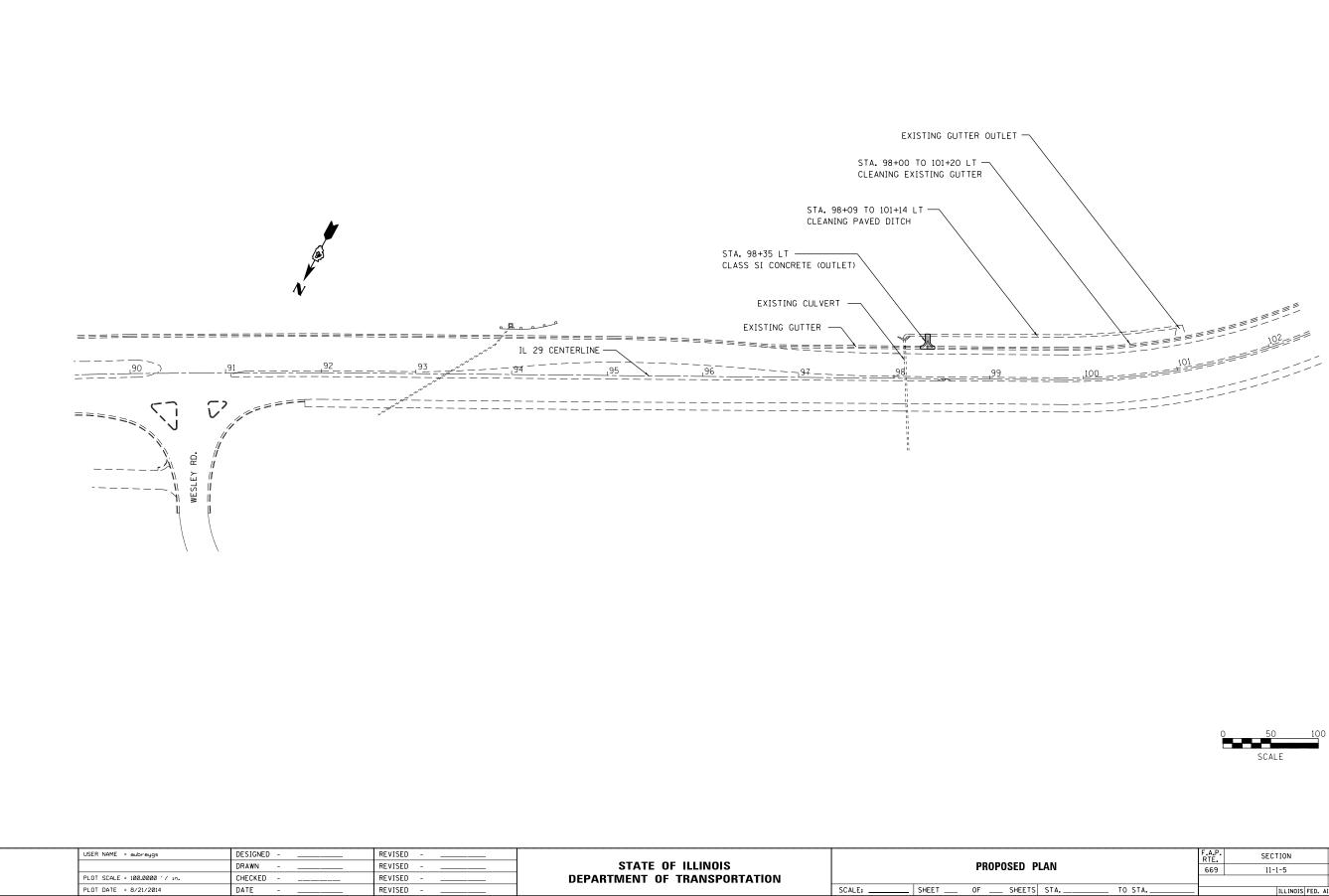
CLASS SI CONCRETE (OUTLET)					
LOCATION		CU YD			
98+35	LT	4			
	TOTAL=	4			

GUTTERS TO BE CLEANED							
LOCATION FOOT							
98+00 TO 101+20 LT	320						
TOTAL= 320							

CLEANING PAVED DITCH							
LOCATION FOOT							
98+09 TO 101+14 LT	305						
TOTAL=	305						

CHANGEABLE MESSAGE SIGN			
JOBSITE 1 SIGN	15		
TOTAL=	15		

				·			
FILE NAME =	USER NAME = aubreygs	DESIGNED	REVISED			F.A.P. SECTION	COUNTY TOTAL SHEET
68C30_Maridgn		DRAWN	REVISED -	STATE OF ILLINOIS	SCHEDULE OF QUANTITIES	669 11-1-5	TAZEWELL 6 4
	PLOT SCALE = 100.0000 '/ in.	CHECKED	REVISED -	DEPARTMENT OF TRANSPORTATION			CONTRACT NO. 68C30
Default	PLOT DATE = 8/21/2014	DATE –	REVISED		SCALE: SHEET OF STA. TO STA.	ILLINOIS FED.	AID PROJECT

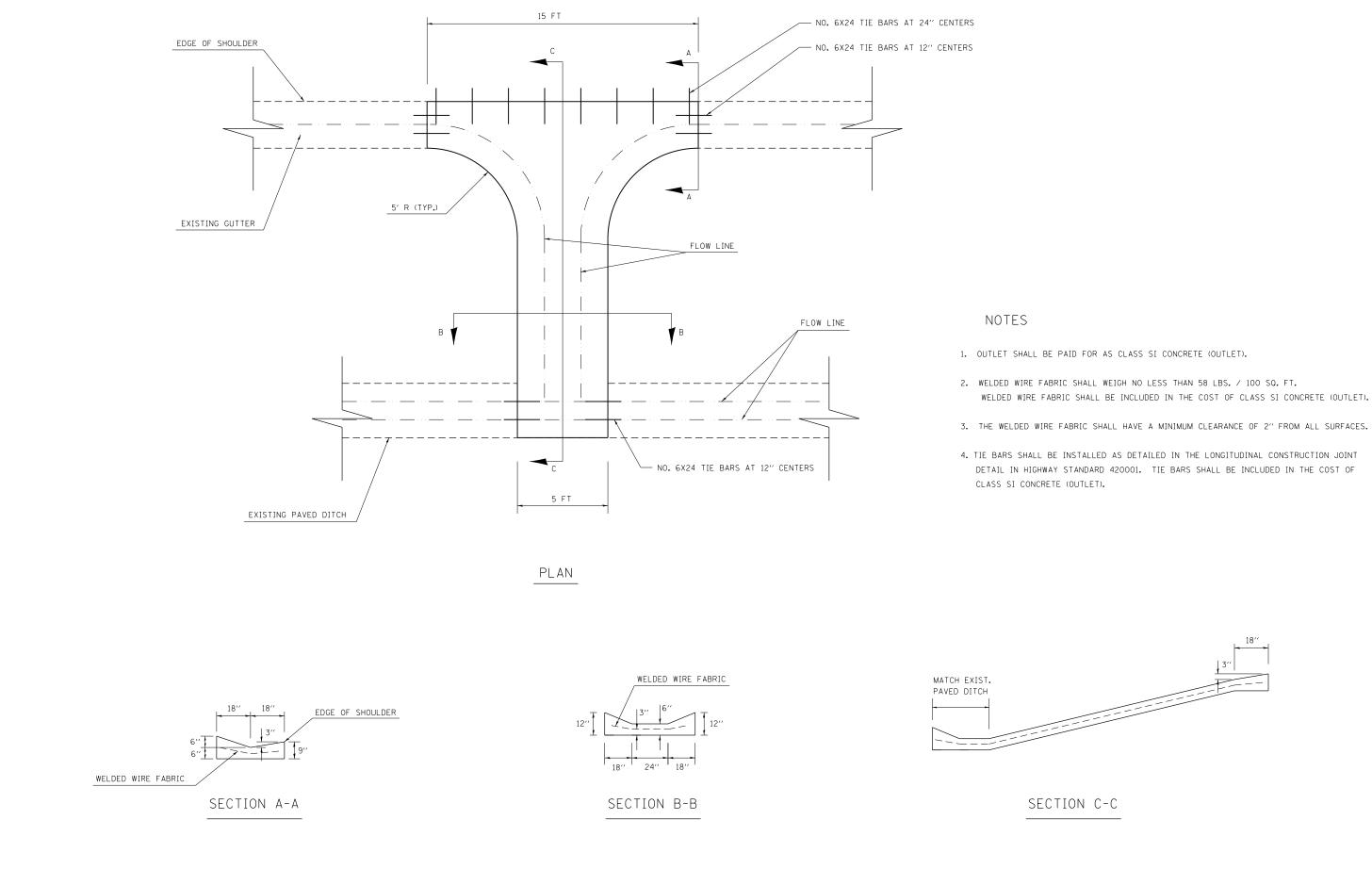


FILE NAME =

Default

68C30_Mari.dgn

PLAN		SECTION	COUNTY	TOTAL SHEETS	SHEET NO.	
		11-1-5	TAZEWELL	6	5	
1			CONTRACT	NO. 6	8C30	
TS STA TO STA	ILLINOIS FED. AID PROJECT					



FILE NAME =	USER NAME = aubreygs	DESIGNED -	REVISED -			F.A.P. RTE.	SECTION	COUNTY TOTAL SHEET SHEETS NO.
68C30_Maridgn		DRAWN	REVISED	STATE OF ILLINOIS	GUTTER OUTLET DETAIL	669	11-1-5	TAZEWELL 6 6
	PLOT SCALE = 100.0000 ' / in.	CHECKED	REVISED	DEPARTMENT OF TRANSPORTATION				CONTRACT NO. 68C30
Default	PLOT DATE = 8/21/2014	DATE –	REVISED		SCALE: SHEET OF SHEETS STA TO STA	ILLINOIS FED. AID PROJECT		

WELDED WIRE FABRIC SHALL BE INCLUDED IN THE COST OF CLASS SI CONCRETE (OUTLET).

DETAIL IN HIGHWAY STANDARD 420001. TIE BARS SHALL BE INCLUDED IN THE COST OF