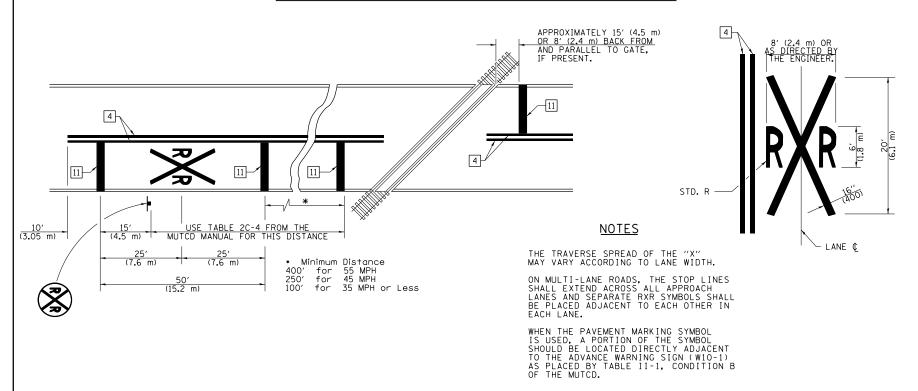
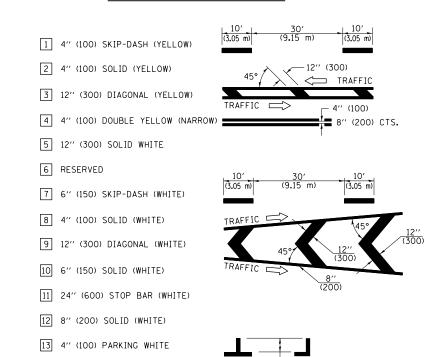
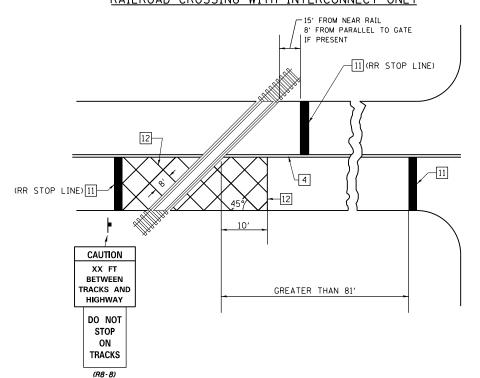
### PAVEMENT MARKINGS AT RAILROAD-HIGHWAY GRADE CROSSING



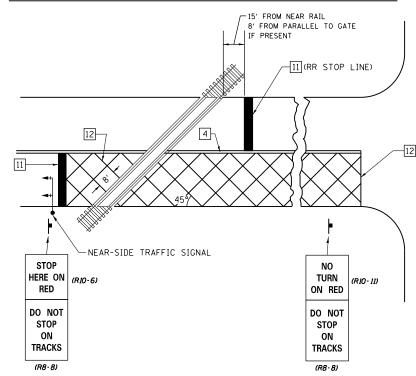
# PAVEMENT MARKING LEGEND



## RAILROAD CROSSING WITH INTERCONNECT ONLY



#### RAILROAD CROSSING WITH INTERCONNECT AND PRE-SIGNALS



# SUPPLEMENTAL PAVEMENT MARKING TREATMENT FOR RAILROAD-HIGHWAY GRADE CROSSING

## **GENERAL NOTES**

- SUPPLEMENTAL PAVEMENT MARKINGS TO BE INSTALLED ONLY ON APPROACHES TO INTERSECTIONS CONTROLLED BY TRAFFIC SIGNALS WHICH ARE INTERCONNECTED WITH THE RAILROAD WARNING SIGNALS.
- 2. EXTEND PAVEMENT MARKINGS TO THE INTERSECTION ONLY WHERE NEAR-SIDE TRAFFIC SIGNALS ARE USED.

NOT TO SCALE

Note: All dimensions are in INCHES (millimeters) unless otherwise shown.

							DISTRICT 7 DETAIL	NO. 78000001
FIL	E NAME =	USER NAME = steffenmk	DESIGNED -	REVISED -		PAVEMENT MARKING AND RAISED REFLECTIVE PAVEMENT MARKERS	F.A.P. SECTION	COUNTY TOTAL SHEET SHEETS NO.
c:\	pw_work\pwidot\steffenmk\d0283030\D7	74365-sht-pavement markings.dgn	DRAWN -	REVISED -	STATE OF ILLINOIS	(RURAL & URBAN APPLICATIONS)	823 (22BR2)BR	Wayne 34 16
		PLOT SCALE = 2.0000 '/ in.	CHECKED -	REVISED -	DEPARTMENT OF TRANSPORTATION	(NUNAL & UNDAIN APPLICATIONS)		CONTRACT NO. 74365
		PLOT DATE = 8/15/2014	DATE -	REVISED -		SCALE: SHEET NO. 4 OF 4 SHEETS STA. TO STA.	ILLINOIS FED. AID P	PROJECT